Appendix G

Vegetation Communities in the Area of Analysis

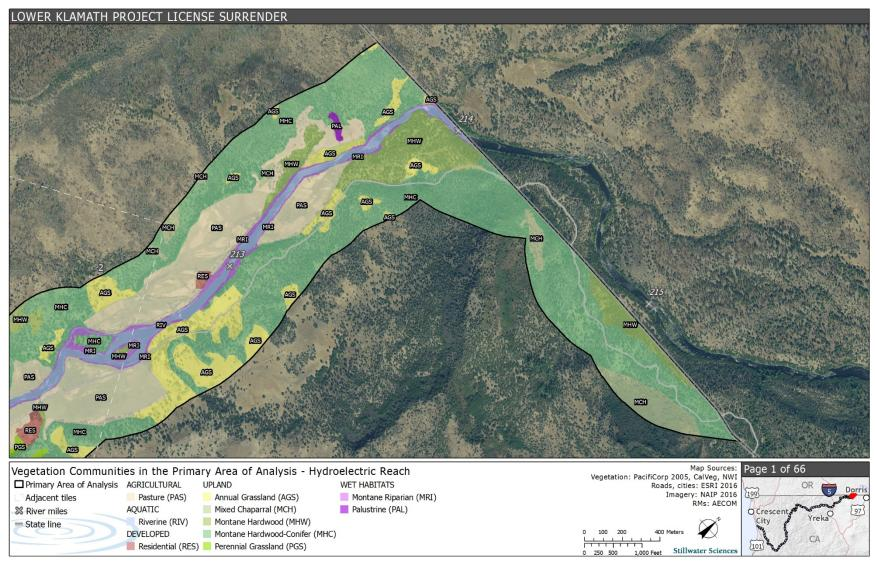


Figure G-1. Vegetation Communities and Habitat Types in the Primary Area of Analysis.

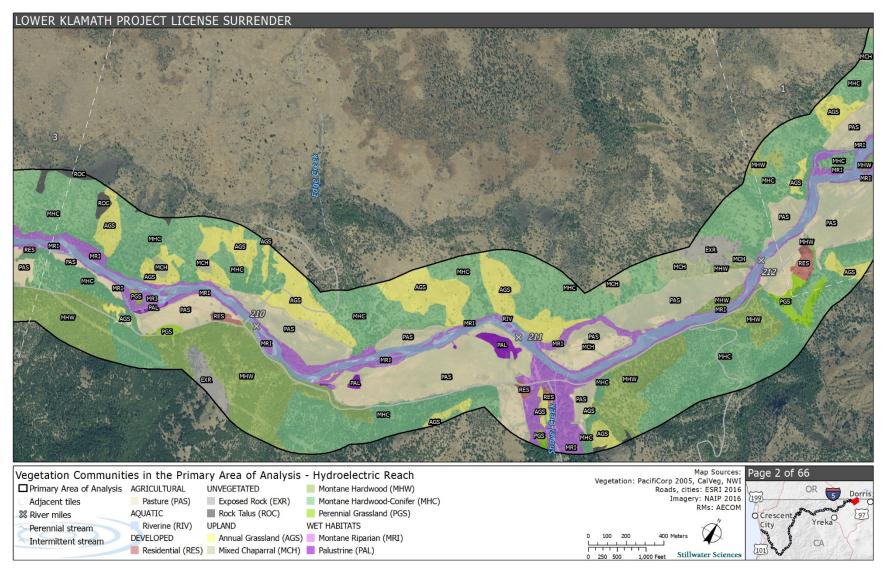


Figure G-2. Vegetation Communities and Habitat Types in the Primary Area of Analysis.

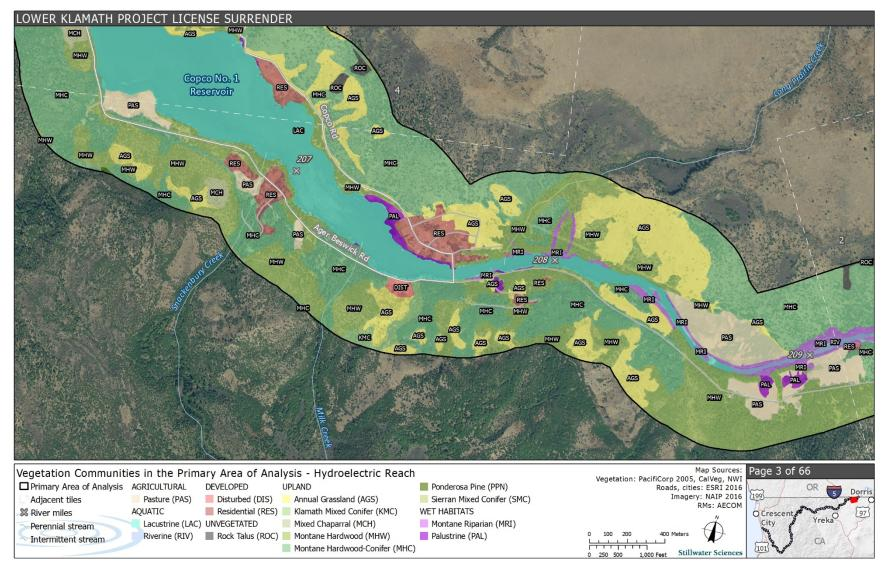


Figure G-3. Vegetation Communities and Habitat Types in the Primary Area of Analysis.

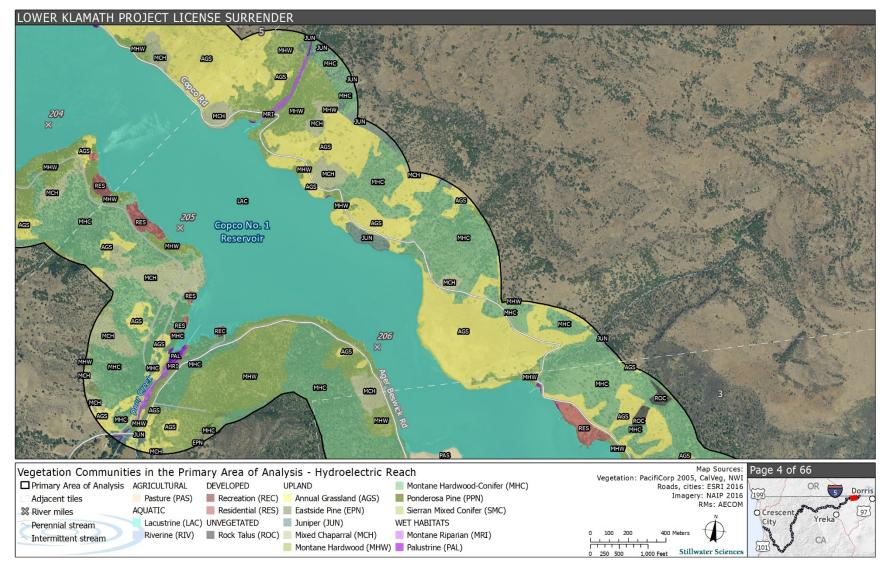


Figure G-4. Vegetation Communities and Habitat Types in the Primary Area of Analysis.

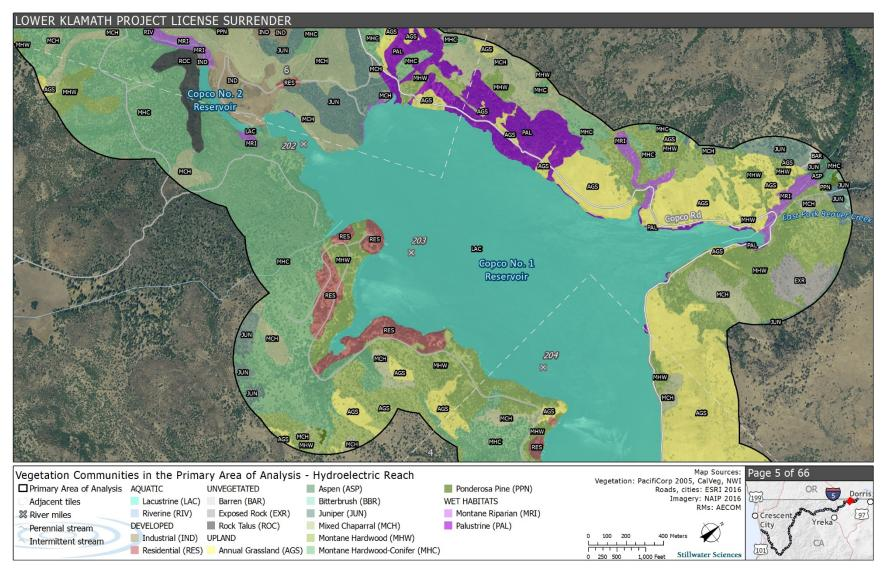


Figure G-5. Vegetation Communities and Habitat Types in the Primary Area of Analysis.

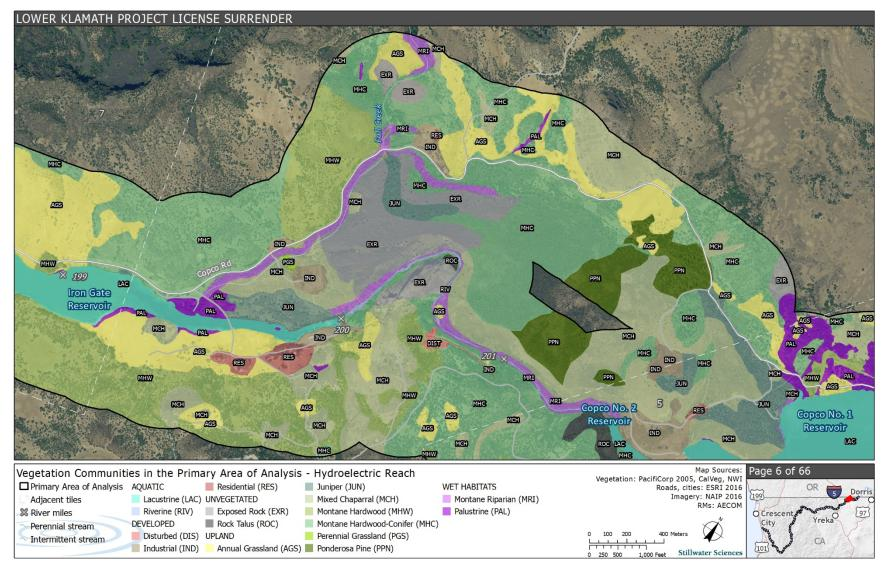


Figure G-6. Vegetation Communities and Habitat Types in the Primary Area of Analysis.

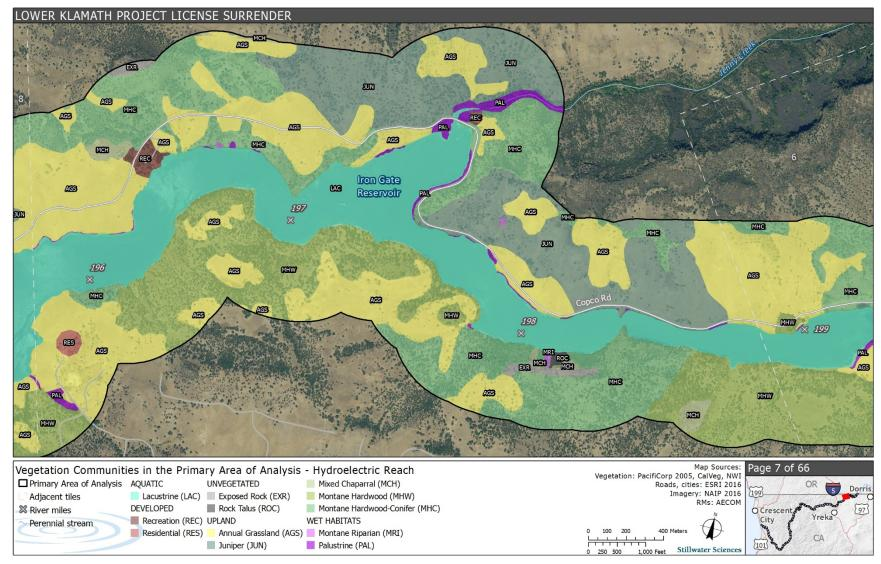


Figure G-7. Vegetation Communities and Habitat Types in the Primary Area of Analysis.

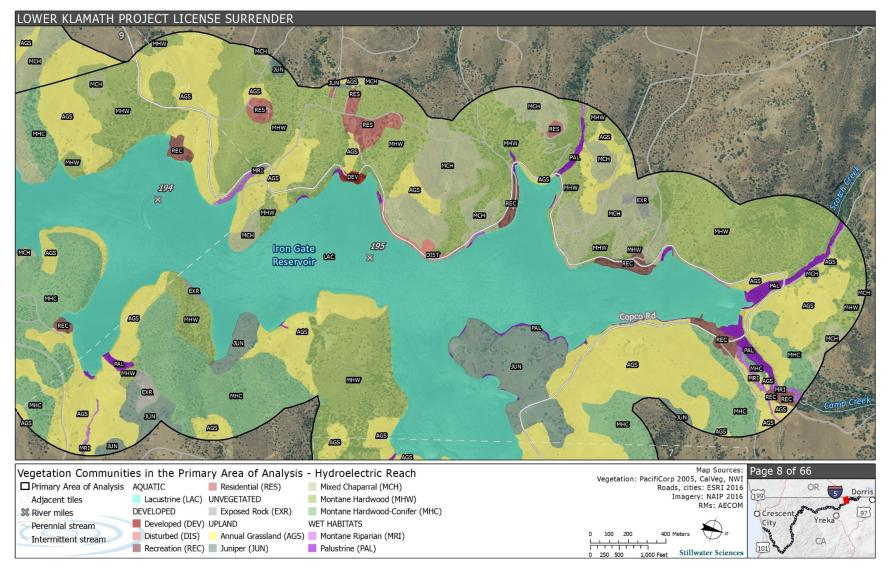


Figure G-8. Vegetation Communities and Habitat Types in the Primary Area of Analysis.

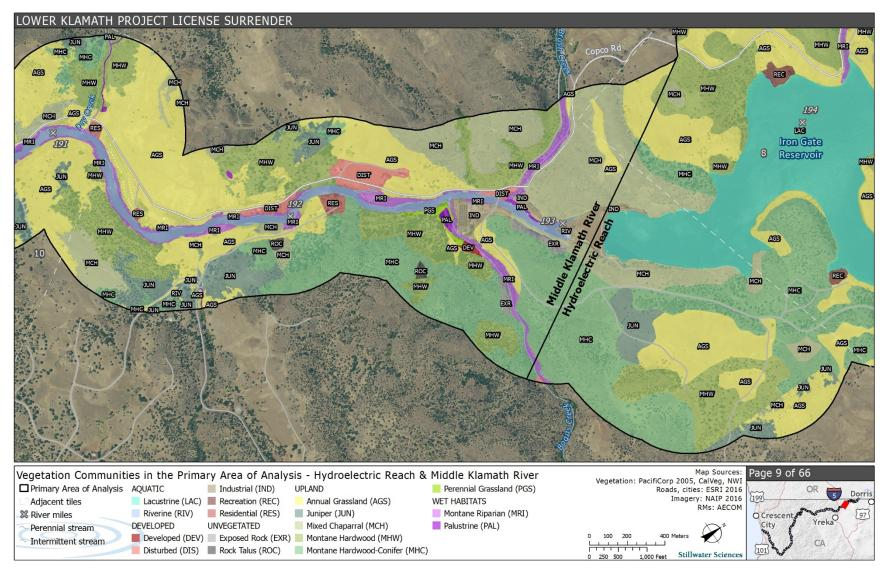


Figure G-9. Vegetation Communities and Habitat Types in the Primary Area of Analysis.

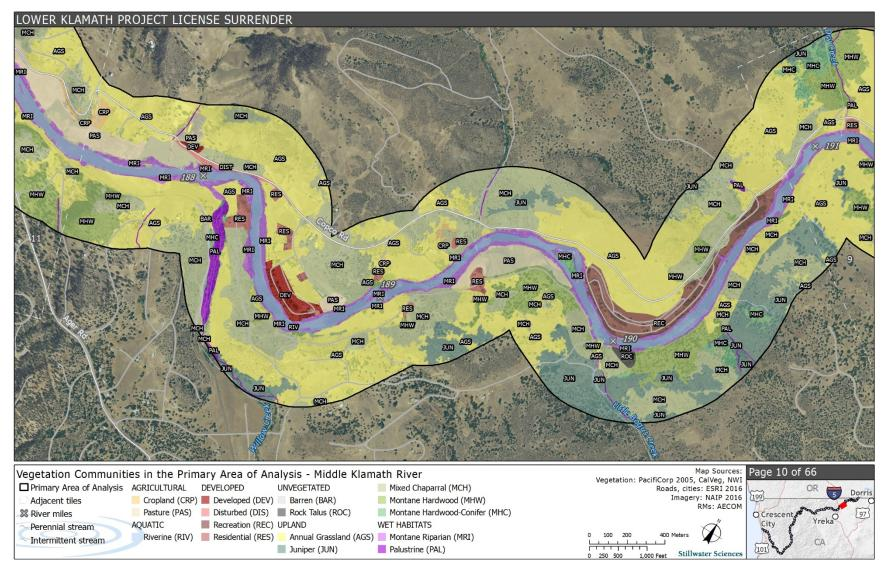


Figure G-10. Vegetation Communities and Habitat Types in the Primary Area of Analysis.

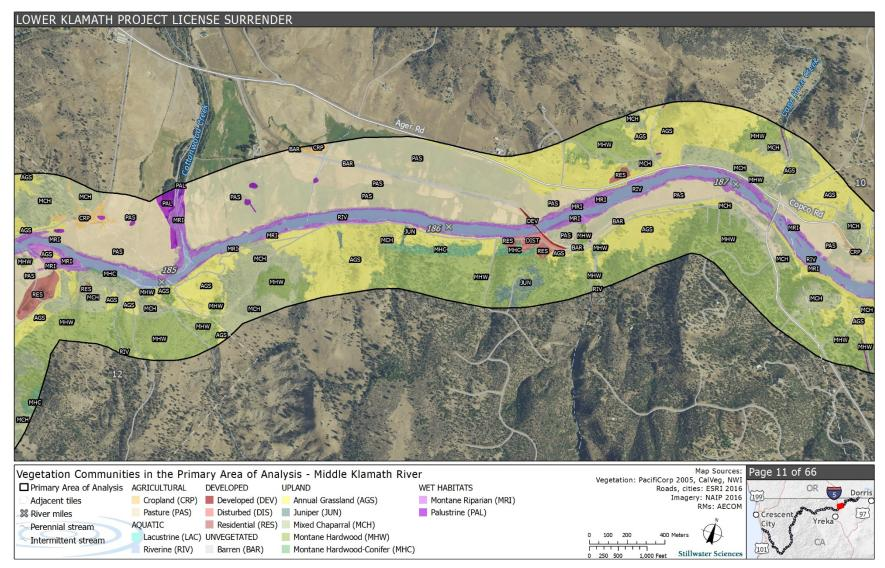


Figure G-11. Vegetation Communities and Habitat Types in the Primary Area of Analysis.

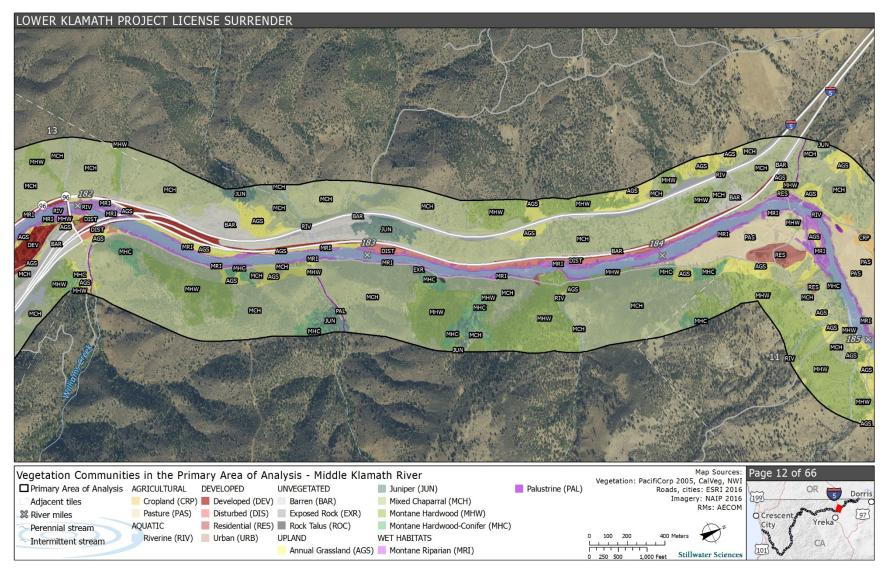


Figure G-12. Vegetation Communities and Habitat Types in the Primary Area of Analysis.

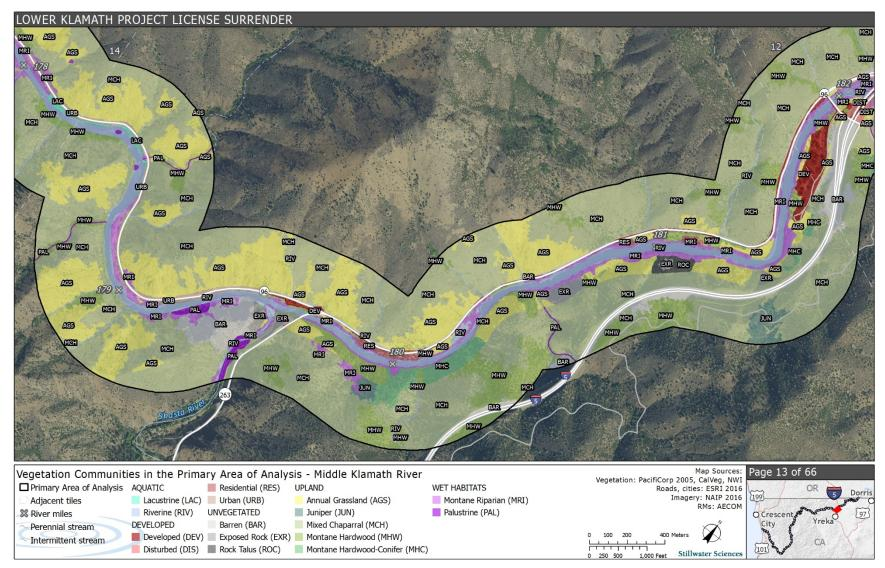


Figure G-13. Vegetation Communities and Habitat Types in the Primary Area of Analysis.

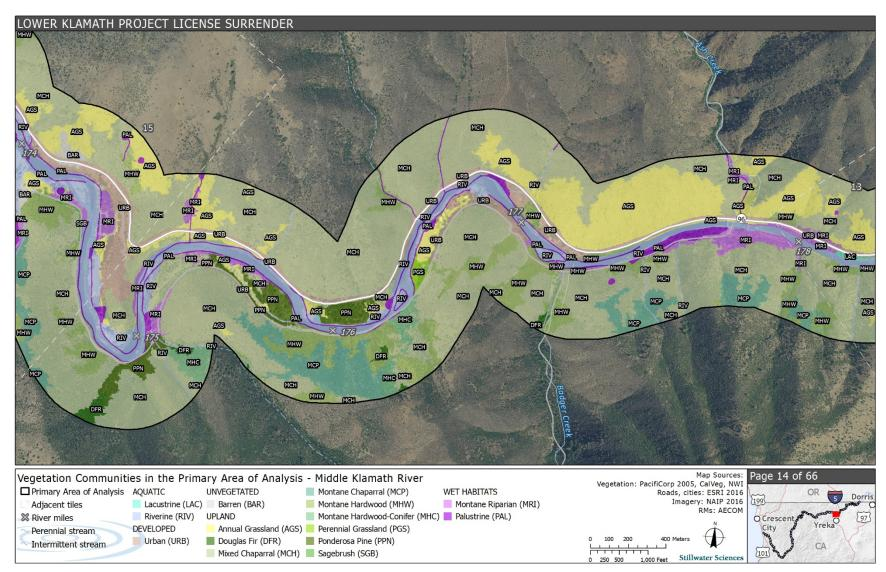


Figure G-14. Vegetation Communities and Habitat Types in the Primary Area of Analysis.

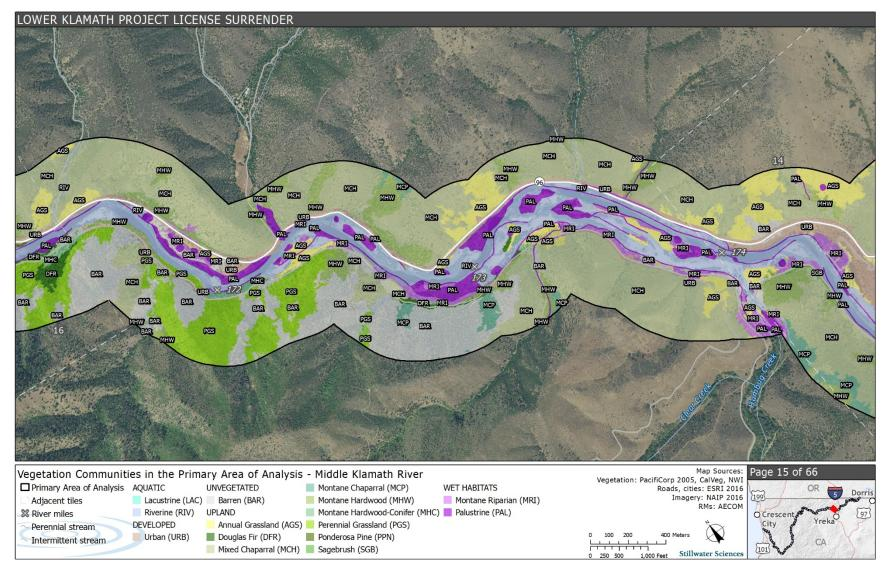


Figure G-15. Vegetation Communities and Habitat Types in the Primary Area of Analysis.

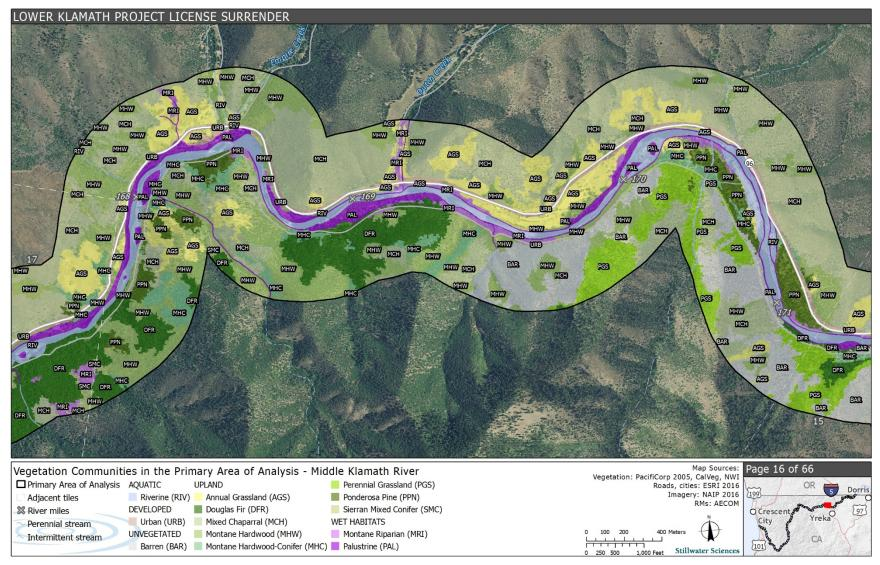


Figure G-16. Vegetation Communities and Habitat Types in the Primary Area of Analysis.

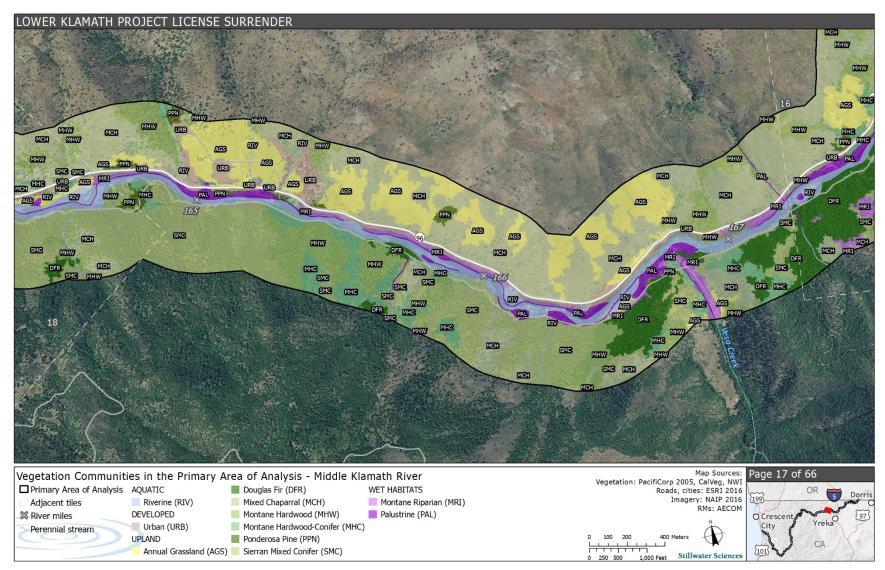


Figure G-17. Vegetation Communities and Habitat Types in the Primary Area of Analysis.

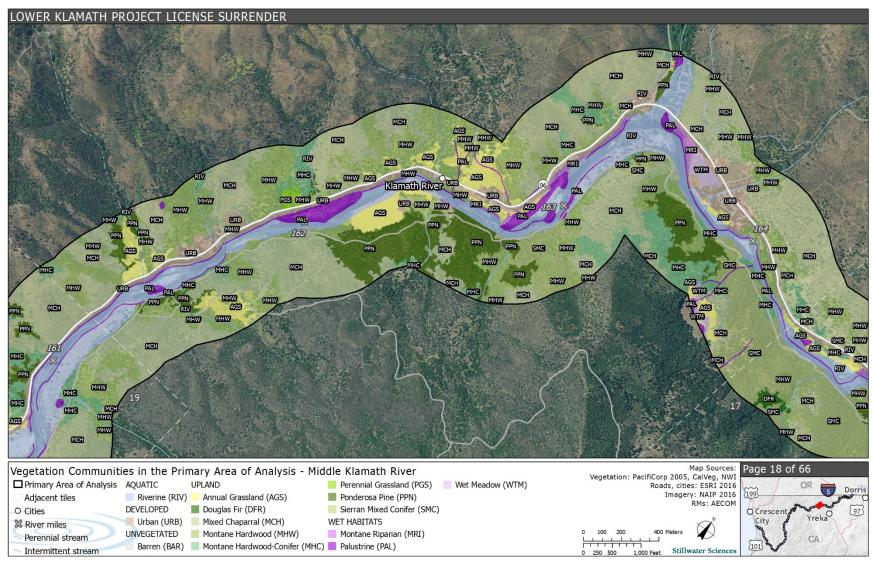


Figure G-18. Vegetation Communities and Habitat Types in the Primary Area of Analysis.

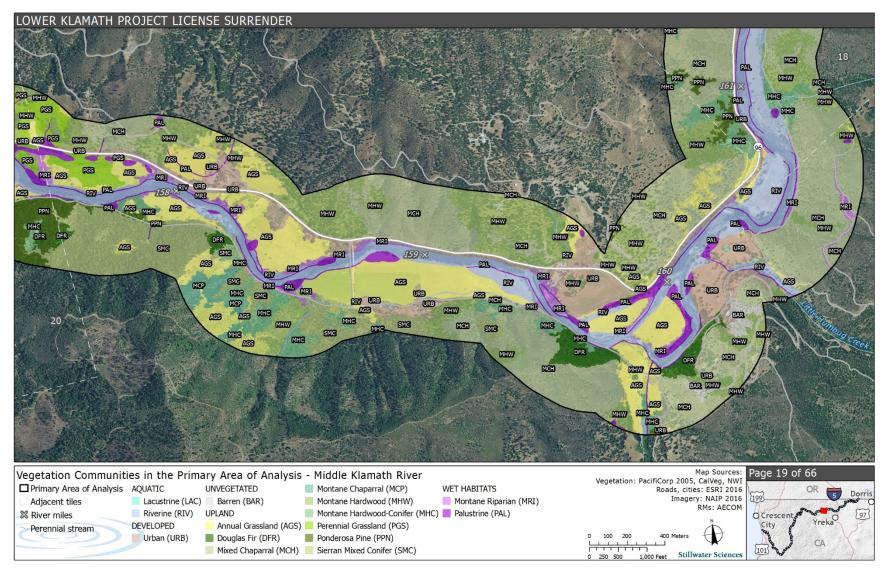


Figure G-19. Vegetation Communities and Habitat Types in the Primary Area of Analysis.

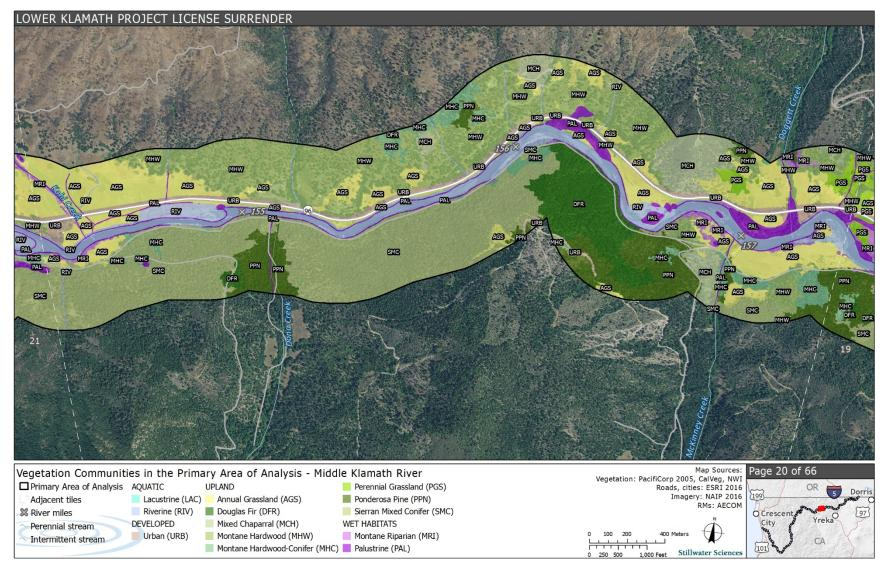


Figure G-20. Vegetation Communities and Habitat Types in the Primary Area of Analysis.

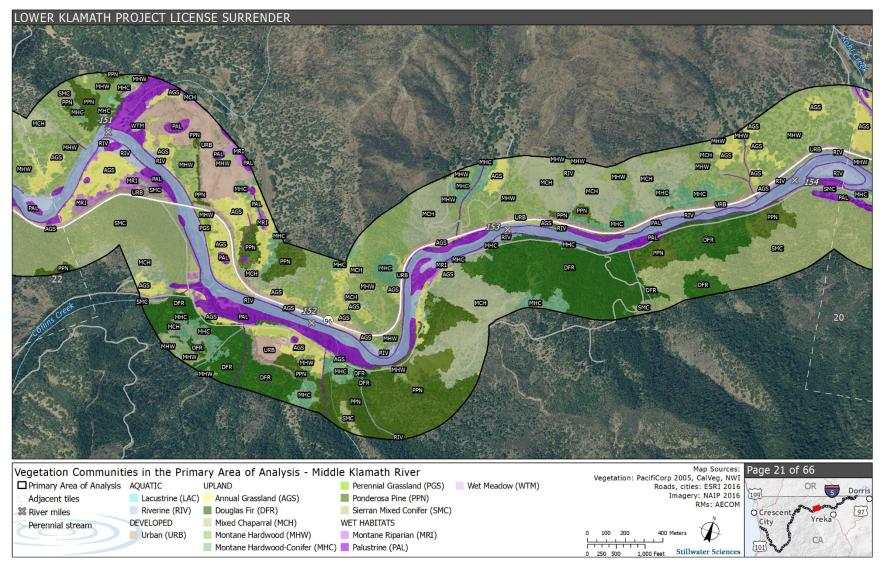


Figure G-21. Vegetation Communities and Habitat Types in the Primary Area of Analysis.

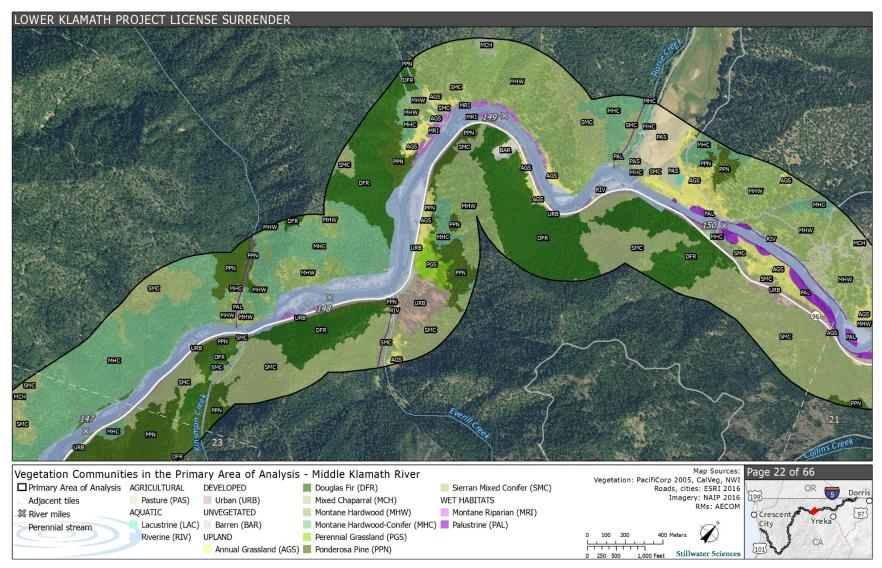


Figure G-22. Vegetation Communities and Habitat Types in the Primary Area of Analysis.

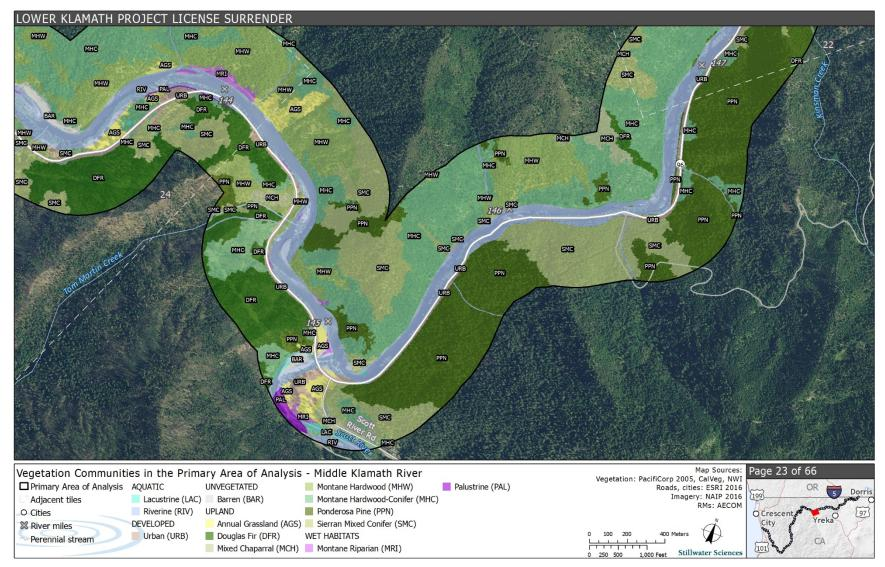


Figure G-23. Vegetation Communities and Habitat Types in the Primary Area of Analysis.

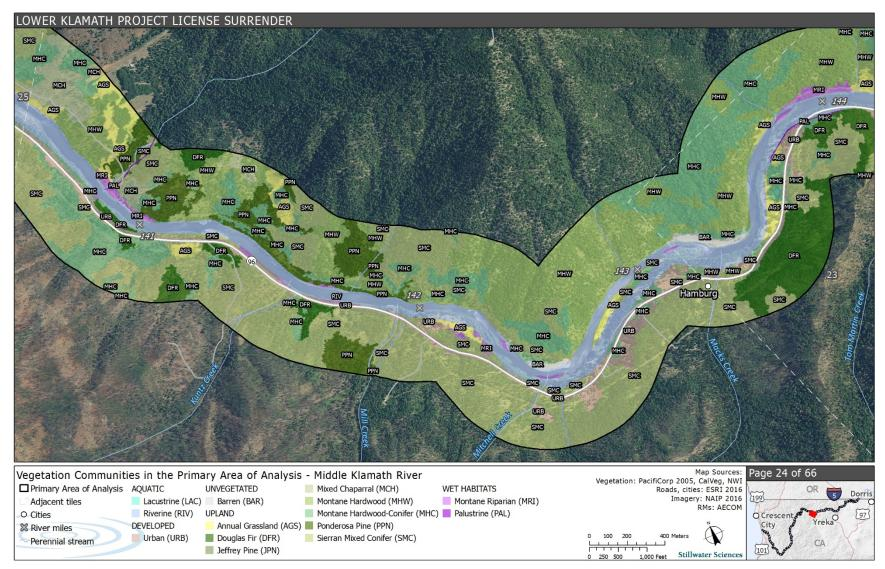


Figure G-24. Vegetation Communities and Habitat Types in the Primary Area of Analysis.

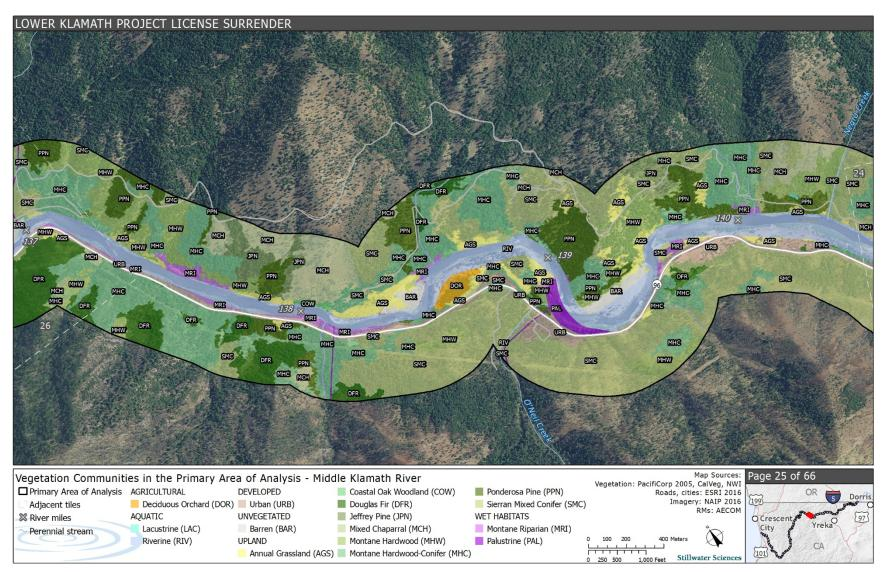


Figure G-25. Vegetation Communities and Habitat Types in the Primary Area of Analysis.

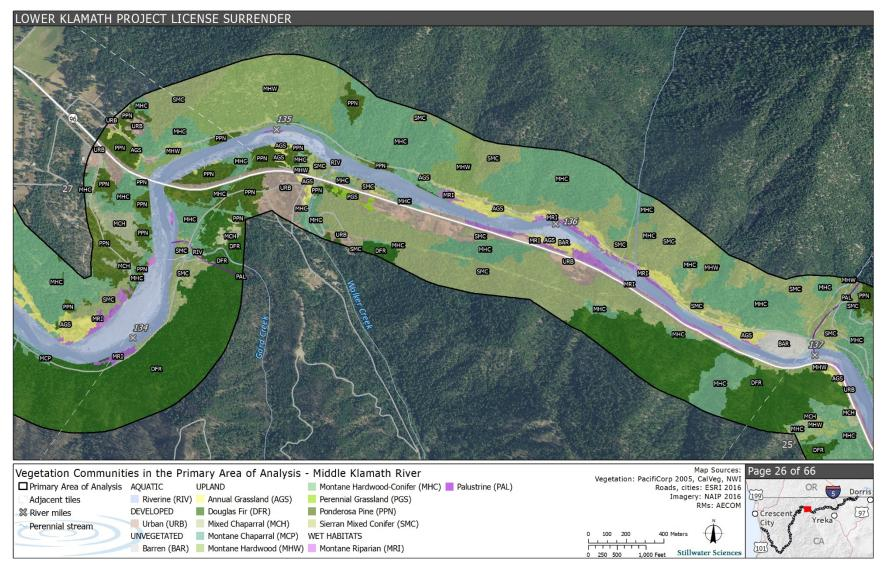


Figure G-26. Vegetation Communities and Habitat Types in the Primary Area of Analysis.

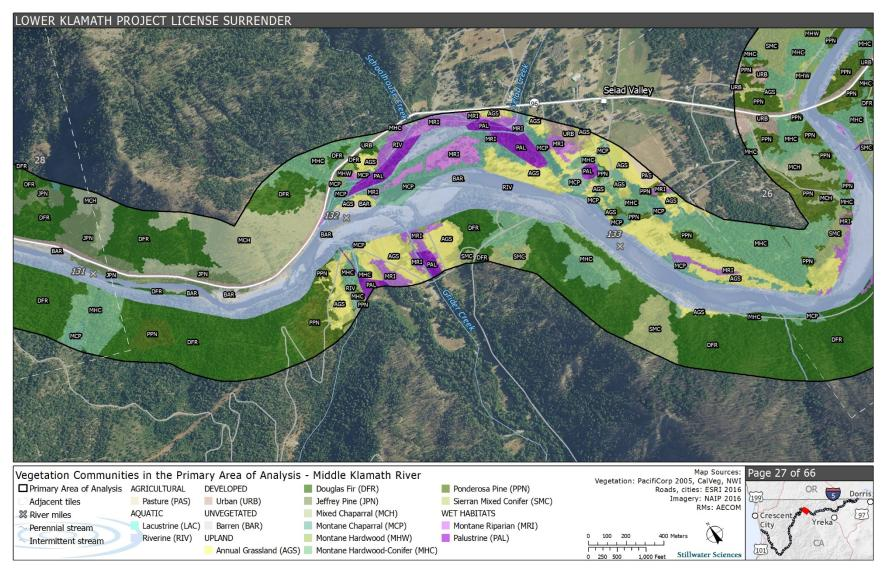


Figure G-27. Vegetation Communities and Habitat Types in the Primary Area of Analysis.

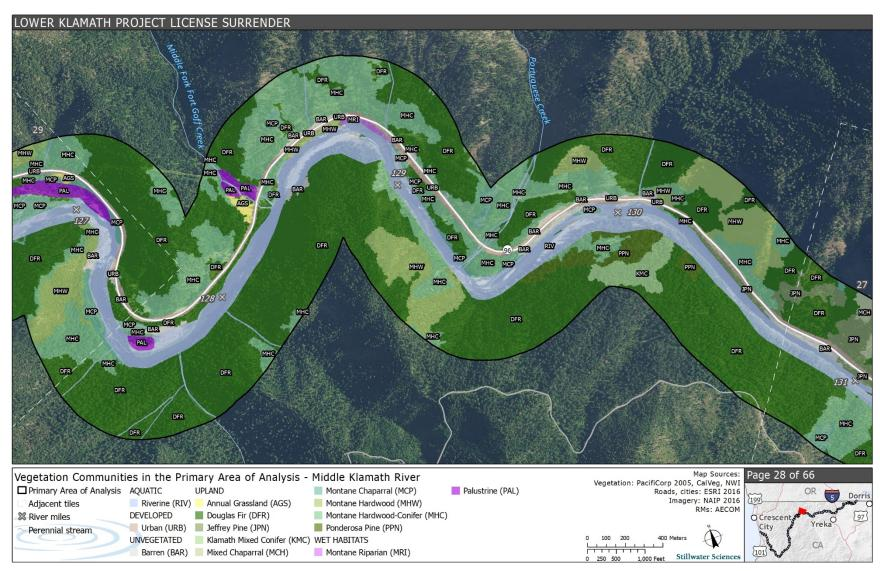


Figure G-28. Vegetation Communities and Habitat Types in the Primary Area of Analysis.

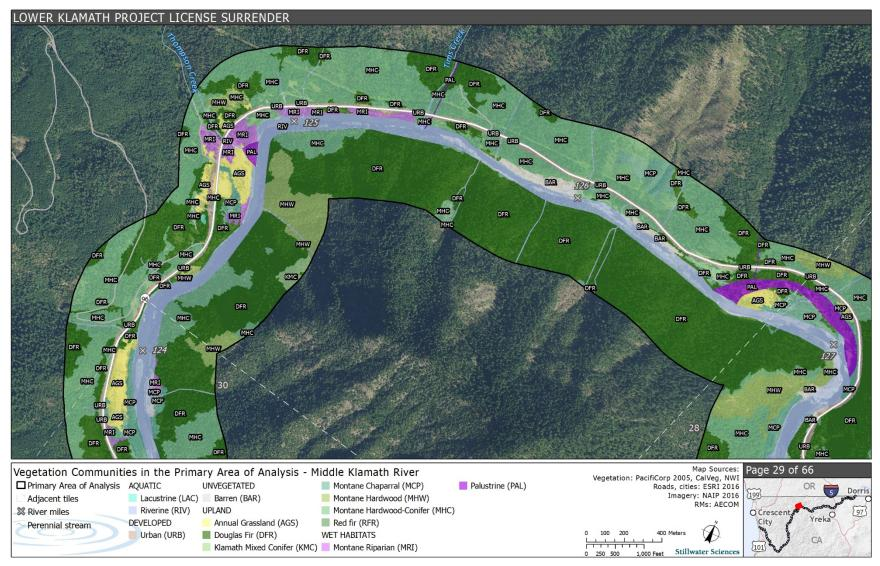


Figure G-29. Vegetation Communities and Habitat Types in the Primary Area of Analysis.

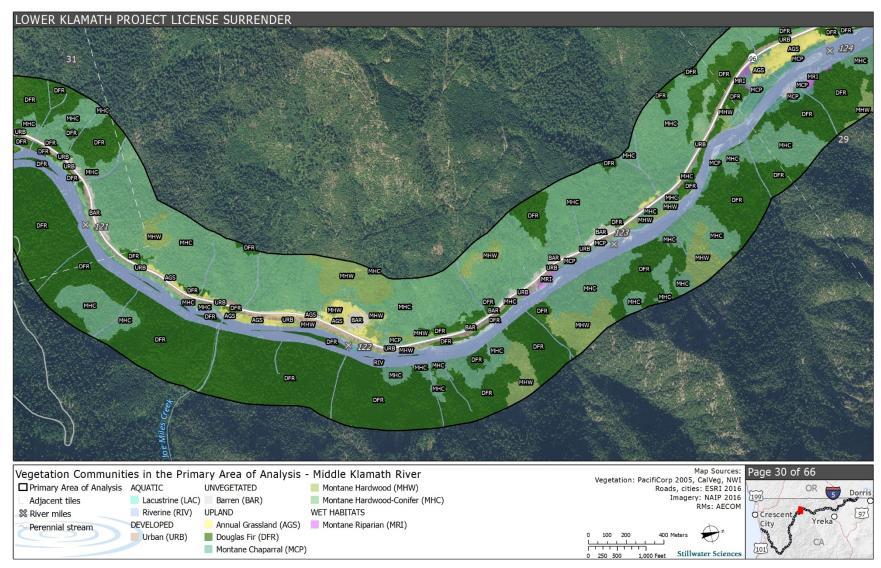


Figure G-30. Vegetation Communities and Habitat Types in the Primary Area of Analysis.

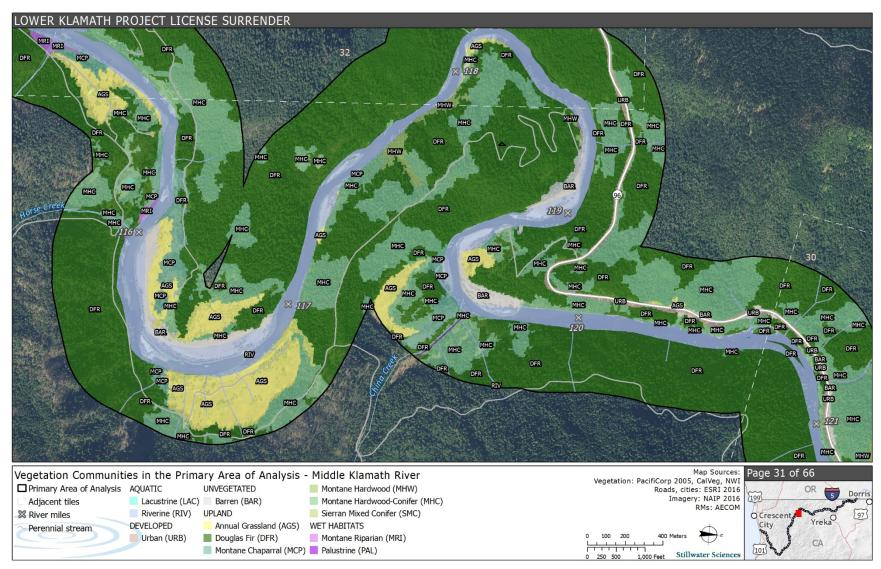


Figure G-31. Vegetation Communities and Habitat Types in the Primary Area of Analysis.

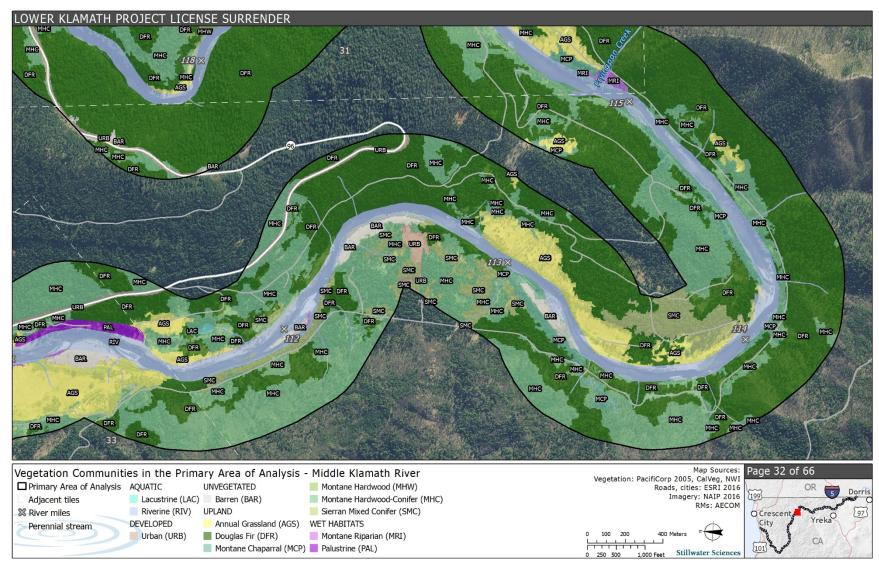


Figure G-32. Vegetation Communities and Habitat Types in the Primary Area of Analysis.

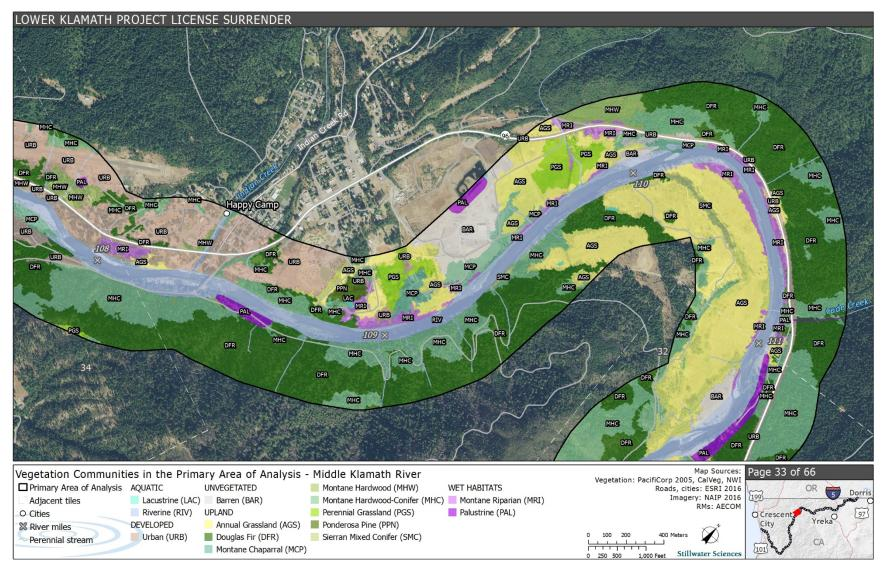


Figure G-33. Vegetation Communities and Habitat Types in the Primary Area of Analysis.

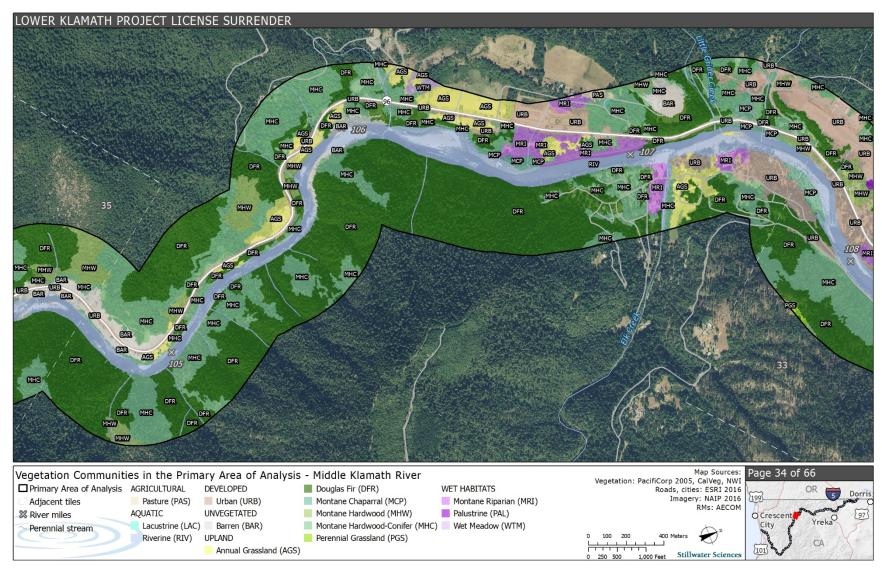


Figure G-34. Vegetation Communities and Habitat Types in the Primary Area of Analysis.

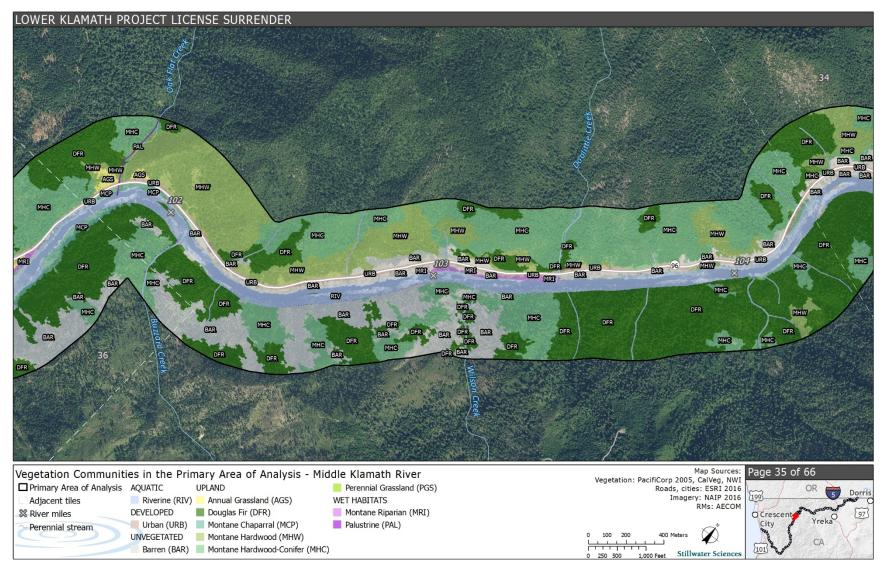


Figure G-35. Vegetation Communities and Habitat Types in the Primary Area of Analysis.

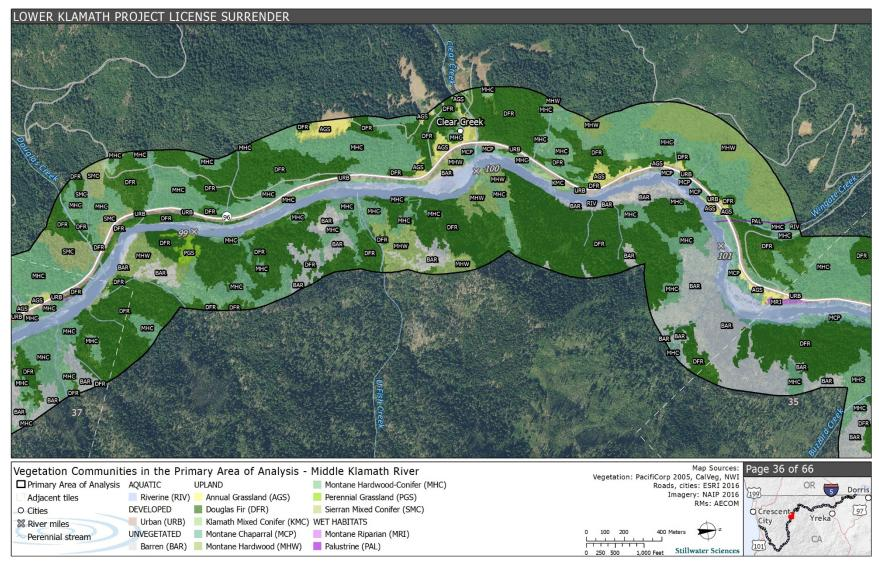


Figure G-36. Vegetation Communities and Habitat Types in the Primary Area of Analysis.

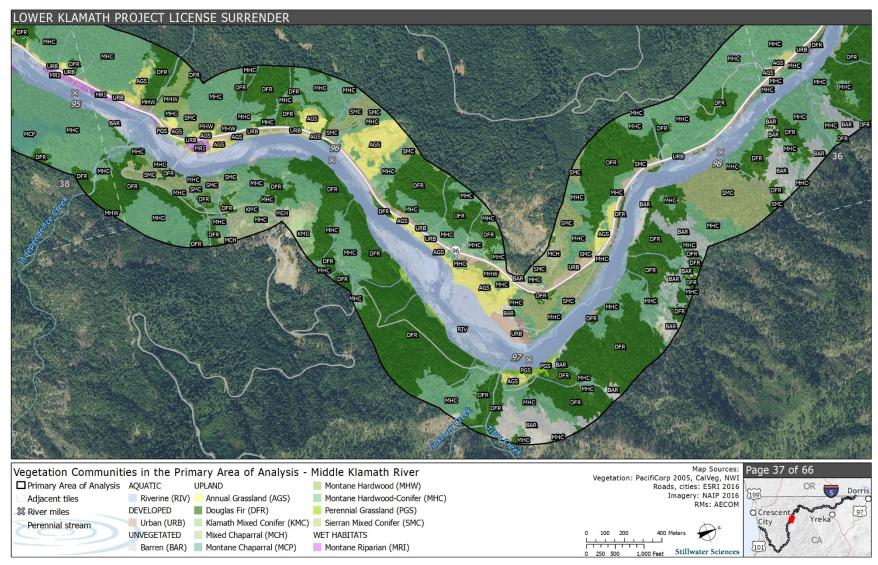


Figure G-37. Vegetation Communities and Habitat Types in the Primary Area of Analysis.

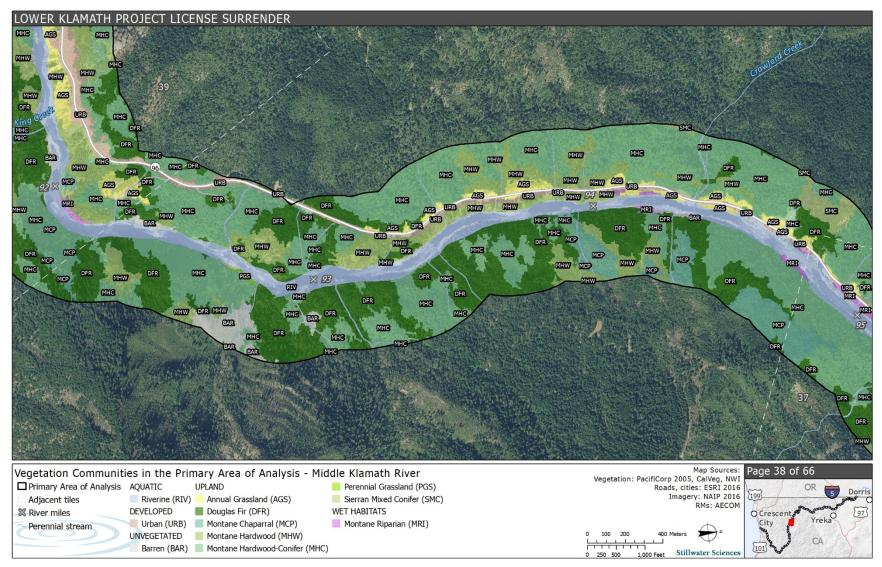


Figure G-38. Vegetation Communities and Habitat Types in the Primary Area of Analysis.

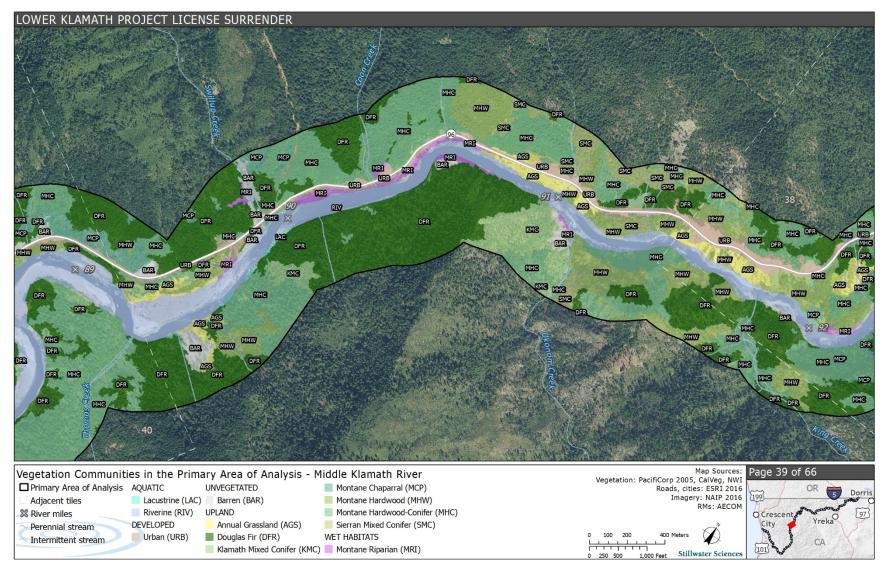


Figure G-39. Vegetation Communities and Habitat Types in the Primary Area of Analysis.

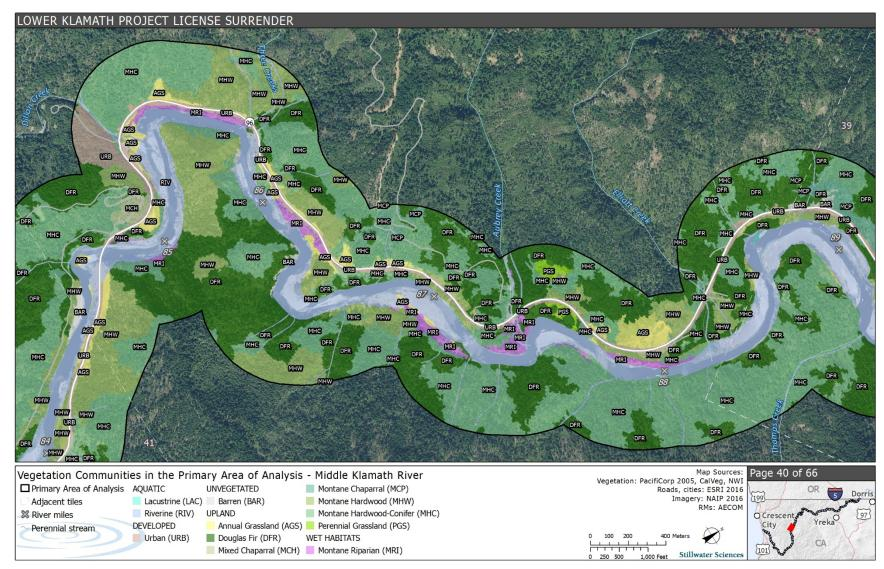


Figure G-40. Vegetation Communities and Habitat Types in the Primary Area of Analysis.

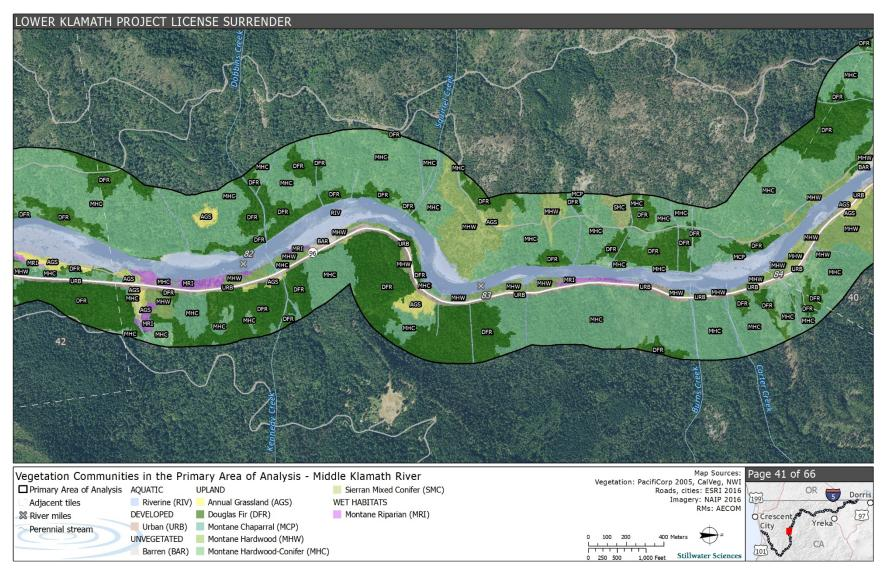


Figure G-41. Vegetation Communities and Habitat Types in the Primary Area of Analysis.

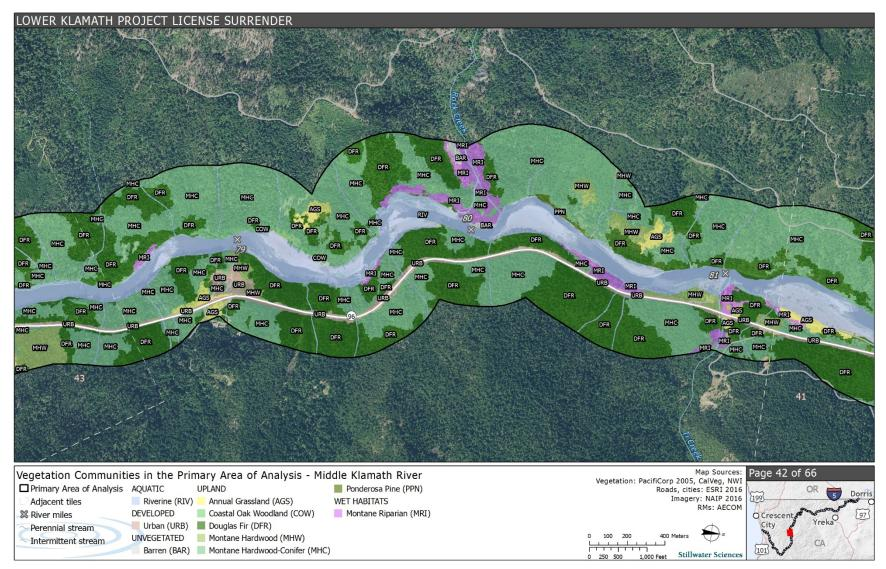


Figure G-42. Vegetation Communities and Habitat Types in the Primary Area of Analysis.

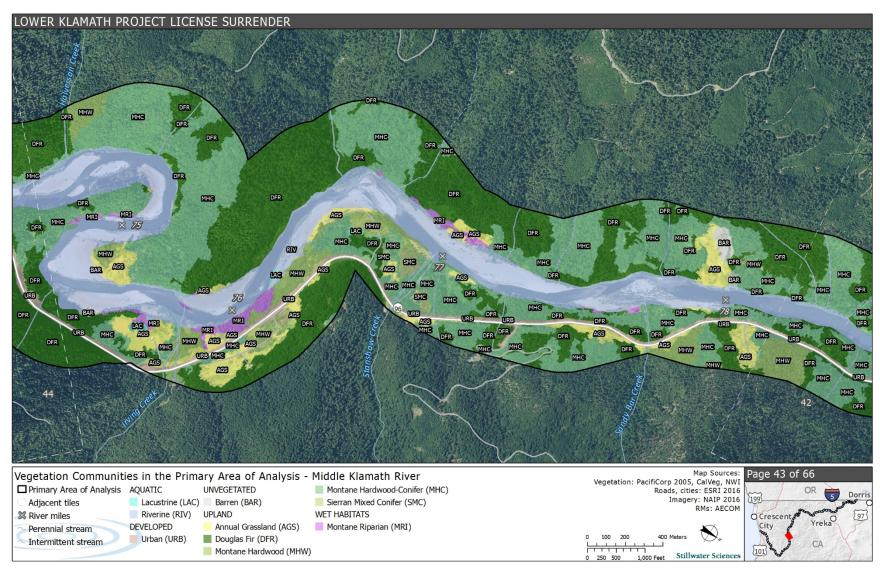


Figure G-43. Vegetation Communities and Habitat Types in the Primary Area of Analysis.

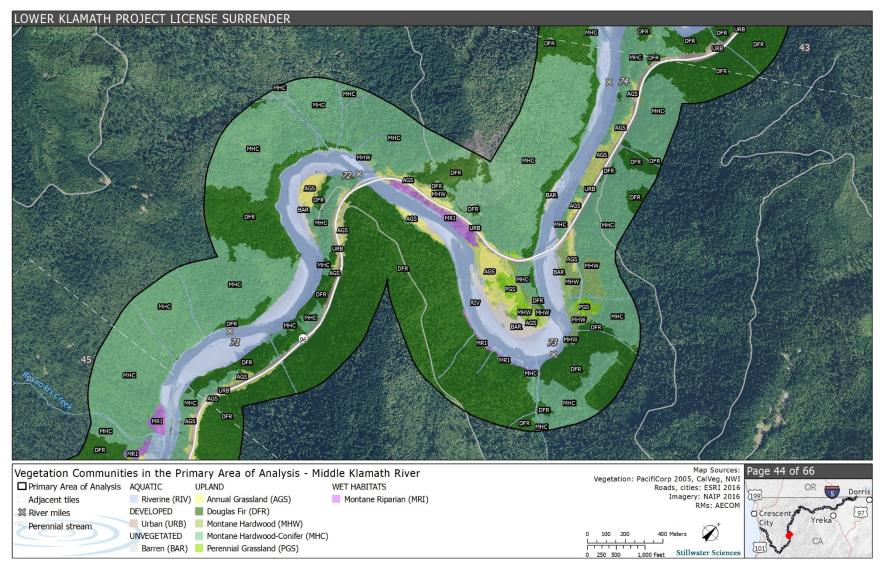


Figure G-44. Vegetation Communities and Habitat Types in the Primary Area of Analysis.

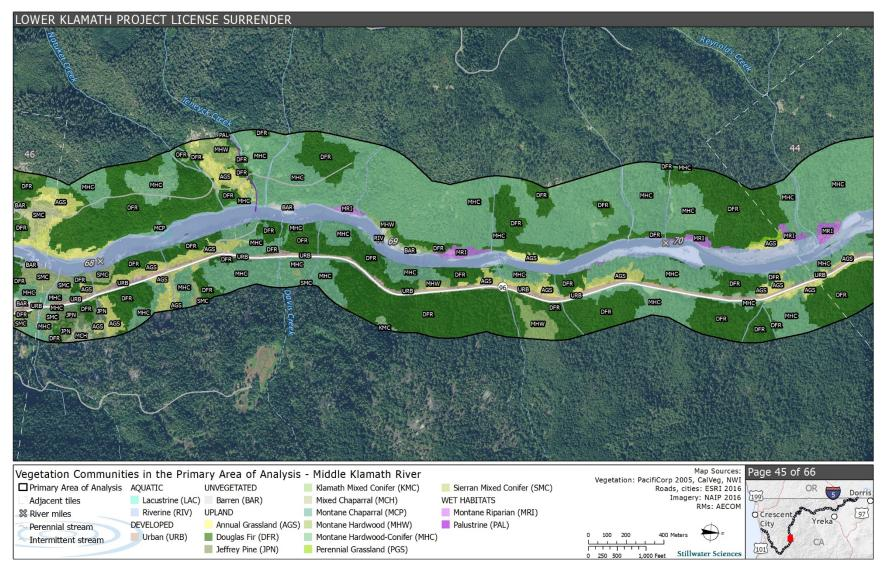


Figure G-45. Vegetation Communities and Habitat Types in the Primary Area of Analysis.

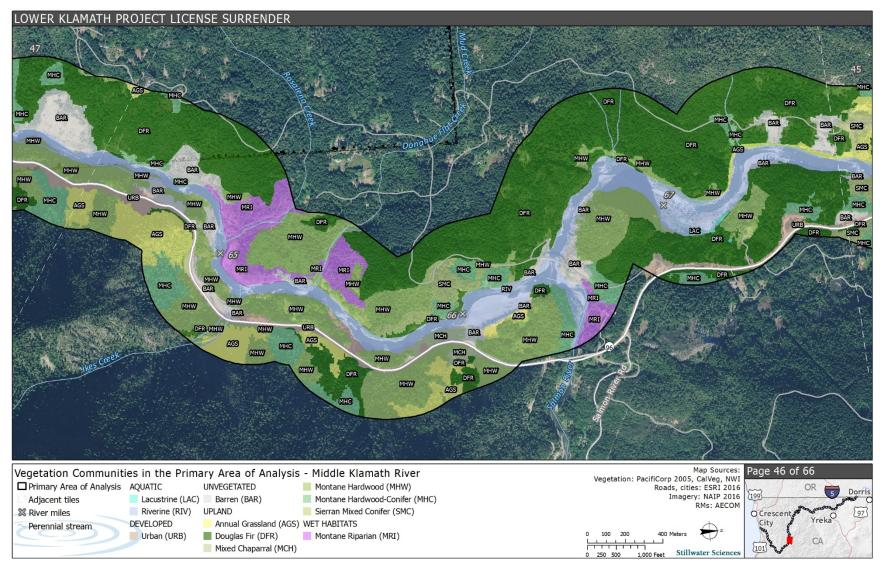


Figure G-46. Vegetation Communities and Habitat Types in the Primary Area of Analysis.

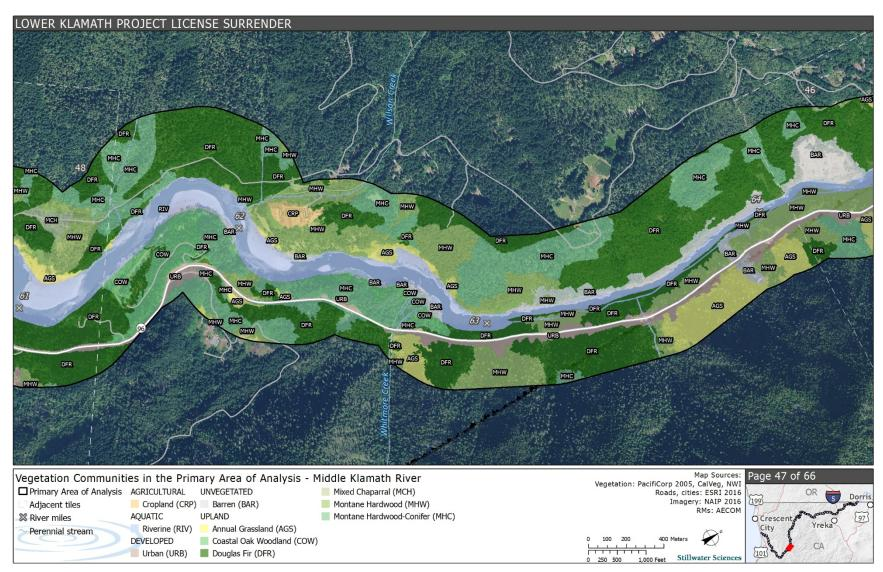


Figure G-47. Vegetation Communities and Habitat Types in the Primary Area of Analysis.

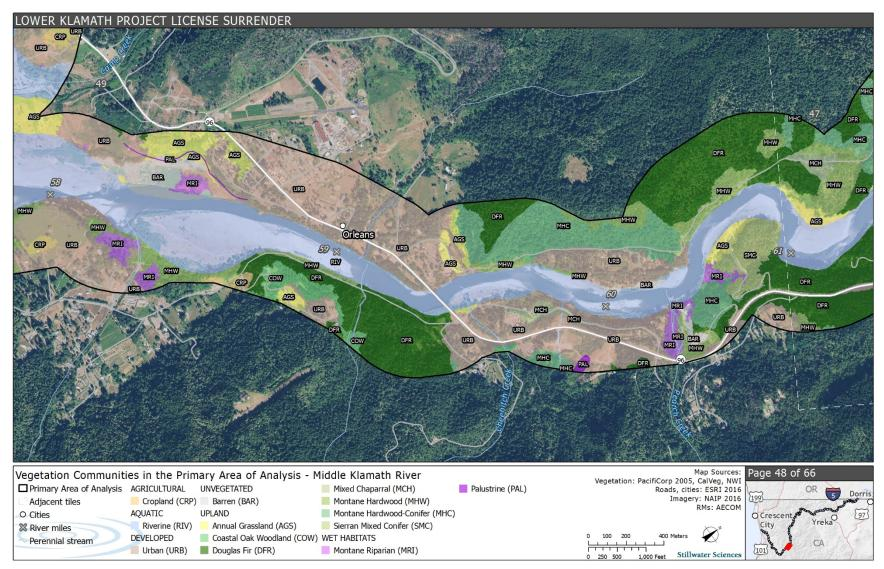


Figure G-48. Vegetation Communities and Habitat Types in the Primary Area of Analysis.

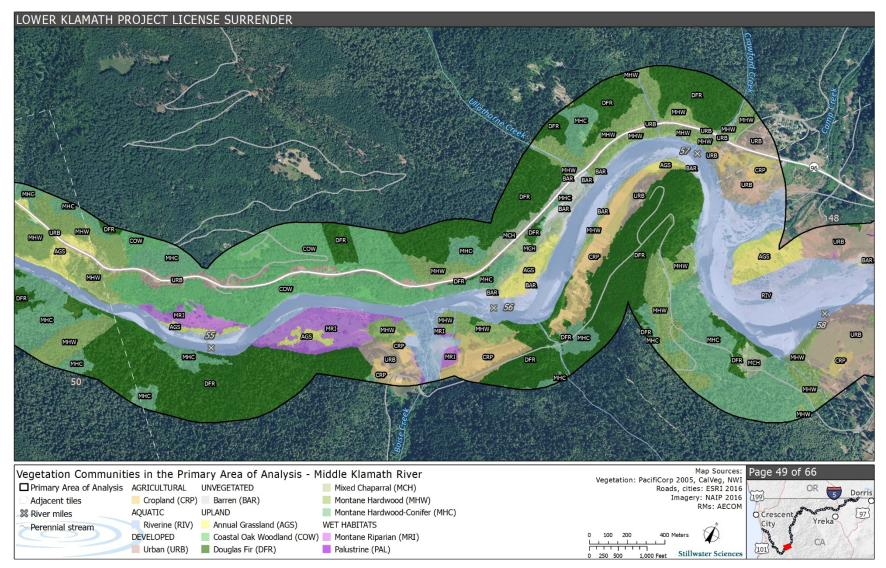


Figure G-49. Vegetation Communities and Habitat Types in the Primary Area of Analysis.

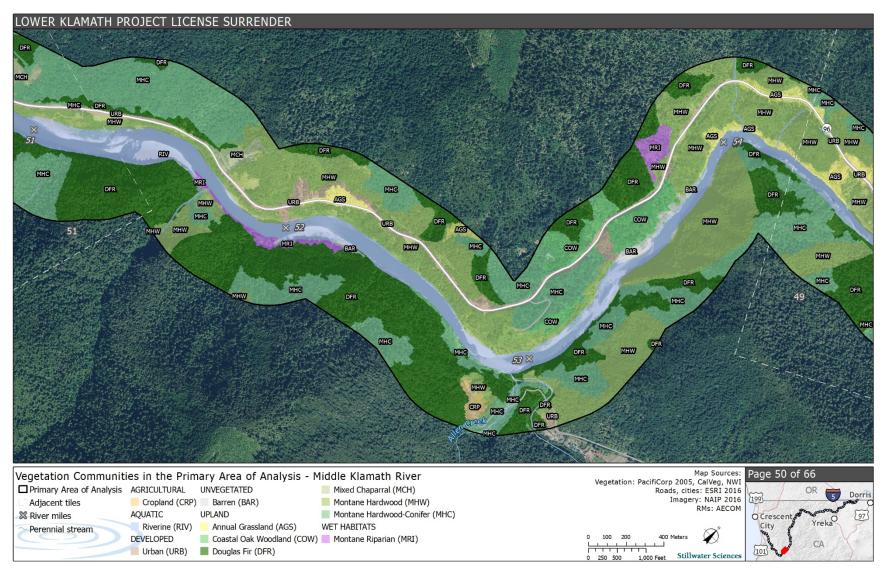


Figure G-50. Vegetation Communities and Habitat Types in the Primary Area of Analysis.

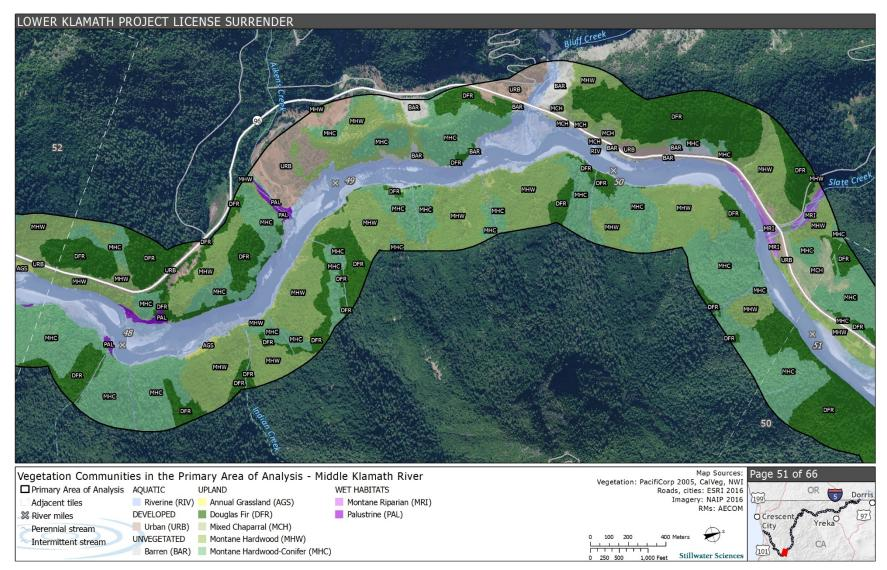


Figure G-51. Vegetation Communities and Habitat Types in the Primary Area of Analysis.

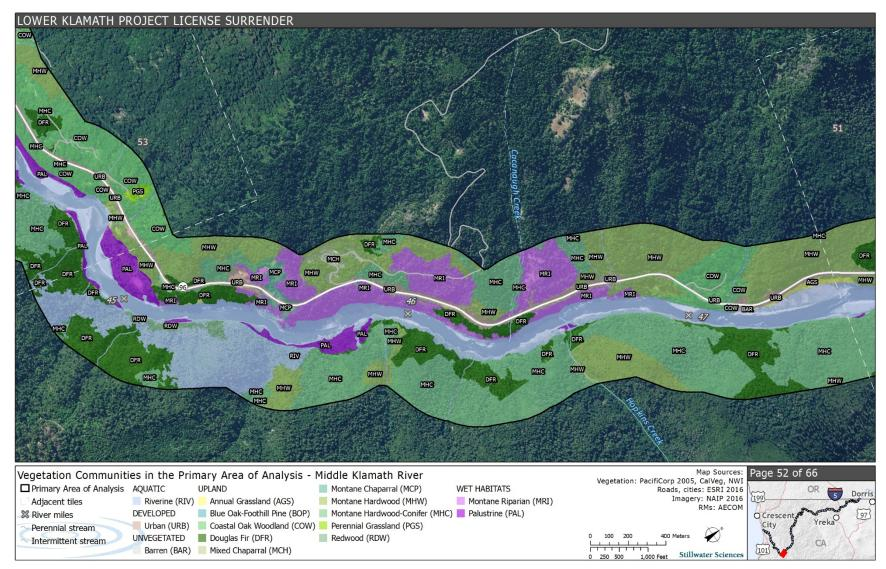


Figure G-52. Vegetation Communities and Habitat Types in the Primary Area of Analysis.

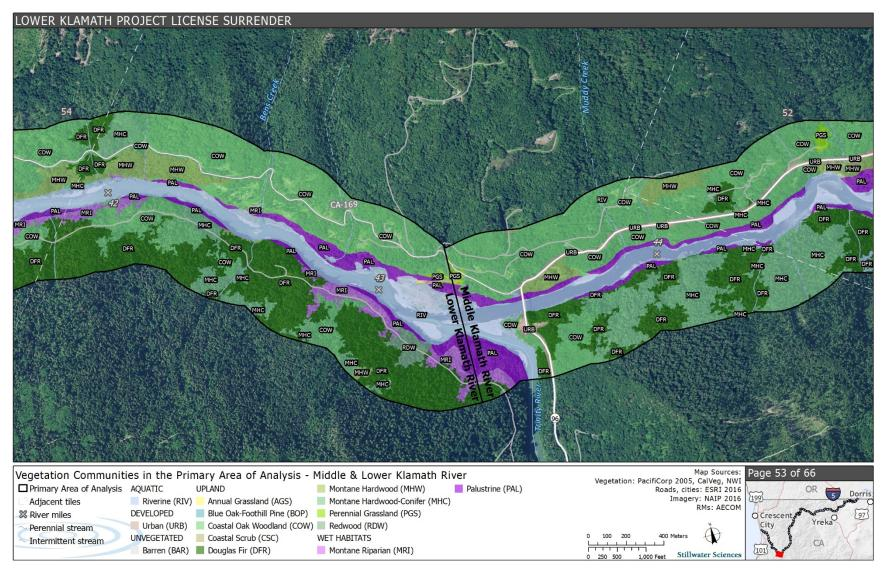


Figure G-53. Vegetation Communities and Habitat Types in the Primary Area of Analysis.

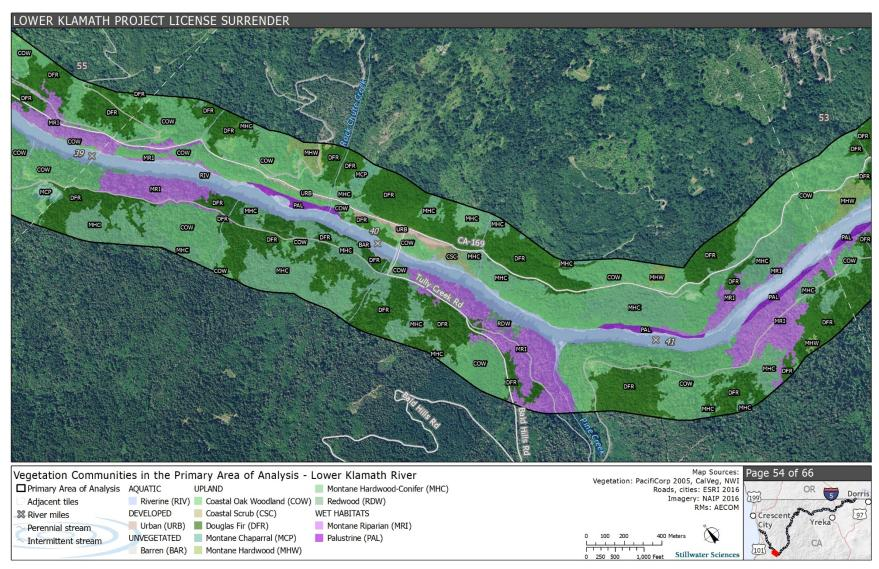


Figure G-54. Vegetation Communities and Habitat Types in the Primary Area of Analysis.

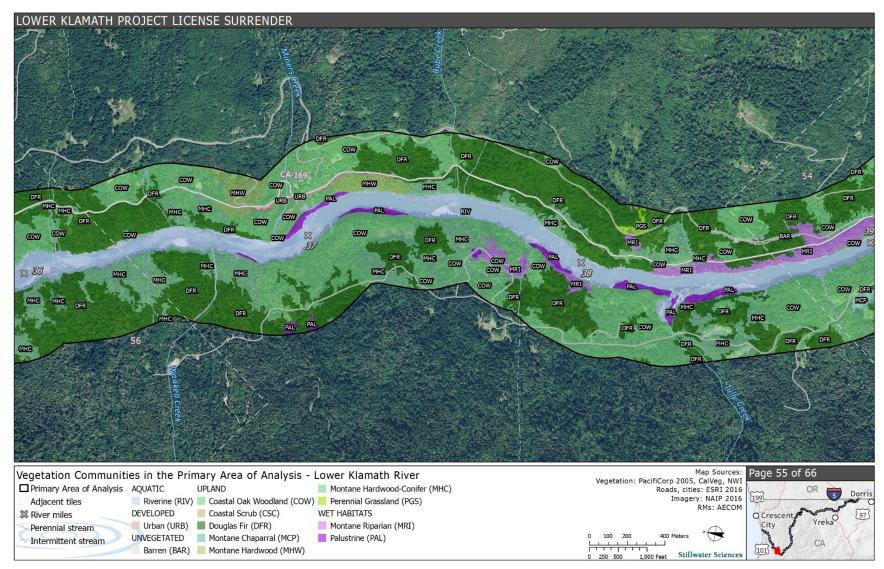


Figure G-55. Vegetation Communities and Habitat Types in the Primary Area of Analysis.

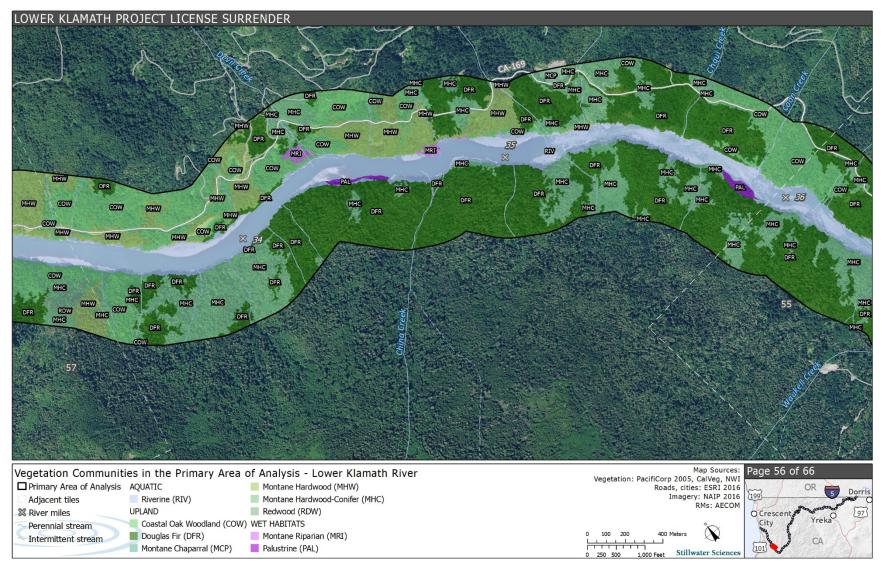


Figure G-56. Vegetation Communities and Habitat Types in the Primary Area of Analysis.

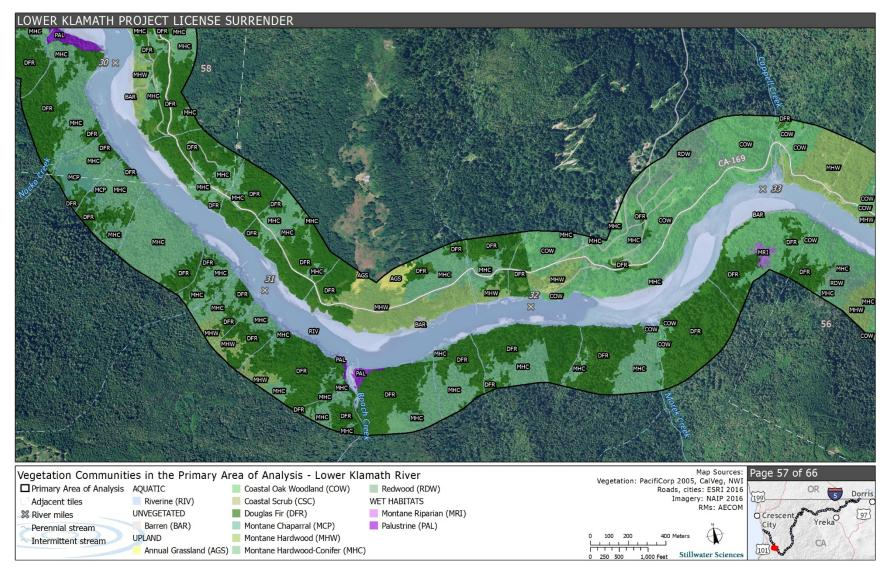


Figure G-57. Vegetation Communities and Habitat Types in the Primary Area of Analysis.

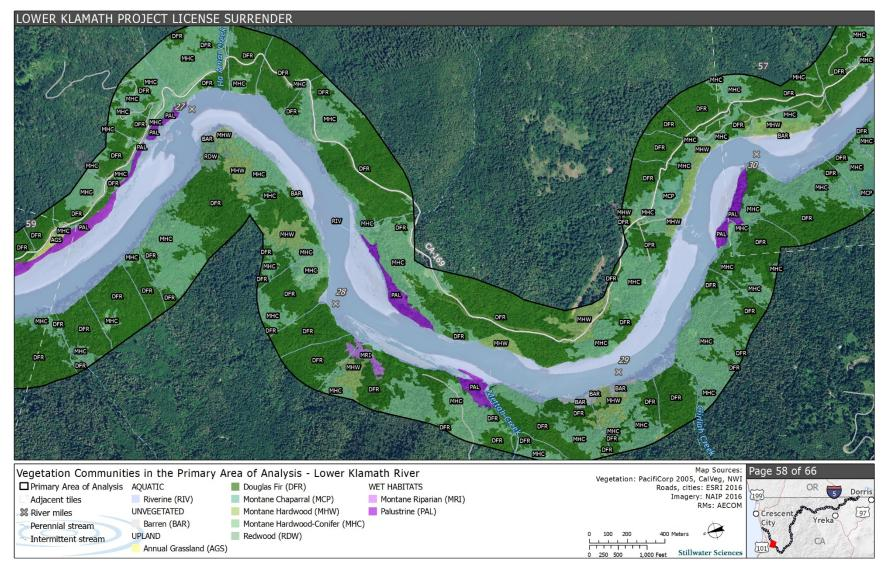


Figure G-58. Vegetation Communities and Habitat Types in the Primary Area of Analysis.

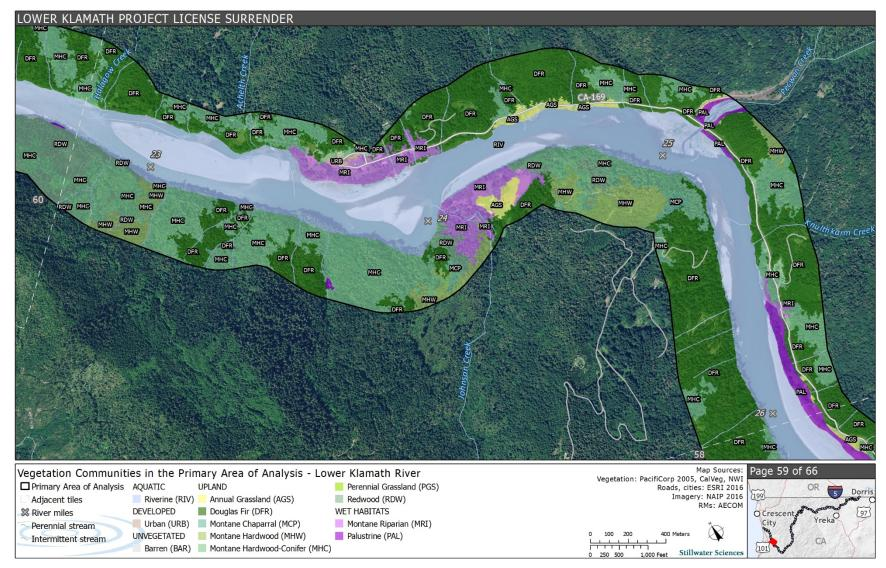


Figure G-59. Vegetation Communities and Habitat Types in the Primary Area of Analysis.

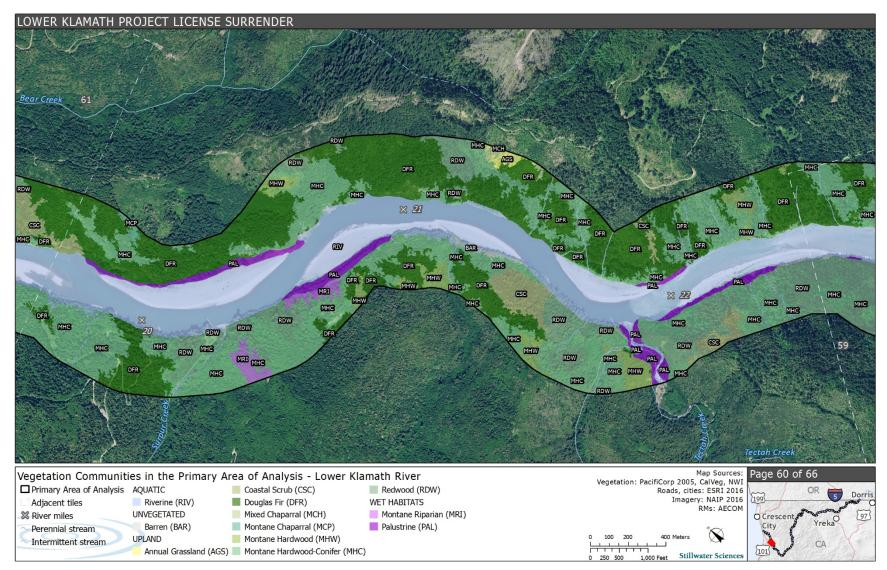


Figure G-60. Vegetation Communities and Habitat Types in the Primary Area of Analysis.

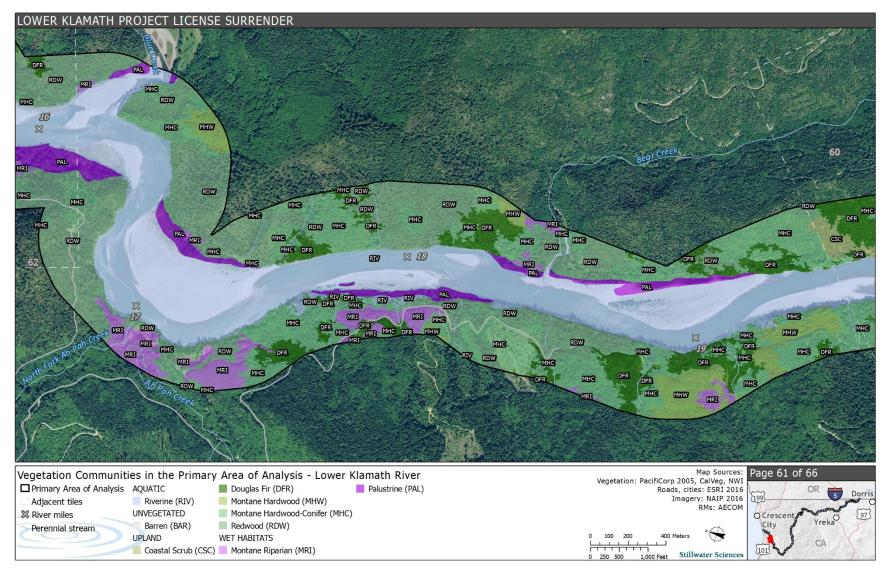


Figure G-61. Vegetation Communities and Habitat Types in the Primary Area of Analysis.

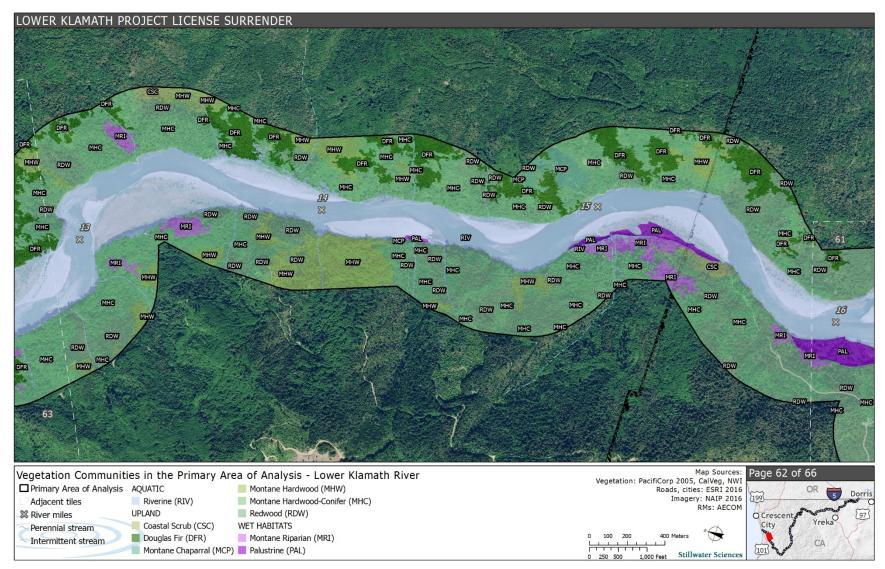


Figure G-62. Vegetation Communities and Habitat Types in the Primary Area of Analysis.

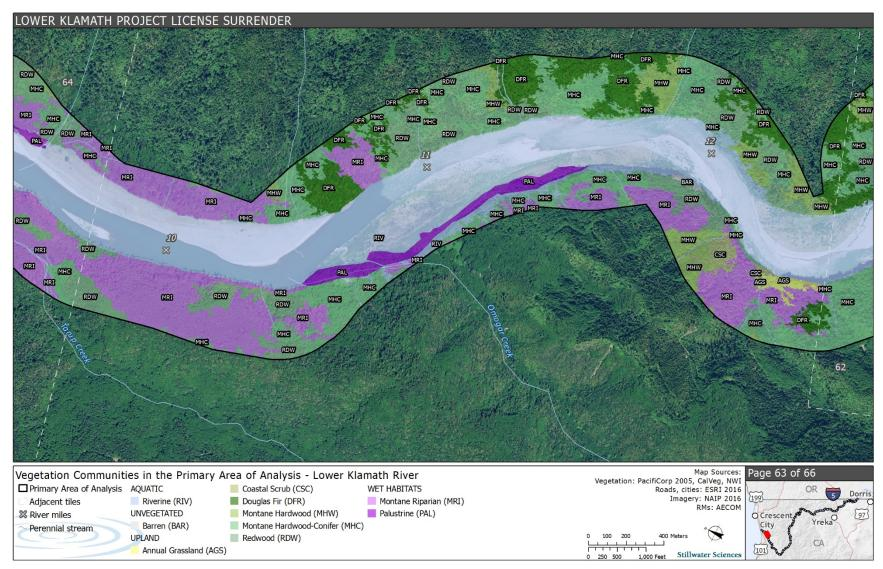


Figure G-63. Vegetation Communities and Habitat Types in the Primary Area of Analysis.

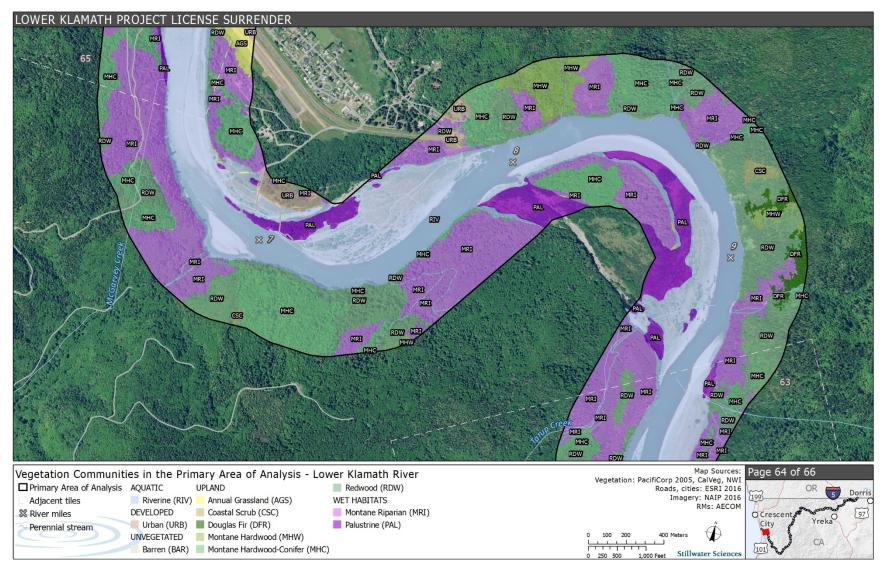


Figure G-64. Vegetation Communities and Habitat Types in the Primary Area of Analysis.

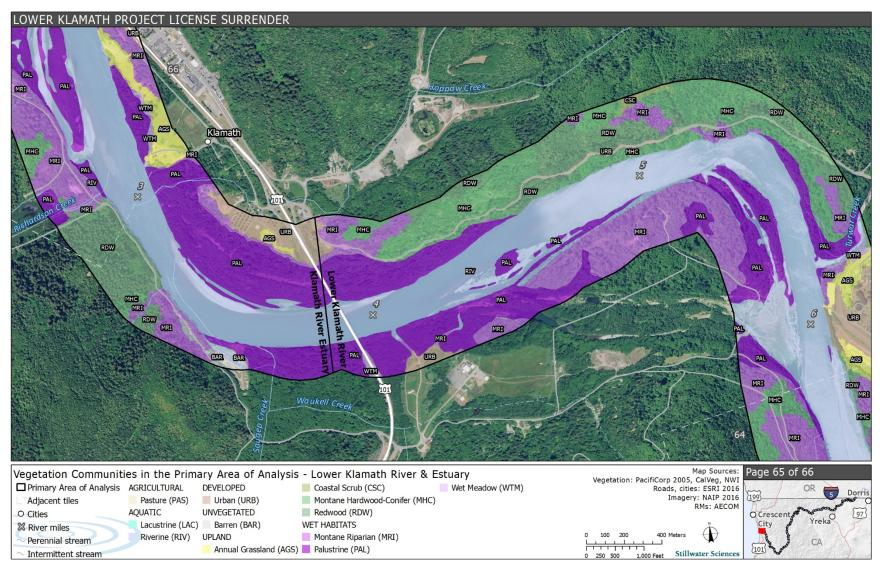


Figure G-65. Vegetation Communities and Habitat Types in the Primary Area of Analysis.

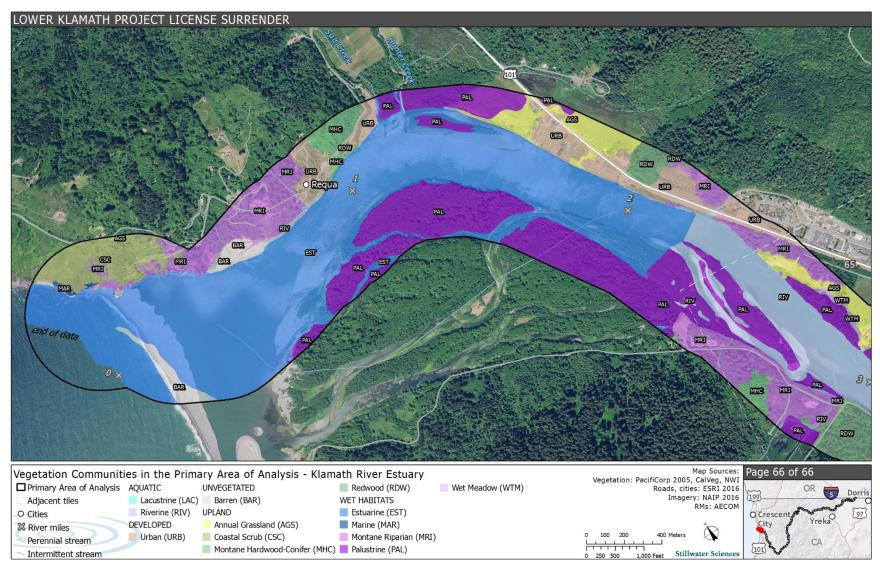


Figure G-66. Vegetation Communities and Habitat Types in the Primary Area of Analysis.

This page left blank intentionally.