1	JOHN HERRICK, ESQ., S.B. #139125						
2	Attorney at Law 4255 Pacific Avenue, Suite 2						
3	Stockton, CA 95207 Telephone: (209) 956-0150						
4	Fax: (209) 956-0154						
5	Attorney for MARK and VALLA DUNKEL  DEAN RUIZ - SBN #213515 Harris, Perisho & Ruiz 3439 Brookside Road, Suite 210						
6							
7	Stockton, CA 95210 Telephone: (209) 957-4254						
8	Facsimile: (209) 957-5338 E-mail: dean@hpllp.com						
9	Attorneys for CENTRAL DELTA WATER AGENCY						
10	and SOUTH DELTA WATER AGENCY						
11							
12	BEFORE THE CALIFORNIA						
13	STATE WATER RESOURCES CONTROL BOARD						
14							
15	In the Matter of Draft Cease and Desist  DECLARATION OF DANTE JOHN  NOTE: 1 Properties of Draft Cease and Desist  DECLARATION OF DANTE JOHN						
16	Order No. 2009-00XX-DWR Against MARK and VALLA DUNKEL  ) NOMELLINI, SR., IN SUPPORT OF MOTION TO RE-OPEN DUNKEL CDO						
17	) HEARING )						
18	)						
19	I, Dante John Nomellini, Sr. declare under penalty of perjury as follows:						
20	1. I am an attorney licensed by the State of California. My Bar Membership Number						
21	is 40992 and my status is active. I have a Bachelor of Science in Civil Engineering and other						
22	qualifications relevant to these proceedings as per the Statement of Qualifications attached hereto						
23	as Exhibit Dunkel DJN 1.						
24	2. The testimony of Stephen R. Wee (Exhibit MSS 1) submitted on behalf of the						
25	Modesto Irrigation District, State Water Contractors and San Luis Delta-Mendota Water						
26	Authority provides at page 3, lines 5-8 that as a result of the December 14, 1909, Deed from						
27	E.W.S. Woods to Jessie L. Wilhoit and Mary L. Douglass (Exhibit MSS 1H) the Dunkel parcel						
28	lost contiguity with Middle River and further that the deed contains no language that preserved						
	•						

riparian rights.

- 3. Mr. Wee's testimony misrepresents the content of the subject deed. Attached hereto as Exhibit Dunkel DJN 2 is a true and correct copy of the December 14, 1909 deed from E.W.S. Woods and Alice M. Woods (his wife) to Jessie L. Wilhoit and Mary L. Douglass. I ordered this copy directly from the San Joaquin County Recorder's Office and it appears to be the same as Mr. Wee's Exhibit MSS 1H. The deed was recorded December 14, 1909, in Book A of Deeds, Vol. 182, page 400. The description on page 400 of the deed runs along the center of a main irrigation canal to the "right bank of Middle River; thence meandering the right bank of said Middle River up stream to the center of the cross levee,". Since the parcel runs along the bank of Middle River, there is clearly no separation or disconnect from the river.
- 4. The prior deed in the chain of title submitted by Mr. Wee is MSS Exhibit 1F. It is a deed from James Reid Stewart, James Clark Bunten and Sir James King to John N. Woods and E.W.S. Woods. The deed is dated June 8, 1891, and recorded June 17, 1891, in Book A, Vol. 74, page 289. Both John N. Woods and E.W.S. Woods have ownership interests in the property. In concluding that the December 14, 1909, Deed (Exhibit MSS 1H) caused a break in the contiguity of the Dunkel parcel with Middle River Mr. Wee has ignored the fact that only a partial undivided interest in the parcel was conveyed and that the interest of John N. Woods remained with no creation of any new parcel. Such a transfer does not constitute a basis for severance of a riparian right.
- 5. The next document in the chain of title listed by Mr. Wee in Exhibit MSS 1B is the Decree of Distribution for the Estate of John N. Woods. Mr. Wee did not include a copy and there is no reference in his testimony to said Decree of Distribution. A true and correct copy of the Decree of Distribution for the Estate of John N. Woods is attached hereto as Exhibit Dunkel DJN 3. The Decree is dated December 28, 1909, and recorded December 28, 1909, in Book D, Vol. 181, p. 131. The Decree reflects that John N. Woods died on December 4, 1906, that his legatees were Jessie Lee Wilhoit and Mary L. Douglass, that there was a partnership between the Decedent John N. Woods and E.W.S. Woods named "Woods Bros.", that E.W.S. Woods has settled the affairs of the partnership and "That said E.W.S. Woods has made such grants and

conveyances of his interest in certain portions of said copartnership property of Woods Bros., and said petitioners, Jessie Lee Wilhoit and Mary L. Douglass as residuary legatees under the last will and testament of said John N. Woods, deceased, have made to said E.W.S. Woods such grants and conveyances that the residue of the estate of said John N. Woods deceased, consists of the properties hereinafter particularly described."

The parcel erroneously claimed by Mr. Wee as having lost contiguity to Middle River by way of the December 14, 1909, Deed (Exhibit MSS 1H) is the same parcel described in Real Property Schedule D of the Decree of Distribution as part of the remaining residue of the Estate of John N. Woods passing to Jessie Lee Wilhoit and Mary L. Douglass in equal shares. Mr. Wee has chosen to overlook the following: First, until the Decree was entered transferring the interest of decedent John N. Woods there was no transfer of a separate parcel which could have caused a loss of contiguity. Second, since the Decree effectuated the partitioning of the property jointly owned by John N. Woods and E.W.S. Woods, there could be no basis for severance of riparian rights absent a specific determination of such in the Decree confirming such partition of which there is none. Third, the description of the parcel conveyed like that in the December 14, 1909, Deed (Exhibit MSS 1H and Exhibit Dunkel DJN 2) runs along the center of a main irrigation canal to the "right bank of Middle River; thence meandering the right bank of said Middle River upstream, to the center of the cross levee," and thus there is no physical separation from Middle River.

- 6. As to Mr. Wee's statement that the December 14, 1909, Deed contains no language that preserved riparian rights, Mr. Wee treats the language "Together with all and singular the tenements, hereditaments and appurtenances thereunto belonging or in anywise appertaining, and the reversions, remainder and remainders, rents, issues and profits hereof. . . ." as not including riparian rights. The intent of the Grantors is obvious that all of their interest including riparian water rights was being conveyed.
- 7. The subsequent acts give further confirmation that there was no intent to withhold or sever the riparian rights by way of the December 14, 1909, deed or otherwise. Woods Irrigation Co. was formed on December 17, 1909, three days after the Deed from E.W.S. and

Alice Woods of their partial interest to Jessie L. Wilhoit and Mary L. Douglass and eleven days prior to the Decree of Distribution conveying the decedent, John N. Woods' interest to Jessie L. Wilhoit and Mary L. Douglass. (See attached Exhibit Dunkel DJN 4 printout from Secretary of State.)

- 8. The September 29, 1911, Agreement (Exhibit MSS 1K) between Jessie Lee Wilhoit and Mary L. Douglass as parties of the first part and Woods Irrigation Co. confirms the intent to have Woods Irrigation Co. operate and maintain the irrigation system and drainage system serving their property.
- 9. The Scptember 29, 1911, contract to furnish water between the Woods Irrigation Co. and Jessie Lee Wilhoit and Mary L. Douglass (Exhibit MSS 1L) gives further confirmation that there was no intent to sever the riparian rights.
- 10. John Newton Woods and E.W.S. Woods (Ezekiel Williamson Smith Woods aka "Smithy") were brothers. Exhibit Dunkel DJN 5 includes biographical sketches for both John Newton Woods and E.W.S. Woods excerpted from the History of San Joaquin County by George H. Tinkham, pages 344 through 351. When John N. Woods died on December 4, 1906, it was clear that his interests in real property held with his brother would in major part go to his daughters, Jessie Lee Wilhoit and Mary L. Douglass. The obvious need for the Woods Irrigation Co. was to operate and maintain the irrigation and drainage systems which would jointly serve the retained properties of E.W.S. Woods and the inherited properties of Wilhoit and Douglass who wanted to subdivide and sell their inherited properties with irrigation and drainage.
- 11. Attached hereto as Exhibit Dunkel DJN 6 are copies of the documents in the Dunkel chain of title which were not submitted by Mr. Wee. There is no indication of any reservation or exception of the riparian rights.
- 12. Exhibit Dunkel DJN 7 is a map entitled Map of Woods Bros. Lands and Reclamation District 524. The map is apparently undated, but a timeframe for it can be determined. In the upper right hand portion there are two parcels with the owner listed as Est. J.D. Peters. Exhibit Dunkel DJN 8 includes two San Joaquin County Assessor maps dated 1908 and 1911. The maps for 1909 and 1910 are missing from the San Joaquin County Historical

Museum where these were obtained. The 1908 Assessor map lists J.D. Peters as the owner of these same two parcels, but the 1911 map lists Genevieve G.P. Six" as the owner.

A search of the San Joaquin County Court and Recorder Office records indicates that "Joseph D. Peters" died on May 14, 1907. Exhibit Dunkel DJN 9 is a copy of the Death Certificate. The filings for his probate indicate that Joseph D. Peters owned the parcel of land indicated on the 1908 Assessors Map as being owned by "J.D. Peters". The Decree of Distribution for the Estate of Joseph D. Peters is dated November 23, 1908, and therein, Genevieve G.P. Six has this same parcel distributed to her. Exhibit Dunkel DJN 10 is a copy of such Decree of Distribution.

The Exhibit Dunkel DJN 7 appears to date from May 14, 1907, to November 23, 1908.

The map shows features from Middle River out over and through the lands previously owned jointly by E.W.S. Woods and J. N. Woods. These features show an extensive system, including the use of old sloughs with numerous references to a "gate." These features are obviously the system being used by the Woods Bros. to irrigate and drain their properties prior to November 1908.

Exhibit Dunkel DJN 11 is a map entitled San Joaquin Delta produced by Henderson and Billwiller Civil and Hydraulic Engineers, dated July 1914. This map shows an extensive system of canals covering (among other places) the area included in the Woods Bros. Lands Map.

which includes the area around the Woods Irrigation Co. ("WIC") diversion site as well as the subject Dunkel property. [For reference, the diversion site is near the intersection of Howard Road and Middle River.] From the blow up it is apparent that a significant slough or channel runs from Middle River at the WIC diversions, in an easterly direction, then in a northcasterly direction for approximately 1.5 to 2 miles. The Dunkel property abuts this slough or channel. Along this slough or channel there are at least three points at which canals or ditches intersect. There is one bridge crossing the slough or channel (hereinafter "slough"), as well as one which crosses one of the canals or ditches running from the slough or channel. The existence of the bridges confirms that these features are "open" at the top and are substantial.

This 1915 map confirms that the lines on the map of Woods Bros., Exhibit Dunkel DJN 7, are the canals and ditches of the Woods Bros. irrigation and drainage system. The feature abutting the Dunkel property is an old slough which itself maintained connection to Middle River via flood gates. Attached hereto as Exhibit Dunkel DJN 13 are photos of the current WIC diversion facility which still show these old flood gates. Given what we know about the land elevation and slope of the area, the facilities (old slough and canals) connecting to the Dunkel property can serve both irrigation and drainage.

- 14. Incorporated herein by reference are my testimony and exhibits submitted in the CDO Hearing for Mussi set for June 9, 2010.
- 15. In my opinion the Dunkel parcel has retained its contiguity with Middle River and riparian rights thereto and as patented Swamped and Overflowed Land within the Delta lowlands continues to be riparian to the Delta pool.
- If called as a witness, I can competently testify to the above.
   Executed June 4, 2010, at Stockton, California.

DANTE JOHN NOMELLINI

## EXHIBIT DUNKEL DJN1

# STATEMENT OF QUALIFICATIONS OF DANTE JOHN NOMELLINI, SR.

Attorney with State Bar of California License Number 40992 with active status. Admitted in 1967. Born November 22, 1942, and raised in Stockton, California.

#### EDUCATION:

Bachelor of Science in Civil Engineering from Santa Clara University - 1964 Juris Doctorate from University of California at Berkeley, Boalt Hall - 1967 Site Development Specialist - U.S. Air Force Reserve - 1967-1973

#### RELEVANT WORK EXPERIENCE

Farming in the Sacramento-San Joaquin Delta - 1950-2005

General Farm Laborer
Irrigator
Equipment Operator
Farmer
Principal in farming entities

Reclamation of Sacramento-San Joaquin Delta Lands Including Levees, Ditches, Canals and Drainage Pumping Facilities, Irrigation Ditches, Canals, Siphons, Floodgates/Sluicegates, Irrigation and Drainage Practices.

Levee patrol and floodfighting - 1950-Present
Levee surveys and profiles - 1957-1967
Secretary for numerous reclamation districts - 1969-Present
Counsel for numerous reclamation districts - 1969-Present
Manager and Co-Counsel for Central Delta Water Agency - 1973-Present
Participation in reclamation of Delta Swamp and Overflowed Land - 1958-1979
Restoration of Reclamation District works after flooding - 1968-Present
Multiple tasks in general construction - 1950-Present

#### OTHER

Recreated on Delta lands and waters since a child.

### EXHIBIT DUNKEL DJN 2

os and party of the second part and to his heirs and assigns forever.

In Timese Thereof the mid partiesof the first part have hereunte set their hands and scale the day and year first above written. (SEAL)

Signed, scaled and delivered in the presence of

Jesuie Lee Wilheit (SEAL)

M. H. Orr.

George R. Wilhoit Mary L. Douglass (SEAL.)

State of Cal ifornia,

(SEAL) Macdonald Douglass

County of Sen Joaquin.

On this 14" day of December in the year of our Lord mineteen hundred and nine before me, Lizzie Doan a Notary Public in and for said County and State, red ding the rein, duly commissioned and qualified, personally appeared Jesuie Lee Wilhoit, George A. Wilhoit her husband Mary L. Douglass and Encommand Douglass her husband personally known to me to be the persons described in and whose names are subscribed to the within instrument and accombledged to me that they executed the arme.

In Witness Whereof I have herounto set my hand and affixed my official seal at my office In the County of San Josequin, State of California the day and year in this certificate first above written.

(SEAL)

Lizzie Doan,

Notary Public in and for \_\_\_\_ maid San Jonquin County, State of California. Recorded at the request of R.R. Wilheit & Sons, Dec. 14, 1909 at 21 minutes past 2 o'dicer, P.M. 

Woods, R. W. S. & Alice \$

COMPARED \$ Wilhoit, Jessie L.

Douglass, Mary L.

PARTIE HOR DE HOR DE HOR DE HOR DE HOR

THIS INDESTURE, made the 14th day of Treembelone thousand nine hundred and nine between E. W. S. Wools and Alice M. Weeds (his wife) of the City of Stockton, County of San Josquin, State of Colifornia, perties of the first part and Jessie Lee Wilheit and Mary L. Dauglass of the City of Stockton, Count of San Jenquin,

State of California the parties of the second part,

WITHESSETH: That the said parties of the first part for and in consideration of the sum of Ten Dollars Gold coin of the United States of America and other valuable and sufficient consider tions to them in hand paid by the solid parties of the second part, the receipt whereof is hereby acknowledged, do by these presents grant, bargain, sell, servey and confirm unto the said parties of the second part, and to their heirs and assigns forever, all of the right, title interest and estate of the said parties of the first part of, in and to t ose cortain lots, pieces and parcels of land situate lying and being in the County of San Josquin, State of California and bounded and more particularly described as follows, to-wit:

Beginning at the common corner of sections eighteen (18) and nineteen (19) Township One (1) North Range six (6) East, Mount Diablo Base and Meridian, and sections thirteen (13) and twenty Four (24) Township One (1) North Range five (5) East, Mount Dis blo Base and Meridian, and running thence due west along the section line 2396 feet to the center of a main irrigation conal; thence along the center line of said canal the following courses and distances, to-wit: South 0° 45' East 2631- 8/10 feet; thence south 30° 55' West 615 feet to the helf : ection line north and south through section twenty four (2.) Township One (1) North Renge Five (5) East, Mount Diablo Base and Meridian; thence south 9014.3 feet along the half section line north and south through sections twenty four (20) twenty five (25) and thirty six (36); thence south 130 410 East 78-2/10 feet; thence south 26° 11' East 61-1/10 feet; thence south 48° 15' East 1832-2/10 feet thence south 32° 20' East 143-9/10 feet; thence south 6° 49' East 426-3/10 foot; thence south 13° 59' West 4661-8/10 fact; thence south 43° 59' West 600-4/10 feet to the right bank of Liddle Marganese meandering the right bank of said Middle River up stream to the center of the prose leves, between the Middle and Upper Divisioneof Robert's Island; thence along the center of said cross leves in a southeasterly and easterly direction to the southwest corner of a in 48-818/1000 acre track of land as convoyed by R. E. Williamson and Calent Williamson, W. William to firm dated sprin been 1899 and recorded in Spak "A" of Doeds,

Also commonsing at the point of intersection of the east line of the west one half of section cireteen (18) Township One (1) North Range six (6) Eust, Mount Diable Base and Meridian, with the center line of the right of way of the Atchingon Topoka and Santa Fe Railway Company as located by that certain deed dated May 21, 1898 and recorded in Book "A" of Deeds Vol. 96 page 340 et seq. San Jonquin County Records me o and executed by John R. Woods and E.W.S. Woods to The Son Francisco and San Joaquin Velley Railway Company and running thence west along the center line of the right of way of said railway to the center of the loves known as the "High Ridge Levec"; thence northeasterly along the moundarings of the center line of said leves to the southwort corner of that cortain 17.26 acre tract of land as conveyed by Jas. Reid Stewart Jas. Clark Bunton and Jus King to Joseph and Louis Hunsel by deed dated April 13th 1889 and recorded in book "A" of Deeds, Vol. 66 page 389, San Joaquin County Records; thence cast along the souths are line of said tract of land to the southeast corner thereof; thence northerly slong the cast la of said tract of land to the left bank of Burn's Cutt off; thence meandering the left bank of Burn's Cutt Off up stream to the east line of the northwest one quarter of the northwest case quarter of the northwest one quarter of section eighteen (18) Township One (1) Herein Benga Best, Mount Dieblo Bage and Heridian; thence south 7.20 shains to the contest of the s

1 2 1

There seeks 10 chains; there out as 10 chains; there south 10 chains; there east 10 chains there south 10 chains; there out as 10 chains; there south 10 chains; there east 10 chains to the out line of the west half of said section eighteen (18); there south to the point of the the out line of the west half of said section eighteen (18); there south to the point of the the point of the terminal of the terminal of the terminal one (1) North the point of section of section of section of section of section (18).

Therefore the (5) East Mount Diable Base and Moridian, as delineated upon the Tourchip One (1) North Range six (6) East Mount Diable Base and Moridian, as delineated upon the country of San Joaquin, State of California filed in the office of the County Recorder of the Country of San Joaquin, State of California, November 4th, 1979 at 3;15 o'clock, P.M.

Geunty of San Joaquin, State of California, November 4th, 1979 at 3;15 o'clock, P.M.

Also that certain perpetual right of way for the surpose of digging expansion; constructing repairing and using either as a canal or a flume or pipes or a canal flume and pipes for the purpose of conducting and carrying water from Burn's Gutt Off over that contain place or parcel of land and the leves thereon described as follows, to-witt The Fractional Earth cost quarter of the northwest quarter of the northwest quarter of section eighteen (12) Newmahif Cas (1) East, Mount Diable Base and Meridian, contain as 7.35 acres, to the lands of John N. Woods and R.W.S. Woods as conveyed by James A. Burnett and Lillie D. Burnett, his wife, to John N. Woods and E.W.S.Woods by Deed dated November 18th 1897, and resorded in Book As of Deeds, Vol. 58 page 559 et seq., San Jeaquin County Records.

Also all that portion of Swamp and Overflowed Lend Survey No. 1192 lying north of the contert line of the right of way of the Atchingen Topoka & Secto Fe incline: Company, as located by that certain deed dated May 21, 1898 and recorded in Book "A" of Doods, Vol. 96 page 337 et seq., that certain deed dated May 21, 1898 and recorded in Book "A" of Doods, Vol. 96 page 337 et seq., that certain deed dated May 21, 1898 and recorded in Book "A" of Doods, Vol. 96 page 337 et seq., that certain deed dated May 21, 1898 and recorded in Book "A" of Doods, Vol. 96 page 337 et seq., that certain deed dated May 21, 1898 and recorded in Book "A" of Doods, Vol. 96 page 337 et seq., that certain deed dated May 21, 1898 and recorded in Book "A" of Doods, Vol. 96 page 337 et seq., that certain deed dated May 21, 1898 and recorded in Book "A" of Doods, Vol. 96 page 337 et seq., that certain deed dated May 21, 1898 and recorded in Book "A" of Doods, Vol. 96 page 337 et seq., that certain deed dated May 21, 1898 and recorded in Book "A" of Doods, Vol. 96 page 337 et seq., that certain deed dated May 21, 1898 and recorded in Book "A" of Doods, Vol. 96 page 337 et seq., that certain deed dated May 21, 1898 and recorded in Book "A" of Doods, Vol. 96 page 337 et seq., that certain deed dated May 21, 1898 and recorded in Book "A" of Doods, Vol. 96 page 337 et seq., that certain deed dated May 21, 1898 and recorded in Book "A" of Doods, Vol. 96 page 337 et seq., that certain deed dated May 21, 1898 and recorded in Book "A" of Doods, Vol. 96 page 337 et seq., that certain deed dated May 21, 1898 and recorded in Book "A" of Doods, Vol. 96 page 337 et seq., that certain deed dated May 21, 1898 and recorded in Book "A" of Doods, Vol. 96 page 337 et seq., that certain deed dated May 21, 1898 and recorded in Book "A" of Doods, Vol. 96 page 337 et seq., that certain deed dated May 21, 1898 and recorded in Book "A" of Doods, Vol. 96 page 337 et seq., that certain deed dated May 21, 1898 and recorded in Book "A" of Doods, Vol. 96 page 337 et seq.

Beginning at the corner of sections sixteen (16) Seve ateen (17) Twenty (20) and twenty One (21) Township One (1) North Range six (6) East Mount Diablo Base and Meridian, run west 40 shains, thence north 61.88 chains to left bank of Sen Josquin River; thence meander the same up stream North 54 3/4° East 8 chains; South 84-3/4° East 7 chains; South 62-3/4° East 5 chains; South 58°00' East 12 chains; South 54°00' East 3 chains; South 50°00' East 3 chains; South 58°3/4° East 9 chains; South 68°00' East 6 chains; South 58°00' East 4 chains; South 29°00' East 8 chains; South 13°00' East 7 chains; South 6 3/4° West 8 chains; South 9°00' East 9 chains; South 67 % East 2.50 chains; thence west 20.20 chains to the place of beginning, containing 280.80 neres, as delineated upon that certain map entitled Place of beginning, containing 280.80 neres, as delineated upon that certain in the County of San Josquin, State of California filed in the office of the County Recertor of the Jounty of San Josquin, State of California, November 4th, 1909 at 3:15 o'clock, P. E.

also all the right, interest and estate of the side parties of the first part of, in and to those certain lengage of land in the City of Stockton, Sounty of San Conquin, State of Colifornia, and more particularly described as follows, to-wit:

All of Lots numbered two (2) Four (4) and six (6) and all of Lot numbered fourteen (14) lying south of minor Channel; all in Block seventy four (74) East of Center Street, in said City of Stockton, according to the official map or plat of said City on file in the office of the County Recorder of the County of San Josquin, Sas to of California;

Also all the right, title, claim and interest of Mary Henderson of, in and to all that portion of Let Fourteen (14) in Block Seventy four (74) East of Center Street, in the City of Stockton, which lies in the North of Miner's Channel, as adopted by the City Council February 3,1879, all mesordance with deed by Mary Henderson to J. H. and E.W.S. Woods of record in Book "A"

ingular the temements, hereditaments and appurtenances thorounto

rents, iss use and profits the reof.

To have and to hold all and singular the said promises, together with the appurtments unto the said parties of the second part and to their heirs and assigns forever.

In Witness Whereof the said parties of the first part have hereunto set their hands and seals the day and year first above written. (SEAL)

Signed, scaled and delivered in the presence of K.H.Orr E. .. S. Woods

(SEAL) Alice W. Woods

State of California

On this 14" day of December in the year of our Lord nineteen hundred and County of San Joaquin. nine before me Lizzie Doan a Motary Public in and for said County and State residing therein duly commissioned and qualified, personally appeared E.W.S. Woods and Alice M. Woods his wife, personally known to me to be the persons described in and whose names are subscribed to the within instrument and acknowledged to me that they executed the same.

In Witness Whereof I have hereunto set my hand, and affixed my official seal at my office in the County of San Josquin, State of Carifornia, the day and year in this certificate first above written. Lizzie Doan.

Notary Public in and for said for jaquen lasty State of California. Reported sizes symmetr at the request of R.E. Wilheit & Sons, dec. 14, 1909 at 23 min. past 2 P.M. Deed No. 10087.

Pacific Improvement 60.

THIS INDEPTURE made the sixth (6th) day of December in the year of our Lord nineteen hundred and nine (1909) between the Preific Improvement Company, a co poration under the laws of the Brinta H.A. and E.A 

State of California, party of the first part and H. A. Banta and E.A.Banta of the County of Sam Josquin and State of Celifernia, portion of the second port,

WITHERNETH: That the caid parties of the first part, for and in consideration of the sum of Ten (\$10.00) Dollars to it said, the receipt weereof is hereby acknowledged doth by these prosents great an convey unto the said parties of the second part all of that real property situated in the Team of Tracy, County of San Josquin, State of California, known and described on the official may of call hear filed in the officeof the County Recorder June 29th 1892 as Lots numbers Can (1) two (m) and three (3) in Block number sixty five (65).

And the usid party of the first part comments to warrant and defind the usid promises against all persons claiming by, through or under said company.

In With as Warreof the sail Proific Improvement Company has caused these presents to be signed by its President tree tem. and Secretary, July authorized and empowered therete by its by-laws and scaled with its corporate scal, the day and year first atowe written-Pacific Improvement Company,

(CO RP(SEJL)

za w n. Platt President um tem-



county of Ean Jouquet

d to him and

ree establish the day of

id that all he colater

te for re

t his only

) said J N i estate that on said interests ch.

-- and the

Joaquin,
one quarection
and the
Lot eight
hip and

ss one

of Santa 3) of sub 1 in the

not h, new n equal I, Eugene D Graham County Clerk and ex-officio Clerk of the Superior Court do hereby certify the foregoing to be a full, true and correct copy of the original Dacree of Distribution In the matter of the Estate of John E Furry dec'd on file in my office, and that I have cerefully compared the same with the original.

In without whereof I have hereunto set my hand and affixed the seal of the Superior Court this 27 day of Dec 1909.

Eugene D Graham County Clerk

(SC SEAL)

By F H Johnson Deputy

State of Colifornia,

Recorded at request of P Foltz Dec 27th 1909, at 9 man past 3 oclock P M

Woods, John H. & E.V.S. C. Wilhoit, Jesse L.

#646#6#6#6#6#6#6#6#6#6#6#6#6#

Douglass, Mary L.

In the matter of the estate of John M. Woods, deceased.

E. W. S. Woods, Jessie Lee Wilhoit and Mary L. D. cuglass
the duly appointed, qualified and acting executor and executrices
of the last will and testament of John M. Woods, deceased, having

heretofore rendered and presented and filed herein their petition, therein praying for a distribution of the residue of the papets of said deceased;

And said position for distribution having been filed by the Clerk of this Court;

And said position for distribution coming on this day regularly for hearing in open, Court and it having been first proven to the satisfaction of this Court that the Clerk of this Court by virtue of the authority in him vested has set the said potition for hearing by this Court on this day and has given notice thereof by causing notices to be posted in at least three public places in the County, of San Joaquin, State of California, setting forth the name of the estate, the Executor and Executives and the time appointed for the hearing of said petition, and that notice of the time and place of hearing said petition has been given for the time and in the manner and in all respects as required by law;

And the Court having proceeded to the hearing of said polition and the proofs produced in support thereof, and it was ring to the satisfaction of this Court that said John H. Woods died teatute in the County of San Josquin, State of Colifornia, on the 4th day of December 1906 being at the time of his death a resident of the Josety of San Josquin, State of Colifornia and leaving estate in the Counties of San Josquin, Lor angeles, Talare, Colaveras and Tuolumne, State of Colifornia, consisting of real and personal property, and within the jurisdiction of this Court:

That thereafter, such proceedings were had and taken in the said Superior Court of the County of San Josquin, State of California, that the last will and testament of said deceased was, by an order of said Superior Court admitted to probate on the 7th day of January 1907 and that said petitioners were, in and by said order, duly and regularly appointed the executor and executrices of the last will and testament of said deceased, and that thereafter they, said petitioners, duly qualified as such executors and executrices by taking the eath of office usual in such cases, they being specially exempted from giving band by the last will and testament of said deceased, and that Letters Testamentary in the matter of said counts were duly and regularly issued to them on the 7th day of January-1907 and that said letters testamentary have

per been revoked cancelled annulled or set aside and that ever since said last mentioned de

they have then the show are now the duty exposited qualified and acting assoutes and executables of the less will and tostament of said decreased;

That at the time of the double of said deceased and the admission to probate of the last will and topication of said deceased and the leavence of Latters Testamentary as aforered, the name of said Potitioner, they L. Douglass was Mary L. Paher and that subsequent thereto she intermerried with Madieneld Douglass, and that ever since and now her mane has been and 19 Mary L. Douglass.

That after the appointment and qualification of Potitioners as such executor and executives as affereshid, and after the issuance to them of Letters testamentary as affereshid, they caused notice to the Greditors of and all persons having cleims against the said decodent to be published as required by law and two order of said Court, and that more than ten menths have elapsed since the date of the first publication of said notice to creditors, and more than one year has classed since the appointment and qualification of said executor and executives and the administration of the last will and testament of said deceased and the issuance of Letters reptamentary as aforesaid.

That after their appointment and qualification as such executor and executrices they, said politicates, duly made, returned and filed in this Genet within the time re-uired by law, a true and correct inventory and supraisoment of all the estate of said deceased which had come to their knewlodge or possession.

That the first and final account and report of their administration of seid estate filed by said potitioners with said potition for distribution have been by this Court duly settled, allowed and approved.

That will the debte of said estate, and claims arainst the said estate, and all the expenses of administration of said estate, and all taxes legally levied upon said estate and the property thereof have been fully paid satisfied and discharged and said estate is now in a condition to be closed.

That at the time of the death of wall deceased a partnership existed between said decedent and said E.W.S.Woods, and said E.W.S.Woods as surviving partner of said partnership which was conducted and corried in under the name of Woods Bros., has continued in the passession of the partnership property and has settled its business, and said surviving partner has settled the affairs of said partnership without delay and has accounted with himself and said executrices as excutor and executrices of the last will and the amount of said deceased, and has paid ever such balances as have from time to time been payable to them, said patitioners in right of said decedent.

That used R.W.S.Woods has made a uch grants and conveyences of his interest in certain portions of said copartnership property of Woods bress, and said potitioners, Jessie Lee Wilheit and Mary L. Douglans as residuary locatoes under the last will and testament of said John H. Woods, decreased, have made to used R.W. S. Woods such grants and conveyences that the residue of the cetate of said John H. Woods decreased, consists of the properties hereinefter particularly described.

That the residue of said estate of John H. Woods decessed, now remaining in the hands of and under the central of Petitioners as such Executor and executrices is as follows, to-wit:

Personal Property- Schodule "A".

49 horses, d colts, 7 males, 1 harrow, 3 sections., 5 mowers., 9 wagens, 1 ison running goar, 1 dump cart. 2 hay racks, 2 Havena Press Drills, 1 feed rack, 2-4 horse Stockton Sorepors, 2-12 foot day rakes, 1 bunch rake, 3 French Carp Buck Rakes, 1 Jackson Staker, 1 Forest Derrick, 1-- 4 foot Corbin, 1 slip scaper, 2 sets single driving harmess. 29 work harmesses (Gollars Bridles & halters)., 1 range and cooking utenoils, 11 pair stretchers, 1 pair Lead.

10 shares of the Capital Stock of Sen Joycula Stocker Hell Associations

lenti

Ingin

propo

1

Intori

inter

intare

/2bort

cade t

P

A Enc o

Jesqui

being a

123) T Berth 1 54 3/44

lost 5 9 chair

10 3/44 I shedi In nine

duglag Alison

Correla

nd executrices

f the lest ore:aid, the sto she n and is

and executrices
they caused
to be publishve elapsed
one year has
nd the ade of Letters

es they, suid
y law, a true
d-come to their

state filed ly settled,

1 the expenses
the property
dition to

said decedent
) which was
ession of the
settled the
executrices
has paid over
right of said

In certain
sie Lee
ent of
nces that the
hereinafter

the hands of

on running ockton

work harnesses

g shares of the Conital Stock of Central Matural Cas Company, a corporation Personal Property- Schodule "5".

An undivided one half interest of, in and to the hearinafter described persons 1 property:

1 alfalfa drill, 1 grading plow, 1 Austin Excavator, 1--20 H.P.Gasoline Engine, 1--8 inch

Centrifugal Pump.

Grain Warehouse Equipment, including among other things, 3 trucks, 4 scales, 1 cleaner.

Hay Warehouse Equipment, including among other things 3 set Blocks and cables, 3 hay Trucks.

1 ten foot hey rake, 1 ten foot Cerbin, 1 alfalfa rejuvenator, 1 French Camp Buckrake,

1 == 2 gang plow, 2 cook houses, 2 hey presses (junior Zonarch and Little Giant).

2 Grain Rollers.1-2 horse Franko Scraper, 1 double disk, 4 vincyard Gang Plows, Traction Engine and Separator (Best Mfg.Co.) 4 plows.

Also all wagons and personal property situato, and used in connection with the vineyard property and including certain wagons at lodi, and all cultivators and vineyard implements, and also including 6 horses, 2 mules 1--2 horse Fresno semaper and 1 Thimble Skein Wagon.

/ Also the following porsonal property, to-wit:-

with the section of the section of

Promissory note of date September 26, 1905 for \$800 paysble one day after date with interest at 6 per cent per annum, made by John C. Tyler.

Promissor; note of date danuary 10, 1903 for \$39.58 payable one day after date with interest at 8 per cent per annum made by G. W. Woodson.

Promissory note of date June 5, 1905 payable September 5, 1905 for the sum of \$150 with interest at 7% per annum made by J. L. Martin.

Promissory note of date August 1, 1906, for \$21,250.pageable one year after date made by Albert H. Beach and secured by mortgage of lots in Aldine Square Tract in the City and County of Los Angelos, State of California.

Promissory note of date August 1, 1906 for the sum of \$21,250 payable 2 years after date made by Albert H. Beach and secured by mortgage of lots in Aldine Square Tract, in the City and County of Los Angeles, State of California.

And 300 head of Dairy Cows, Stock Cuttle and Calves. About 60 hogs.

Premissory note of S.W. Newell to Woods Bros for \$288 made May 19, 1906.

Hay

1 set large Fairbanks Scales;

All capital Stock of Shady Run Eining Company standing in the name of Woods Bros.

Real Property--Schedule "C".

All that portion of Swamp and Overflowed Land Survey No. 1192 lying South of the conter line of the right of way of the Atchi san, Tapeka & Senta Fo Railway Company as located by that certain deed dated May 21, 1898 and recorded in Book "A" of Deeds Vol. 96 page 337 at seq., San Joaquin County Records, made and executed by John N. Woods and E.W.S. Woods to May The San Francisco and San Joaquin Valley Railway Company. Said S amp and Overflowed Land Survey No. 1192 being particularly described as follows, to-wit:

Beginning at the corner of section sixteen (16) seventeen (17) twenty (20) and twenty one (21) Township One (1) North Range Six (6) East Bount Diable Meridian; run west 40 chains, thence north 61.88 chains to left ban; of San Josquin River; thence meander the same up stream Borth north 61.88 chains; South 84 3/4° cast 7 chains; south 62 3/4° East 5 chains; South 47 3/4° 84 3/4° East 8 chains; South 84 3/4° cast 7 chains; south 62 3/4° East 5 chains; South 47 3/4° East 5 chains; south 28° 00° East 12 chains; south 54° 00° East 3 chains; south 85 3/4° cast 9 chains; south 69° East 6 chains; south 58½° East 4 chains; south 29° 00° East 8 chains; south 19° 00° East 19° 3/4° East 8 chains; south 13° 00° East 7 chains; south 6 3/4° West 8 chains; south 9° 00° East 19° 3/4° East 8 chains; south 13° 00° East 7 chains; south 6 3/4° West 8 chains; south 9° 00° East 19° 3/4° East 8 chains; south 13° 00° East 7 chains; south 6 3/4° West 8 chains; south 9° 00° East 19° 3/4° East 8 chains; south 13° 00° East 7 chains; south 6 3/4° West 8 chains; south 9° 00° East 19° 3/4° East 8 chains; south 13° 00° East 7 chains; south 6 3/4° West 8 chains; south 9° 00° East 19° 3/4° East 8 chains; south 13° 00° East 7 chains; south 6 3/4° West 8 chains; south 9° 00° East 19° 3/4° East 8 chains; south 9° 00° East 7 chains; south 6 3/4° East 8 chains; south 9° 00° East 9° 00° East 8 chains; south 9° 00° East 9° 00° East 9° 00° East 8 chains; south 9° 00° East 8 chains; south 9° 00° East 9° 00° East 8 chains; south 9° 0

All those cortain late, pieces and parcels of land, situate, lying and being in the County of San Josquin, State of Salifornia, and particularly described as follows, to-witi-

Reginning at the common corner of scotions ciphteen (18) and minoteen (19) Township One (1) North Range Six (d) Mast Mount Diublo Base and Meridian, and scotions thirteen (18) and twenty four (24) Township One (1) North Range Five (b) East Lount Diable Base and Meridian, and running thomes due went along the section line 2390 feet to the center of a main irrigation canal; thomes along the center line of said ennel the following courses and distances, to-wit:- South co 48' Past 2631-8/10 feet; thence bouth 30° 50' West 615 foot to the helf section line north and south through section twenty four (24) Township One (1) North, Range Five (5) East Mount Diable Base and Regidien; thomso south 9014.3 feet along the half section line north and south through meetions twenty four (24) Twenty five (25) and thirty eix (36) thonce south 130 41' East 78-2/10 feet; thence south 20° 11' East 61-1/10 feet; thence south 48° 15' East 1232-2/10 feet; thence South 32° 20' Rast 143-9/10 foot; thence south 6° 40' East 426-7/10 feet; thence south 13°59' Wost 4661-8/10 foot; thence south 43° 59' Wost 600-4/17 feet to the right bank of Middle River: thence meandering the right bank of said Middle River up atream, to the Center of the Cross Levee, between the Middle and Upper Divisions of Cobert's Inland; thence along the center line of said cross Leves in a southousterly said onsterly direction to the southwest corner of a certain 42- 819/1000 hore trust of the d, as conveyed by H. E. Williamson and deleni Williamson his wife, to J. W. Wilkinson, by doed dated April 29th 1899, and recorde: in Book "A" of Deede Vol. 99 page 575 San Josquin County Resords; thence northerly along the west line of said tract to the conter of coction six (6) Township One (1) South Harge six (5) East, Lount Diablo Base and Meridian; thence east along the half cestion line through said section six (3) to the south west corner of that cortain 202.07 acro tract of land heretofore conveyed by John H. Woods, widower, and E.W.S.Woods and Alice M. Woods his wife, to Constance M. Pixon a widow, by deed dated Hovember 14th 1900 and recorded in Book "A" f Deeds, Vol. 102 page 433 San Janquin County Records; thence northerly along the west line of soid tract of land to the northwest corner thereof(said Northwest corner of said tract being on the north line of the south helf of the southeast quarter of section thirty one (31) Township One (1) North Bange six (6) Rest, Mount Diable Base and Meridian); thence west to the Southwest corner of that certain trace of land heretofore conveyed by John H. Woods a widewer R.W.S.Woods and Alice M. Woods his wife, to E.D Eaton and W. D. Suckley by deed dated December 17th 1902 and recorded in Book "A" of Deeds, Vol. 120 page 263 San Jeaquin County Records; thence North along the west line of said tract of land to the northwest corner thereof; thence east slong the north line of said tract of land to the section line between sections twenty nine (25) and thirty (36) Township One (1) North Range Six (6) East, Mount Diablo Base and Meridian thence north on said section line to the common corner of sections nineteen (19) Twenty (30) Twenty nine (29) and thirty (30) Township One (1) Borth Range six (5) East Lount Diable Base and Meridian; though East along the section line between sections twenty (20) and twenty nine (29) Township One (1) North Range Six (6) East, Mount Diable Base and Meridian, 1980 feet; thence north 2640 feet to the half section line cast and west through said section twenty (29); thence west along the half section line through sections nineteen (19) and twenty (20) Township One (1) North, Range six (6) East, Mount Diable Base and Meridian to the coutheast corner of the west half of the northeast quarter of said section ninotoen (19) Township and Range aforesaid; thence north to the section line east and west between sections eighteen (18) and nancteen (19) Township One (1) North Range six (6) East, Mount Diablo Base and Meridian; thence west along said section line to the point of beginning, and being portion of sections nineteen (19) Twenty (20) Thirty (30) and thirty one (31) in Township One (1) North Range Six (6) East, Lount Diablo Base and Meridian, and sections twenty four (24) Pwenty five (25) and thirty six (36) Township One (1) North, Ronge Five (5) East Lount Diable Base and Meridian, and Section One (1) Township One (1) South Range Five (5) East and sections (6) and Seven (7) Tommento One (1) South Range six (6) Bast Mount Diable Base and Meridian 

pivialone of 1 the office of flevember sen 1

Hovember 4th 1 Also com section eighte dian, with the pany as locate 96 page 340 et Woods to The H the center lin "High Ridge Le to the couthwe art, Jas. Clar and recorded 1 the boutherly the cast line left bonk of c the Horthwest Morth Range Si: of the northwe east 10 chains IU Chains to 1. point of begin (1) North Hange (18) Township ( upon the map e: land, in the Cut Recorder of the

Also that and using eithe water from Burr described as for northwest quart Diatlo Ease and as conveyed by Woods by Deed coseq. San Jorqui

Also all t
contor line of
by that cortain
et seq., San Jo
San Fra
Survey No. 1192

Beginning
(21) Township O
chains, thence n
up streem north
south 47 3/4° E
85 3/4° East 9
8 chains; south
cuth 9° 00° Ea

lounty of

ip One (1) I twonty id running Mal th once 7 .00 irth and ; Diable 1 through it 78-2/10 hones 1**0**591 : River: ross or line if n lliar.com f Deeds id tract o Base e wouth ous, deed in County rner f the Lount land to H.D eds, Vol. of land to the ange nomme One (1) ine between 111t t and antions. juse and ion nineetween it Diablo ing o One (24) Hablo ictions ridian

pivisions of Rebert's Island in the County of Han Josquin, State of California" filed in the office of the County Recorder of the dounty of Han Josquin, State of California, Havember 4th 1809 at Stlb e'clock, P. M.

Also commencing at the point of intersection of the court line of the west one half of soction eighteen (18) Township One (3) North Runge Six (6) Bast, Mount Diable Buse and Meridian, with the center line of the right of way of the Atchi son, Topoka & Santa Fo Railway Company, as located by that cortain doed dated May 21, 1898 and recorded in Book "A" of Doeds, Vol. 96 page 340 et neg., Sun Jonquin County Records, made and executed by John H. Woods and M.W.S. Woods to The San Francisco and Son Josquin Valley Builway Company, and running thonce west along the conter line of the right of way of maid railway to the center of the lave lnown as the "High Ridge Levee"; thouse northessterly along the mounderings of the center line of soid levee to the courhwest corner of that cortain 17.26 acre tract of land as convoyed by Jas. Reid Stewart, Jas. Clark Bunton and Jus. King to Joseph and Louis Hancel, by deed dated Arril 18th 1889 and rederied in Book "A" of Deeds, Yol. 66 cage 389 San Jesquin County Records; thence cast along the noutherly line of said tract of land to the southeast corner thereof; thenes northerly along the east line of soid tract of land to the left bank of Burn's Cut Off; thouse meandering the left bank of said Burn's Cutt Off up Stream to the east line of the northwest . one quarter of the Northwest one querter of the nerthwest one querter of section eighteen (18) Township One (1) North Range Six (6) East, Liount Diable Base and Moridian; thence south 7.30 chains to the center of the northwest one quarter of the northwest one quarter of cald section eighteen (18)thence east 10 choins; thence south 10 chains; thence rust 10 chains; thence south 10 chains; thence cast to chains to the cast line of the West half of said section eighteen (18), thomas south to the point of beginning, and being portions of sections twelve (12) and thirteen (13) Township One (1) North Renge Wive (5) East Kount Diablo Base and Loridian, and a portion of section eighteen (18) Township One (1) North Range Six (3) East, Mount Disblo Base and Meridian, as delineated upon the map entitled "Map of Woods, "ilhoit & Douglass' Lands on Middle Divisi m of Rebert!s Island, in the County of San Jeaquin, State of California, " filed in the office of the County Recorder of the County of San Josquin, State of California November 4th, 1949 at 3:15 o'clock, P.M.

Also that certain perpet al right of way for the purpose of digiting constructing, repeiring or a canal, flume and pipes and using either as a cenal or a flume or pipes for the purpose of conducting and carrying water from Burn's Cutt off over that certain piece or purcel of land and the levee thereon described as follows, to-wit:- The f ctional northwest quarter of the northwest quarter of section either (18) Township Cne (1) North Range Six (6) East, Mount Diable Base and Meridian, containing 7.35 acres to the lands of John N. Woods and E.W.S.Woods as conveyed by James A. Burnett and Lillie D. Burnett, his wife, to John N. Woods and E.W.S. Woods by Doed dated November 18th 1897 and recorded in Book "A" of Deeds, Vol. 58 page 339 et seq. San Jorquin County Records.

Also all that portion of Swampand Overflowed Land Survey No. 1192 lying north of the center line of the right of way of the Atchi son, Topeka & Santa Fe Railway Company, as located by that certain deed sted May 21, 1898 and recorded in Book "A" of Deeds, Vol. 96, page 337.

et seq., San Joaquin County Records, made and executed by John W. Woods and E.W.S.Woods to The San Francisco and San Joaquin Valley Railway Company. Said Swamp and Cverflowed Land Survey No. 1192 being particularly described as follows, to-wit:-

Beginning at the corner of sections sixteen (16) Seventeen (17) Twenty (20) and twenty one (21) Township One (1) North Range six (6) East, Mount Diablo Base and Meridian, run west 40 chains, thence north 61.88 chains to left bank of San Joaquin River; thence meander the same up stream north 84 3/4° East 8 chains; south 24 3/4° East 7 chains; South 62 3/4° Kast 5 chains; south 47 3/4° East 5 chains; south 28° 00° East 12 chains; south 54° 00° East 3 chains; south 55 3/4° East 9 chains; south 684° East 6 chains; south 584° East 4 chains; south 29° 00° East 8 chains; south 13° 00° East 7 chains; south 6 3/4° Went 6 chains; south 9° 00° East 9 chains; south 674° East 2.50 chains; thomas thomas went 20.50 chains to the

William a Downland Lands on Middle Division of Roberts Laland in County of San Josquin, State of Unite County in the County Removed of the County of San Josquin, State of California, November 4th 1909 at 3: 15 o'clock, P.M.

that has been also as the

Also these certain lots pieces and parcels of land situate, lying and being in the City of Stockton, Neuron of San Jesquin, State of California, particularly described as follows, toput;

All of Lo Shumbored two (2) Four (4) and six (6) and all that part and portion of lot numbered Fourturn (14) lying south of Minor Channel all in Blook numbered seventy four (74) East of Senter Street in the City of Stockton, according to the official map and survey of said City.

Also all of lots numbered seven (7) nine (9) Elect (11) and fourteen (14) in block numbered pixty eight (68) East of Center Street in said City of Stockton, according to the official map and survey of said City on file in the office of the County Recorder of the County of San Jeaquin State of California.

Also let numbered eight (8) in Block numbered sixty six (66) East of Center Street in said city of Steekven, according to the official map and survey of said City on file in the offige of the County Recorder of the County of San Josquin, State of California.

Also the north seventy five (75) feet of each of lets numbered one (1) and three (3) in bleck numbered sixty nine (69) East of Center Street in said City of Stockton, according to the official map and survey of said City on file in the office of the County Recorder of the County of San Josephin, State of Celifornia.

The north half () of each of lots ten (10) and twe ve (12) all in Block seventy six (76) East of Center Street, in the ends City of Stockton, menording to the official mop smi nurvey of said City on file in the office of the County Recorder of the County of Sen Jonquin, State of California.

Also all the right, title interest and claim of kery Henderson of in and to all that portion of Let fourteen (14) in Block seventy four (74) East of Center Street in said City of Stockton, County of San Josquin, State of Californic, which lies in the north of Einer Channel, as adopted by the City Council February 3, 1879 all in accordance with deed by Eary Henderson to J.E. and E.W.S. Woods, of record in Book \*A\* Volume 130 page 385 San Josquin County Records.

#### Real Property--Schedule "K"

San Joaquin, State of California, and particularly described as follows, to-wit:-

An undivided one half interest of, in and to lots Hos. 1 and 2 of the southwest 1 and the east 1 of the southwest 1 of section 32, in Township 4 Horth Range 7 East, M.D.B.& M.

Also an undivided one half interest of, in and to the south & of southeast & of northwest of section 32 Township 4 North, Range 7 East M.D.B.& M. together with a readway running northern by from said lands to the County Road.

Also ar undivided one half interest of, in and to the south & of the southwest \$ of section 28 Pownship 4 North Range 7 East M.D.B.& M.

Also an undivided one half interest, of, in and to the coutheast i of scutheast i of section 39 Township 4 North Range 7 East, M.D.B.& M. excepting therefrom a strip of land 40 feet wide off the north end thereof, and off the west end thereof, conveyed to the County of San Jeaquin for a readway by deed recorded in Book \*A\* Vol. 129 page 31 San Jeaquin County Records.

Also so undivided one half interest of, in and to the southeast of section thirty two (3.); south half of the northeast quarter and the northeast of northeast of section 32, all in Township 4 North Range 7 East M.D.B.& M.

Also an undivided one half interest of in and to the West | of West | of section 33 and

in undivided one half interest of, in and to that certain piece of land beginning at lone feet, of the northwest corner of section 4, in Tounship 5 North Bange ? Best,

a que mai ana a an , dacego a co

In the City of Lowe, torwite on af let four (74) East of smid City. | block rumbered official map y of Han Joaquin

Stroot in said

hree (3) in ording to rder of the

enty six (76) and curvey of in State of

11 that said City of ner Channel, as Henderson unty Records.

County of

est } and the & M.
of north est
running norther-

st 1 of section

t d of section 40 feet wide f San Joaquin cords.

thirty two ection 32,

tion 33 and

beginning at nge 7 East,

to the point of breinning. Regular with the tracts of land lying between the south and east pides of the above described tract and the north and west bank of Mokelumne River, and conpaining eltogether 1.004 agree.

Also an undivided one half interest of, in and to Lots numbered One (1) and three (3) all in Block numbered seven (7) in West Stockton of the City of Stockton, according to the map and plat thereof filed in the office of the County Recorder of the County of San Joaquin, State of California.

Also an undivided one helf interest of, in and to those cortain lots, and parcels of land in the County of Les angeles, State of California, more particularly described as follows, to-witt-

Lots 32 and 33 in Block 2 of the Aldine Square Truct in the County of Los Angeles State of California, as per map recorded in Book 29 page 12 of Biscellaneous Records of said Los Angeles County.

Also one half interest in se-called "Commodore Mine" in Colavoras County, Colifornia.

Also one half interest in "Mountain Bolle Quarts Claim" and Parallel Quarts Claim" in the County of Tuclumne State of Colifornia and more particularly described in deed of record in volume 53 of deeds page 192 Tuclumne County Records.

Also an undivided one half interest of, in and to lease of "Avon Building" situate at the southeast corner of the intersection of East Esin Street and South California Street, in the City of Stockton, County of San Joaquin, State of California.

Also an undivided one half interest of, in and to a small tract in the II W. of sec. 28 T.1 W. R. S E. M.D.M. described as follows, to-wit: Commonoing for the boundary thereof at a redwood picket driven in the center of the levee on the west bank of the San Joaquin River in the N.W.1 of sec. 28 T.1 N.R.6 E.M.D.M. from which point a 4" by 6" redwood post set by the State Engineering Department and marked on the S. side branding from (S.E.D 275 2) and on the north side (B.M. 62 2) bears S.1º 10 Witrue bearings (Ver 17º E.) is 68.2 ft distant from said redwood picket on the levee, run N. 0º 20' West 149.9 ft. to redwood picket No. 2 in center of levee from which point the S.E.corner of the warehouse bears N.29° 20' W. 53.7 feet distant from second redwood picket; run N. 7º W.298.6 ft. to redwood picket No. 3 center of levee, from said redwood picket No. 3 run N. 1º 40º E. 49.9 feetto redwood picket No. 4 sets in center of leave to mark northeasterly commer of lot; thence run S. 83° W. 174.9 feet to redwood picket set to mark northwesterly corner of lot; thence run S. 40 08' E. 480.8 feet to a redwood picket set to mark the southwesterly corner of lot; thence run N. 88° 24' E. 175 feet on a line 6 feet north of the north row of trees in C. Linstroms Orchard to point of commencement, containing 1.192 acres. Also the narrow strip of land embraced between the land above described and the San Josquin River the same being the natural bank of said river and also the right of way for a public road known as the Ferry and Camp Three Road to the premises above described. As conveyed by P. H. Boggs to John N. Woods and E.W.S. Woods by deed of date February 2, 1893 of record in Book "A" Volume 77 of Deeds, page 359, San Josquin County Records.

Right of way for poles, etc. granted to Woods Bros. by F. Witt, by deed of record in Book

Real Property -- Schedule "F".

All those certain lots, piece and parcels of land cituate, lying and being in the County of San Josquin, State of California, and more particularly described as follows, to-wit:

All that portion of the northeast quarter (N.E.I) of the southeast quarter (S.E.I) of section fourteen (14) Township One (1) North Range Five (5) East Nount Diable Base and Mandale Ving north of the center line of the levec known as "High Ridge Levec" and south of the law warm parallel with and 100 feet southerly at right angles from the located center Ain. Star Francisco and San Josquin Velley Railway Company's Religious Action and Company's Religious Company's Rel

A Partie of Middle Divisies

the of Collegents, of Recember 4th, 1709 at Still County of the County of the Same,

Also that certain let, niece or percol of land situate, lying and being in the County of San Forquin, State of California, and bounded and particularly described as follows, to-witt-

Reginning at the common corner of sections fifteen (15) sixteen (16) Twenty ene (21) and twenty two (22) Township One (1) North, Range Five (5) East, Mount Diable Meridian; thence West 3108-5/10 feet to the center of Honker Lake Leves, thence along the center of said leves in a scutherly and southeasterly direction to its junction with the cross leves between "The Pocket" and Honker Lake Tract, thence along the center of said cross leves in a easterly direction to its junction with High Ridge Leves, thence along the senter of High Ridge Leves in a general northeasterly direction to its intersection with cost and west one quarter (2) time passing through sections twenty two (22) and twenty three (23) Township One (1) North Range Five (5) East, thence west along said one quarter (2) line to its intersection with the north and south line between sections twenty one (21) and twenty two (22) Township one (1) North Range five (5) east thence north along said line to place of beginning containing 769-32/100 acres, as delineated upon that certain map entitled "Map of Woods, Wilhoit & Deuglass" Lands on Middle Division of Rebert's Island in County of San Josquin, State of California filed in the office of the County Recorder of the County of San Josquin, State of California, November 4th 1909 at Sila c'cleck, P. M.

Also beginning at the common corner of sections clubteen (18) and minoteen (19) Township One (1) Horth Rangesix (8) East, Liount Diable Base and Moridian, and sections thirteen (18) and twenty four (24) Township One (1) North Range five (5) East, Hount Disblo Base and Meridian. and running thouse west along the section line twenty three hundred and minety six feet to the center of a main irrigation camel; thouce along the center line of said camal, the following courses and distances, towit: South 0° 45' East 2631.8 feet; thence south 30° 55! West 616 feet to the half section line north and south through section twenty four (24) Township one (1) North Range five (5) East, Mount Diable Base and Meridian; thence couth 9014.3 feet along the half section line north and south through sections twenty four (24) Twenty five (25) and Thirty six (36); thence south 13° 41' East 78.2 feet; hence south 26° 11' East 61.1 feet; thence south 48° 15' East 1232.2 feet; thence south 32° 20' East 143.9 feet; thence south 6° 494 East 426.3 feet; thence couth 13° 59' Wost 4661.8 feet; thence south 43° 59' West 600.4 foot to the right bank of Middle River; thence meandering the right bank of said Middle River down stream to the section line between section two (2) Township One (1) South Range Five (5) East Lount Diable Base and Meridian, and Section Thirty five (35) Township One (1) Forth Range Pive (5) East, Hount Diablo Base and Meridian; thence east to the common corner of sections one (1) and two (2) Township One (1) south Renge five (5) East Mount Diable Base and Meridian, and Sections thirty five (35) and thirty six (36) Township One (1) North Range Five (5) Rast, Sount Diable Base and Meridian; thence north to the quarter section corner between Sections thirty five and thirty six (36) in Township One (1) North Range Five (5) East, Mount Diable Base and Meridian; thence west along the half section line through sections thirty five (35) and thirty four (34) Township One (1) North Range Five (5) Bast, Mount Diable Base and Meridian to the center of the levee known as the "High Ridge Levee"; thence following the meanderings of levee, North 17º 24' West 4.10 chains; thence north 34° 44' West 4.59 chains; thence north 16' West 7.35 chains; thence north 38° 18' West 3.54 chains; thence north 16° 41' West 6.20 chains to the couth line of that certain 108.02 acre tract of land as conveyed by Jas. Staurt, Jas. Clark Bunten and Jas. King to I. W. Robinson by Deed dated August 30th 1890 norded in Book "A" of Deeds, Vol. 69 page 432 San Joaquin County Records, thence east 11.84 the southeast corner of said tract of land; thence north 0° 16' West 60 chains to worst corner of the east half of the southeast quarter of section twenty seven [87]

nd [44] Borth Bange Chra (8) Bast, Hount Distant See and Medicing thrones washing S

se and Meridian; thence north along the half section line to the center of High Ridge Levisi thence meandering the center of High Ridge Lovee in a North castorly direction through sections thirteen (13 ) fourteen (14) Twen' - two (22) Twenty three (23) and twenty seven (27) Township One (1) North Renge Five (5) East, Mount Diablo base and Acridian, to the center line of the right of way of the Atchi son, Topeka and Santa Fe Railway Company as located by that certain deed dated May 21 t 1898, and recorded in Book "A" of deeds, Vol. 96 page 340 et seq., San Joaquin County Records, made and executed by John N. Woods and E.W.S. Woods to this San Francisco and San Jeaquin Valley Reilway Company; thence east along the center line of said right of way of said Atchi son, Topeka & Sm ta Fe Reilway Company to the half section line north and south through section eighteen (18) Township One (1) North Range Six (6) East Mount Diable Base and Meridian; thence south along the half section line to the quarter section corner between sections eighteen (18) and mineteen (19) Township One (1) North Range Six (: ) East, Mount Diable Ea. and Meridian; thence west to the point of beginning, and being a portion of section eighteen (18) Township One (1) North Range six (6) East, Mount Diable Base and Meridian; all of section twenty six (26) and portions of sections thirteen (13) Fourteen (14) Twenty two (22) Twenty three (23) Twenty four (24) Twenty five (25) Twenty seven (27), Thirty four (34) Thirty five (35) and thirty six (36) Township One (1) North Range Five (5) East, Mount Diable Base and Meridian, and portions of sections one (1) and two (2) Township One (1) South Range Five (5) East Mount Diablo Base and Meridian, as delineated upon that certain . ap entitled "Map of Woods Wilhoit & Douglass' Lands on Middle Division of Robert's Island in the County of San Joaquit, State of California" filed in the office of the County Recorder of the County of San Joaquin, State of California, November 4th 1909 at 5:15 P.M. >

Also those certain lots, pieces and parcels of land situate, lying and being in the County of Tulare, State of California and more perticularly described as follows, to-wit:

Lot Twenty two (22) In Block Eighty six (86) of the City of Tulare, County of Tulare, State of California, with the improvements thereon.

Also those lots and parcels of land in the County of Tulare State of California described as follows, North half of northeast quarter and northwest quarter of southwest quarter of northeast quarter and east half of southwest quarter of northeast quarter of section two (2) in Township Twenty (20) South of Range Twenty four (24) East containing 110 acres; and south half of southeast quarter of section thirty five (35) in Tornship Hineteen (19) South of Range Twenty four (24) East, containing 80 acres, and southwest quarter of southwest quarter of section thirteen (13) in Township Twenty (23) South of Ronge twenty four (24) East containing 40 acres with the improvements thereon.

That the real property hereinbefore described in Schedule "F" has been heretofore granted and conveyed to E W.S. Woods by said Jessic Lee Wilhoit and mary L. Douglase, and which grant and conveyance should be confirmed by this Decree of Distribution.

That the heirs of said deceased are petitioners, Jessie Lee Wilhoit and Mary L. Douglass, the daughters of said deceased, each over the age of majority, and each residing in the City of Stockton, County of San Joaquin, State of California.

That said deceased died testate in the County of Sen Joaquin, State of California, leaving a last will and testament which was duly admitted to probate in this Court as afresaid on January 7th 1907.

That in and by the last will and testament of said deceased, he, said deceased, gave, devised and bequeathed to his grandson John Newton Wilhoit income paying real property of the value of Twenty five Thousand Dollars, based on the appraised values of the property of his estate, the same to be chosen and selected by his said daughter Jessie Lee Wilheit, on the distribution of his estate and he said deceased, directed in his said will that his will laughters, Jessie Lee Wilhoit and Mary L. Douglass should receive the man should operty until his said grandson should attain the age of twenty should attend the age of

and the dosesed in the said will specially provided that the

that his said grandson poior to attaining the age of thirty years should sell, mortage or other wise encumber or permit to be encumb red said real property that in that event the said real reporty should immediately revert to and become a part of the estate of said deceased.

That at this time and on the distribution of said estate said Jessie Lee Wilhoit, the daughter of said deceased and the mother of said grandson of said deceased John Nowton Wilhoit, ohoses and selects for said John Newton Wilhoit, income paying real property of the estate of said deceased, of the value of Twenty five Thousand Dollars, based on the appraised values of the property of the estate of said deceased, and which said roll property so chosen and selected is of the value of \$25,000 and is more particularly described in Real Property—Schedule "C" hereinbefore contained.

That in and by the last will and testament of sail deceased, he said deceased, gave devised and bequeathed all the rest residue and remainder of his cotate, be the ame real, personal or mixed and where soever the same may be situate, to his, daughters, Jessie Lee Wilhoit and Mary L. Douglass.

That the personal property described in Personal Property-Schedule "A" and Personal Property-Schedule "B" hereinbefore contained should be distributed to Jesuic Lee Wilheit and Mary L. Douglass in equal portions, share and share alike.

That the real property described in Real Property Schedule "C" hereinbefore contained should be distributed to John Newton Wilhoit Jessie Lee Wilhoit and Mary L. Douglass, in accordance with the terms, limitations and conditions contained in the last will and testament of said deceased.

That the real property described in Real Property-Schedule "D" and real Property

Schedule "E" hereinbefore contained should be distributed to Jessie Lee Wilhoit and Mary L.

Douglass in equal portions share and share alike,

That the real property hereinbefore described in Real Property Schedule "F" hereinbefore contained should be distributed to E.W.S.Woods.

That any other property of said estate real or personal and wheresever situate, and not now known or discovered, should be distributed to Jesuie Lee Wilhoit and Mary L. Douglass, in equal portions, a are and share alike.

That said Jessie Lee Wilhoit and Mary L. Dourlass have from their own private resources paid and contributed the sum of \$111535.78 in the payment and settlement of debts and claims against the estate of said deceased, in order to permit the set lement and distribution thereof, and they should be credited with said sum in the computation of Collateral Inheritance Tax due in the matter of said estate.

That haid Jessie Lee Wilhoit and Mary L. Douglass should be predited with the sum of \_\_\_\_\_\_\_contributed and paid by them for the payment of the expenses of the administration of the estate of said deceased.

And it further appearing to the carisfaction of this Court that the statements allegation and averments in all petition for distribution are true and correct.

Now Therefore it is hereby ordered adjudged and decreed that the said residue of said estate for distribution be, and the same is hereby distributed as follows, to-wit:-

That all the personal property a scribed in said Personal Property Schedule "A" and Personal Property Schedule "B" be, and the same 1 hereby distributed to Jessie Lee Wilhoit and Lary L. Douglass in equal portions share and share like.

That the Real property hereinbefore described in Real Property Schedule "C" be, and the is hereby distributed to John Newton Wilhoit the grandson of said deceased, provided however the said Jessie Lee Wilhoit and Mary L. Douglass, the daughters of said deceased shall receive mail income of such preperty until said John Newton Wilhoit shall attain the age of twenty and thereafter and until said John Newton Wilhoit shall attain the age of thirty

and mal property, it believes

housver

coll, martgage or otherwise encumber or pormit to be ensumbered said real property that in that event the said real property shall immediately revert to and become a part of the estate of said deceased.

That the real property hereinbefore described in Real property Schedule "D" and Real Property and the same is hereby distributed to Jessie Lee Wilhoit and Mar/ L. Douglass, the daughters of said deceased, in equal portions share and share alike.

That all the right, title interest and estate of the estate of said deceased, of in and to the real property hereinbefore described in Real Property Schedule "F" be, and the same is hereby distributed to E. W. S. Woods.

That any other property of said estate, real or personal and whereseever situate and not hereinbefore described and not now known or discovered be, and the same is hereby distributed to Jessie Lee Wilhoit and Mary L. Douglass the daughters of said deceased, in equal portions, share and share alike.

It is further ordered, adjudged and decreed that said John Newton Wilhoit pay-to, the County Breasurer of the County of San Joaquin, State of California, the sum of \$233.03 Collateral Inheritance Tax including interest on account of his inheritance in the cetate of said deceased.

And it is further ordered, adjudged and decreed that said Jessie Lee Wilhoit and Mary I.

Douglass each pay to the County Treasurer of the County of San Josquin, State of California, the sum of \$2617.63 Collateral inheritance tax including interest on account of wheir inheritance in the matter of the estate of said deceased.

Done in open Court this 28th day of December, 1909.

W. B. Nutter,

Endorsed Filed, Dec. 28th 1909. Judge of the Superior Court.

Eugene D. Graham, Clerk.

By Jas. Y. Coates, Deputy Clerk.

State of Colifornia,

I. Eugene D. Graham, County Clerk and ex-offacio Clerk of the Superior

Court do hereby certify the foregoing to be a fall true and correct copy of the original

Decree of distribution in the matter of the estate of John H. Woods, deceased \$3596 on file

in my office and that I have carefully compared the pame with the original.

In Witness Whereof I have herounto set my hand and affixed the seal of the Superior Court this 28th day of December 1909.

(S.C.SEAL)

Eugene D. Graham County Clerk. By Jas. Y. Coates Deputy.

Recorded at the request of Bicol & Orr, December 28, 1939 at 35 minutes past 11 o'clock, A.Ma.

Hich, Adam, Bat of

to CUMPARED

Hich, Dorothes.

Heckenlaible, Catherine Margaretha Bohlender, Electrical

Hoib, Christina

(Amended decree of Dint.)

In the Superior Court of the County of San Josquin, State of California.

In the matter of the estate of Adam Hieb, decessed.

Amonded Decroe of Distribution.

W. H. Dorons, the administrator with the will annexed of the estate of dam Hieb decommed, having on the lath day of Earch 1908 filed in this Court his potition, praying for an order finally

d should

icvised

OT

fore

not

aims

IX THE

ration

gation

r rstate

Porsonal

1200

## EXHIBIT DUNKEL DJN 4

Secretary of State

Administration

Elections **Business Programs**  Political Reform

Archives

#### **Business Entities (BE)**

#### Online Services

- Business Search
- Disclosure Search
- E-File Statements
- Mail Processing Times

#### Main Page

**Service Options** 

**Name Availability** 

Forms, Samples & Fees

**Annual/Biennial Statements** 

Filing Tips

**Information Requests** (certificates, copies & status reports)

**Service of Process** 

FÁQs

#### **Contact Information**

#### Resources

- Business Resources
- **Tax Information**
- Starting A Business
- International Business **Relations Program**

**Customer Alert** (misleading business solicitations)

#### **Business Search - Results**

Data is updated weekly and is current as of Friday, May 28, 2010. It is not a complete or certified record of the entity.

- · Select an entity name below to view additional information. Results are listed alphabetically in ascending order by entity name.
- For information on checking or reserving a name, refer to Name Availability.
  For information on ordering certificates, copies of documents and/or status reports or to request a more extensive search, refer to Information Requests.
- For help with searching an entity name, refer to Search Tips.
- For descriptions of the various fields and status types, refer to Field Descriptions and Status **Definitions**

Results of search for " WOODS IRRIGATION " returned 1 entity record.

Entity Number	Date Filed	Status	Entity Name	Agent for Service of Process	
C0059415	12/17/1909	ACTIVE	WOODS IRRIGATION CO.	DENNIS DONALD GEIGER	

#### **Modify Search New Search**

#### Privacy Statement | Free Document Readers

Copyright © 2010 California Secretary of State



### HISTORY OF

## SAN JOAQUIN COUNTY

**CALIFORNIA** 

WITH

### Biographical Sketches

OF

The Leading Men and Women of the County Who Have Been Identified with Its Growth and Development from the Early Days to the Present



HISTORY BY
GEORGE H. TINKHAM

ILLUSTRATED
COMPLETE IN ONE VOLUME

HISTORIC RECORD COMPANY
LOS ANGELES, CALIFORNIA
1923

The marriage of Captain Weber united him, November 29, 1850, with Miss Helen Murphy, a member of the celebrated Murphy party of 1844. children were born to them, of whom Charles M., Jr., at one time represented Santa Clara County in the state legislature; both he and the younger son, Thomas J., are now deceased. The only daughter, Miss Julia H. Weber, of Stockton, makes her home near the city so indissolubly associated with the lifework of her father and is everywhere honored as a member of an interesting and celebrated pioneer family. Mrs. Weber, who died April 11, 1895, was a daughter of Martin and Mary (Foley) Murphy, the latter an aunt of Bishop John Foley of Detroit and the late Bishop Thomas Foley of Chicago. In temperament Captain Weber was impulsive, though forgiving and large-hearted, was liked by all with whom he came in contact in every walk of life, and he was also highly respected for the high moral principles which actuated him in all he undertook.

JOHN NEWTON WOODS.—Highly honored among the pioneers of San Joaquin County was John Newton Woods, extensive land owner, capitalist, prominent lodge and church member and publicspirited citizen, and his eventful life was one which in every respect commanded the most profound esteem and admiration of all with whom he came in contact. The family of which he was a member became established in America during the Colonial period. An ancestor, Henry Woods, who was born in Virginia, followed the tide of emigration that drifted toward the West, and settled in the wilds of Kentucky, where he was killed by the Indians in 1790. Later the family became pioneers of Ohio, where in Brown County, Johnson Woods, the father of our subject, was born in 1815. During early life he removed to Indiana, where in 1834 he married Miss Louisa M. Eastes. The American progenitor of the family on the paternal side was Rev. Robert Wooster, a native of London, England, born in 1727, who crossed the ocean to the New World and settled at Brownsville, Pa. Renouncing his allegiance to the King of England, he aided the colonies in the War of the Revolution. Afterwards he became one of the earliest settlers of Fayette County, Ind., and officiated as the first minister of the Methodist Church west of the Alleghanies.


It was characteristic of Johnson Woods that he should display in his life the love of pioneer scenes that had been inherited from his ancestors. During 1840 he removed from Indiana to what is now Savannah, Mo., where he built the first house in Andrew County and engaged in trading. When news came of the discovery of gold in California he determined to brave the perils of the unsettled West in an effort to find gold and started on the long journey, arriving at Hangtown on August 1, 1850. Soon after he began to prospect on Woods Creek, which was named for him, and was already meeting with success when he was killed on February 1, 1852, by a former friend whose enmity he had incurred by testimony given against this man in a fraudulent claim case. Surviving him were three sons and two daughters and his wife, who was born in Rush County, Ind., in 1820, and died in Tulare County, Cal., on June 12, 1906, at an advanced age.

John Newton Woods was born in Fayette County, Ind., June 7, 1837, and when fourteen years of age he

began to work as a clerk in a general merchandise store at Savannah, Mo., where he gained a practical business knowledge. Five years later he returned to his native state, Indiana, where he spent eighteen months at Knightstown, Henry County, and then came to California via Panama, landing at Stockton December 2, 1857. For a time he made his home with his uncle, Jeremiah H. Woods, the founder of Woodbridge, and in 1858 he bought 320 acres of land, on a portion of which the town of Acampo now stands, and was laid out by him. In 1859 he embarked in the mercantile business as Porch & Woods, but the following year he sold out and went to Virginia City, Nev., to try his luck at mining. On his return to Woodbridge he conducted a business from 1861 to 1863 under the firm name of Woods & Davis, then sold out his interest. In 1864 he sent for his mother and two brothers, Albert and the late E. W. S. Woods, who came hither from the old family homestead in Missouri. At this time he became actively engaged in farming on his ranch at Acampo, enlarging it to 640 acres, and continued there until 1877. With his brother, E. W. S. Woods, he became joint owner of about 8,000 acres in Tulare County, known as the Buzzard Roost ranch and after operating it for some years they sold it and purchased 8,700 acres on Roberts Island, so that they were among the largest landowners in Central California and did much to develop the rich Delta country, albeit suffering heavy losses at different times when the disastrous floods broke through their levees.

From 1877 to 1882 Mr. Woods was manager and secretary of the Grangers Union of Stockton and in 1883-84 was deputy treasurer of San Joaquin County. He was made a Mason in 1858 in Woodbridge Lodge, No. 131, F. & A. M., being the first member initiated, later becoming a member of Stockton Chapter No. 28, R. A. M., and Stockton Commandery No. 8, K. T. He became a 32nd degree Scottish Rite Mason, was a member of the Shrine, the Eastern Star, and was one of the early members of the Stockton Elks. In recollection of his identification with early events in this locality he held membership with the San Joaquin County Pioneers and greatly enjoyed the reunious of these early settlers to whose energy and fortitude the present generation is so greatly indebted. Mr. Woods was prominent in the Democratic party and was an active political worker, representing the local organization in some of the most important conventions and for twenty years or more was a delegate to every state convention. For many years he was a member of the State Central Committee and represented his district as a delegate to the national Democratic convention held in Kansas City in 1900. For five years he was a member of the board of managers of the State Hospital at Stockton, and in this as in all things, he discharged his duties with efficiency and fidelity.

The marriage of Mr. Woods took place on December 22, 1864, and united him with Miss Annie Victoria Farmer, who was born in Greenfield, Mo., January 24, 1843, and came across the plains to California with her parents in 1859. They first settled at Sacramento but later moved to Amador County and it was there that the marriage was solemnized. Two daughters blessed this union: Jessie Lee married the late George E. Wilhoit and sketches of their lives appear elsewhere in this history. Mary L. was Mrs.



John N Words

McDonald Douglass, who was born on Washington's birthday, February 22, 1869, and passed away July 4, 1919, her birth and death being on patriotic days. She always showed a keen patriotic spirit and during the late war was an enthusiastic worker for the various Liberty loan and other war drives. During the first Liberty loan drive she sold one million eight hundred thousand dollars of Liberty bonds. death of Mrs. John N. Woods occurred at Stockton April 7, 1900. Mr. Woods greatly mourned her passing and only survived her until December 4, 1906. when he passed away after a brief illness. A devout Methodist, he was one of the stewards and trustees of Grace Methodist Church at Stockton from 1872 and did much for the furtherance of Christianity. He willed this church its present site, 75x100 feet, on the northwest corner of Channel and Stanislaus streets, and with it a legacy of \$25,000 to build a new church as a memorial to his wife, a bond of unusual affection and devotion existing between them. This bequest was faithfully carried out by his two daughters, who followed their father's desires in every particular and also added another \$9,000 to complete and furnish the present beautiful church. His life was so clean, so devoted to those whom chance or circumstance drew near him, so benevolent, that it will ever remain worthy of emulation.

MRS. JOHN NEWTON WOODS .-- An estimable and greatly loved woman whose long years of residence at Stockton had made her much endeared to a large circle there, was Mrs. John Newton Woods, the wife of one of San Joaquin County's honored pioneers, whose life history is given in a preceding sketch. Mrs. Woods, who was in maidenhood Miss Annie Victoria Farmer, was a native of Missouri, born at Greenfield on January 24, 1843. In 1859 she left her studies at the Moravian Academy, Salem-Winston, N. C., to accompany her parents across the plains to California and though but a young girl at the time she ever carried a vivid picture of that long, toilsome journey of over five months. The family settled at first in Sacramento County, then removed to Amador County, and later took up their residence at Woodbridge, San Joaquin County, where her father became a well-to-do stock raiser and farmer.

In 1864, while the family were residing in Amador County, Miss Farmer was united in marriage with John Newton Woods, and they took up their residence on the larger ranch he had purchased in 1858. the year after he came to California, and part of this place is now the site of Acampo. This remained the family home until 1877, when they took up their residence in Stockton, where Mrs. Woods resided until her death, on April 7, 1900, survived by her devoted husband and two daughters, Mrs. Jessie Lee Wilhoit and Mrs. Mary L. Douglass; the latter passed away on July 4, 1919. Mrs. Woods was one of Stockton's best known women, occupying a leading place in social circles, where she numbered her friends by the hundreds. She was a member of Homo Chapter O. E. S., Stockton. A prominent member of Grace Methodist Church, her many charitable acts and kindly deeds will ever make her memory revered.

ALEXANDER C. OULLAHAN.—A splendid example of what a man may accomplish who follows an intelligent, honorable and persistent course is shown in the career of Alexander C. Oullahan, managing secretary of the Stockton Chamber of Commerce and ex-mayor of the city. A native son, he was born in San Francisco, December 17, 1871, a son of the late pioneer couple, Denis J. and Julia (Baine) Oullahan. The former was a pioneer of the state and served as state treasurer under Governor Stoneman. He became prominent in business circles in the state and died in San Francisco in 1889. The grandfather, Robert Oullahan, was a civil engineer and was attached to the Royal Engineers Corps of the British Army.

Alexander C. was educated in the public schools of Stockton, whither his parents had moved in 1873, and at St. Mary's school of this city; then he took up the study of law and after mastering the rudiments of the profession, became associated with J. D. Peters and thereafter devoted his time and attention to water transportation and the grain industry in this county. Later he represented G. W. McNear, the well-known grain exporter.

On February 1, 1916, Mr. Oullahan was appointed to the office of mayor of Stockton, by the city council, to fill the vacancy caused by the death of Mayor R. R. Reibenstein. So well did Mr. Oullahan administer the city's affairs that the following October he was unanimously elected to the responsible position, serving under the charter which he helped to prepare. During his administration the city of Stockton enjoyed the greatest period of growth in its history and many of the big movements looking towards greater prosperity and progress were started. One of the achievements of his administration was the acquisition of Oak Park by the city, consisting of 30.6 acres and formerly known as Goodwater Grove by the old settlers. In 1905, Mr. Oullahan had been elected to serve as a member of the city council and was thus well prepared to discharge the duties of the office of mayor, and it has been repeatedly said that he was one of the best-liked and most popular mayors that Stockton has ever had. He was mayor during the War period and named the exemption board, and was active in all war, service.

When the Chamber of Commerce was organized Mr. Oullahan was among the most ardent supporters of the movement and has ever taken a keen interest in all public activities since reaching early manhood. His appointment as managing secretary of this important body was a most wise choice, as he is undoubtedly the right man for the position, both by training and education. His foremost positions in the city places him in the front rank of the upbuilders and builders up of city and county, and Stockton recognizes in him a worthy and honorable citizen. Politically he is a Democrat in national affairs but is so broadminded that in local matters he considers men before party. Wherever he has been most needed there he is to be found at all times and as managing secretary of the most important body of citizens of Stockton he has continued the good work and been the means of making the city of Stockton known all over the United States. During his busy years Mr. Oullahan has been a contributor to the press of California, and while in the employ of J. D. Peters he published a monthly magazine called the Buzz. Besides his ability as a writer he has distinguished himself as a public speaker. He served seven years as a member of the library board, resigning after being appointed mayor.

When Mr. Oullahan married in San Francisco on Nov. 23, 1897, he chose for his wife Miss Catherine V. River of San Francisco, a lady well qualified to be the helpmate of just such a public man and who shares with him the good will and confidence of their host of friends. They have three children: Leanore J., Alexander C. J., and Catherine M.

EZEKIEL WILLIAMSON SMITH WOODS. A model citizen whose life work was direct, straightforward and highly constructive, the late Ezekiel Williamson Smith Woods stood among his fellowmen as one of the biggest and most thorough builders of Central California and whose work added inestimably to the wealth of the community. The development of his lands, which were uncultivated acres when he took hold of them, has thrown many thousands of dollars into this locality, benefiting this section of California generally, in that a tract of its richest land was brought to its generous yield under Mr. Woods' able management. When he passed away on June 22, 1922, he had amassed a fortune appraised at considerably more than a million dollars, the largest estate ever filed in this county.


Mr. Woods, popularly known as "Smithy" Woods. was born in Missouri in May, 1849, in the humble home of his parents who had journeyed from their childhood homes in Indiana to pioneer in the new west. His father was engaged in selling Missouri mules to Southern planters, and his partner, Ezekiel Williamson Smith, asked that his name be given to the new arrival in the Woods family. Mr. Woods always felt that it was an honor to have borne the name of this sturdy frontiersman, who was an uncle of the late James C. Smith, father of Charles B. and Dow Smith, well-known farmers here. Mr. Woods' father came to California in 1850, lured to the land of gold by the stories that reached even the backwoods hamlets, leaving his little family at the home place and planning to have them join him at the mines. He landed in Placerville and went on to Mariposa, where he was killed in a mining trouble. His brother, Jerry Woods, came to California the next year to look up the pioneer, and settled on the land where Woodbridge is located, the village being given his name. He conducted the first ferry over the Mokelumne at that point and was killed there in June, 1864.

Here the interesting California careers of the Woods brothers, John N., and E. W. S., start. John N., who became one of the best-known citizens of San Joaquin County, and a trusted public official, came out from Missouri in 1857 to join his uncle, Jerry Woods, at Woodbridge, and his first letter, sent to his mother urging her to come to California. was one of the first carried east by the pony express. The Civil War came on and in January, 1863, the mother and her boys, one of them the subject of this sketch, left for California, sailing on the steamer Northern Light from New York in February. The steamer made a long detour to avoid the privateer Alabama, then feared on the high seas, and reached the Isthmus safely. They came up to San Francisco on the Sonora, arriving in Stockton March 14, 1863. They went direct to Woodbridge, near where John N. had taken up homesteads for himself and his mother on the present site of Acampo. That section was heavily timbered and covered with chaparral, but the boys soon cleared the land. The next year, 1864, was dry and cattle died on every hand, food becoming scarce and very high. In 1859 the railroad was built through that section and the boys sold their wood to the company. They also chopped out the right of way for two and a half miles north of the river, for which they were paid \$125, which to them was big money. In 1869 the boys started with their four-horse team over the Sierras to the White Pine mining section in Nevada, and here they made as much as fifty dollars a day, hauling rich ore to mills or shipping points, but the life was not to their liking, so after a few months they returned to California.

E. W. S. Woods later went to Butte County, hearing that the lands there offered good chances, and there his honesty and integrity won for him the backing of a bank president in Chico, who advanced him money for his farming operations, trusting him because he was known to be honest and capable. "He's honest and will make his way in the world," this farseeing banker declared, and he later made Mr. Woods his confidential agent to handle big business. The year 1876 brought bumper crops and Mr. Woods prospered, selling a section of good land for fifty dollars an acre. He then returned to Stockton, where his brother, John N. Woods, was well started on his way to wealth, being connected with the Farmers' Union there. The brothers then started their investments in lands. Among their purchases they bought a section of the Mitchell ranch near Modesto, picked up a half section east of Farmington, and were directed to Tulare County by George Crossmore, a wealthy local capitalist, who financed them in their purchase of 9,000 acres near the present city of Tulare, for \$45,000.

In 1880 Mr. Woods moved to the Tulare lands with his family and there began the hard struggle that brought the brothers great wealth. There was then but one house between their place and Tulare Lake, but the plucky young farmer and his helpful wife made the best of their surroundings and brought the tract into marketable condition by the introduction of water, drilling some of the first artesian flowing wells in that county and used for irrigation. Six years later they had 1,000 acres in alfalfa, a large herd of cattle and had enlarged their acreage to 14.000. Selling out to a Los Angeles syndicate, they paid back Mr. Crossmore his \$45,000 and cleaned up \$375,000, also selling their Modesto ranch for forty dollars an acre, just double what it had cost them.

In 1887 the Glasgow California Company owned the upper and middle divisions of Roberts Island, and after it was leveed Easton & Eldridge got an option on the 20,000 acres for thirty dollars an acre. The Woods brothers were promised a third of it, but were crowded out and finally had to buy separate tracts, securing 12,000 acres at forty-five dollars an acre. Later they bought the Gersbacher tract of 1,100 acres with the growing crops, and when harvested, the land cost them twenty-seven dollars an acre; they also then got 3.000 acres from the option holders, which, after the crops were sold cost them eighteen dollars an acre, now easily worth \$500 an acre. On March 22, 1893, the levees broke and the Woods brothers were broke but not discouraged, though they owed \$120,000 on the property. When some bankers wanted to close them out, J. D. Peters of Stockton stood up in a



E.N.S.Moodo

bankers' conference and announced that he would give his check for any amount needed to carry John and "Smithy" Woods, and their credit was again established. Balfour Guthrie advanced them \$40,000 and they bought the dredger Roberts Island and rebuilt the levees. They got no crops in 1893 nor in 1894, but in 1896 they sold their crops to Balfour Guthrie for \$165,000 and the next year they received \$130,000, thus making money fast, though they were paying \$18,000 a year interest. That their judgment was well founded was shown by the fact that when Mr. Woods' will was filed, one tract of land on Roberts Island was appraised at \$912,027.

After this life ran along smoothly for the plucky farmers, who were undaunted by disaster, and they amassed large fortunes through their foresight and industry. In December, 1900, when John N. Woods died, the brothers owned over 8,000 acres of farming lands in fine shape, a vineyard of 800 acres at Acampo, worth at least \$500 an acre, besides other valuable properties, which were amicably divided between the heirs of John N. Woods and the surviving brother, E. W. S. Woods.

Mr. Woods' first marriage united with him Miss Lydia Downing, who passed away in Acampo, and in Elliott, Cal., May 8, 1878, he was married to Alice M. Markle, born in Fairfield, Jefferson County, Iowa, a daughter of George and Sophronia (Springer) Markle, who were born respectively in Holland and Indiana. Coming to Pennsylvania as a young man the father later moved to Iowa where he met and married Miss Springer and engaged in the mercantile business in Keokuk until his death. Afterwards the mother and the children came to California via Panama, arriving in San Francisco in July, 1867. Mrs. Woods survives her husband making her home at 1109 North El Dorado Street, Stockton, surrounded by a large circle of friends, who hold her in high esteem for her many gracious qualities and her generous spirit. Mr. Woods was also survived by a brother, A. J. Woods, of Stockton, and three sons, Lloyd H., Armand and Marcy Woods, the two former of Stockton, and the latter at Monterey. He also left two granddaughters, Mrs. Maria Park Grunsky and Alice Armand Woods, and a grandson, Lloyd Henry Woods.

Mr. Woods was a Knight Templar and 32nd degree Scottish Rite Mason as well as a member of Islam Temple, A. A. O. N. M. S., in San Francisco, and a member of Stockton Lodge No. 218, B. P. O. E. He was deeply interested in the cause of education and served as a member of the board of education for twelve years, being president of the board for six years of the time. He was president of the board of trustees of the Stockton high school while the building was being built and took a strong stand for the present location of the high school instead of close in where they would soon be crowded for room. Looking into the future they now have by his foresight four blocks of ground for the high school site. Mr. Woods, with his brother John N. Woods, was also largely interested in mining. Since his death Mrs. Woods, ably assisted by her sons, is looking after their large interests, the sons having the management of the large ranches and vineyards. Through all the varied experiences of his interesting career, Mr. Woods had the confidence and respect of every one with whom he dealt and the universal commendation as a man who had never done any one injury nor ever taken advantage of a man in a trade, rather taking the worst in any deal in which he was concerned. Never sacrificing principle to personal expediency, he ever showed signal integrity of purpose, placing true valuations on men and affairs, and well deserving the high place he held in the community's esteem.

DENNIS BURNS.-The enviable distinction of being the oldest building contractor in point of service in Stockton is due Dennis Burns of 921 South California Street, who was born in County Wicklow, Ireland, on May 4, 1854, and came to this country in 1859 when his father brought his family, including the mother and two sons, to America. thus reared and educated in Greenwich, Conn., and in that town was apprenticed to the carpenter trade. He served under an experienced contractor, and he himself became an expert carpenter. In 1873, at the age of nineteen, he left home, and for two years he worked at his trade in Erie, Penn. Late in 1874. however, he pushed on West to San Francisco, and in the Bay city found work on the Grand Opera House, and later he was given employment in a planing mill there. After that he did contracting for himself, beginning in a small way; but finding things rather dull in San Francisco during the Centennial Year, he went inland to Stockton and took charge of the building of a house for L. Henderson, near Acampo; and since that time, he has been continuously active hereabouts, operating, always more and more extensively, not only in San Joaquin County, but erecting many building in Amador, Stanislaus, and Contra Costa counties.

In Stockton, Mr. Burns built the United States Hotel, the El Dorado School, the Weber Hall, St. Joseph's Home, (all save the last hospital) and remodeled St. Mary's Church and added to it the spire. He also put up Dr. Asa Clark's residence in the State Hospital grounds, the Jackson school, the first City Pavilion, the Hickinbotham Block on East Market Street, and also the Hickinbotham residence, and many fine homes in the northern part of the city. He constructed the buildings for the Tesla Mines in Contra Costa County. He laid the timber in the Court House erected in 1890, and erected the County Jail on North San Joaquin Street, and was for two years superintendent of building of the San Joaquin County Jail, and built the San Joaquin County Pavilion. His work has always been first class, and it is not surprising that such has been his prosperity here that he now owns valuable real estate in Stockton, including four houses on the South side, which he himself built. He put up one of the finest residences erected on the South side, having bought the lot from the late Captain Weber.

Mr. Burns was married at San Francisco in 1880 to Miss Mary Elizabeth Kelly, a native of Maine, and they have had ten children, seven of whom are still living. Catherine has become Mrs. Kerblow, and the mother of four children. Ana is Mrs. Murl. and the mother of two children. Maude is Mrs. Richmond, and she has one child. Georgie is Mrs. Springer, and she has one child. Georgie is Mrs. Springer, and she has one child. a son Sydney. The sons are: Edward; Robert, who was in the World War serving as a member of the Ninety-first Division, and he saw active service on the battlefields of France: Harry married Miss Clara Anderson, of San Francisco.

### EXHIBIT DUNKEL DJN 6

State of Caufainia United States of am J. P. Hhetney chase Come Greating: Caufernia To au to when Whenas under the provides to and Cert of langues of the United States approved to haveny eight day of September 08 cm thousand fight be dud and fifty enterled an act to inable in Goods of arkansas and other states to reclaim strang dand within their limels in which act the marries of allater and selling apart- becamp and Ourflowed Comole is fully out flith: and thereas the Segerlation of the beats of bourfarmia has promoted for the occurrence lower conce of paid Lands by Statutes enacted from time to time: and thereas it appears by the bestificals of the Regester of the State Sound office tumber 2182 hiam date choumber 200 as one thousand eight hundred and eventy oil and usual in accordance with the provisions of law, that the tracks of swamp and Ourflowed Lands heremafter described have been ducy and properly ourweyed in accordance with low that fuce payment how been morde to the blots for the partent- therefor; could bornds being consider for for for bounty and described as follows to pollow beginning thes 1275 Swamp and Overflowed Sands Con Dogini County Townships Mes 10 1 South on all the Ranges Now I 5 and 6 East mount Diale merolian au of township It Q & 6 weefting for signing 1. 12 02 30 04 and of Portions of eres 25 and 16 an 3/2 2 4 R 4 6 Secs 02 00, see and party 3 for 26 27, 21 29. 30. 31. 35 and 36 in 1 p et R - 6 bes bio 10/10/15 on Sp. 1. A. Q. 4. 6. Best St. W. on o party of the St. W. 19.20, 29 and 32 m 1/ 1/ 9 66 Parkons 120 120 He deceded a south was the

of authority in me vested have granted to go a out and conveyed and by these puents do grant bargan lands with the appetitenances thereinto belonging to have and to hold unto him the sound of thisting his heris and assigns forever. In Festimony thereof & William Ohur Governor of the state of Carefornia have caused the letters to be made patent-and the real of the black of baleformia to be hereunto official known under my hand at the lairy of baccaments this the leverily fount day of cloverwed in the year of our Lord one thousand eight hundred and eventy eig. Helliam Duoni

Governor of State (CO) Cutist Thomas Beck becritary of blate find bountersigned the Minis Register of State found affect Received Stocklin December 5th 1876 from M & Thusber County Preasured of San Joquen County State of Conformia the cum of chine Thousand One Henched + liverely there 19/100 \$ 9 125 19/100 dollars the

came being the Comount parol in on the following Swamp fand Surveys in Destret to 220. to wit 1266. 1273. 1267. 1275. 1816 1321, 1822. + 1355 as per

M 50 00 50

oren Bed

FIRST STATE OF THE PROPERTY AND

----

(5.55)(000-4)(

---

-----

Statement received from the serveyor General's

office, his 5 per cent, all of which bour been assigned

to J. P. Hhetney

9. It hetney Seconded of the righest of J. 9 Whiting Jonny 14t a 01874 at 10 min part 3. Out PM

State of baleformia United States of americal State of Comerceal State to be Chadbourne presents chave Come Gueting: Thereas Under the provisions of and Act of Congress of the United States approved the leverty

eight day of September 49 on thousand eighthun-

Joel P. Whitney Tie Inderture, Made the Fifteenth day 1 Morton Gisher and Severely Gers of Retween Job P. Chitrey party of the first fait, and Totor C. Fister party of the second fruit. Witnesdle Shat the said farty of the first part, for and in consideration of the im of disty thousand (Isacoo) Dollare, in gold coin of the united Sales of America, to few whand, aid by the sail faity of the second frust at o refore the susaling and delice ey of these presents, the receipt whereof is hereby acknowledged. His granted burgained, sold, and and confirmed; and by these resents Does grant, togain, sell convey and confirm mile the said water of the second part his reme and assigns for ever, ch. I there I add and parcels I land strule and being Noteste dand, in Dan Joaquine County State of California described as follows to wit , In Township Que (1) South le Fire of Cuts those portions of Sections welve (12) Chinter 10 Junter (14) Sweety two (2) owenty thereo (2) dware source 127) and That, Four (4) lying South and East of the level N constructed air of High Ridge and Nuck Blough from the I'me lot the dan Jorquin lives Known as Jums butoff I Willh live also the whole of Octions dwenty fores 60 Swent Five (25) Timety dir (26) White five (35) and the to sel 1, teacher with the Said execute the land out while it is ditualed . In Down the fol we Worth Range dies 510 til on furtione of Sections ( Tre 0, Dwo (2) and Inche the in Ont of Mille tives; partional North half 1/2/and back Intf (" ) - Outh Oast quarter (") of Dection Thirteen and also the choti East quarter (4) of South Cast quarter (4) of dection Questy ione (24) In Journship One (1) Shorth Change Sir (1) East: Factional West half (12) of dection Sevention (11) paction of Hest, half (2) is dection Eighten (1) South half dorth West quarter (16), Thet half (12) of North End greater (16) and South East quarter of North East quarter (1) of the Linter (9), Hest half to and double the street

Frenty (20), North half (12) and South Stest quarter (14) of Section Twenty Sine (29) Wholes Sections Shirty (00) and Thirty Que (51), What half (12) of North West quarter (14) and South West quarter (14) of Section Thirty Dwo (52) : En Jour & shift One @ South Runge Dix ( East: North West quarter (1) of Section Five 10 South half (12) South Phat quarter (14) and thist half (12) of South East quarter (14 of tection Dix (6): a strip of land fronting on the San Jouquin River and running Westwardly three from of uniform width to contain? Eighty (80) acres being parts of the following tracte to with fractional South Hest quarter (14) of Dection Four (4) South Cast quarter (Wand Out half (12) of Forthe Dest qua ter (14) of Jection Sire (1): While Dections deven (1) and Eighten (a) West half (12) of Section Eight (8), West half of Section Seventeer (11) these portions of Section Minuteen (12) and of West hat (2) of West Sulf (2) foreton Twenty (20) lying North of the Percader Shart line. The same being of Mount Diable Suse and Meridian Logether with all and singular the leverents; hereditaments and infilmationaries thereinto belonging or in any wise appeartiming, and the reversion and to risions, remainder and is mainder, tents, is sues and free its the ods And also all the wate, right, little, interest, for oferty, possession, claim and de wand whatsvere, as well in law as in equity, of the said harte of the sist just of in or to the above described have is and every fresh and france thereof, with the plantenance! o Have and to Holl, all and singular, to above mentioned nd destited her ind lighter with the of purtinances unto the said faite of the second at his hiers and assigns forward In Witness Whereof the said furty of the first has hereite set his buildered seed this day and gray first above mitten Signed, Ocaled and Delivered \ J. S. Whitney Couls in Presence of Him Handing Olato of Onlife wine

of the second fact, his him executors, asministratore and assign that he has not made wone, committed, excuted or suffered. any act or acte, things or things whatsower, whereby or by means whereof the said fremiers, or any part or paral thereof, now are in at any time hereafter shall, or may, be imprached, charged or incumbered, in any manner or way whatsoever. sents set his hand und seal the say and year first above sine Digner, Sealed and Delivered Dof Thearts were 3 in the presence of J. W. Cotton ) State of California ( in this 30% say of July in the year Eightern hund is und Seventy Eight, before me S. Sheart Known to me to be the person whose me is Indescribed to the northin instrument, and weknow edged to me that he executed the same! In Wilmed (Whereof. I have hereunts set my hand and affixed my official tent at my office in the said & ounty of Alle the say and year in this weitifieute first above written! Motory Vinte Recorded at the request of Mo. Confunter Sept. 104 About 198 at 30 min. past 2 ocin, P.M. This Indenture, Made the fiftrenth one of March, One Thinsand Eight Ha M reton C. Fisher. James Red Okivart. Toud and Deventy seven! Between James Cla: Buten Norton Contest Fieles of London James King, Ongland of the first part, and fair Muchant and James Sting all of Clasers in the United Kingdom of Great Britain and the of the second part, Witnesoth, That the said for the first part for and in consider to the

yea & ighter hundred and severely & ight, before me 1. 10 Cotton a Mosary Public, personally appeared Daniel 21/ I. Shoul, tower to me to be the person whose name is intescribed to the within instrument, and acknowle Edged to me that he executed the same. In Witness Who woj. I have herewith set my hand and affixed my official sent, at my office in the said & ounty of Bolance the ray and year in this Weitified first above written!

[ Matury Publice # Notury Viblic Accorded at the Sequest of Mr. Chaifander Sept. 10th As Morton C. Fisher. Stis Indention, Mount the fifteenth way for March Une Incurand Gright Hus farmer Reid Stewart. Coud and Deventy severy. Between Janus Clu: Burton. Morlow Coutest Fisher of Londow Janus James King, Congland of the first part, and fame Reid Steer art, Merchant, James Clark Burton the United Kingdom of Great Britain and Fred of the second part. Witnesseth. That the said part the first part, for and in consideration of the per

five Dollars lawful money of the United States of Amical to him in hand paid by the said parties of the second part, at or before the encealing, and selivery they presente, the receipt whereof is hereby acknowledge Hath granted, bargained and sold, and by these present both grant bargain, and sell, unto the said partiel. of the second part and to the survivored and survivor of them! his heirs and assigned, as joint lenanted and not as tenante common! All those certain tracte pieces or parale of land situate liging and being, in Roberte I Stand Sanfoaquin County in the State of California particularly described as follows vize: In Sounship I (ene) North Sange (5) Gust those pertient of inchioner 12 (twelve) 13 thinking 14 ( fourteen 1 22 (twenty two) 23 ( hventy three) 27 (twenty seven) and thirty four I lying South and Gut of the Level emstructed along High Ridge and Duck Slough from that branch of the San Joaquin Piver Known as Sund Cut off to Middle River: also the whole of sections 24 thronly four) 215 thwenty five ) 26 (threaty six) 30 ( thirty five) and 36 (thirty six) together with the said Level; and the land on which it is situated. Fractiona South East quarter of section 34 thirty four excepted. In Soundif Hone! South hange 5 (pivo) Cast then prochens of sections Hows Most and Theolar lying, Gust of the Middle liver fractional South half and Gast half of South Gust quarter of section 13. (history) and was the Worth Gust quarter of the North sat quarter of section 2/4 (hverty four) In Township 1 comes Touch Range 6 (six) Gust, Fractional Mist half of section 19 pour tun) fractional well haif of section 15 (eightern) South haf North West quarter, West neel of North Bast yout: and South bust quarter of both bust quarter of section 19 minthen West half and South Cast quarter of decline . 24 (Twenty- mine) whole sectione 30 (thirty) and sellhity-

quarter of section 32 (thirty two), On Township 1 (one) South Co Char 6 girls Past North West qualer of section offices North half Day west quarker and Wed half of South bast quarter of section to ry of rledge (six) West half and West half of Gast half of netion Herents Mills half of Med half of section 17 (swinters) Section 18 (righters). present those portions of section 19 (minutary) and of the Mest half of the hil. Grant North line. All being of Mount Diable base and wor of 1 al meridian according to the United State Survey. harale Together with all and singular the tenements, hereditaments and appartenance thereunto belonging or in anywie appertaining. larly and the reversion and revisiones remainder and remaindered, will issues and profite thereof. And also all the estate right, title thinken interest, property, possession, claim and semand whatevery evens well in law as in equity of the said party of the first spent envof, in or to the above described premises and every part for that pured thereof with the apportenances. To have and to the Cut all and singular, the above mentioned and viscribed from venty iser, legether with the appartenances, unto the said france 136 of the secont part their heirs and assigne forwards and on joint tenante as of oresaid, In Mitnes Whereof the wof party of the first part both hereunto set his handle a Signed, Sewed and Delivered Morton C. Fisher. Co 11 unal in I reserve of C. V. Join ) 13 Tale of Calyernia su, i lust. Hilly Country of Sun francisco. Un this Swenth way Worth September, in the year As. One Thousand to fevent Hundred and Seventy Teven before me, Colling and In said fity with Operand of orten Contra France April 1 half and 19 me to be the person manual and overlet and sand when un in subscribed to the within sometrument, the hon ledged to one that he executated the ntyp=

This Sudentine Made the Southernt day of Muy in the year one thousand Peteren John HV. Ferres . Receiver Danlen in the action heremafter mentioned, of the first part and James Reil - Hewart , James leberte Quiter by James & Ting of The second pail. with theres at a session by the Superior Court of the Country of San Josquin . State of Contiguina held at the live Nouse is The City of Stockton in said (vinty of San ) agricon The 2% day of housester 1886, it invaning a The Attings ordered adjudged and decreed by said could in a certain action de Hen feriding in the Raid tourt, between James Reid Stewers Th. morton! Contes Lisher M. M. Brierly JM. Islandenship. L 9. Kenting John Christ, Henry Button W. P. Magina (Robinson ) Granstactor, Jesso Stewart to her lehame - Peterman, Dan Batti, antrain Statti, - Bleward Verrier . S. Durand . a. M. Manney . J. Lawing O. Hanson, Hanson . D. Peter, William Shoring congstandt W. advisorson , M. Hareldson . ) Hart . Call John Bahn, James W. Henning Sach a Henry B Speil Com Jane Stiles, Son Joaquin Valley Builty Roore: AC Buith, Storeton Buckling and Son, association Order Van Roll & and Jarke me afee - defendants what all and singular The premises mentioned in the top in paid dull in said Judgment desered at . he sold to the Trighest response the hidder, at public acidion by a Received to be of frinted by the out, and that notice be given by Quelities if Duch Pale, by for thing on the fine and place of sunt pole particularly describing The property to be and for at level twenty & Lyone such sale, in the township where said property to the unted and also we the township or City where said property wow to ke sold and publishing a copy thereof , at last once in will for the same period, in some newspaper fourlished in The action suight become a purchaser or purchasers, at such sale, of paid lands and premises described in said execute the functioner or purchasers it said vale a deed of the of the property sold, und Whereas afterwards and on the 2-1 th day of north said Court day appointed said John VV. Ferris Receive such Judgment into affect, and thely qualified as anche to The paid order and you want of said that said he for y of May one those and eight hundred and is stay

Judgment mentioned . due notice of the line and place of such sale Laving Loan first given, agreeably to the said order and Judgmes at which pale The premisoning paid Judgment described and have after described were struck off to the paid parties of The Decond part for the point of three him deed and fifty thousand dollars that being the highest pune didden for the Dame, now The Indutione witnesset to that the said Receiver . the party of The first part to these presents, in order to carry into the sale on mine by him as aforesaid, in pursuonce of the order and Judgment of the Said Court, and in Orgonity to The statule in such case made and provided, and also in consideration of the premises and if the paid to of money so hidden as goodsoid . having been first haid by the said farties of the second hath Jugained and and and by these pres doth grant and convey unto the said parties of the second parts those pieces, parcels and tracks of land situated lying and bung on Roberts Island in said Country of Surgenier, State of language and which pieces, parcels, and tracts of land are particularly cited as factours maniety !! (Ill Those portions of Sections twelve (12), that fourteen (111), twenty two (22), twenty three (23), twenty leven (27) thirty four (34), I ying South and East of the lovce constructed its Vigh Ridge ( so called ) and suck Stough, from that branch of the wine Themer farmen as Burn's Cut off, to middle Rever. Oleo Declions twenty- four (24), twenty fine (20), twenty side thirty-five (55), and thirty- six (36), all in Township note ? north, the fine (5) East of Mount Diable Base and mendian, Together with & levie and the landon which it is citrate, Wiso the portions of Section one (1), two (2), and twelve (12) Townships no one (1) South. Range fine (5) Bast of mount to "meridian lying east of said middle River; and the fracts haif and But half of the Suth-east quarter of section thisters und also the north sant quarter of Section twenty fur (24); att also the fractional west hulf of Section Seventeen (17). The field west half of Section Eighteen (18), the South hay, the nothing ter, the telest huggesthe north but quester and the South was of the northeast quarter of section mineteen (19), The west for South last quarter of section twenty (20), the north hage west quarter of section lovery nine (29), Section things thirty one (31), the West holy of the north weel questice, center of section thirty two (3 2), action for north. Range Six (6) east of mount Disks Busing mes also the north west quarter of Section for ( 5). The 200 South West quarter and the west hay of South ports Sicks; the West hay and the west de (7). He west key file with your Eighten (11) . Hore find

or in anywise at partaining . and described and hereby amonged as intended on to be wenter the said parties of the second part their heirs and assigns, to there and Their only proper use, designed and behorf for as appressed, hath hereunto pet his hand and seal the day and year first whome Written John W. Lerris Ricerica. State of Contiguous Country of Sharforging for are this fourth day of June and. a Ritary Buttievin and for said touchy , fersonally up proved John IV. Here & Known to me to the The person whose name is purseriled to The within instrument, and he ask mouledged to me that he rescribed the same. In Witness Whereof, I have heren to set my he Reended at request of arthur Bell august 6 18,50 follow him Just the This Intenture made and entered into This James Reid- Henart for theouth day of Illay in the year one thing hames Celark Burton James String - and wight hundred and sighty seven, Between James Reid - Stonast, James Charle Bunter and James Ming of Glasgow. Settlant 9.13. Magner in the Kingdone of Great Britaine and Dreland Tagues (1. Morrissey Jenices of the first part, and O.13 Wagners. James of Thornis soy as S. Shorting of Sanforgar Country, State fruit is y the second part D. Atrusting Metucase The: And Whereas John W. Fire s did as Received by del duted fauticath day of may in the year one Thousand the first part certain real estate situate on Roberts Below in The Country of San Joaquere, Stale of Carefornia,

Filed for record at the request of do. U. Fish fune 16th ferres (5-5) 1891 at 12 min. frast 2 oceock P. mi Jas Reid Stewart Binten Eighth day of fune, in the year fas King of our Lord one thousand eight hundred and ninety one Between James Clark Bunten, as Reid Stewart line of fas King teen. (17) raid John N. Woods renty that Treat Britain the harties of the first hart, and John N. Woods and E. W. D. Woods of the leity of Stock ton leounty of Sanfoaquin and State of California the farties of the second hart. James Reid Stewart and dir James the lilest ntein 0 (720) ralf (1141) Melion, Witneseth: That the said parties of the first han for and in consideration of the sum of Den (1000) Docears, I look down of the United States of america, to them in hand haid by the said frarties of the second part, they are eight whereof is hereby acknowledged, do by the said frarties of the second the said frarties of the second frart, and confirm unto the said frarties of the second frart, and to their heirs and e and Caster adred 8 taining مه e harty 1/3) of the assigns forever, all those certain lots, hieres, or harceles of land, situate, lying, and being in the bounty of Sanfar State of California, and bounded and particularly describe onging, n and as follows, Tourit: Commencing at the North East corner of Section ARMEN. One (1) Ji S. R. 5 E. Mrt Diable Meridian; thence running West 87 chains to East bank of Middle river; thence running al raid to the the egid East bank in courses and distances as follows. viz: \$ 43 1/4° West I chain 90 links; \$ 161/2° West 2 chains 25 links no and South 233/45 East 2 chains 96 links; 864 64 645 East 7 chains of the links; South 333/40 East 6 chains 50 links; South 37/40 East Chains 95 links, South 221/2° East 6 chains so links, South 6/20 East 4 chains 70 links; South to chains 50 links; South 343/4 East 3 chains 8 links, South 770 East 8 chains 25 links wick seal South 800 East 3 chs 35 links North 86 140 East 7 chains 13 links South 86 14° East I chain 30 links; South 63344° East I chains 90 chains: South 41340 East 2 chains 30 links: South 241/2 East Ichain 25 links: South 30 1/2° East 5 chains 15 links: to a stake in the centre line of brose Lovee: there along the said centre line South 67° East to a stake 45 chains 37 links teres ens e fore me ty, reading y appeared from its intersection with river bank aforesaid thence World be chains 86 links to place of beginning containing 405 to con Second; Commencing at the N. E. con of July 197 C.R. 5-6. described cented M. D. M. thence running & Top cha 86 links to a stake in , me that centre line of loross level; thence along said centre line in courses and distances as follows, viz: 8663/4° & 8 chains 74 le South 63/2° East 3 chains 75 links: South 63/2° East 3 chains set my ice in links, South 86 1/2° East 3 chains 61 links; East 24 chains 40 n this links, toustake; thence north 21/2 West 74 chains 14 links to stake, thence West 40 chains to place of bugg ubbe

of said thirty in hundre

305 The acres. Phird: bommening at the N.G. corner of D.E. "to of Jour Journing South 39 chains links to a stake; theree West 110 chains 70 links to East bank of Middle river; thence along said brank in course and distances as follows, 1713: North 1/1/10 Coast 15 chains la links N 5 chains 25 links; Cast 7 chains North 2-70 West 21 chains 30 links to a stake, thence Gast 11.1 chains or links to place of beginning containing 152 too acres. all bearings true war 170/11 East as per surveys made by Frank & Brown level Engineer Together with all and singular the tenements, hereditaments and appurlenanced thereunto belonging, or ten anywise affectaining, and the reversion and reverse tremainder and remainders, rents, issues and profets thereof To have and to hold all and singular the said fremises, to gether with the appurtenances, unto the said parties of the second part and to their heirs and assigny forecers first frant have hereinto set their hands and seals the day and year first above qurilling. Signed, Sealed and delivered in the freene fas Reid Stewart soal Jas Clark Sunten Ideal Henry M. Mc Stelle has King her folin Vlakefield iterria I their attorney in fact. leity and Country of Ban Francisco.) On this 9th day of fine, in the year one thousand eight hundred and ninety one thefore me, Henry M Me vill a notary Rubles in and for said bity and bounty, reading therein, duly commissioned and suronny personally a proceed form Wakefield Ferries benown to me to be the person described in, and whose name is subscribed to the within Instrument, as the attorney in fact of fames Reid I tewart, fames belark Bunten and Dir I mes King and the said John Wakefield Ferris acknowledged to me that he subscribed the normal of fames Reid I tewart, barnes of James Reid & tewart, James black Bunten und Bir James King thereunto as principals and his own name as attenus I'm wetness whereof, I have hereunto set my hand and affixed my official leal, at my office in the leity and bounty of San Francisco the day and year in this lessificate first above witten in my 21.10. - Henry M. Mc Vell notary Julier. Recorded at the Request of John N. Woods fune 17th 1891 at

VR.

191

die

Oa 1

ha.

for

ha

re a

-fire

-hei

مرا

Du

no Le

qu

(4) 11u

to

ni

R. -201

からいいかけ

S

u

cl

ja Ja		

205-415

James H. Krob, Recorder

Elea S. Pope, Deputy

Pega \$5.00

<del>网络食物物物物物类类</del> 1.6.300 N.S. 1.1.4 <del>N.S. 1.4 N.S. </del> THIS IMDENTURE, made the thirtieth day of

WILHOIT, JESSIE LEE DOIGLASS, MARY L.

17ED 200

WILDIT, E. L. BATON, M. D. BUCKLEY, W.D.

the second part,

September in the year of our Lord one thousand nime hundred and eloven, BETWEEN Jessie Lee Wilhoit and Mary L Douglass of the City of Stockton, County of San Joaquin, State of California, the parties of the first part, and E.L. Wilheit, M.D. Eston and W.D. Buckley of the City County and State aforesaid, the parties of

dire

WITHRESETH: That the said parties of the first part for and in consideration of the sum of Five (\$5.00) Dollars, gold coin of the United States of America to them in hand paid by the said parties of the second part, the reseipt whereof is hereby acknowledged, do by these tresents grant, bargain, sell, convey and confirm unto the said parties of the second part, and to their heirs and assigns forever, in the proportions hereinafter specifid, all those certain lots, pieces or parcels of land, situate, lying and being in the County of San Josquin, State of California, and bounded and particularly described as follows, to-wit:-

FIRST: - Beginning at the common corner of Sections Eighteen (18) and Mineteen (19) Township One (1) North Range Siz (6) East, Hount Diable Base and Meridian, and Sections Thirtes (13) and Twenty-four (24) Township One (1) North, Range give (5) east, Mount Diable Base and Meridian, and running thence due west along the section line 2396 feet to the center of a main irrigation canal; thence along the center line of said canal, the following courses and distances, to-wit:- South 0°45' East 2631 8/10 feet; thence south 30°55' west 615 feet to the half see tion line north and south through section Twenty-four (24) Township One (1) North, Renge Five (5) Hast. Mount Diable Base and Meridian; themse south 9014.3 feet along the half section line north and south through Sections Twenty-four (24) Twenty-five (25) and Thirty-aix (36); thence south 13°41' East 78 2/10 feet; thence south 26°11' east 61 1/10 feet; theme south 48°15' east 1232 2/10 feet; theme south 32°20' sest 143 9/10 feet; thence south 6°49' enst 426 3/10 feet; thence south 13°59' west 4661 8/10 feet; thence south 43°59' west 500 4/10 feet to the right bank of Middle River; thomse meandering the right bank of said Middle River, up stream, to the center of the Cross Levec. hetween the Millo and Upper Divisions of Robert's Island; themes along the center lime of said Cross Leves in a south easterly and easterly direction to the South west comer of a certain 42 819/1000 acre tract of land, as conveyed by H.E. Williamson and Saleni Williamson, his wife, to J.W. Wilkinson by Deed dated April 29th 1899, and recorded in Book "A" of Deads Vol, 99 Page 575 San Josquin County Records; thence Horthorly along the west line of said tract to the center of Section Six (6) Township One (1) South Range Six (6) East, Mount Diablo Base and Meridian; thence east along the half section line through said Section Six (6) to the southwest corner of that certain 202.07 acre tract of land heretofore conveyed by John M Woods, widower, and M.W.S. Woods and Alice M Woods, his wife, to Constance & Dixan, a wilow, by Deed dated November 14th 1990 and recorded in Book "A" of Deeds Vol 108 page 433 San Josquin County Records; thence northerly along the west line of said tract of la to the northwest corner theroof ( said northwest corner of said tract being on the north line of the south half of the southeast quarter of Section Thirty-one (31) Township One (1) North Range Six (6) East, Mount Diable Base and Meridian; thence west to the southwest corner of certain tract of limit heretofore so sweyed by John H Woods, a widower, E.W.S. Woods and Alice Woods, his wife, to M.D. Raten and W.D. Buckley by Deed dated December 18th, 1908 and sett

The state of the s

In Book "A" of Deeds Yel 130 page 263 San Josquin County Records; thence north plong the west lims of said tract of land to the morth west corner thereof; the noe east along the morth line of said trant of land to the section line between Sentime Trenty-nine (29) and Thirty (50) Township One (1) Sorth Range Six (d) East, Mount Diable Base and Meridian; thence Borth on said Section line to the common corner of Scotions Winsteen (19) Twenty (20) Twenty-nine (29) and Thirty (30) Township One (1) North Hange Six (6) East, Mount Dicblo Base and Meridian; thomce cast along the section line between Sections Twenty (20) and Twenty-nine (29) Township One (1) Yorth, Range Six (6) Hest, Meum Diable Bass and Maridian, 1980 feet; themse Worth 2640 feet to the half section line east and west through said Section Twenty (20); thence west along the half section line through Sections Einsteen (19) and Twenty (20) Township One (1) North Range Six (6) Sant, Lowet Diable Base and Meridian to the south east corner of the west half of the northeast quarter of said Section Ninoteen (19) Temmship and Ronge aforesaid; thence North to the Section line east and west betweentScotions Eighteen (18) and Nimeteen (19) Township One (1) North, Range Six (6) East, Mount Diable Base and Meridian; thence west along said section line to the point of beginning, and being a portion of Sections Nineteen (19) Twenty (20) Thirty (30) and Thirty-one (31) in lowership One (1) North Range Six (6) East, Mount Diable Base and Meridian and Sections Twenty-four (24) Teenty-five (26) and Thirty-six (36) Township One (1) North Range Five (5) East, Mount Diable Base and Meridian, and Section One (1) Township One (1) South, Range Five (5) East, and Sections Six (6) and Seven (7) Township One (1) South, Range Six (6) East, Yount Diablo Base and Meridian, as delimeted upon that certain map entitled "Map of Woods, Wilheit & Douglass' lands ON Middle Division of Robert's Island in County of San Joaquin, State of California", filed in the office of the County Recorder of the County of San Jonquin, State of California, November 4th 1909 at 3:15 o'clock P.M.

SAVE AND EXCEPT all public roads lying and being within the exterior boundaries of said tract of land.

ALSO SAVE AND EXCEPT a piece of land described as follows: Tommencing at the intersection of the center line of the Hain Irrigation Canal with the right bank of Middle River and running thence M 43°56' E 600.4 feet; themse easterly parallel with the County Road to a point at right angles 25 feet easterly from suid center line; thence S 43°55' W and parallel with the center line of said canal to the right bank of Middle River; thence along right bank of Middle River down stream to the point of beginning.

SECOMD: Gommencing at the point of intersection of the east lime of the west enc-half of Section Bighteen (18) Township One (1) orth Range Six (3) East, Mount Diable Base am Meridian with the cemer line of the right-of-way of the Atchison, Topeka and Sange Fe Railway Company, as located by that certain Deed dated May 21, 1898 and recorded in Book "A" of Deeds Vol 9d page 340 et seq., San Josquin County Records, made and executed by Eohn N Woods and E.W.S.Weeds to The Sun Francisco and San Jonquin Valley Railway Company, and running thouse west along the carter lime of the right-of-way of said railway to the center of the levee known as the "High Ridge Levee® thence Borth easterly along the moundorings of the center line of said levee to the south west corner of that cortain 17.26 acre tract of land as commyed by Jun Reid Stewart, Jun Clark Bunten and Jan King to Joseph and Louis Honsel by Dood dated April 13th 1889 and recorded in Rock \*A\* of Deeds Vol 66 page 389 San Joaquin County Records; thence east along the southerly line of smid tract of land to the southeast commor thereof; thence northerly along the east lim of said tract of land to the left bank of Burn's Cut Off; thence meandoring the left bank of said Durn's Cut Off, up stream, to the east line of the northwest one-quarter of the north-west and quarter of the north-west one quarter of Section Eighteen (18) Township One (1) Earth Range Six [6] East, Mount Diablo Base and Meridian; thence south 7.30 chains to the center of the northwest ensequarter of the North west one-quarter of said Section Bightoen (18); thence East 10 chains; thence south 10 chains; thence east 10 chains; thence south 10 chains; the me east 10 to the east lime of the west half of said Section Eighteen (18) thomes south to the of beginning and biles portions of Sections Twelve (12) and Thirteen (13) Township One (1)

Korth Hange Five (5) East, Mount Piable Base and Meridian and a portion of Section Mighteen (18) Township One (1) Morth Range Six (6) Hast, Mount Diable Base and Meridian, as delimented upon the map entitled Map of Woods, Wilheit & Douglass' Lands on Middle Division of Rabert's Island, in Courty of Son Josquin, State of California filed in the office of the Courty Recent or of the County of Son Josquin, State of California, November 4th 1909 at 3:15 c'clock P.M.

also that certain perpetual right-of-way for the purpose of digging, excavating, comstructing, repairing and using either as a camal or flume or pipes, or a camal flume and pipes
for the purpose of conducting and carrying water from Burn's Cut Off ever that certain piece or
purcel of land and the leves thereon described as follows, to-wit: The fractional Mortheast
quarter of the northwest quarter of the northwest quarter of Section Rightoen (18) Township Om
quarter of the northwest quarter of the northwest quarter of Section Rightoen (18) Township Om
(1) Earth Range Six (6) East, Mount Diable Base and Meridian, containing 7.35 acres to the land
of John E Woods and E.W.S. Woods as conveyed by James A Burnett and Lillie D Burnett his wife,
to John E Woods and E.W.S. Woods by deed dated November 18th 1897 and recorded in Book "A" of
Tends Vol 58 page 359 et sets; San Joaquin County Records.

Subject to the right-of-way of the Atchison, Topeka and Santo Fe Railway Company as described in that certain Deci dated May 21, 1898 and recorded in Book "A" of Deeds Vol 96 page 340 San Joaquin County Records.

Also subject to a right of way of the Atchison, Topeka and Sante Fe Railway Company as described in Deed recorded in Book "A" of Deeds Vol 98 page 458 Sm Josquin County Records.

EAVE AND EXCEPT the second described strip of lamififty (50) feet wide, the center lime of which strip is described in that certain Dood dated January 10, 1910, between E.W S. Woods at an January L. Bouglass, at al. to Woods Irrigation Co. and recorded in Book \*A\* Vol 16t of Deeds page 543 San Joaquin County Records.

ALSO SAVE AND EECEPT the private road running North from Woodsbro Station on the Santa Fe Hailroad to the hay warehouse on Burn's Cut Off.

ATRN SAVE AND EXCEPT the hay warehouse known as "Toods Wilhoit & Douglass' Hay Warehouse" and ten (10) acres surrounding the same, situate and being on Burn's Cut Off, said ten (10) acres hereby excepted being particularly described as follows, to-wit:

Peginning at a point on the loft bank of Eurn's Cut Off, where the east lime of Section Two lve (12) T 1 N R 5 E interacets said left bank, and run themes due South along the section lime and center of private read at 45 feet set iron gas pipe in top of levee; at 355.7 feet set iron gas pipe in center of read for the southeast corner; thence north 51°50' W 1430 feet and set iron gas pipe on the east line of that certain 17.26 sere truet as conveyed to Joseph and set iron gas pipe on the east line of that certain 17.26 sere truet as conveyed to Joseph and Louis Honsel by Deed recorded in Book \*A\* of Deeds Vol 66 page 389 of San Joaquin County Records and being the southwest corner; thence courth CO°54' E along the east line of said tract, at 353.7 feet set iron gas pipe in top of levee, at 353.7 feet left bank of Burn's Cut Off and the sorthwest corner; thence meander the left bank of Burn's Cut Off up stream to the point of beauthwest corner; thence meander the left bank of Burn's Cut Off up stream to the point of beauthwest corner; thence meander the left bank of Burn's Cut Off up stream to the point of beauthwise corner; thence meander the left bank of Burn's Cut Off up stream to the point of beauthwise corner; thence meander the left bank of Burn's Cut Off up stream to the point of beauthwise corner; the corner to be set left bank of Burn's Cut Off up stream to the point of beauthwise corner; the corner to be set left bank of Burn's Cut Off up stream to the point of beauthwise corner.

The above described lands being a portion of the lands distributed to the said Jessie Lee Wilhelt and Mary L. Douglass as residuary legators under the last will and testiment of John 2 Woods deceased, by Decree of Distribution dated Documber 28, 1808 and resorted December 26.1909 in Book "A" Vol 181 of Decrees of Distribution, page 131 et soq. San Joaquin County Records.

This deed is made subject to all reclamation assessments that are now or may become a lien upon said property.

Also subject to a contract to furnish water, dated September 29th 1911 made between Woods Irrigation Co and the parties of the first part, and recorded on the 30th day of September 1911 in Book \*G\* of Miscellaneous Vol 27 page 28 San Josquin County Records.

Also subject to an agreement dated September 29th 1911 made between the marking first part and Woods Irrigation Co., a corporation, and recorded on the 30th the 1911 in Book "Go of Missellameous Vol 27 Page 28 San Joaquin County Meco 1989

Mary M. S. States

# VOL 205

Also subject to a contract relative to draining dated September 20th 1911 made between Woods Irrigation Co., a corporation, and Jessie Los Silbeit, Enry L. Desglass and John Bewton Tilbuit, and recorded on the 20th day of September 1911 in Book "G" of Miscellareous Vol 27 page 35. Sen Tonquin County Records.

TOORTHER with all and singular the temperato, hereditaments and appurtaments thereunto belonging, or in anywise appertuining, and the reversion and reversions, remainder and remainders, rents, issue and profits thereof.

TO HAVE AND TO HOLD all and singular the said promises, tagether lith the appurtenances unto the said partice of the second part, and to their heirs and assigns forever, in the following proportions, to-wit: - To the said & L Wilheit an undivided enc-half interest of is and to the said above described property; to the said H D Esten, an undivided enc-quarter interest of in and to the said above described property; to the said W E Buckley an unlivided one-quarter interest of in and to the said above described property.

IN WITHESE WHEREOF the said parties of the first part have hereunte set their hands and scale the day and year first above written.

(Scal) Jessie Lee Wilheit

(Bcal) Mary L. Pouglass

(Sual) By Geo & Wilheit, Her Attorney in Fact

STATE OF CALIFORNIA COUNTY OF SAH JCAQUIN On this 30th day of September A.P. 1911 before me, Avis 3 McCloud, a Notory Public in and for said San Joaquin County, residing therein duly commissioned and sworn, personally appeared Geo 2 Wilhoit, known to me to be the person whose name is subscrited to the within Instrument as the Attorney in fact of Mary I. Douglass and the said Geo R Wilhoit acknowledge to me that \_\_aubscribed the name of Mary I. Douglass thereto as principal and his our name as Attorney

in fact. IN WITHESS WHEREOF, I have hereunto set my hand and affixed my Official Scal at my office in the County of San Joaquin, the day am year in this Certificato first above written. Avis J. McCloud, Notary Public in and for (Reel)

said San Josquin County, State of California.

STATE OF CALIFORNIA COUNTY OF SAM JOAQUEN

On this 30th day of September in the year one thousand nine hundred and eleven, before me, Avis G McCloud, a Notary Public in and for said Jounty of Son Joaquin, State of California, rosiding therein, duly commissioned and qualified, personally appeared Jossic Lee Filhoit, known to me to be the person described in whose name is subscribed to and who exsecuted the annoxed instrument and acknowledged to me that she executed the same.

IN WITHESS WHEREOF, I have hereunto set my hand and affixed my official scal at my office in the City of Stockton, County of San Josephin, the day and year in this certificate first Avis J. McCloud, Motary Public in and for the above written. (gral)

County of San Joaquin, State of Galifornia.

Recorded at Request of R E Wilhoit & Sons Sep 30-1911 at 48 min past 11 o'clock A.M. in Book "A" Vol 205 of Deeds Page 415 Man Josephin County accords.

James H. Kroh, Recodder Elsa S Pope, Deputy

Ween \$3.60

WHEREAS The indebtources secured to be paid by a certain Deed of

40									
43	4	# 2 <b>:</b>			Indenture,			day of lieves	ber,
WE	LHOIT	r.l.		in the ye	er of our Lord or	e thousand nin	4 110110110	and eleven.	e Alimi
3	HOTA	M.D.		Seturen C404	edily.i.g	it, H.D. Eat County of	on, and w Can Joaqu	h Buck ley, o: In State of	
BU	CCLEY.	A.D.	LAGALLE CONT.	Callfo		, ,,,,,,,,,,,,,,,,,,,,,,,,,,,,,,,,,,,,,			
	ت وي	10	⊛					part 10 00f the fi	
mex	, La				B.Walters a tate afores		rese, (nie	wife) of th	
WA	LTERS	A. 5.		0000			A	art 100of the seco	and must
	•	n.r.							_
1	Mitwerth:	That the said	part 100of the first par	rt, for and	in consideration	of the sum of	. Five Thou	DANG FOUL NO	Malag eng
234	irty nime	(\$5439.0			Dollars,	gold co	-	ment the meaning w	harast is
		of the Unite	d States of America, to	then	in hand paid b	y the said part 1	es of the second	part, the receipt w	
	hereby acknowledge		_					do oy mese	promotion
1	grant, bergain		sell, convey and confirm		. d dama fra	all the me	certain le	t piece orp	arcel of
	unto the said	part 1 == of th	e second part, and to	thei sheirs	and assigns ion	COLLEGE COLLEGE		ty of San Joaquin	
			ng in the Bubdivision and particularly describe		A	T- Wine (	O) os deli:	mated and d	aignated
	California, a upon that 1911, at California	t certain .K.A 60:0	nd particularly describe map entitled "Bui in the office of	d as lollow division f the Co	n of the Wi unty Recor	lhoit Doug ler of the	County of	filed Octain,	ber 2nd, State of
	Thin D	ed is mad	e subject to that	t certai	n agreemen	for cum	s, etc. da	ted Septembe	r, 29th, 🖚
	1911, and	i recorded	September 30th Records, made a	, 1911, nd execu	in Book *G	of Miscel ie Lee Wil	laneous, hoit and E	Vol 27 page try L. Dougl	25 ass with
	. Also	subject to	a contract to f 	urnish #	ater, date	i Septumbe: Vol 27 pa: Comperation	r, 29th, 19 ge 25, et s on. with Je	ll and recor eq. San Joaq ssic Lee Wil	ded uin County hoit and
9	Records, Mary L.D	ongres.	executed of acor	2 111480	^ =				
1									
0	Cogeth	er with all an	i singular the tenements	s, hereditan	ents, and appur	tenances there	unto belonging	or in anywise app	erlaining.
66-434	and the reve	rsion and rev	ersions, remainder and r	emainders,	rents, issues and	l profits thereof	i		
12			and singular, the said p	namicae to	ather with the	anourtenances	, unto the said	part 10% the se	cond part,
1		their	and singular, the said p heirs and assign	_	Settler with the				¥
10	and to	C1101 T	Heits min months						
0	In Witness	Whereaf, the	said part 100f the firs	t part ha	ve hereunt	set their	hand s,	and seals the day	and year
9	first above								
V		H-RC	to A Delivered in the De	manaa of	1				10 13
	Signed		and Delivered in the Pr	ESCHOL OF	!	•	.Wilheit		[Seal.] [Seal.]
1	: <u>*</u> .	YA10	G McCloud.		1		). Eaton, ), Buckley,		[Seal.]
					1	W. 4	A Buck ley,		[Scale]
	State of C		},	SS.					formal
		-	San Joaquin,			4 D	ana tharran-a	nine hundred an	Tie van-
	On this	wenty nin					County of	San Jong.	
	before me,		McCloud,		ary Public in ar	personally	•	L.Wilhoit, M	-
			ng thursin; ship commit		E	personany	appeared	•	
		. Buckley,	person 6					whose name	8.76
	known to	me to be the	person •					¥8	
	subscribed	to the within			nt, and <b>Algun</b>		_	hat <b>t</b> he <b>y</b> execule	d the same.
H	IN V	VITNESS W	HEREOF, I have hereu	nto set my	hand and affixe	l my official sea	aprașciăli man	inexxx	
			:Quantyenfe			icate first abov		the day s	ınd year in
		[SEAL]						Not	ary Public.
. }						is 6 McClo San Josqu	•		California.
			In and for the		•	nga Jones. Singapanan		Dimit Vi	ziliz
1		Recorded :	t the Request of W.B.	Walters.	Nov. 29,	911. at 4	2 minutes :	dayrak ya st 2	0 A.W.
	10013412		DESCRIPTION OF THE PROPERTY PARK		•	in Book "A,	"Vol. 206 of De	eds, page 434 S	an Joaquin
	County F		-			IAL	MES H. KR	OH, Recorder.	
		1.40.	•		Ву	John J. Am		Deputy Recor	der.
100									

.4	This Indenture mode the fixed day of Gibabar -
THE COURSE AND ADDRESS OF THE PROPERTY ADDRESS OF THE PROPERTY AND ADDRESS OF THE PROPERTY ADDRESS	in the year of our Lord one thousand nine hundred and this range
Company of the Compan	Branes W B Walters and M F Walters (his wife) of the County
Control of the Contro	of San Joaquin, State of California,
(XMPA): D	The second secon
No made error (MINES) des la directo de la colo	and K Pardini of the County and State aforesaid
Marin - American Pelipanon (Marin (1920 - 19	プレンドン 現在 ・ 日本 ・ 日
PARDINI, W.	the part. Zof the second part,
Witneseth . That the said part 108 of the f	first part, for and in consideration of the sum of
Ten (\$10,00)	DollarsDollars
at the United States of America.	to then in hand paid by the said part. I of the second part, the receipt whereof
is hereby achunyledaed	doby these presents
sall convey and confi	710
	to his heirs and assigns forever, all the second certain lot, piece, or parcet of
	ision of Wilhoit-Douglass Tract County of San Joaquin, State of
	ibed as follows to wit:
tot No Nine (9) as deline	eated and designated upon that certain map entitled substitute
of the Wilhoit-Douglass' Tract"	filed October 2nd 1911, at 9:06 A.N., in the office of the County
Boarden of the County of San J	oaquin. State of California. This Deed is made subject to that
	c. dated September 29th 1911 and recorded September 30th 1911
in Book "G" of Miscellaneous Vo	1. 27 page 25 San Joaquin County Records, made and executed by
Jessie Lee Wilhoit and Mary L D	ouglass with Woods Irrigation Co., a corporation.
Also subject to a contra	act to furnish water, dated September 29th 1911 and recorded
Santan anth 1911 in Book "G"	of Miscellaneous Vol. 27 page 28 at seq., San Joaquin County
Records, made and executed by	Woods Irrigation Co., a corporation, with Jessie Lee Wilhoit and
Vews I. Douglasse	
This Deed is made subject	ct to a Deed of Trust from W B Walters and M F Walters (his wife)
n n n n n marzah/and R A Rati	d Trustees of E L Wilhoit M D Eaton and W D Buckley dated Novem-
her such 1911 and recorded in	Book "A" Vol. 197 of Deeds of Trust page 553 San Joaquin County
Records	
Records	
The state of the s	

to revertibut and reversions, remainder and remainders, rents, issues and	puriousness thereunto belonging or in enjuries appertaining
	Sign and the second
THE PARTY OF THE P	
and the second s	172[coccept to 1771 Cl Open 1 1800 C
att affective. Successfully require top and a require to the control of the contr	
The state of the s	
Bergertigen and the region of the control of the co	
and the second s	and the said bart Y of the second part
we will to Hall, all and singular, the said premises, together with	the appurtenances, unto the said portuge
lo heirs and assigns forever.	
1444 - 14	
	10 of 100
Mines Mistral, the said part 188 of the first part ha Te	hereunto set their hand B, and scal B the day and
first above written.	Control of the Contro
A STATE OF THE PARTY OF THE PAR	
	W B Walters[Seal.
Signed, Sealed and Delivered in the Presence of	M F Walters [Scal
Avis G McCloud	[9-1
	-
	[Seek
note of Malifornia.	
County of San Joaquin	
County of San Joaquin	
County of San Joaquin )  u this 2nd day of October in the yea	orone thousand nine hundred and thirtsen
County of San Joaquin S  n this 2nd day of October in the year	orone thousand nine hundred and thirtsen and vic in and forsaidCounty of San Jeaguin, Sta
n this 2nd day of October in the year of ore me, Avis G McCloud a Notary Pub	or one thousand nine hundred and thirteen and lic in and for said County of San Jeaquin, States
County of San Joaquin   n this 2nd day of October in the year  fore me, Avis G McCloud a Notary Pub  Galifornia-residing therein, duly commissioned and STORN (	or one thousand nine hundred and thirtsen and it is a said and thirtsen and and thirtsen and thi
n this 2nd day of October in the year of ore me, Avis G McCloud a Notary Pub of Galifornia presiding therein, duly commissioned and STORN of Galifornia president and the presi	or one thousand nine hundred and thirtsen and it is a said and thirtsen and and thirtsen and thi
County of San Joaquin   n this 2nd day of October in the year of the McCloud a Notary Publifornia presiding therein, duly commissioned and STORN of Baltors and U.F. Valtars (his wife)  nown to me to be the person a described in a	orone thousand nine hundred and thirteen andone thousand nine hundred and thirteen andone
County of San Joaquin   n this 2nd day of October in the year of ore me, Avis G McCloud a Notary Pub Geliforning residing therein, duly commissioned and STORN of B Valters and M F Valters (his wife)  nown to me to be the person a described in a strument, and in the year of the strument, and in the year of the strument, and in the year of the strument, and instrument, and the year of the	orone thousand nine hundred and thirteen and clic in and forsaidCounty of San Jeaguin, Stopersonally appearedwhose namearewhose namearewhose namearewhose namearewhose namearewhose namearewhose namearewhose namearewhose namearewhose name
n this 2nd day of October in the year of Gelifornia residing therein, duly commissioned and sworn of Welters and U.F. Valters (his wife) mown to me to be the person. S. described in subscribed to the within and foregoing instrument, and the commissioned to the within and foregoing instrument, and the commissioned to the within and foregoing instrument, and the commissioned to the within and foregoing instrument, and the commissioned to the within and foregoing instrument, and the commissioned to the within and foregoing instrument, and the commissioned to the within and foregoing instrument, and the commissioned to the within and foregoing instrument, and the commissioned to the within and foregoing instrument, and the commissioned an	one thousand nine hundred and thirteen and thirteen and thirteen and county of San Josephin, States of San Josephin States of San Josephin S
n this 2nd day of October in the year of Gelifornia residing therein, duly commissioned and sworn of Welters and U.F. Valters (his wife) mown to me to be the person. S. described in subscribed to the within and foregoing instrument, and the commissioned to the within and foregoing instrument, and the commissioned to the within and foregoing instrument, and the commissioned to the within and foregoing instrument, and the commissioned to the within and foregoing instrument, and the commissioned to the within and foregoing instrument, and the commissioned to the within and foregoing instrument, and the commissioned to the within and foregoing instrument, and the commissioned to the within and foregoing instrument, and the commissioned an	orone thousand nine hundred and thirtson and clic in and forandCounty of San Josephin, Statement of San Josephin,
County of San Joaquin   n this 2nd day of October in the year of the Machine Market and Machine Market and Machine Mac	one thousand nine hundred and thirteen and condition and for and County of San Jeaguin, States of the sand whose name are affixed my official seal of my official seal of my official seal of my official whose written.
County of San Joaquin   In this 2nd day of October in the year of the me, Avis G McCloud a Notary Pub Gelifornia-residing therein, duly commissioned and STORM of B Valters and M F Valters (his wife) nown to me to be the person a described in a subscribed to the within and foregoing instrument, and IN WITNESS WHEREOF, I have hereunto set my hand and County of San Joaquin, the day	one thousand nine hundred and thirteen and county of San Jeaguin, States appeared whose name are acknowledged to one that the Axecuted the san affixed my official seal of my office in the and year in this certificate first above written.
County of San Joaquin  In this 2nd day of October in the year of ore me,  Avis G McCloud a Notary Pub  Geliforning residing therein, duly commissioned and  B Valters and M F Valters (his wife)  mown to me to be the person a described in a misseribed to the within and foregoing instrument, and in MITNESS WHEREOF, I have hereunto set my hand and County of San Joaquing the day	one thousand nine hundred and thirteen and county of San Jeaguin, States appeared whose name are acknowledged to one that the Axecuted the san affixed my official seal of my office in the and year in this certificate first above written.
County of San Joaquin  In this 2nd day of October in the year of ore me,  Avis G McCloud a Notary Pub  Geliforning residing therein, duly commissioned and STORN  B Valters and M F Valters (his wife)  mown to me to be the person a described in a  mbscribed to the within and foregoing instrument, and in the year of the within and foregoing instrument, and instrument	one thousand nine hundred and thirteen and county of San Jeaguin, States appeared whose name are acknowledged to one that the Axecuted the san affixed my official seal of my office in the and year in this certificate first above written.
County of San Joaquin  In this 2nd day of October in the year of ore me,  Avis G McCloud a Notary Pub  Geliforning residing therein, duly commissioned and STORN  B Valters and M F Valters (his wife)  mown to me to be the person a described in a  mbscribed to the within and foregoing instrument, and in the year of the within and foregoing instrument, and instrument	one thousand nine hundred and thirteen and lic in and for said County of San Jaquia, State of Californ whose name are acknowledged to one that the Frecuted the said gired my official seal of my official seal of the said year in this certificate first above written.  Avie G Kocloud Notary Pul
County of San Joaquin  In this 2nd day of October in the year of the me,  Avis G UcCloud a Notary Pub  Geliforniogresiding therein, duly commissioned and sworn  W B Velters and U F Velters (his wife)  mown to me to be the person a described in a misscribed to the within and foregoing instrument, and in MITNESS WHEREOF, I have hereunto set my hand and County of San Joaquing the day  (Seal)  In and for the	one thousand nine hundred and thirteen and lic in and for said County of San Jaquia, State of Californ whose name are acknowledged to one that the Frecuted the said gired my official seal of my official seal of the said year in this certificate first above written.  Avie G Kocloud Notary Pul
n this 2nd day of October in the year of ore me, Avis G UcCloud a Notary Pub G WcCloud a Notary Pub G WcCloud a Notary Pub W W Walters and U F Walters (his wife) mown to me to be the person a described in a mbscribed to the within and foregoing instrument, and IN WITNESS WHEREOF, I have hereunto set my hand and County of San Josephin, the day (Seal)  In and for the	one thousand nine hundred and thirtsen and lic in and for said County of San Jeaguin, State of Californ whose name. B Brackhey acknowledged to one that the Persecuted the said affixed my official seal at my office in the and year in this certificate first above written.  At a G Koclaud Notary Put County of San Joaquin, State of Californ County of San Joaquin, State of Californ
County of San Joaquin  In this 2nd day of October in the year of ore me,  Avis G McCloud a Notary Pub  Gelifoenier exiding therein, duly commissioned and sworn  W B Walters and M F Walters (his wife)  nown to me to be the person a described in a  mubscribed to the within and foregoing instrument, and in instrument, and in County of San Joaquin, the day  (Seal)  In and for the mand for the man	one thousand nine hundred and thirteen and lic in and for said County of San Jaquin, State of Californ whose name are acknowledged to one that the Frecuted the said gired my official seal of my office in the and year in this certificate first above written.  Avie G Kocloud Notary Pulse County of San Joaquin, State of Californ to
n this 2nd day of October in the year of ore me, Avis G UcCloud a Notary Pub G WcCloud a Notary Pub G WcCloud a Notary Pub W W Walters and U F Walters (his wife) mown to me to be the person a described in a mbscribed to the within and foregoing instrument, and IN WITNESS WHEREOF, I have hereunto set my hand and County of San Josephin, the day (Seal)  In and for the	one thousand nine hundred and thirteen and lic in and for said County of San Jeaguin, State of Californ and whose name are acknowledged to one that the Frecuted the said glised my official seal of my office in the and year in this certificate first above written.  Avia G KaClaud Notary Put County of San Jeaguin, State of Californ and County of San Jeaguin, State of Californ

Second Parties.

STATE OF CALIFORNIA

On this 1st day of August in the year of our Lord one thousand County of San Joaquin nine hundred and Forty one, before me, M.J. HENRY, a Notary Public in and for said County and State, residing therein, duly commissioned and qualified, personally appeared IRA SAUNDERS and ALMA E. SAUNDERS, his wife, and E.W. AVILA and BERNICE M. AVILA, his wife, personally known to me to be the persons described in and whose names are subscribed to the within instrument, and they acknowledged to me that they executed the same.

IN WITNESS WHEREOF, I have hereunto set my hand and affixed my Official Seal at my office in the County of San Joaquin, the day and year in this certificate first above written.

(Notary Seal) M.J. Henry, Notary Public in and for the County of San Joaquin, State of California.

#14460 Recorded at Request of E.W. Avila, Aug. 27, 1941 at - min. past 11 o'clock A.M., in Book of Official Records, Vol. 753, page 122, San Joaquin County Records.

Fees \$2.10

John D. Finney, Recorder.

<del>붶쿺췙콁쭕客늰쯗헏돢쫯쁳씂쎁앀쓷눖눖캮놖퓔惨쮺뽂쌰왉쵞냋춖特캮;뚕뇶</del>윉캶报녺둒治救□┼둮ң<del>쓁묲셭첶쵞;쓷촦</del>첶봒첶쵞<del>쓁쳠캶욁;쌇둮놖씱쓁</del>춖报<del>흱묲뱦뀵첉첉</del>붶સ报青쾏<del>뼥칕쭕排첉</del>첉뀵똮

THIS AGREEMENT made this 7th day of August, 1941, between M. PARDINI and GIOVANNA PARDINI, his wife, the parties of the first part, and E.W. AVILA and BERNICE M. AVILA, his wife, as joint tenants, the parties of the second part. WITNESSETH

For Consent to Oil; Gas Irase See Book of Official Records, Vol. 10/1 Page 212

That the said parties of the first part in consideration of the covenants and agreements on the part of the said parties of the second part, hereinafter contained, agree to sall and convey unto the said parties of the second part, and the said second parties agree to buy all those certain lots, pieces or parcels of land situate in the County of San Joaquin, State of California, and bounded and particularly described as follows, to-wit:-

PARCEL ONE: Lot Nine (9), as shown upon Map entitled, "Subdivision of the WILHOIT-DOUGLAS TRACT", filed October 2, 1911, in the office of the County Recorder of San Joaquin County, California.

EXCEPTING THEREFROM that certain parcel of land containing 1.50 acres more or less as conveyed to Roberts Union Farm Center, Incorporated, a corporation in deed dated July 1, 1935, and recorded July 11, 1935 in Book of Official Records, Vol. 500 Page 466 San Joaquin County Records.

ALSO EXCEPTING THEREFROM that certain parcel of land containing 0.50 acres, more or less, as conveyed in Deed dated March 23rd, 1936, executed by M. Pardini and Giovanna Pardini, his wife, to Roberts Union Farm Center, Incorporated, a corporation, recorded April 7, 1936, in Book of Official Records, Vol. 533 Page 190, San Joaquin County Records.

PARCEL TWO: Lot Twenty-two (22), as shown upon Map entitled, "SUBDIVISION OF THE WILHOIT-DOUGLASS TRACT", filed for record October 2, 1911, in Vol. 5 of Maps and Plats, page 40, San Josquin County Records, and containing 175.22 acres.

PARCEL THREE:

The East One-Half (E) of the Southeast Quarter (SE) of Section Six (6) and

the Southwest Quarter of the Southwest Quarter (SW2) of Section Five (5) in Township One (1) South, Range Six (6) East of Mount Diablo Base and Meridian, containing 120 acres, more or less, and being known as Swamp and Overflow Land Survey No. 1325. Also that portion of Section Six (6) and Seven (7) in Township One (1) South, Range Six (6) East, of Mount Diablo Base and Meridian, commencing for the same at a 4" x 4" white post marked as and for the center of said Section Six (6); thence South 42.16 chains, more or less to a post in Cross Levee; thence East along said Cross Levee 9.24 4/10 chains to a post; thence North 42.16 chains, more or less, along fence to the center line running East and West through Section Six (6); thence West 10.08 3/10 chains to the point of beginning, and containing 42.819/1000 acres, 40.976/1000 acres being in said Section Six (6) and 1.843/1000 acres being in said Section Seven (7), being the same land conveyed by Deed dated April 29, 1899 to J.W. Wilkinson by H.E. Williamson and Saleni Williamson, his wife, and recorded April 29, 1899 in Book "A" of Deeds, Vol. 99 page 575 San Joaquin County Records. for the sum of Fifty-five Thousand One Hundred Five and 85/100 (\$55,105.85) Dollars, lawful money of the United States; and the said parties of the second part in consideration of the premises agree to pay, at the time and in the manner hereinafter mentioned to the said parties of the first part, the said sum of Fifty-five Thousand One Hundred Five and 85/100 (\$55,105.85) Dollars as follows, to-wit:-

On or before twenty-five (25) years after date, with interest at the rate of five (5%) per cent per annum, interest payable November 1st, 1941, and annually thereafter, on each November 1st.

The parties of the second part, as a part of the consideration for this contract, promise and agree that they will, in due and proper season, and in a good and farmerlike manner, level and put under irrigation each year at least forty (40) acres of land not theretofore levelled and irrigated and that within ten years from date hereof, the whole of said land hereinbefore described shall be levelled and placed under irrigation, it being understood and agreed that any irrigation system constructed by the parties of the second part for the irrigation of said lands shall become attached to, and a part of said land.

Second parties agree to keep the buildings insured in a reliable insurance company for at least the insurable value at their own expense, protecting the first parties herein as their interest may appear.

Second parties further agree to keep the premises in as good a state and condition as a reasonable amount of use and wear thereof will permit (damage by the elements excepted) and to pay all taxes, water rents and assessments as they become due and at least ten days before the same become delinquent.

And the said parties of the second part agree to pay at least ten days before delinquent all State, City and County Taxes, or assessments of whatsoever nature, which may become due on the premises above mentioned.

In the event the parties of the second part fail to comply with any of the terms, agreements or conditions hereof, then at the option of the parties of the first part, all rights of the parties of the second part in and to said lands and premises may be declared ended, and any and all moneys paid, all work done shall be deemed compensation for the use and occupation of said premises and the parties of the first part shall be released from all obligations either in law or equity, to convey said property, and may take immediate possession of said property, including all improvements or growing crops thereon, together with all of the right, title and interest of the parties of the second part in and to any pumping equipment including pumps, motors, pipe lines and rights of way used for the irrigation of said lands. In addition to said rights hereimbefore provided, which are not exclusive, the parties of the first part shall have all such other and further rights

as may be accorded them under the laws of the State of California.

During such time as the parties of the second part are not in default in the performance hereof, they may have the use and occupation of said premises. When said parties of the second part shall have fully performed all of the conditions hereof and paid the purchase price in full together with all interest thereon, then the parties of the first part agree to execute and deliver to the parties of the second part, a good and sufficient deed, conveying a merchantable title to said property, free of any encumbrances done, made or suffered by the parties of the first part, the policy of title insurance at said time to be paid for by the buyers and sellers, one-half each.

This Agreement shall be binding upon and inure to the benefit of the heirs, executors, administrators and assigns of the respective parties. Time is of the essence of this contract. The waiver, by the parties of the first part, of a default in the performance of any obligation at the time and in the manner that it should have been performed, shall not be, nor shall it be construed to be, a waiver of any succeeding default, nor shall it effect the provision that time is of the essence hereof.

IN WITNESS WHEREOF, the parties hereto have hereunto subscribed their names the day and year first above written.

M. Pardini Giovanna Pardini E.W. Avila Bernice M. Avila

County of San Joaquin

On this 7th day of August in the year of our Lord one thousand nine hundred and forty-one, before me, Irene Tellam, a Notary Public in and for said County and State, residing therein, duly commissioned and qualified, personally appeared M. Pardini and Giovanna Pardini personally known to me to be the persons described in and whose names are subscribed to the within instrument, and they acknowledged to me that they executed the same.

IN WITNESS WHEREOF, I have hereunto set my hand and affixed my Official Seal at my office in the County of San Joaquin, the day and year in this certificate first above written.

(Notary Seal) Irene Tellam, Notary Public, in and for the County of San Josquin, State of California.

#14461 Recorded at Request of E.W. Avila, Aug. 27, 1941 at 1 min. past 11 o'clock A.M., in Book of Official Records, Vol. 753, page 124, San Joaquin County Records.

MDH

#35306 hecombed BY stockton abstract & Title Co. How 9 1951 at 4 come in Vol. 1373, Page 366 OFFICIAL ILLCOADS OF SAN JOACUIN COUNTY

Martha H. Ochler, County .ecorder

Feestl.70 

In Consideration of Ten Dollars GOLDEN UNIT CONSTRUCTION CO., a California corporation, Does Horeby Jrant to hewald J. Thalk, also known as honald James Train, and Mary Lleanor Train, his wife, as Joint Tenants all that heal Property situate in the county of can Joaquin, State of Culifornia, described as follows:

Lot bix (b) in slock three (5) of FRICT NO. 250 riff NOTH VILLAID, according to the Official was or Plat thereof filed for record July 0, 1950 in vol. 15 or maps and Plats, page 75, bun Joaquin County Lecords. (111.55 I.m. Stamps attached and cancelled)

IN ATTHEOR WHENEOF, said GOLDAN GAT CONSTRUCTION CO, a corporation, has hereunto caused its corporate name to be subscribed and its seal affixed by its secretary, thereinto duly authorized by resolution of its Board of Directors, this a7th day of Deptember, 1951.

GOLDEN GATE CONDINGCTION CO. (Corp Seal) bi D. McDonald, Decretary

STATE OF CALLFORNIA On this 27th day of testember in the year one thousand nine hundred County of Jan Joaquin ) fifty-one, before me, Marjorie D. mershberger a Motar; Public in and for said County and State, personally appeared D. Macdonald, known to me to be the secretary of the corporation that executed the within instrument; and known to me to be the persons who executed the within instrument on behalf of the corporation therein named, and acknowledged to me that such corporation executed the same.

affiless my hand and official seal the day and ,ear in this certificate; irst above written. warjorie D. Hersnoerger, notary rublic in and for said County and State.
10 Commission Expires Dec. 49, 1954 (Notary seal)

#35307 MECO.Ded of security little ins. a Guar. Co. NOV 13 1951 at 11:40 a.M. in Vol. 1373, Page 369 OFFITTAL RECORDS OF SAN JOARUIN COUNTY Martha h. Cenler, County mecorder

Fees \$1.70 म क्षां भाष्याची क्षां के जा भाषा के के का भाषा भाषा के जा भाषा कर जा के कि के जा के जा जा जा जा जा का का के जा माना की ज

JOINT TENANCE DEED OMPARED GIOVANNA randINI, a widow, Grants to E. .. AVILA and Benalic A. AVILA, his wife, in JOINT TENANCY, the real property situated in the County of Dan Joaquin, State of Culifornia, described

as follows: PARCEL ONE: Lot nine (9), as snown upon the entitled, shaDIVISION OF WILHOIT-DOUGLASS THACT, filed for record October, 2, 1911, in Vol. 5 of maps and rlats, page 40, San Joaquin County Accords, and containing 30.26 acres, more or less.

SAVING AND EXCEPT Themsend that certain tract containing 1.50 acres, more or less, as conveyed by M. Pardini and Giovanna Pardini, his wire, to L. W. Foran by deed dated June 13, 1935 and recorded July 11, 1935, in Vol. 500 of Orricial accords, page 400, San Joaquin County Accords.

ALSO SAVE AND EXCEPT 0.50 of an acre, more or less, as conveyed to Hoberts Union Farm Center Incorporated, a corporation, by deed dated March 23, 1930, and recorded April 7, 1930, in Vol. 533 of Official hecords, page 190, San Jouquin County hecords.

ALSO EXCEPT C.435 acres as described in deed to Roberts Union Farm Center dated august 30 1940 and recorded August 14, 1947, in Vol. 1072 of Orricial Records, page 130, San Joaqin County Records.

ALSO EXCEPT 1.095 acres, as described in deed to Frank L. Avilla, dated April 30, 1940, and recorded August 14, 1947, in Vol. 1000 of Official Records, puge 463, 5an Joaquin County Records. PARCEL TWO: Lot twenty-two (22), as shown upon Map entitled, Subdivision of the WilhoitBouglass Tract, filed for record October 2, 1911, in vol 7 of haps and Plats, page 40, san Joaquin County Leords and containing 175.22 acres.

ranged That.: The East one-half (E2) of the boutheast juarter (Su;) of Section six (6) and the Southwest juarter (Su;) of Section five (5), in Township one (1) South, mange six (6) East, South Diablo Base and Earldian, containing LCC acres, more or less, and being known as Swamp and Overflow Land Survey No. 1325. Also that portion of Sections six (6) and seven (7) in Pownship one South, mange six East, Nount Diablo Base and Peridian, contending for the same at a 4" x 4" white post marked as and for the center of said Section six (6); thence South 42.16 chains, more or less, to a post in Cross Levee; thence said Section six (6); thence 9.24 4/10 chains to a post; thence North 42.16 chains, more or less, along fonce to the center line running East and Sect through Section six (6); thence West 10.08 3/10 chains to the point of beginning and containing 42.819/1000 acres, 40.970/1000 acres being in said Section six (6) and 1.8 43/1000 acres, being in said Section seven (7), being the same Lund conveyed by Deed duted April 29, 1899, to J. ... Milkinson, by N. E. Williamson and Saleni Milliamson, his wife, and recorded April 29, 1899, in Book "A" of Deeds, Vol. 99, page 575, 5 and Joaquin County Records. (501.05 I.E. Stamps attached and cancelled)

DaTED November 8th, 1951

Olovanna Pardini

COUNTY OF SAN JOACUIN. On Movember 9th, 1951, before me, Inc. is Inc., a dotary Public in and for said County of san Joacuin, personally appeared IIOVallai Falliai, a widow, known to me to be the person whose name is subscribed to the within instrument and acknowled;ed that she executed the same.

(Notary Beal) Irene Pellam, Notary Public, in and for the County of Lan Joacuin, State of California & Joacuin Expires November 7, 1955.

#35396 RECORDED BY SIGGREON ASSIRACE & TITLE CO. NOV 13 1951 at 12 H. in vol. 1373, Page 369, OFFICIAL RECORDS OF SAC SCROOLS COUNTY

Fees \$2.20

clarcha H. Wehler, County Recorder

No. 21961

ms મુખ્યાના મામાના આપણ સામાના આ ગામમાં આ લાગાના મામાના આ ગામમાં આ મામાના મામાના મામાના મામાના મામાના મામાના મામાના

COMPARED

IN THE SUPERIOR COURT OF THE STATE OF CALIFORNIA IN AND FOR THE COUNTY OF SAN JOACUIN

In the Matter of the Estate of MINNIE M. HANSON, also known as MINNIE HANSON, also known as MINNIE DELANDER HANSON, also known as MINNIE M. DALANDER, also known as MINNIE M. DALANDER, also known as MINNIE DALANDER, also known as MINNIE DELANDER, Deceased.

## DECREE ESTABLISHING DEATH OF JOINT TENANT

The Petition of EVA C. DELANDER, for decree establishing death of joint tenant, coming on regularly to be heard this lith day of November, 1951, and it being proved to the satisfaction of the Court, the Court finds that notice of said petition and of the time set for the hearing thereof, has been given in the form and manner and for the period required by law; and all and documentary evidence having been introduced by the petitioner, the Court, after hearing the evidence, finds the facts alleged in said petition to be true; that said MINNIE M. HANSON, also known as MINNIE HANSON, also known as MINNIE DELANDER HANSON, also known as MINNIE DALANDER, also known as MINNIE M. DALANDER, also known as MINNIE DELANDER, also known as MINNIE DELANDER, died on the 17th day of April, 1951, at the time owning land in the County of San Joaquin, State of California; that at the time of her death said decedent and HENRY HANSON were owners of record of the hereinafter described real and personal property as joint tenants, with right of survivorship; and that by reason of such death all interest of said decedent in the joint tenancy of said property terminated.

And it further appearing from the report of IRA B. LANCDON, the Inheritance Tax Appraiser appointed by the Court, that no Inheritance Tax has become payable by reason of such death;

E War The Company of the State of the State

SAN JOAGON COUNTY RECORDER'S OFFICE YVONNE I HOALL

90 HAY 29 AH 8: 00

RECORDED AT REQUEST OF North American Title

6-1

2

The state of the s	· .	<u> </u>
NAME AND ADDRESS OF ATTORNEY	TELEPHONE NO: 486-3774	FOR COURT USE ONLY
THOMAS E. SMAIL, JR. 3500 American River Drive, Su Sacramento, California 95864		i i
ATTORNEY FOR: LA VERNE HELENE AVI Intert name of court, branch court of any, and Post Office and Stree SUPERIOR COURT OF CALIFORNIA COUNTY OF SACRAMENTO 720 Ninth Street Sacramento, California 95814	LA and MANUEL MEND Address	MAY 14 1985
EDWARD WALTER AVILA		g
LETTERS	×	Case Number:
TESTAMENTARY  OF ADMINISTRATION WITH WILL ANNEXED	OF ADMINISTRATION OF SPECIAL ADMINISTPATION	98683
been proved, the court appoints (Name):  LA VERNE HELENE AVILA and MANUEL MENDONCA  a. XX Executor. b Administrator with will annexed.  2. The court appoints (Name):	Executed on (Di (Place):	n that I will perform the duties of personal according to law.  ate): April 26, 1985 at according to
a. Administrator of the decedent's e b. Special administrator of deceden (1) with the special powers in the Order for Probate	's estate specifie.'	When Cills (Fersonal Bepresentative)
(2) with the powers of a ge	5.	CERTIFICATION
<ol> <li>The personal representative  is is not liked to administer the ostate under The India Administration of Estates Act.</li> <li>WITNESS, the clerk of the above-entitled court, of the court affixed.</li> </ol>	i certify that this nal on file in m above-appointed	s document is a correct copy of the origi- by office, and that the letters issued the diperson have not been revoked, an- ide, and are still in full force and effect.
MAY 1 4 1985	Dated:	. Deputy
JOYCE RUSSELL SMITH ~	Deputy	
(S)	9	tan s s si
(SEACRAME	[SEAL]	*

Form Approved by the idicist Council of California Effective July 1, 1975

 $\varphi_{M^{(i)},k_1^{(i)}}$ 

LETTERS

Prob C 463, 465, 501, 502, 540

7

Attesti AUG 2 2 1909

JOYGE RUSSELL SMITH, County Clerk and second country clerk and exoticio Clerk for the Superior Court in and for the County of Sacramento in and Colifornia.

State of Colifornia.

DEPITY



جير	RECORDING REQUESTED BY 90052531	•
4	NORTH AMERICAN TITLE CO.	SAN JOAGAN COUNTY RECORDER'S OFFICE YVONNE I. JIDALL
		90 HAY 29 AH 8: 00
	AND WHEN RECORDED MAIL TO	
Name	DON SILVEIRA 3992 W. HOWARD ROAD	RECOLDED AT REQUEST OF
Street Addres	STOCKTON CA OFFICE	- North American Title
City & State		
main		DOCH COMPANY
	MAIL TAX STATEMENTS TO	DOCUMENTARY TRANSFER TAX County of San Joaquin
Name _	SAME	`090
Street Address	· .	361 -
City & State	_ ,)	
		SPACE ABOVE THIS LINE FOR RECORDER'S USE
	PT-28 (10-86) Individual	Quitclaim Deed
	The undersigned grantor(s) declare(s):	
- 2	Documentary transfer tay is \$ 361.90	
PTN,	(xx) computed on full value of property conveyed, ( ) computed on full value less value of liens and of the computed on full value less value of liens and of the computed on full value less value of liens and of the comp	Or
	(xx) Unincorporated area: ( ) City of	, and
	FOR A VALUABLE CONSIDERATION, receipt of w	hich is hereby acknowledged.
	LA VERNE HELENE AVILA AND MANUEL MEND	
3	OF EDWARD WALTER AVILA, DECEASED hereby REMISES, RELEASES AND QUITCLAIMS to	
	DONALD R. SILVEIRA AND MARY SILVEIRA,	HIS WIFE AS JOINT TENANTS
0	the following described real property in the	
10	County of SAN JOAQUIN	, State of California:
60 19,	SEE EXHIBIT "A" ATTACHED HERETO	•
17	TOCETHER WITH THE ADDIECTEMENT WATER D	IGHTS AND ENTITLEMENTS AND A NONEXLUSIVE
	RIGHT TO USE ALL APPURTENANT TRRIGATION	ON AND DRAINAGE RELATED EASEMENTS.
	•	
	•	
· [	· ·	
	·*·	
či.		
{	\$	
	L 'd: MAY 15, 1990	Laverne Helene Quila
16		LA VERNE HELENE AVILA
	STATE OF CALIFORNIA COUNTY OF SAN JOAQUIN }ss.	40/ /4/
	On MAY 24, 1990 before	Month Mendenia
	me, the undersigned, a Notary Public in and for said State,	MANUEL MENDONCA
	personally appeared LAVERNE HELEN AVILA AND MANUEL MANDONCA	
- 1	personally known to me or proved to me on the basis of sat- isfactory evidence to be the person S whose name S are	ha
1	subscribed to the within instrument and acknowledged that they executed the same.	WAGALSEAL
	WITNESS my band and official seal.	CHERYLA FILIPPINI
	Signature Alle Selege	SAN JOAQUIN COUNTY
j	- , , , , , , , , , , , , , , , , , , ,	
-	Title Order No.	(This area for official notarial seal)
L	TIME OFUET NO.	crow or Losn No.

### DESCRIPTION

The land herein referred to is described as follows:

THAT CERTAIN REAL PROPERTY SITUATED IN THE COUNTY OF SAN JOAQUIN; STATE OF CALIFORNIA, DESCRIBED AS FOLLOWS:

### PARCEL ONE:

A PORTION OF SECTIONS 6 AND 7, TOWNSHIP 1 SOUTH, RANGE 6 EAST, MOUNT DIABLO BASE AND MERIDIAN, MORE PARTICULARLY DESCRIBED AS FOLLOWS:

COMMENLING AT A BOLT LOCATED AT THE WESTERLY INTERSECTION OF THE CENTERLINES OF ROBERTS ROAD AND HOWARD ROAD, THENCE ALONG THE CENTERLINE OF HOWARD ROAD NORTH 89 DEGREES, 52' 00" WEST, 4321.97 FEET TO THE FOINT OF BEGINNING OF THE HEREIN DESCRIBED PARCEL, THENCE LEAVING SAID CENTERLINE SOUTH 2 DEGREES, 30' 00" WEST, 2780.00 FEET TO A 3/4" DIAMETER IRON PIPE IN CENTERLINE OF CROSS LEVEE, THENCE NORTH 89 DEGREES, 59' WEST, 1852 FEET ALONG SAID CENTERLINE OF CROSS LEVEE; THENCE NORTH 82 DEGREES, 10' WEST, 112 FEET ALONG SAID CENTERLINE OF CROSS LEVEE, THENCE NORTH 74 DEGREES, 04' WEST, 117 FEET ALONG SAID CENTERLINE OF CROSS LEVEE, THENCE NORTH 66 DEGREES, 43' WEST, 931.7 FEET ALONG SAID CENTERLINE OF CROSS LEVEE TO THE CENTERLINE OF CROCKER ROAD, THENCE ALONG THE CENTERLINE OF SAID CROCKER ROAD NORTH 0 DEGREES, 14' WEST, 2369 FEET, TO THE CENTERLINE OF HOWARD ROAD, THENCE ALONG THE CENTERLINE OF HOWARD ROAD SOUTH 89 DEGREES, 52' EAST, 2821 FEET TO THE POINT OF BEGINNING.

NOTE: SAID FROPERTY IS ALSO SHOWN UPON RECORD OF SURVEY RECORDED MAY 8, 1990 IN BOOK 31 OF SURVEYS, PAGE 38, SAN JOAQUIN COUNTY RECORDS.

### PARCEL TWO:

LOT NINE (9), AS SHOWN UPON MAP ENTITLED, SUBDIVISION OF WILHOIT-DOUGLASS TRACT, FILED FOR RECORD OCTOBER 2, 1911 IN VOL. 5 OF MAPS AND PLATS, PAGE 40, SAN JOAQUIN COUNTY RECORDS.

SAVING AND EXCEPTING THEREFROM THAT CERTAIN TRACT CONTAINING 1.50 ACRES, MORE OR LESS, AS CONVEYEL BY M. PARDINI AND GIOVANNA PARDINI., HIS WIFE, TO L.W. MORAN, BY DEED DATED JUMF. 13, 1935, RECORDED JULY 11, 1935 IN VOL. 500 OF OFFICIAL RECORDS, PAGE 466, SAN JOAQUIN COUNTY RECORDS.

ALSO SAVE AND EXCEPT 0.50 OF AN ACRE, MORE OR LESS, AS CONVEYED TO ROBERTS UNION FARM CENTER INCORPORATED, A CORPORATION BY DEED DATED MARCH 23, 1936 RECORDED APRIL 7, 1936 IN VOL. 533 OF OFFICIAL RECORDS, PAGE 190, SAN JOAQUIN COLVEY RECORDS.

ALSO EXCEPT 0.435 ACRES, AS DESCRIBED IN DEED TO ROBERTS UNION FARM CENTER, DATED AUGUST 30, 1946, RECORDED AUGUST 14, 1947 IN VOL. 1072 OF OFFICIAL RECORDS, PAGE 130, SAN JCAQUIN COUNTY RECORDS.

ALSO EXCEPT 1.095 ACP AS DESCRIBED IN DEED TO FRANK W. AVILA, DATED APRIL 30, 1946, RECORDED AUC , 1947 IN VOL. 1066 OF OFFICIAL RECORDS, PAGE 463, SAN JOAQUIN COUNTY RE

EXCEPTING FROM PARCELS ONE (1) AND TWO (2) HEREIN AN UNDIVIDED 1/2 INTEREST OF, IN AND TO THE MINERALS OF EVERY KIND AND NATURE, INCLUDING, WITHOUT LIMITATION, GAS, OIL AND OTHER HYDROCARBON SUBSTANCES IN AND UNDER SAID LAND AS DESCRIBED IN DEEDS TO AYA TSUGAWA, RECORDED DECEMBER 28, 1962 IN BOOK 2638, PAGE 115 AND BOOK 2638, PAGE 117, SAN JOAQUIN COUNTY RECORDS.

RESERVING THEREFROM UNTO THE GRANTOR HEREIN FROM PARCELS ONE AND TWO ABOVE DESCRIBED, ALL OF THE REMAINING INTEREST IN AND TO THE MINERALS OF EVERY KIND AND NATURE, INCLUDING WITHOUT LIMITATION, GAS, OIL, AND OTHER HYDROCARBON SUBSTANCES IN AND UNDER SAID LAND, TOGETHER WITH THE RIGHT OF UNOBSTRUCTED INGRESS AND EGRESS OVER AND ON ANY AND ALL OF THE PREMISES FOR THE PURPOSE OF EXPLORING FOR AND RECOVERING OF MINERALS INCLUDING IN PARTICULAR BUT NOT LIMITED TO OILS AND GASES.

3

RECORDING REQUESTED BY

CENTRAL VALLEY TITLE COMPANY

And When Recorded Mail This Deed and, Unless Otherwise Shown Below, Mail Tax Statements To: 91 DEC 73 AH 8: 00 RECURSED AT REQUEST OF CENTRAL VALLEY TITLE CO

NAME STREET ADDRESS CITY STATE ZIP

Mark & Valla-Marie Dunkel F.O. Box 996

Tracy , Ca. 95376

Title Order No. \_\_\_\_\_ Escrow No. 33553 JM

SPACE ABOVE THIS LINE FOR RECORDER'S USE

DOCUMENTARY TRANSFER TAX \$ 143.00

XX COMPUTED ON FULL VALUE OF PROPERTY CONVEYED.

OR COMPUTED ON FULL VALUE LESS LIENS AND
ENCUMBRANCES REMAINING AT TIME OF SALE.

As declared by the Undersigned

Signature of Declarant or Agent determining tes. Firm Name

APN #161-090-03

# **GRANT DEED**

FOR A VALUABLE CONSIDERATION, receipt of which is hereby acknowledged,

DONALD R. SILVEIRA and MARY SILVEIRA, Husband and Wife

hereby GRANT(S) to

MARK DUNKEL and VALLA-MARIE DUNKEL, Husband and Wife, as Joint Tenants

the following described real property in the county of San Joaquin

, state of California:

SEE EXHIBIT "A" ATTACHED HERETO AND MADE A PART HEREOF FOR LEGAL DESCRIPTION

COUNTY TRANSFER TAX

Dated:October 17, 1991	1 Smile William
STATE OF CALIFORNIA, COUNTY OF San Joaquin Ss.	DONALD R. SILVEIRA
On this 22nd day of October in in the year	MARY SILVERIA
and for said County and State, personally appeared Donald R. Silveira	
personally kinonia 2 time (or proved to me on the besis of satisfactory	\
whose name i.s. whose name subscribed to the within instrument and	OFFICIAL SEAL LORA WHITTER  HOTARY PUBLIC: CALFORNIA
acknowledged they The executed the	ALAMEDA COUNTY My Comm. Expires March 5, 1993
Signature // Lora Whittier	,,,,,,,,,,,,,,,,,,,,,,,,,,,,,,,,,,,,,,,
Name (Typed or Printed)	
Notary Public in and for said County and State	P

MAIL TAX STATEMENTS TO PARTY SHOWN ON FOLLOWING LINE; IF NO PARTY SO SHOWN, MAIL AS DIRECTED ABOVE

Name

 $\mathbf{C}$ 

(

Street Address

City & State

25 1

)

~

personally kitatorespectation proved to me on the basis of satisfactory whose name \_ subscribed to the within instrument and a executed the

OFFICIAL SEAL LORA WHITHER NOTATY PUBLIC - CALIFORMA ALAMEDA COUNTY My COMM. Expires March 5, 1993

FOR NOTARY SEAL OR STAMP

evidence) to be the person is acknowledged that same.

O

€

CENTRAL VALLEY TITLE COMPANY

•

Signature

Lora Whittier

Name (Typed or Printed)
Notary Public in and for said County and State

F 2492 R 11/82

25 1 1

C

C

Ċ

91117374

Order No: 33553

0

### EXHIBIT "A"

The land referred to in this Report is situated in the State of California, County of San Joaquin and is described as follows:

Lot Nine (9), as shown upon Map entitled, SUBDIVISION OF WILHOIT-DOUGLAS TRACT, filed for record October 2, 1911 in Volume 5 of Maps and Plats, page 40, San Joaquin County Records.

SAVING AND EXCEPTING THEREFROM that certain tract containing 1.50 acres, more or less, as conveyed by M. Pardini and Giovanna Pardini, his wife, to L.W. Moran, by Deed dated June 13, 1935, recorded July 11, 1935 in Volume 500 of Official Records, page 466, San Joaquin County Records.

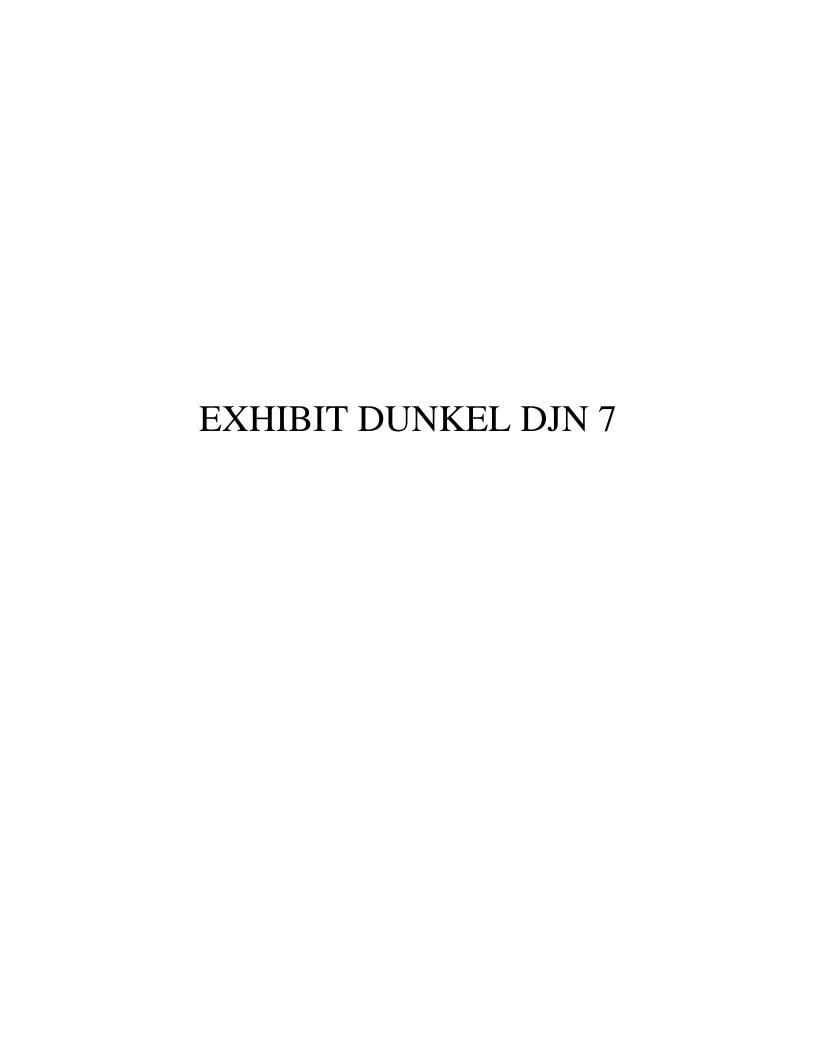
ALSO SAVE AND EXCEPT 0.50 of an acre, more or less, as conveyed to Roberts Union Farm Center Incorporated, a corporation by Deed dated March 23, 1936, recorded April 7, 1936 in Volume 533 of Official Records, page 190, San Joaquin County Records.

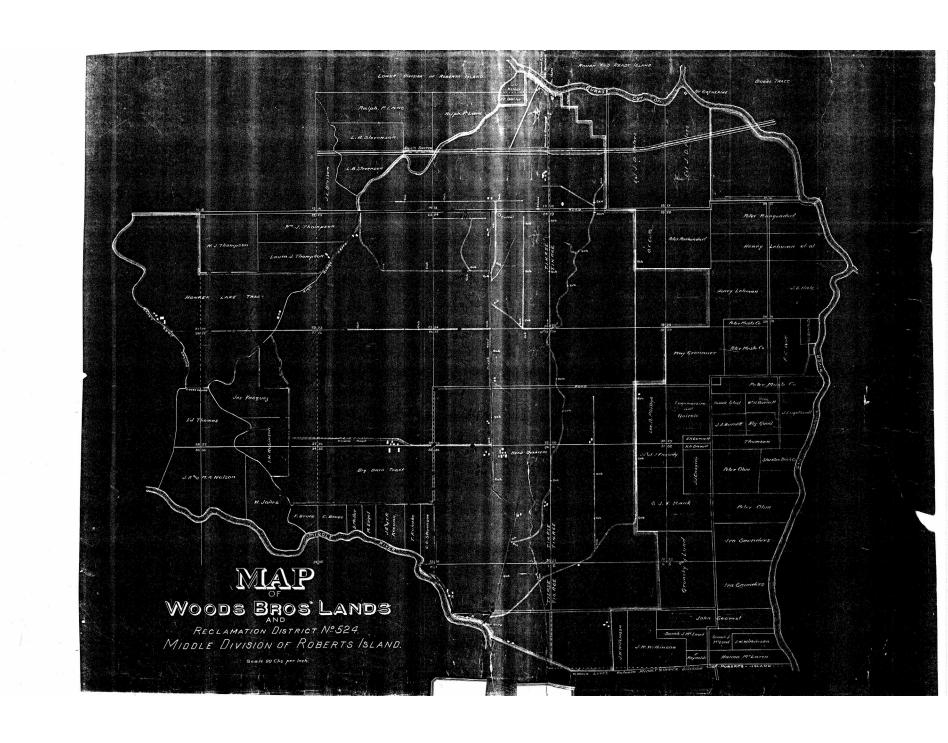
ALSO EXCEPT 0.435 acres, as described in Deed to Roberts Union Farm Center, dated August 30, 1946, recorded August 14, 1947 in Volume 1072 of Official Records, page 130, San Joaquin County Records.

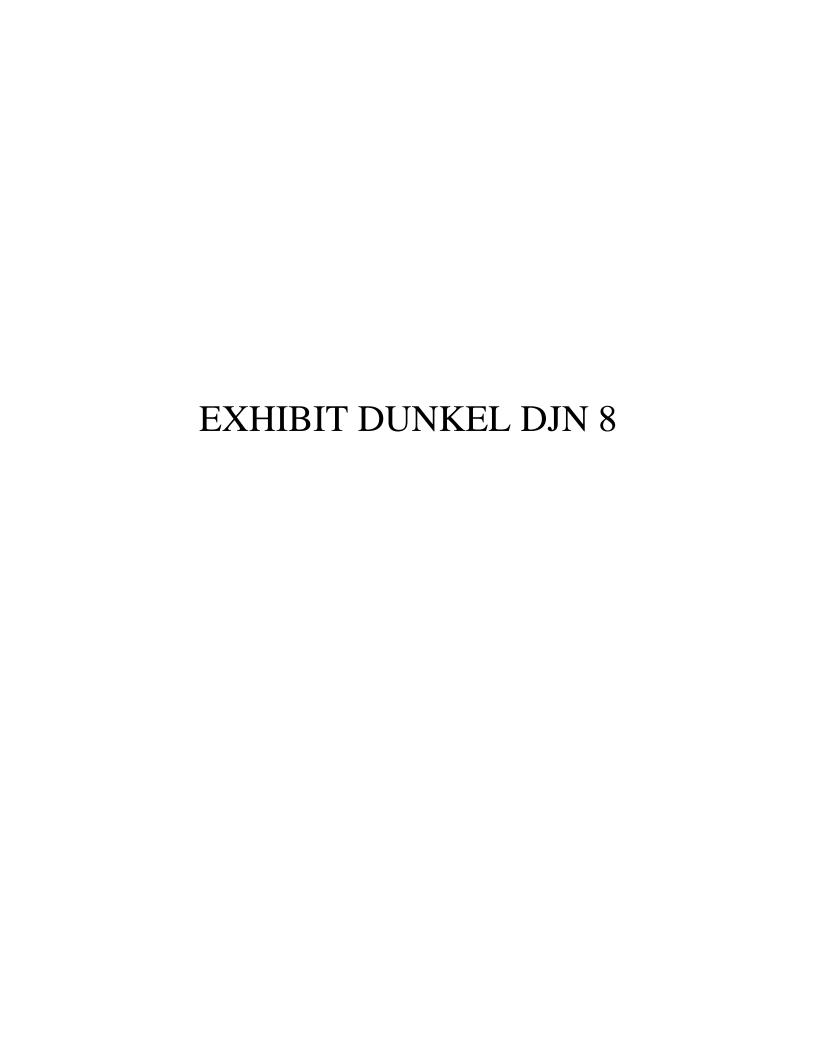
ALSO EXCEPT 1.095 acres, as described in Deed to Frank W. Avila, dated April 30, 1946, recorded August 14, 1947 in Volume 1066 of Official Records, page 463, San Joaquin County Records.

ALSO EXCEPTING THEREFROM an undivided 1/2 interest of, in and to the minerals of every kind and nature, including without limitation, gas, oil and other hydrocarbon substances in and under said land as described in Deeds to Aya Tsugawa, recorded December 28, 1962 in Book 2638, page 115 and Book 2638, page 117, San Joaquin County Records.

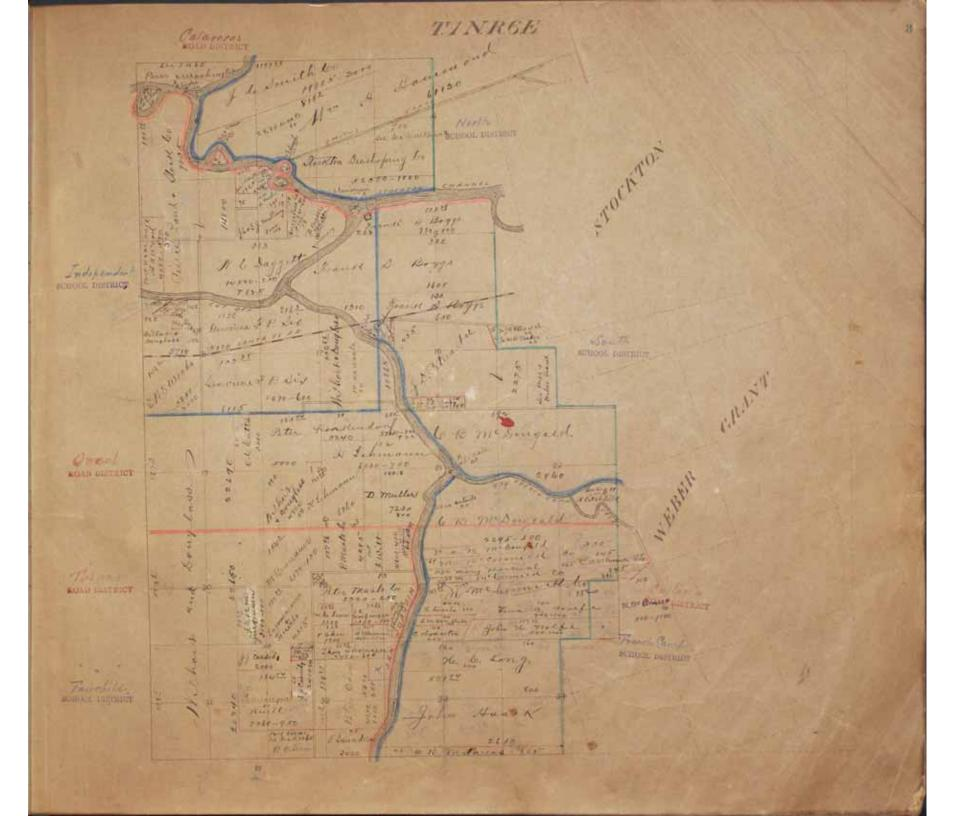
ALSO EXCEPT THEREFROM all of the remaining interest in and to the minerals of every kind and nature, including without limitation, gas, oil, and other hydrocarbon substances in and under said land, together with the right of unobstructed ingress and egress over and on any and all of the premises for the purpose of exploring for and recovering of minerals including in particular but not limited to oils and gases, as reserved in Deed recorded May 29, 1990, Instrument No. 90052531, San Joaquin County Records.

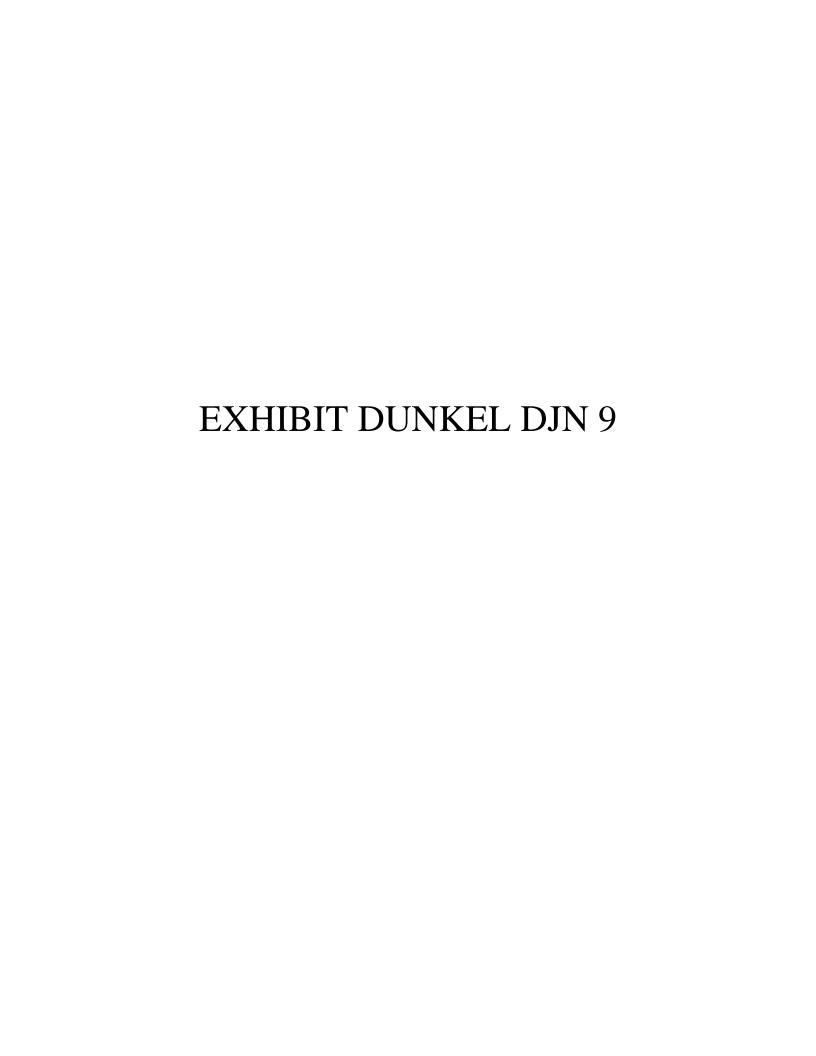






TINR6E ther Shore he Section and Section 200000 or b. Dagath 2 de Pertere 152,27 J. D. Retire SCHOOL DESTRICT 11 11 Molande Se N. S. M. J. Worde eonoor In Hor 924 M. S. Wood VH. West









	ATE CERTIFICATE OF DEATH State Index No
(No. / 6 / 3 / Cudnade So. 2d Ward) (If death occurred in a Hospital or Institution, give in name instead of street and number.)  (If death occurs away from USUAL, RESIDENCE, give facts entired for under "Special Information.")	
PERSONAL AND STATISTICAL PARTICULARS	MEDICAL CERTIFICATE OF DEATH
eagth of Residence	Date of Poets
At Pince of Death	aths. (Wently) (Yes
In California.	MEREBY CERPKAY and Chemical deceased In
ex Male Color Williams	100 7 100 7
	that I last sand in a white on 190
the of Birth July 19	and such and a codurted, on the date stored above, get
(Mounts)	The Course on the ATH was as official
79 moneya 19 day	Tree and Silver
isole. Married.	(duration) day
rthplace Late	(duration) Day
(State of Country)	(Signed) Q 77 6 M.
Trem Hatrefren	190 (Address)
meor	SPECIAL INFORMATION ONLY FOR HOSPITALS, INSTITUTIONS
ither	Former or How long at
rthplace Father (State or Courty)	Usual Residence
alden Name Mother	Loud Intery Vault May 16 180
rthplace Mother (State or Country)	_ ausben Viriam
Best of my Engwieds and Belief.	he Filed 190
Tormani J O V elles	MAT 1 3 1907 000 / 1 1 1 1 1 1 1 1 1 1 1 1 1 1 1 1 1



CERTIFIED COPY OF VITAL RECORDS

STATE OF CALIFORNIA COÚNTY OF SAN JOAQUIN

DATE ISSUED

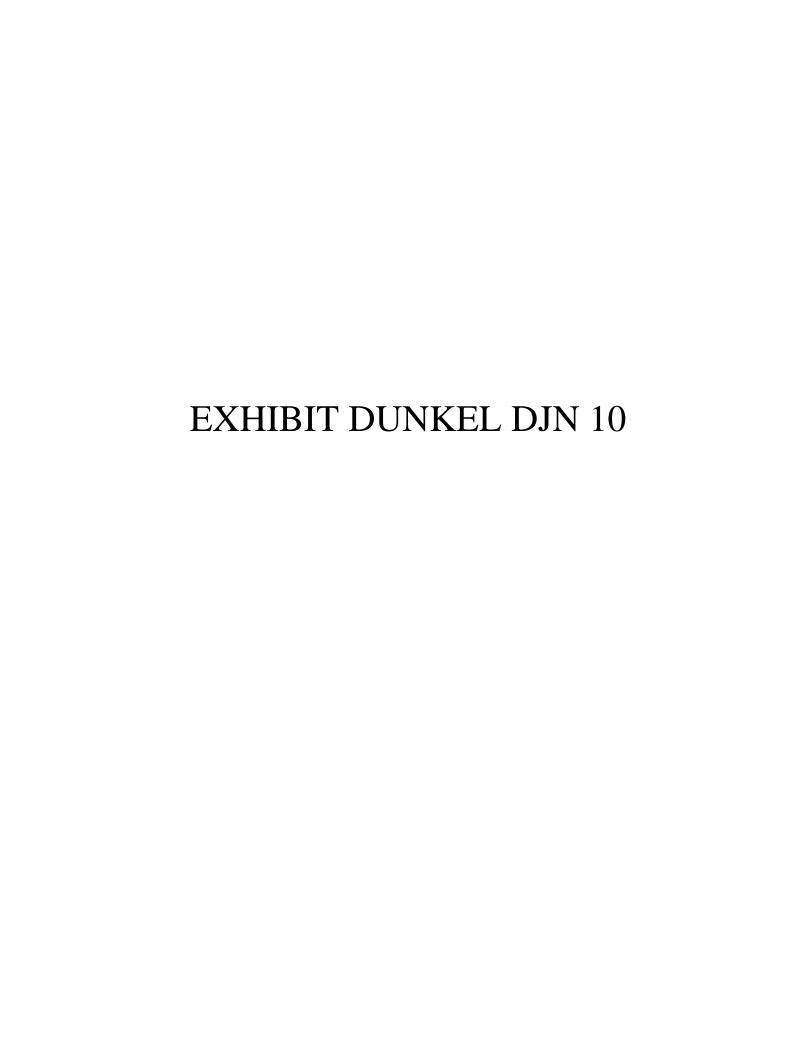


This is a true and exact reproduction of the document officially registered and placed on file in the office of the San Joaquin County Recorder.

This copy not valid unless prepared on engraved border displaying seal and signature of Registrar.

KENNETH W. BLAKEMORE, Recorder SAN JOAQUIN COUNTY, CALIFORNIA





#3675

the Superior Court of the County of San Joaquin, State of California.

( Decree of Distribution )

In the Matter of the Estate of JOSEPH D.PETERS.

Deceased.

ANNA F.PETERS and JOSEPH F.PETERS, the duty appointed, qualified and atting Executrix and Executor of the Last Will and Testament of Joseph D. Leters, deceased, having heretofore rendered and presented and filed heretheir petition, therein praying for the distribution of the residue of the estate of said deceased;

And said petition for distribution came on regularly for hearing in them Superior Court on Tuesday, the 10th day of November, 1908, at 1:30 clock P.R. of said day, and at said time it having been proven to the satisfaction of this Court that the Clerk of this Court, by virtue of the uthority in him vested, had appointed said day last mentioned as the day for the hearing of said petition, and had given due and legal notice of the time and place of hearing thereof, for the time and in the manner and sail respects as required by law;

And the further hearing of said petition for distribution having ten duly and regularly continued to this day;

And on this day the Court having proceeded to the hearing of said estition for distribution, and the proofs produced in support thereof, and expearing to the satisfaction of this Court;

That said petitioners were duly appointed the Executrix and Executor the Last Will and Testament of said deceased, by an order of this Court may made and entered on the 3rd day of June, 1907; that thereafter they have qualified as such Executrix and Executor by taking the oath of office

Like Last Will and Testament of said deceased, and that letters testament—
The Last Will and Testament of said deceased, and that letters testament—
The in the matter of said estate were duly and regularly issued to them,
said petitioners, on the 3rd day of June, 1907, and that ever since said
Late last mentioned they have been, and are now, the duly appointed, qualified and acting Executrix and Executor of the Last Will and Testament
of said deceased;

That after the appointment and qualification of said petitioners as such Executrix and Executor as aforesaid, and after the issuance to them of letters testamentary as aforesaid, they caused notice to the creditors of, and all persons having claims against, said estate to be published as required by law and the order of said Court, and that more than ten months have slapsed since the date of the first publication of said notice to preditors, and more than one year has elapsed since the appointment and qualification of said Executrix and Executor, and the admission to propate of the Last Will and Testament of said deceased, and the issuance of letters testamentary to them, as aforesaid;

That after their appointment and qualification as such Executrix and Executor, they, said petitioners, duly made, returned and filed in this Court, within the time required by law, a true and correct inventory and appraisement of all the estate of said deceased which had come to their mowledge or possession;

That the final account and report of their administration of said tate, filed by said petitioners with said petition for distribution, where been duly settled, allowed and approved by this Court;

That all the debts of said estate, and all claims against said estate, and all the expenses of administration of said estate, and all taxes legally levied upon said estate and the property thereof, have been taken paid, satisfied and discharged, and said estate is now in a condition to be closed:

That the residue of said estate now remaining in the hands of and

mader the control of said petitioners as such Executrix and Executor is

# PERSONAL PROPERTY:

Promissory note by I.R. Wilbur for \$1439.70, of date September 13, 907, payable one day after date;

Promissory note by T.A.Strong for \$444.14, of date October 31,1907,

Promissory note by C.L.Six for \$412.50, of date November 16, 1906, payable one day after date;

135 shares of the Capital Stock of the Stockton Savings and Loan society; a Corporation;

15 shares of the Capital Stock of the Stockton Savings Bank, a Corpo-

479 shares of the Capital Stock of the YoSerite Theater Company, a Corporation;

748.8 shares of the Capital Stock of the California Navigation and Improvement Company, a Corporation;

Seat in Merchants Exchange of San Francisco, California;

5 shares of the Capital Stock of Pioneer Hall Association, a Corporation;

3 shares of the Capital Stock of the Central Trust Company, a Corpo-

Undivided one-fourth interest in Royal Consolidated Mining Company; Undivided one-fifth interest in Consolidated Mining Company;

1496 shares of the Capital Stock of Buhach Producing and Banufacture and Company, a Corporation;

Household furniture, jawelry and plate;

50 shares of the Capital Stock of Stockton Investment Company, a proporation;

2 Receiver's Certificates for \$500 each, issued by Receiver of Royal consolidated Mining Company.

#### REAL PROPERTY:

#### PARCEL NO. I.

That certain parcel of land in the COUNTY OF SAN JOAQUIN. State of California, particularly described as follows, to wit: Beginning at a point where the Section line between Sections 27 and 28, Township 2 North, Range 5 East, M.D.M., intersects the center of the leves on the South bank of the San Joaquin River, said point being due North 35 feet from a 6" x 6" redwood post or said Section line, planted at the base of said leves, and running thence from said point of beginning S.86 3/4" East 430 feet along the top of said leves to a point on the bank of said River; thence meandering the bank of said River down stream to a point due North of the point of beginning, thence South 20 feet, more or less, to the point of beginning, and containing 1.70 acres.

#### PARCEL MO. II.

That certain parcel of land in the CITY OF STOCKTON, County of San Joaquin, State of California, particularly described as follows, to wit: Being the West 09 feet of the South 75 feet of Lot Mc.0 in Block No.5 East of Center Street, together with the three story brick building thereon and the appurtenances thereof.

## PARCEL NO. 111.

That certain lot and parcel of land in the CITY OF STOCKTON, County of San Joaquin, State of California, particularly described as follows, to wit: The West 30 feet of Lot No.9 in Block No.13 East of Center Street.

# PARCEL NO.IV.

These lots and parcels of land in the COUNTY OF SAN JOAQUIN, State of Cali posia, particularly described as follows, to wit: Al. South of Surns Cut-off (less R.R. right-of-way) of the Northeast 1/ of Section 18.

\*\*Sownship 1 North, Range 6 Bast, containing 197-1/2 acres of land. Also
\*\*All South of Surns Cut-off (less R.R. right-of-way) of the West 1/2 of

Section 17, Teamship 1 North, Range 6 East, containing 216.88 acres; and the Southeast 1/4 of Section 18, Township 1 North, Range 6 East, containing 152.88 acres (less R.R.right-of-way). Total number of acres, 496.77.

#### PARCEL NO. V.

That certain lot of land in the COUNTY OF SAN JOAQUIN, State of California, particularly described as follows, to wit: All East of Railroad
of the North 1/2 of Section 1, Township 2 North, Range 5 East, M.D.M.,
except parts sold for canal.

# PARCEL NO.VI.

These certain lots and parcels of land in the COUNTY OF FRESNO, State of California, particularly described as follows, to wit: The North 1/2 of Section 13 and all of Section 14, in Township 15 South, Range 17 East, M.D.M. Also all of Sections 10 and 34, in Township 15 South, Range 18 East, M.D.M. And all of Section 26, Township 16 South, Range 15 East, M.D.M. Containing in all 2880 acres, more or less.

Also the Wortheast 1/4 of Section 12, Township 20 South, Range 17

# PARCEL NO. VII.

That certain lot and parcel of land situate, lying and being in the CITY AND COUNTY OF SAN FRANCISCO, State of California, and particularly described as follows, to wit: Commencing at a point on the Southeasterly line of Market Street, distant thereon 400 feet Southwesterly from the Southwesterly line of Third Street; running thence Southwesterly along said line of Market Street, 25 feet; thence at right angles Southeasterly 100 feet; thence at right angles Northeasterly, 10 feet; thence at right angles Southeasterly 70 feet to the Northwesterly line of Stevenson Street; thence Northeasterly along said line of Stevenson Street, 20 feet; thence at right angles Northwesterly 70 feet, and thence at right angles Southwesterly 5 feet, and thence at right angles Northwesterly

60 feet to the point of commencement.

#### PARCKL NO. VIII.

Those certain lots and parcels of land in the CITY OF STOCUTON, county of San Joaquin, State of California, described as follows, to wit:

11 of Lots 9 and 11, the East 40 feet of Lot 7, and the North 1/2 of the last 140 feet of Lot 15, all in Block 132 East of Center Street.

#### PARCEL NO. IX.

Those certain lots and parcels of land in the CITY OF STOCKTON, County of San Joaquin, State of California, particularly described as follows, to wit: The South 25 feet of the West 140 feet of Lot 13; the West 140 feet of the North 15 feet of Lot 14; all in Block 132 East of Center Street.

## PARCKL NO.X.

An undivided one-half interest of, in and to that certain tract of Mand in the COUNTY OF SAN JOAQUIN, State of California, and particularly described as follows, to wit: Commencing at the Southeast corner of Surey No. 2821 of San Joaquin County Surveys, and running thence West along South boundary of said Survey, 4278 feet to the point of beginning of the and herein described; thence North 3937.6 feet to the North line of said Survey No. 2821: thence West along said North line 5552 feet to the Northmest corner of hot No.3 of "Moss Garden Tract" (according to that certain pap or plat of Surveys Mos. 2821 and 2822 in said San Josquin County. malled the Moss Garden Tract, said map having been filed by Mary ... O'Dell In the Office of the County Recorder of the said County of San Joaquin. on the 19th day of April, 18 8). Thence South 984.4 feet; thence West 190 Fact to the right bank of the San Joaquin River; thence meandering said gight bank up stream to the line between Lots Mos. 12 and 13 of said Moss marden Tract; thence East 2210.2 feet to the East line of Lot No.17 emid Hoss Garden Tract; thence South 492.2 feet to the South boundary

said South boundary of said Survey No.2821, 2655 feet to the point of beginning, and containing 455 acres.

Also cash, \$3,210.56.

That the heirs of said deceased are petitioner. Anna F. Peters, the surviving wife of said deceased, Mary Pamma Peters Ashe, Genevieve P. Peters Six and Anna D. Peters, daughters of said deceased, and Joseph F. Peters, the son of said deceased, all residing in the County of San Joaquin, State of California, except said Mary Pamma Peters Ashe, who resides in Glen Ellen, in the County of Sonoma, State of California;

That said deceased died testate, in the County of San Joaquin, State of California, leaving a Last Will and Testament, which was duly admitted to probate in this Court on June 3, 1907;

That in and by the Last Will and Testament of said deceased, he, said deceased, gave and bequeathed to the Trustees of the Free Public Library of the City of Stockton the sum of \$2,500, which bequest has been paid;

That in and by the Last Will and Testament of said deceased, he, said deceased, gave and bequeathed to each Christian Sunday School in the City of Stockton, existing and conducted therein at the time of his death, the sum of \$100, which bequests have been paid;

That in and by the Last Will and Testament of said deceased, he, said deceased, gave and bequeathed to Mrs.Edward Wylie the sum of \$1,000, which bequest has been paid;

That in and by the Last Will and Testament of said deceased, he, said deceased, gave and bequeathed to Miss Hattie Nicholls the sum of \$1,000, which bequest has been paid;

That in and by the Last Will and Testament of said deceased, he, said deceased, gave and bequeathed to A.C.Oullahan the sum of \$1,000, conditioned on the said/Oullahan being in the employ of said deceased at the

Time of his death. The said A.C.Oullahan, however, had, prior to the death of said deceased, ceased to be an employe of said deceased, and is not therefore entitled to said bequest;

That in and by the Last Will and Testament of said deceased, he, said deceased, gave and bequeathed to petitioner, Joseph F.Peters, the sum of \$300, in trust, to be by him placed in some good and Solvent bank, at interest, such interest to be by him used and expended in the proper care and maintenance of the burial lot of said deceased, and for the payment of the charges for keeping the same in good condition; and also in and by the said Last Will and Testament, he, said deceased, gave and bequeathed to said petitioner Joseph F.Peters the sum of \$400, in trust, to be by him used and expended in the proper care and maintenance of Lot 8 in Block 13 of Stockton Rural Cemetery;

Than in and by said Last Will and Testament of said deceased, he, said deceased, gave and devised to petitioner Joseph F. Peters all that pertain lot of land situate, lying and being in the City and County of San Francisco. State of California, hereinbefore particularly described as Parcel No.VII, in trust, for the following uses and purposes, namely: To hold, manage and control the same, to lease and rent the same, to have and receive the rents, issues and profits thereof, and out of the same and therefrom to pay all taxes and assessments which may be imposed upon maid property, or any part thereof, by State, County or Municipal author-Ity and all of the proper expenses and charges of, and all necessary repairs to, said property and premises, and to pay the balance of such rents, issues and profits to said Mary Emma Peters Ashe, for and during the full term of her natural life, as she may demand the same, without reserve or deduction therefrom, except for the purposes above stated. Upon the death of said Mary Ruma Peters Ashe, the said property and premises all thereof, together with any accrued rents, issues and profits merefrom then in the hands of said Trustee, to go to and immediately we

William Willoughby Ashe, son of Mary Bonna Peters Ashe, if he shall.at time of the death of his said mother, have attained the age of thirtylive years; but if said Mary Hama Peters Ashe shall die before her said on, William Willoughby Ashe, has attained the age of thirty-five years, men and in that event the trusts aforesaid, with respect to the property premises in the City and County of San Francisco, hereinbefore parplarly described as Parcel No.VII. shall continue until said William aloughby Ashe shall have attained the age of thirty-five years, when and preupon all of said premises shall go to and west in him, said William Maloughby Ashe. free from and discharged of said trust. But if the said Eliam Willoughby Ashe shall die before said Mary Emma Peters Ashe, then on the death of said Mary Emma Peters Ashe, all of said property in the ty and County of San Francisco, hereinbefore described as Parcel No.VII. ether with any accrued rents, issues and profits therefrom in the hands said Trustee shall go to and immediately vest in Anna F.Peters. Joseph Paters. Genevieve F. Peters Six and Anna D. Peters, the widow, son and menters of said deceased, or the survivors of them, in equal shares, from and discharged of said trust. And if said William Willoughby shall survive said Mary Boma Peters Ashe, but shall not live until he hall have attained the age of thirty-five years, then and immediately upon death, the said premises in the City and County of San Francisco, here perfore described as Parcel No.VII., together with all accrued rents, ises and profits therefrom then in the hands of said Trustee, shall go to vest in said Anna F. Peters, Joseph F. Peters, Genevieve F. Peters Six Anna D.Peters, or to the survivors of them, in equal shares, free and scharged of said trust. And that said Trustee shall, for his services in naging, controlling and taking care of such property and executing and rying out the provisions of said trust, have and receive such fees and mensation as he shall be entitled to therefor under the laws of the to of California.

That in and by the Last Will and Testament of said deceased, and in

connection with the devise in trust, as aforesaid, of the said property in the City and County of San Francisco, hereinbefore described as Parcel e.VII, to said Joseph F. Peters, no provision is made for the possibility of the death of William Willoughby Ashe and the leaving by him of issue.

That it is the wish and desire of said petitioners and Geneviave F. Peters Six, Anna P.Peters and Mary Roma Peters Ashe, being all the heirs of said deceased, that the possibility of the death of said William Willoughby Ashe, leaving issue, should be provided for;

And it is the wish and desire of said petitioners and said Genevieve Peters Six, Anna P. Peters and Mary Homa Peters Ashe, that distribution of the said real property in the City and County of San Francisco, State California, hereinbefore particularly described as Parcel No.VII, be distributed to said petitioner Joseph F. Peters, in trust, in accordance with said Will as aforesaid, and with the additional stipulation that in the event of the death of said William Willoughby Ashe prior to the death Haid Mary Roma Peters Ashe, leaving him surviving issue born of lawful redlock, that such real property in the City and County of San Francisco, tate of California, west in such lawful issue of said William Willoughby whe, upon the Seath of said Mary Rama Peters Ashe, instead of petitionherein, and Genevieve F. Peters Six and Anna D. Peters, and with the additional stipulation and provision that in the event of the death of waid William Willoughby Ashe after the death of said Mary Emma Peters ishe, and before he arrives at the age of thirty-five years, leaving him curviving issue born of lawful wedlock, that such real property in the ity and County of San Francisco, State of California, vest in such lawful ssue of said William Willoughby Ashe, instead of petitioners herein and mevieve F. Peters Six and Anna D. Peters, and with the additional stipuation and provision that in the event of the death of said Mary Emma Peers Ashe before said William Illoughby Ashe arrives at the age of thirty years, that the balance of the rents, issues and profits, after paythe expanses provided for in said trust, shall be paid to said William Thoughby Asho, as he may demand the same, until said William Willoughby the shall have attained the age of thirty-five years, when and whereupon of said premises shall go to and vest in him, said William Willoughby the, free from and discharged of said trust.

That for the purpose of effectuating the change in said trust conbraing said real property in the City and County of San Francisco, and
of making the same binding and effectual, said petitioners herein and
benevieve F.Peters Six, Anna D.Peters and Mary Emma Peters Ashe joined
in said petition for distribution, the said Mary Emma Peters Ashe indiidually, and said Conevieve F.Peters Six and Anna D.Peters individually,
and as residuary legatees under the Last Will and Testament of said debeased, and expressly requested, consented and agreed that distribution
of the residue of the estate of said deceased be made in accordance with
said petition for distribution.

That in and by the Last Will and Testament or said deceased, he, eaid deceased, gave and bequeathed to Rev.W.B.O'Connor the sum of \$1,000, which bequest has been paid;

That in and by the Last Will and Testament of said deceased, he, said deceased, gave, devised and bequeathed to Henry Hoffman the sum of \$600, and to J.M.Davis the sum of \$1,000, and to W.L.Ashe the sum of \$600, which bequests have all been paid;

That in and by the Last Will and Testament of said deceased, he, said deceased, he, said deceased, save and bequeathed to the Roman satholic Archbishop of San Francisco, California, in trust, the sum of \$2750, which bequest has been said;

That in and by the Last Will and Testament of soid deceased, he, said beceased, gave, devised and bequeathed all the rest, residue and remainder his estate, real, personal and mixed, and wheresoever situate, to peritioners herein, Anna F.Peters, the surviving life of said deceased, in and Joseph F.Peters, the son of said deceased, Genevieve F.Peters and thus D.Peters, the daughters of said deceased, share and share alike;

That after the making of said Last Will and Testament by said deceased, the said Genevieve F.Peters intermarried with C.L.Six, and that her name is now Genevieve F.Peters Six;

That the said Anna D.Peters has attained the alle of thenty-two years, and is a woman of good business judgment, entirely capable of managing and controlling her estate, and that she, petitioners, and all the other persons herein mentioned, believe that it would be for the best interests of said estate that distribution thereof he made at this time;

That all collateral inheritance taxes due to the State of California, or the County of San Joaquin, State of California, on account of said estate and the distributive portions thereof, have been paid;

That there should be distributed to Joseph P.Peters, one of said petitioners, the sum of \$300 and the sum f \$400, upon the trusts and confidences hereinbefore set forth;

That the real property hereinbefore described, situate in the City and County of San Francisco, State of California, and described as Parcel Co.VII. in description of residue of said estate hereinbefore contained, should be distributed to petitioner Joseph F.Peters, upon the trusts and for the uses and purposes hereinbefore alleged;

That the residue of said estate should be distributed to petitioners and said Genevieve F. Peters Six and Anna D. Peters, in equal portions, share and share alike;

That said residuary legatees of said deceased have heretofore agreed mong) themselves that the residue of said estate for distribution, after the distributions hereinbefore referred to, shall be distributed as fully leged and set forth in said petition for distribution;

That any other property of said estate not now known or discovered, and any and all other property in which said estate of said deceased may eve any interest, should be distributed to petitioners Anna F.Peters and Joseph F.Peters, and said Genevieve F.Peters Six and Anna D.Peters, equal portions, share and share alike;

NOW, THEREFORE, IT IS HEREBY ORDERED, ADJUDGED AND DECREED that due notice has been given of the time and place of hearing said petition for distribution; that the residue of said estate of said deceased is ready for distribution, and distribution thereof should be made at this time;

IT IS PURTHER ORDERED, ADJUDGED AND DECREND that the said residue of seaid estate for distribution be, and the same is hereby distributed as follows, to with

To JOSEPH F. PETERS all that certain lot and parcel of land situate, lying and being in the City and County of San Francisco, State of California, and particularly described as follows, to wit: Commencing at a point on the Southeasterly line of Market Street, distant thereon 400 feet Southwesterly from the Southwesterly line of Third Street; running thence Southwesterly along said line of Market Street 25 feet; thence at right angles Southeasterly 100 feet; thence at right angles Northeasterly 10 feet; thence at right angles Southeasterly 70 feet to the Northwesterly line of Stevenson Street; thence Northeasterly along said line of Stevenson Street 20 feet; thence at right angles Northwesterly 70 foot, and thence at right angles Southwesterly 5 feet, and thence at Fight angles Northwesterly 100 feet to the point of commencement; said lot being Subdivision 6 and a part of Subdivision 18 of Vara Lot No. 26, as laid down upon the Official Map or Plat of the City and County of San Francisco, in trust, for the following uses and purposes, namely: To hold, manage and control thesame, to lesse and rent the same, to have and receive the remits, issues and profits thereof, and out of the same and therefrom to pay all taxes and assessments which may be imposed upon said property, or any part thereof, by State, County or Municipal authority, and all of the proper expenses and charges of, and all necessary repairs to, said property and premises, and the expenses of such trust, and to way the balance of such rents, issues and profits to said Mary Emma Peters Ashe, for and during the full term of her natural life, we she may Semand the same, without reserve or deduction therefrom, except for the

35

of

or-

3

and

pta

Proposes above stated. Upon the death of said Mary Rama Peters Ashe. the said premises and property and all thereof, together with any accrued Ments, issues and profits therefrom then in the hands of said Trustee. to to and immediately vest in William Willoughby Ashe, son of said Mary Peters Ashe, if he shall at the time of the death of his said mother we attained the age of thirty-five years; but if said Mary Emma Peters Take shall die before her said son William Willoughby Ashe has attained the age of thirty-five years, then and in that event the trusts aforesaid ith respect to the property and premises in the City and County of San rancisco, hereinbefore described, shall continue until said William Alloughby Ashe shall have attained the age of thirty-five years, when and mereupon all of said premises shall go to and vest in him, said William Alloughby Ashe, free from and discharged of said trust. And that in the event of the death of said Mary Emma Peters Ashe before said William Wil-Toughby Ashe arrives at the age of thirty-five years, that the balance of auch rents, issues and profits, after paying the expenses provided for in maid trust, shall be paid to said William Willoughby Ashe, as he may demand the same, until said William Willoughby Ashe shall have attained the age of thirty-five years. In the event of the death of said William alloughby Ashe prior to the death of said Hary Emma Peters Ashe, leaving in surviving issue born of lawful wedlock, said real property in the City and County of San Francisco, State of California, shall west in such lawal issue of said William Willoughby Ashe, upon the death of said Mary Peters Ashe; and in the event of the death of said William Willoughby Ashe after the death of said Mary Emma Peters Ashe, and before he arrives t the age of thirty-five years, leaving him surviving issue born of lawwedlock, that such real property in the City and County of San Franaboo, State of California, shall west in such lawful issue of said William Tilloughby Ashs. In the event said William Willoughby Ashe shall die fore said Mary Bama Peters Ashe, leaving him surviving no issue born of dlock, then, upon the death of said Mary France Peters Ashe, all of said

-13-2 (A)

property in the City and County of San Francisco, Treinbefore described, together with any accrued rents, issues and profess therefrom in the hands of said Trustee, shall go to and immediately vest in Anna F.Peters, Joseph F.Peters, Genevieve F.Peters Six and Anna D.Peters, the widow, son and daughters of said deceased, or the survivors of them, in equal shares, free and discharged of said trust. And if said William Willoughby Ashe shall survive said Mary Emma Peters Ashe, but shall not live until he shall have attained the age of thirty-five years, and shall not leave him surviving issue born of lawful wedlock, then and immediately upon his death, the said previses in the City and County of San Francisco hereinbefore described, together with all accrued rents, issues and profits therefrom then in the hands of said Trustee, shall go to and vest in said Anna F. Peters, Joseph F. Peters, Genevieve F. Peters Six and Anna D. Peters, or the survivors of them, in equal shares, free and discharged of said trust. And that said Trustee shall for his services in managing and controlling and taking care of said property and executing and carrying out the provisions of said trust, have and receive such fees and compensation as he shall be entitled to therefor under the laws of the State of California.

To JOSEPH F. PETERS the sum of \$300, in trust, to be by him placed in some good and solvent bank at interest, such interest to be by him used and expended in the proper care and maintenance of the burial lot of eaid deceased, and for the payment of the charges for keeping the same in good condition;

To JOSEPH F.PETERS the sum of \$400, in trust, to be by him placed in some good and solvent bank at interest, such interest to be by him used and expended in the proper care and maintenance of Lot 8 in Block 18 of Stockton Rural Cemetery;

To petitioner Anna F. Peters the real property hereinbefore described as Parcel VIII, the real property hereinbefore described as Parcel VIII, the furniture, jewelry and plate belonging to said estate, 391.75 shares

Serperation, 15 shares of the capital stock of Stockton Savings Bank, a Corporation, and 35 shares of the capital stock of the Stockton Savings and Lean Society, a Corporation, 100 shares of the capital stock of California Mavigation and Improvement Company, a Corporation, promissory note by T.A.Strong, of date October 31,1907, for \$444.14, payable one day after date. Receiver's Certificate for \$500, issued by Receiver of Royal Consolidated Mining Company, a Corporation, and 12-1/2 shares of the capital stock of Stockton Investment Company, a Corporation.

ı,

3**d**@

ıby

đ

П

tod

To petitioner JOSEPH F.PETERS, the real property hereinbefore described as Parcel No.V; 118 shares of the capital stock of Yosemite Theater Company, a Corporation: 25 shares of the capital stock of the Stockton Savings and Loan Society, a Corporation: 374.75 shares of the capital stock of Buhach Producing and Manufacturing Company, a Cerporation; 344 shares of the capital stock of California Navigation and Imprevement Company, a Corporation; 12-1/2 shares of the capital stock of Stockton Investment Company, a Corporation;

as Parcel No.IV: 21 shares of the capital stock of the Stockton Savings and Loan Society, a Corporation; cash in the sum of \$2,260.56; promissery note by C.L.Six, of date November 15, 1906, for \$412.50, payable one day after date; 366.25 shares of the capital stock of Buhach Producing and Manufacturing Company, a Corporation; the real property hereinbefore described as Parcel No.IX; 100 shares of the capital stock of California Mavigation and Improvement Company, a Corporation; 151 shares of the capital stock of Yesemite Theater Company, a Corporation; and 12-1/2 shares of the capital stock of Stockton Investment Company, a Corporation;

To ANNA D.PETERS, the real property hereinbefors described as Parcel Me.III; 55 shares of the capital stock of the Stockton Savings and Loan Seciety, a Corporation; 366.25 shares of the capital stock of Buhach Pro-Amering and Manufacturing Company, a Corporation; real property hereinbeThere described as Parcel No.I; \$250 in cash 5 shares of the capital stock of Pieneer Hall Association, a Corporation; 204.6 shares of the capital stock of California Navigation and Improvement Company, a Corporation; 203 shares of the capital stock of Yosemite Theater Company, a Corporation; and 12-1/2 shares of the capital stock of Stockton Investment Company, a Corporation; and

To petitioner ANNA P.PETERS, petitioner Joseph P.Peters, Genevieve F.Peters Six and Anna D.Peters, in equal portions, where and share alike, promissory note by I.R.Wilbur, of date September 13, 1907, for \$1439.70, payable one day after date; seat in Merchants'Exchange of San Francisco, California, 3 shares of the capital stock of Central Trust Company, a Corporation; all interest of said estate in Royal Consolidated Mining Company, a Corporation; all interest of said estate in Consolidated Mining Company, a Corporation; the real property hereinbefore described as Parcel No.VI; the real property hereinbefore described as Parcel No.X heresf; and Receiver's Certificate for \$500, issued by Receiver of Royal Consolidated Mining Company; and

To petitioners Anna F.Peters and Joseph F.Peters, and Genevieve F. Peters Six and Anna D.Peters, any and all other property of said estate not now known or discovered, and any and all other property in which the said estate of said deceased may have any interest, in equal portions, where and share slike.

Done in open Superior Court, this 23 day of November, 1908.

Judge of the Superior Court.

25 49 E. W. 367 5.

# SUPERIOR COURT

OF THE STATE OF CALIFORNIA.
IN AND POR TRE

County of San Josephin.

In The Matter of the Estate of

JOSTPH F. C. . S.

Dersered,

Tecres of Distribution.



NICOL & ORR STOCKTON, CAL.

ATTORNEYS POR

Executify and Executor

PALLY LIPERTHUDKNY, PAUL

