RECOMMENDATIONS OF THE SAN JOAQUIN RIVER GROUP AUTHORITY

SAN JOAQUIN RIVER FLOWS AIRPORT WAY BRIDGE, VERNALIS FEBRUARY—APRIL 14 AND MAY 16—JUNE

Questions Presented

- Should the SWRCB amend the flow objectives for the San Joaquin River at Airport Way Bridge, Vernalis, for February through April 14 and May 16 through June in the Water Quality Objectives for Fish and Wildlife Beneficial uses (Table 3 of the 1995 Plan)? How should the objectives be modified and what are the scientific and legal arguments in support of and against modification?
- Should the SWRCB change the methodology of determining the applicable San Joaquin River flow objectives that currently are determined by reference to the required Delta Outflow objective? How should the methodology for determining required flows be modified and what are the scientific and legal arguments in support of and against modification?

February - April 14 and May 16 - June Flows

- Lack of Sound Science
- Based on Erroneous Assumptions
- No Impacts to Salmon or Endangered Species
- San Joaquin River's Contribution to Delta Outflow

Lack of Sound Science

- SJR flows are identical to the flows in the Delta smelt biological opinion
- SJR flows are just a fixed percentage of the required Delta outflows
- SJR flows are highly influenced by Sacramento River conditions

Year Type	Feb-June Flows (cfs)*	April-May Pulse Flows (cfs)*
С	710-1,140	3,110-3,540
D	1,420-2,280	4,020-4,880
BN	1,420-2,280	4,620-5,480
AN	2,130-3,420	5,730-7,020
W	2,130-3,420	7,330-8,620

San Joaquin River Flow as a Percentage of Delta Outflow

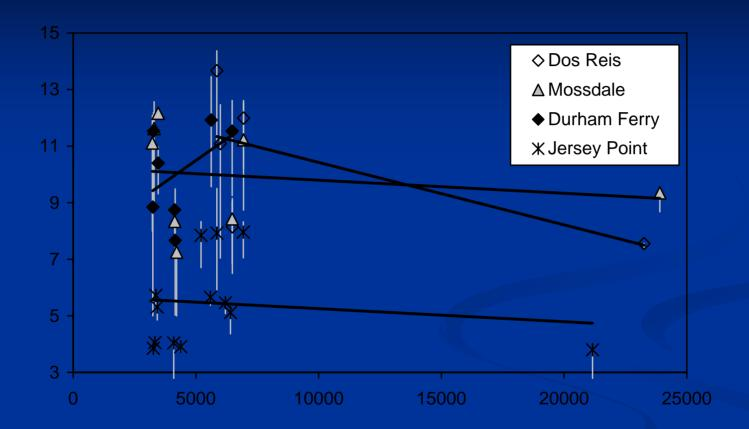
Water Year Type	% of Delta outflow	Min. Delta outflow (7,100 cfs)	X2 at Chipps Island (11,400 cfs)
С	10%	710	1,140
D	20%	1,420	2,280
BN	20%	1,420	2,280
AN	30%	2,130	3,420
W	30%	2,130	3,420

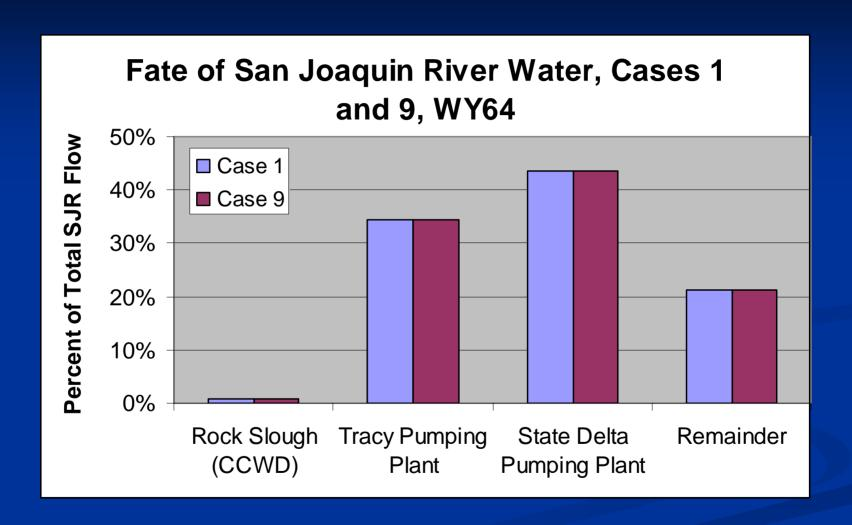
	Sacramento Valley			San Joaquin Valley		
WY	WYsum	Index	Yr-type	WYsum	Index	Yr-type
1984	22.35	10.00	W	7.13	3.69	AN
1985	11.04	6.47	D	3.60	2.40	D
1986	25.83	9.96	W	9.50	4.31	W
1987	9.27	5.86	D	2.08	1.86	С
1988	9.23	4.65	С	2.48	1.48	С
1989	14.82	6.13	D	3.56	1.96	С
1990	9.26	4.81	С	2.46	1.51	С
1991	8.44	4.21	С	3.20	1.96	С
1992	8.87	4.06	С	2.58	1.56	С
1993	22.21	8.54	AN	8.38	4.20	W
1994	7.81	5.02	С	2.54	2.05	С
1995	34.55	12.89	W	12.32	5.95	W
1996	22.29	10.26	W	7.22	4.12	W
1997	25.42	10.82	W	9.51	4.13	W
1998	31.40	13.31	W	10.43	5.65	W
1999	21.19	9.80	W	5.91	3.59	AN
2000	18.90	8.94	AN	5.90	3.38	AN
2001	9.81	5.76	D	3.18	2.20	D
2002	14.60	6.35	D	4.06	2.34	D
2003	19.18	8.18	AN	4.88	2.82	BN
2004	16.05	7.50	BN	3.80	2.21	D

- The Sacramento River Basin is primarily a *rain-fed system*, whereas the San Joaquin River Basin is a *snow-fed system*. This results in a significantly different runoff pattern which was recognized in the development and adoption of a separate index, the 60-20-20 index, for the San Joaquin system.
- The unimpaired and impaired flows for the Sacramento River Basin are *substantially greater* than for the San Joaquin River Basin.
- A substantial portion of the Sacramento River flows to the Delta for *export*, whereas most of the San Joaquin River *is used within the basin or is exported out of the basin.*
- Water is *imported* into the Sacramento River Basin from the Trinity River, whereas water is *exported* out of the San Joaquin Basin.

Salmon and Endangered Species

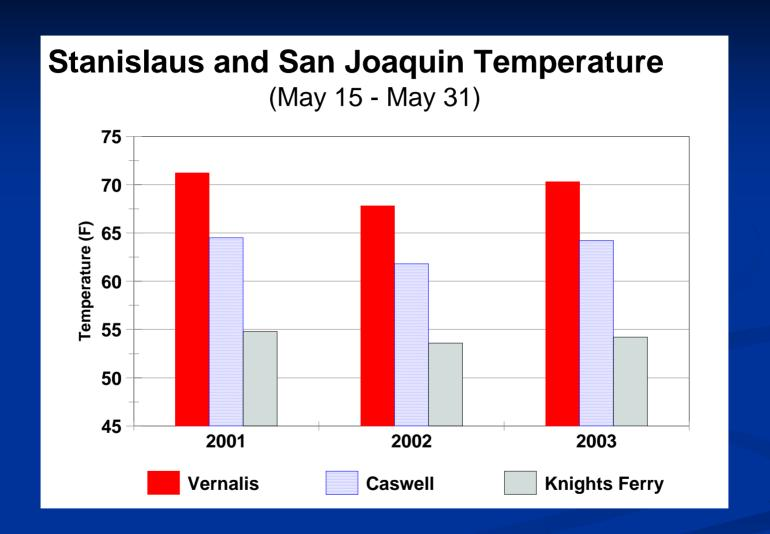
- No correlation between San Joaquin River flow and Delta survival
- San Joaquin River contributes little to Delta outflow
- OCAP BO concluded no jeopardy



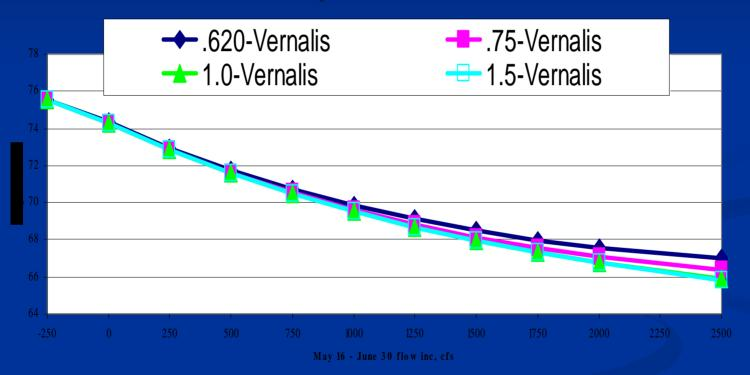


May 16 to June Flows

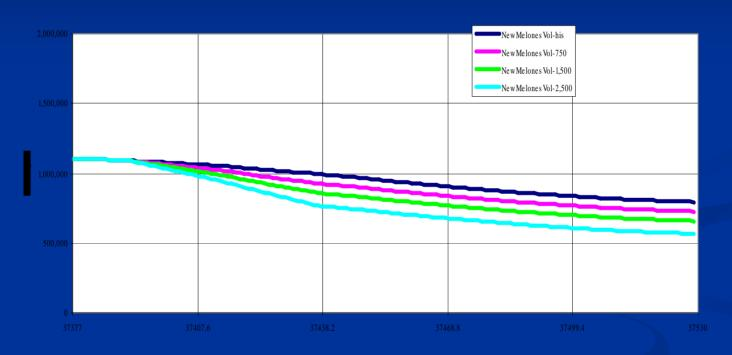
- Temperature
 - Use of reservoir releases to control San Joaquin River temperature is a waste and unreasonable use of water
 - Stanislaus River studies
 - VAMP monitoring



Average temperature during June 2002 at Vernalis versus May 16 - June 30 flow increment for four Starting New Melones Reservoir Volumes



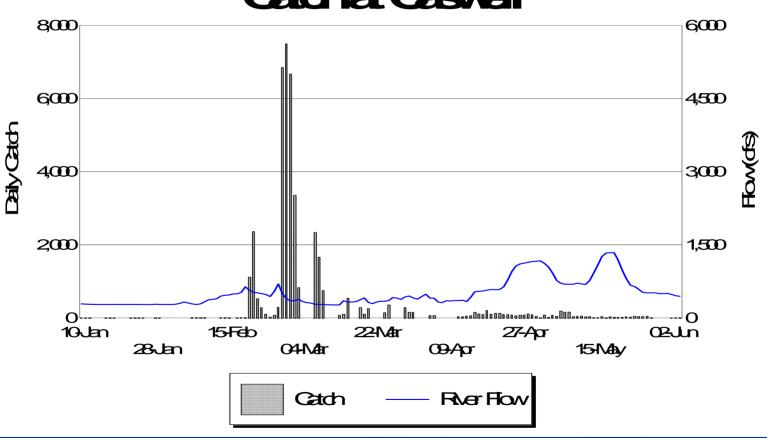
New Melones Volume for historical and 750, 1,500 and 2,500 cfs flow increments and 1,000,000 AF October 1, 2001 New Melones Reservoir Volume

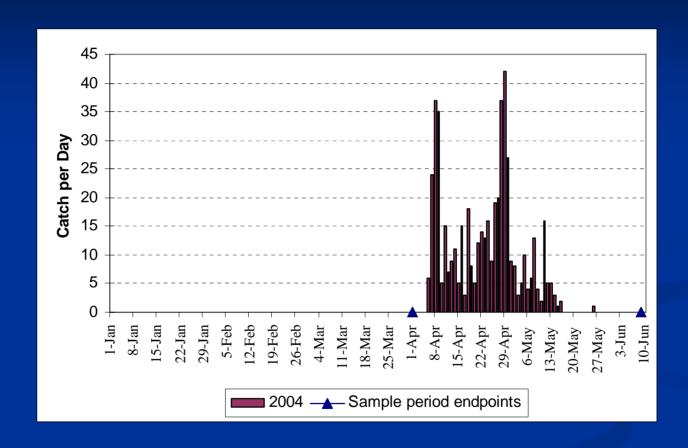


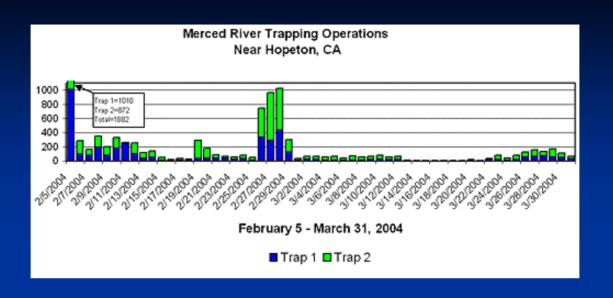
May 16 to June Flows

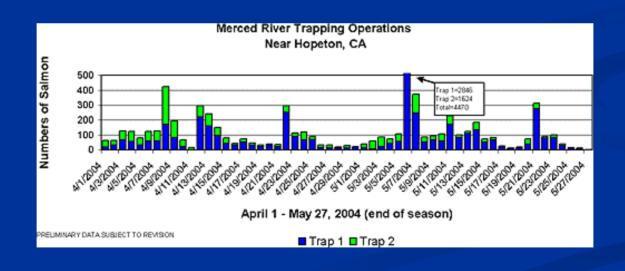
- Most Salmon Smolts Have Left the System by late May
 - Tributary rotary screw trap
 - Mossdale trawl
 - SWP and CVP salvage

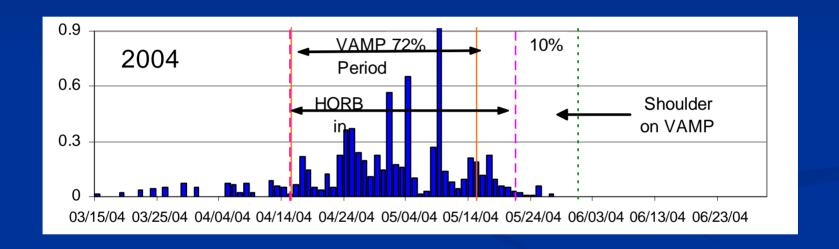
Daily 2004 Flowat RIP and Chinock Catchat Caswell



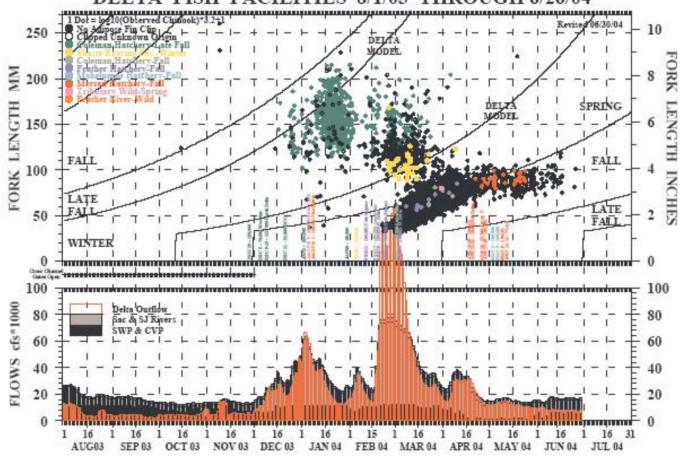








OBSERVED CHINOOK SALVAGE AT THE SWP & CVP DELTA FISH FACILITIES 8/1/03 THROUGH 6/26/04



Proposed Vernalis Flow Objective

	Vernalis Flow Objective (cfs)			
SJRBI	NM Index < 2,500 TAF	NM Index > 2,500 TAF		
1 — W	2000	2500		
2 — AN	2000	2500		
3 — BN	1250	1750		
4 — D	1250	1750		
5 — C	700	1000		