
Attachment E


## Photos




Santa Ana River below RIX




Santa Ana River below RIX



Santa Ana River below RIX



Confluence of Rialto Flow and RIX flow after storm showing turbid Rialto flow



Santa Ana River below RIX




Santa Ana River below RIX




City Creek at proposed discharge location



City Creek below proposed discharge location.

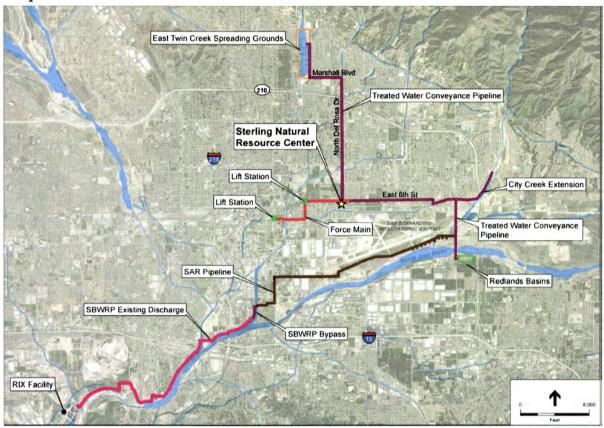


City Creek at Alabama Street crossing



Redlands Basins

## Maps



**Project Components** 

**Aerial Photos of Discharge Location** 



Point of RIX discharge to Santa Ana River

Source: Google Earth September, 2016.



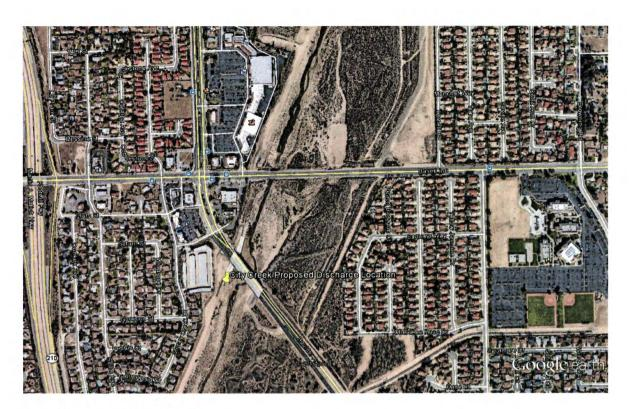
Detailed view of Santa Ana River where Rialto Drain flow and RIX discharge converge.

Source: Google Earth September, 2016



Santa Ana River from RIX discharge to Prado Basin and Prado Dam

Source: Google Earth September 2016.



Proposed City Creek Discharge



Showing upstream of Proposed City Creek Discharge