Final

November 23, 2011

Review of Leaking Underground Storage Tank Cases Not in Cleanup Fund and Open Over 15 Years

Los Angeles County -Local Implementing Agency (LIA) Cases

Prepared as in-kind task as part of Cooperative Agreement LS-97952501-2 between USEPA Region 9 and the California State Water Resources Control Board

Table of Contents

tion	Page
ecutive Summary	1
parent Case Status – Initial Review and After Discussion with Lead Agency	2
dated Aging Non-CUF Case Review Summary Table	3
achment 1: Draft Report – Including Case Review PowerPoint Slides	
1. T0603778285 (Unocal Corp SS 6177) 2. T0603700253 (Lancaster Moving and Storage) 3. T0603704839 (Chevron No. 9-4784) 4. T0603704739 (Flow-KEM Products) 5. T0603700041 (Proposed 7-14 Southland Corp SS) 6. T060370040 (Cypress Feet Pit) 8. T0603703628 (Downey First National Bank) 9. T0603704659 (LA Co Fire No. 116) 10. T0603704671 (Shell No 204 4540 1704) 11. T0603721529 (Anvil Iron Inc) 12. T0603700065 (Coast Foundry & MFG) 13. T0603704669 (GAF Corp) 14. T0603705066 (Alhambra City Yard) 15. T0603700063 (Mobil) 17. T0603746885 (Ray Jackson Tire Center Former) 18. T0603701587 (Don-A-Vee) 19. T0603700104 (FMD Barley Flats) 20. T0603704895 (Vita-Part Citrus Products) 22. T0603700287 (City of Lancaster) 23. T060370015 (Cynthia E Coleman City of Compton Redevelopment Ag 24. T0603702698 (GATX Terminals Corp)	gency)
25. T0603702960 (Imperial Paving Co. Inc) 26. T0603700031 (Los Angeles Die Mold)	
27. T0603704641 (Mobil No 11-MAF) 28. T0603700094 (Monterey Meat Co.) 29. T0603700212 (Prestoh Weed Control) 30. T0603703754 (Service Plating Company Inc.)	
30. T0603702754 (Service Plating Company Inc) 31. T0603705259 (Sopp Chevrolet) 32. T0603700202 (USDA Forest Service) 33. T0603700204 (USDA Forest Service, Oak Grove)	
34. T0603704650 (East Los Angeles Sheriff St) 35. T0603702972 (Hacienda Golf Club) 36. T0603702892 (Oshmans Sporting Goods)	

- 37. T0603704023 (Ralphs Grocery Co)
- 38. T0603749296 (Budget Car and Truck Rental)
- 39. T0603705243 (Hongs Service)
- 40. T0603705160 (LA Co Fire Station No.14)
- 41. T0603713477 (LA County Fire Dept. Fire Station No.183)
- 42. T0603728923 (LA County Fire Dept. Fire Station No.184)
- 43. T0603700066 (Mobil)
- 44. T0603703771 (Paramount Ready Mix)
- 45. T0603792931 (Transportation Vehicle Storage Yard City of Hawaiian Gardens)
- 46. T0603705158 (Chester Washington Golf Course)
- 47. T0603704467 (Compton Community Development)
- 48. T0603795150 (LA CO Sheriff Lancaster Station)
- 49. T0603799956 (LA County Dept of Public Works RMD 536)
- 50. T0603764213 (LA County Sheriff Norwalk Station)
- 51. T0603767123 (LA County Sheriff Lakewood Station)
- 52. T0603704562 (Mobil #11-MR3)
- 53. T10000001879 (Oscars Auto Service)
- 54. T0603705444 (South Bay Plating)
- 55. T0603702780 (Temple City Carwash)
- 56. T0603703638 (Transportation Dept Facility Alhambra School Transportation)
- 57. T0603700012 (Aircraft Hydroforming)

Executive Summary

The Draft version of this report was submitted on October 08, 2010, with a request for follow-up meetings and input from Los Angeles County, Local Implementing Agency (LIA) into the "Next Steps for Agency" column of the case cleanup status spreadsheet.

Los Angeles County LIA met with USEPA Region 9 and its contractor, Tetra Tech, Inc., on May 3, 2011, and August 4, 2011 to update the local database, Hazardous Management System (HMS), and GeoTracker, and to discuss the draft report and the lead agency's next steps for each case. The meeting was conducted with Mr. Manuel Regalado at Los Angeles County LIA office. The agency acknowledged several challenges with these cases. A few of the challenges mentioned by Los Angeles County LIA and conclusions from the meeting are:

- The agency primarily utilizes its own local database, HMS, to track its LUST cases.
 The HMS has comprehensive case information but it cannot be uploaded into GeoTracker.
- Majority of the 57 cases reviewed, were initially "Unable to determine due to insufficient information in GeoTracker" (53 cases). After meeting with the agency, these cases are as follows:
 - > 9 cases were closed, with dates ranging from closures in 1986 through 2009
 - ➤ 2 cases appear near completion within 1-year
 - ➤ 6 cases appear to be on track, with 4 re-opened cases (new ages ranging from 9-13 years).
 - ➤ 15 cases appear to be stuck, with either recalcitrant/unresponsive RP or agency needing to review case files to determine the current statuses of the cases
 - ➤ 7 cases were transferred to "Los Angeles Regional Water Quality Control Board" (LA-RWQCB) as the lead agency
 - ➤ 4 cases were deleted in GeoTracker because 2 cases were duplicate entries and 2 cases were not LUST sites (one was a stockpile data and one was an industrial waste site)
 - ➤ 10 cases remained unable to determine due to:
 - o missing case files/reports,
 - o inconsistent data information between HMS and GeoTracker,
 - o unclear case location either co-locate ("tangled") with other sites or possible duplicate entries
- One case appears close to completion was transferred to LA–RWQCB
- One case appears near completion within 1-year has been closed
- On case appears to be stuck now appears to be on track
- One case that appears not a Federal UST case was confirmed to be true

Los Angeles County – Local Implementing Agency (LIA)

Apparent Case Status - Initial Review and After Discussion with Agency

TOTAL NUMBER OF CASES REVIEWED = 57

NUMBER OF ACTIVE LUST CASE ON JUNE 1, 2010 = 361 CASES

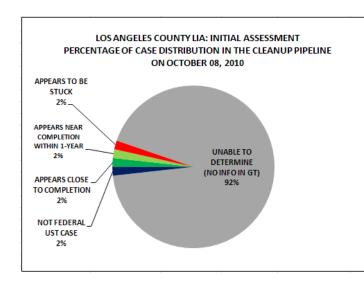
DRAFT REVIEW REPORT PREPARED AND SENT TO AGENCY ON OCTOBER 08, 2010

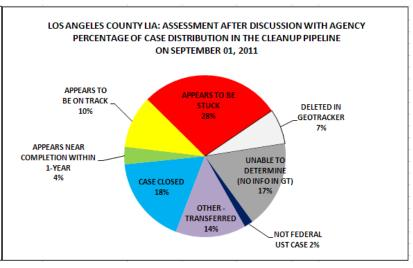
HAD MEETINGS WITH THE AGENCY TO DISCUSS CASES REVIEWED ON MAY 03 AND AUGUST 04, 2011

APPARENT STATUS OF CASES REVIEWED - INITIAL REVIEW AND AFTER MEETING TO DISCUSS CASES

Apparent Case Status	Initial Assessment Number of Cases (10-08-2010)	Post Meetings Assessment Number of Cases (05-03 and 08-04-2011)
CASE CLOSED	0	10
Appears close to completion	1	0
Appears near completion within 1-year	1	2
Appears to be on track	0	6
Appears NOT to be on track	0	0
Appears to be stuck	1	16
Unable to determine (Insufficient information in GeoTracker)	53	10
NOT A FEDERAL UST CASE	1	1
OTHERS – Transferred to other agencies	0	8

NOTE: After discussion with the agency, 4 cases were deleted in GeoTracker: 2 cases due to duplicates and 2 cases because they were not cases (industrial waste and stockpile)





ESTIMATED STATUS IN THE CLEANUP PIPELINE?	CHANGE IN STATUS IN (BASED ON MEET ON MAY 3 ANL	ICASE LEAD AGENCY: LOS ANGELES COUNTY - LOCAL	GLOBAL ID	САЅЕ WORKER	PRIMARY COC (In Geotrach	APPARENT TYPE OF RP	RELEASE DATE	DISCUSSION NOTES FROM MEETINGS (05-03-2011 AND 08-04-2011)	NEXT STEP FOR AGENCY	
Appears close to completion	TRANSFERRED TO LA-RWQCB (03/30/2011)	UNOCAL CORP SS 6177	<u>T0603778285</u>	Rani lyer	Gasoline	Z - Major Oil Company	8/22/1994	TRANSFERRED TO LA-RWQCB (03/30/2011)	TRANSFERRED TO LA-RWQCB (03/30/2011)	
Appears near completion within 1- year	CLOSED (04/24/1990)	LANCASTER MOVING AND STORAGE	T0603700253	Manuel R. Regalado	Gasoline	O - Other (Individual, Homes etc)	10/23/1989	CLOSED (04/24/1990)	CLOSED (04/24/1990)	
Appears to be stuck	Appears to be on track	CHEVRON #9-4784	T0603704839	John Awujo	Gasoline	Z - Major Oil Company	4/10/1985	8/4: - File reviewed on 4/7/08 - Updated entries in GeoTracker: Leak Discovery, Stopped and Reported on 8/14/1987 - On-going GWM (last report on 6/9/2011)	Continue remediation until low-risk criteria is met	
Unable to determine (Insufficient information in GeoTracker)	Unable to determine (Insufficient information in GeoTracker)	FLOW-KEM PRODUCTS	<u>T0603704739</u>	John Awujo	Other	I - Industry (Railroad, Steel etc)	4/10/1985	8/4: - Missing file/report; need to find file/report - Maybe closed (6/21/1991); need to confirm	Update missing GT information (data, report, unassigned caseworker etc.)	
Unable to determine (Insufficient information in GeoTracker)	Appears to be stuck	PROPOSED 7-11 SOUTHLAND CORP SS	T0603700041	John Awujo	Other	U - Unknown	7/19/1985	8/4: - Agency has case files; need to review to determine case status - Case worker changed to "Kattya Batres Rinze" (#003780-003907)	Update missing GT information (data, report, unassigned caseworker etc.)	
Unable to determine (Insufficient information in Gratier Certermine)	CLOSED (08/17/1999)	UNION OIL COMPANY/UNOCAL STATION	T0603702728	John Awujo	Gasoline	Z - Major Oil Company	5/1/1985	CLOSED (08/17/1999)	CLOSED (08/17/1999)	
(Insufficient information in	CLOSED (11/13/1986)	CYPRESS FEE PIT	<u>T0603700040</u>	John Awujo	Multiple	Z - Major Oil Company	3/26/1986	CLOSED (11/13/1986)	CLOSED (11/13/1986)	
Unable to determine (Insufficient information in GeoTracker)	Unable to determine (Insufficient information in GeoTracker)	DOWNEY FIRST NATIONAL BANK	<u>T0603703628</u>	John Awujo	Solvent	S - Small Private Business	1/2/1986	8/4: - Missing file/report; need to find file/report - Check with LA-RWQCB for files	Update missing GT information (data, report, unassigned caseworker etc.)	

ESTIMATED STATUS IN THE CLEANUP PIPELINE?	CHANGE IN STATUS IN THE CLEANUP PIPELINE ON MAY 3 AND AUGUST 4, 2011	ICASE LEAD AGENCY: LOS ANGELES COUNTY - LOCAL	GLOBAL ID	CASEWORKER	PRIIVIARY COC (In Geottean	APPARENT TYPE OF RP	RELEASE DATE	DISCUSSION NOTES FROM MEETINGS (05-03-2011 AND 08-04-2011)	NEXT STEP FOR AGENCY	
(Insufficient information in	Appears to be stuck	LA CO FIRE #116	<u>T0603704959</u>	John Awujo	Gasoline	G - Government Entity (include School, Hospital, Utility)	9/2/1986	8/4: - File reviewed in 1994 - Need to follow-up with RP to define the extend of contamination	Push for new/additional remedial investigation (RI)/risk assessment	
(Insufficient information in	Appears near completion within 1-year	SHELL # 204-4540-1704	<u>T0603704671</u>	Alberto Grajeda	Gasoline	Z - Major Oil Company	5/1/1986	8/4: - Site assessment in 1996 - Agency indicated need to send NFA in 1996; will follow-up to complete case	Complete closure process in 1-year (includes well decommission)	
Unable to determine (Insufficient information in GeoTracker)	Appears to be stuck	ANVIL IRON INC.	T0603721529	Phillip Gharibians- Tabrizi	Gasoline	I - Industry (Railroad, Steel etc)	9/16/1987	8/4: - Agency sent a letter on 5/22/2008 to further define extent of contamination; no reply from RP - Will contact the RP again - Case worker changed to "Kattya Batres Rinze"	Push for new/additional remedial investigation (RI)/risk assessment	
Unable to determine (Insufficient information in GeoTracker)	Unable to determine (Insufficient information in GeoTracker)	COAST FOUNDRY & MANUFACTURING	<u>T0603700065</u>	John Awujo	Other	I - Industry (Railroad, Steel etc)	9/1/1987	8/4: - Agency need to investigate case status	Update missing GT information (data, report, unassigned caseworker etc.)	
Unable to determine (Insufficient information in GeoTracker)	TRANSFERRED TO LA-RWQCB (07/11/1998)	GAF CORPORATION	<u>T0603704569</u>	John Awujo	Other	U - Unknown	3/2/1987	TRANSFERRED TO LA-RWQCB (07/11/1998)	TRANSFERRED TO LA-RWQCB (07/11/1998)	
Unable to determine (Insufficient information in GeoTracker)	Appears to be on track	ALHAMBRA CITY YARD	T0603705066	John Awujo	Gasoline	G - Government Entity (include School, Hospital, Utility)	11/4/1988 6/14/1998	8/4: - Changed leak discovered, stopped and reported to 6/14/1998 - New age of case is 13-years - In 2011, agency requested RP to submit workplan - Case worker changed to "Kattya Batres Rinze" (#011654-011708)	Push for new/additional remedial investigation (RI)/risk assessment	
Unable to determine (Insufficient information in GeoTracker)	TRANSFERRED TO LA-RWQCB (SOLVENT) (07/28/1986)	GENERAL DYNAMICS	T0603703561	None assigned	Solvent	S - Small Private Business	3/1/1988	8/4: - UST portion of the case closed in 1994 (closed by LA-RWQCB) - Transfer case back to LA-RWQCB	TRANSFERRED TO LA-RWQCB (SOLVENT) (07/28/1986)	

ESTIMATED STATUS IN THE CLEANUP PIPEUNE?	CHANGE IN STATUS IN THE CLEANUP PIPELINE ON MAY 3 AND AUGUST 4, 2011	ICASE LEAD AGENCY: LOS ANGELES COUNTY - LOCAL	GLOBAL ID	САЅЕ WORKER	PRIMARY COC (In Geotran)	APPARENT TYPE OF RP	RELEASE DATE	DISCUSSION NOTES FROM MEETINGS (05-03-2011 AND 08-04-2011)	NEXT STEP FOR AGENCY	
Unable to determine (Insufficient information in GeoTracker)	Unable to determine (Insufficient information in GeoTracker)	MOBIL	T0603700063	John Awujo	Gasoline	Z - Major Oil Company	5/6/1988	8/4: - Agency will get the case files and determine the case status - In GeoTracker, has a case Chevron #9-4106 at 5000 Parkway Calabasas (CLOSED)	Update missing GT information (data, report, unassigned caseworker etc.)	
Unable to determine (Insufficient information in GeoTracker)	Appears to be stuck	RAY JACKSON TIRE CENTER (FORMER)	T0603746885	Rani Iyer	Multiple	S - Small Private Business	10/12/1988	8/4: - Agency reviewed the Site Assessment Report on 09/06/06 - Need to follow-up on the 2006 Site Assessment Report - Agency will issue letter	Push for new/additional remedial investigation (RI)/risk assessment	
Unable to determine (Insufficient information in GeoTracker)	Unable to determine (Insufficient information in GeoTracker)	DON-A-VEE	<u>T0603701587</u>	John Awujo	Other	S - Small Private Business	1/30/1989	8/4: Agency need to review case files to determine case status - Address does not line up - Note cases: (1) 9833 Alondra (RO1741), and (2)1739 Bellflower Blvd (RO5634)	Update missing GT information (data, report, unassigned caseworker etc.)	
Unable to determine (Insufficient information in GeoTracker)	Unable to determine (Insufficient information in GeoTracker)	FMD BARLEY FLATS	<u>T0603700104</u>	John Awujo	Gasoline	G - Government Entity (include School, Hospital, Utility)		5/3: - There are 2 similar cases; agency will verify if any duplicates - Appears might be closed	Update missing GT information (data, report, unassigned caseworker etc.)	
Unable to determine (Insufficient information in GeoTracker)	Unable to determine (Insufficient information in GeoTracker)	TEXACO	<u>T0603704685</u>	Alberto Grajeda	Multiple	Z - Major Oil Company	3/21/1989	5/3: - Agency will research file to determine case status - Site appears to have 2 separate cases; another case in GeoTracker (T0603740057) under "Shell Oil" - Need to determine the connection between Shell and Texaco cases listed in local database at the same location	Update missing GT information (data, report, unassigned caseworker etc.)	
Unable to determine (Insufficient information in GeoTracker)	CLOSED (08/16/1989)	VITA-PART CITRUS PRODUCTS	T0603704895	John Awujo	Diesel	S - Small Private Business	3/17/1989	CLOSED (08/16/1989)	CLOSED (08/16/1989)	

ESTIMATED STATUS IN THE CLEANUP PIPELINE?	CHANGE IN STATUS IN THE CLEANUP PIPELINE ON MAY 3 AND AUGUST 4, 2011	(CASE LEAD AGENCY: LOS ANGELES COUNTY - LOCAL	GLOBAL ID	CASEWORKER	PRIMARY COC (In Geotrach	APPARENT TYPE OF RP	RELEASE DATE	DISCUSSION NOTES FROM MEETINGS (05-03-2011 AND 08-04-2011)	NEXT STEP FOR AGENCY	
Unable to determine (Insufficient information in GeoTracker)	CASE DELETED - DUPLICATE	CITY OF LANCASTER	T0603700287	Manuel R. Regalado	Unknown	G - Government Entity (include School, Hospital, Utility)	9/25/1990	5/3 - GeoTracker has another closed (5/6/1993) site at this location (T0603700268)	CASE DELETED - DUPLICATE	
Unable to determine (Insufficient information in GeoTracker)	CLOSED (04/22/1992)	CYNTHIA E COLEMAN-PROPERTY CITY OF COMPTON REDEVELOPMENT AGENCY	<u>T0603700115</u>	John Awujo	Gasoline	G - Government Entity (include School, Hospital, Utility)	7/24/1990	CLOSED (04/22/1992)	CLOSED (04/22/1992)	
Unable to determine (Insufficient information in GeoTracker)	TRANSFERRED TO LA-RWQCB (05/03/2011)	GATX TERMINALS CORP	<u>T0603702698</u>	John Awujo	Multiple	I - Industry (Railroad, Steel etc)	10/29/1990	TRANSFERRED TO LA-RWQCB (05/03/2011)	TRANSFERRED TO LA-RWQCB (05/03/2011)	
Unable to determine (Insufficient information in GeoTracker)	Appears to be on track	IMPERIAL PAVING CO. INC.	<u>T0603702960</u>	John Awujo	Gasoline	S - Small Private Business	8/2/1990 7/25/2001	5/3: - Case re-opened letter on 7/25/2001 - New age of case is 10-years - On 8/22/2009, vapor extraction test - Agency will follow-up with RP	Push for new/additional remedial investigation (RI)/risk assessment	
Unable to determine (Insufficient information in GeoTracker)	TRANSFERRED TO LA-RWQCB (01/25/1995)	LOS ANGELES DIE MOLD	T0603700031	John Awujo	Multiple	S - Small Private Business	3/12/1990	TRANSFERRED TO LA-RWQCB (01/25/1995)	TRANSFERRED TO LA-RWQCB (01/25/1995)	
Unable to determine (Insufficient information in GeoTracker)	TRANSFERRED TO LA-RWQCB (10/14/2010)	MOBIL #11-MAF	<u>T0603704641</u>	John Awujo	Gasoline	Z - Major Oil Company	9/18/1990	TRANSFERRED TO LA-RWQCB (10/14/2010) - Case files uploaded into GeoTracker	TRANSFERRED TO LA-RWQCB (10/14/2010)	

ESTIMATED STATUS IN THE CLEANUP PIPELINE?	CHANGE IN STATUS IN THE CLEANUP PIPELINE ON MAY 3 AND AUGUST 4, 2011	ICASE LEAD AGENCY: LOS ANGELES COUNTY - LOCAL	GLOBAL ID	CASEWORKER	PRIMARY COC (In GeoTrack.	APPARENT TYPE OF RP	RELEASE DATE	DISCUSSION NOTES FROM MEETINGS (05-03-2011 AND 08-04-2011)	NEXT STEP FOR AGENCY	
(Insufficient information in GeoTracker)	CASE DELETED - DUPLICATE	MONTEREY MEAT CO.	T0603700094	John Awujo	Gasoline	S - Small Private Business	11/19/1990	CASE DELETED 5/3 - GeoTracker has another closed (1993) site at 700 Monterey Pass Road (T0603703294)	CASE DELETED - DUPLICATE	
Unable to determine (Insufficient information in GeoTracker)	Appears to be stuck	PRESTOH WEED CONTROL	T0603700212	John Awujo	Other	I - Industry (Railroad, Steel etc)	11/27/1989	5/3: - Could not find case in local database; might be Union Pacific at 12300 Whittier Blvd (sumps - not UST regulated) - Last entry into local database in 1996; agency requested RP for information, but no response	Ensure RP compliance (includes identify RP, enforcement, EAR account etc.)	
Unable to determine (Insufficient information in GeoTracker)	TRANSFERRED TO LA-RWQCB (06/01/1995)	SERVICE PLATING COMPANY INC	<u>T0603702754</u>	John Awujo	Other	I - Industry (Railroad, Steel etc)	5/3/1990	TRANSFERRED TO LA-RWQCB (06/01/1995) when LOP program ended	TRANSFERRED TO LA-RWQCB (06/01/1995)	
Unable to determine (Insufficient information in GeoTracker)	Unable to determine (Insufficient information in GeoTracker)	SOPP CHEVROLET	<u>T0603705259</u>	Phillip Gharibians- Tabrizi	Gasoline	S - Small Private Business	9/13/1990	5/3: - Agency will research file to determine case status	Update missing GT information (data, report, unassigned caseworker etc.)	
Unable to determine (Insufficient information in GeoTracker)	Unable to determine (Insufficient information in GeoTracker)	USDA FOREST SERVICE - Duplicate?	<u>T0603700202</u>	John Awujo	Gasoline	G - Government Entity (include School, Hospital, Utility)	8/28/1990	5/3: - Agency will research file to determine case status (duplicate?)	Update missing GT information (data, report, unassigned caseworker etc.)	
Unable to determine (Insufficient information in GeoTracker)	Unable to determine (Insufficient information in GeoTracker)	USDA FOREST SERVICE, OAK GROVE - Duplicate?	<u>T0603700204</u>	John Awujo	Gasoline	G - Government Entity (include School, Hospital, Utility)	8/4/1990	5/3: - Agency will research file to determine case status (duplicate?) - Appears to be closed and returned to City of Pasadena when took over the UST program in 90s	Update missing GT information (data, report, unassigned caseworker etc.)	
Unable to determine (Insufficient information in GeoTracker)	Appears to be stuck	EAST LOS ANGELES SHERIFF ST.	T0603704650	John Awujo	Gasoline	G - Government Entity (include School, Hospital, Utility)	1/16/1991	5/3: - Agency added RP information in GeoTracker - RP is unwilling to do the work - Agency will follow-up with the RP	Ensure RP compliance (includes identify RP, enforcement, EAR account etc.)	

ESTIMATED STATUS IN THE CLEANUP PIPELINE?	CHANGE IN STATUS IN (BASED ON MEET ON MAY 3 ANL	ICASE LEAD AGENCY: LOS ANGELES COUNTY - LOCAL	GLOBAL ID	CASEWORKER	PRIMARY COC (In Geotrach	APPARENT TYPE OF RP	RELEASE DATE	DISCUSSION NOTES FROM MEETINGS	NEXT STEP FOR AGENCY	
(Insufficient information in GeoTracker)	CLOSED (11/17/1992) AND TRANSFERRED TO LA-RWQCB	HACIENDA GOLF CLUB	<u>T0603702972</u>	John Awujo	Gasoline	S - Small Private Business	8/27/1991	CLOSED (11/17/1992) AND TRANSFERRED TO LA-RWQCB (01/11/2007)	CLOSED (11/17/1992) AND TRANSFERRED TO LA-RWQCB	
Unable to determine (Insufficient information in GeoTracker)	CASE DELETED	OSHMAN'S SPORTING GOODS (UNITED SPORTING GOODS)	T0603702892	Iheanacho Ofo	Multiple	S - Small Private Business	8/28/1991	CASE DELETED - NOT A CASE 5/3 - Not a case; detection in stockpile	CASE DELETED	
Unable to determine (Insufficient information in GeoTracker)	Appears to be on track	RALPHS GROCERY COMPANY	T0603704023	John Awujo	Gasoline	S - Small Private Business	8/28/1991 2001	5/3: - Case was re-opened in 2001 and has monitoring - New age of case is 10-years - Initially closed on Jan 1995 by LOP	Update missing GT information (data, report, unassigned caseworker etc.)	
Unable to determine (Insufficient information in GeoTracker)	Appears to be on track	BUDGET CAR AND TRUCK RENTAL (FORMER HERTZ RENTAL)	<u>T0603749296</u>	Rani lyer	Gasoline	S - Small Private Business	1/14/1992	5/3: - Workplan submitted in 2009 - Agency will review the workplan and follow-up with RP	Push for new/additional remedial investigation (RI)/risk assessment	
Unable to determine (Insufficient information in GeoTracker)	Appears to be stuck	HONGS SERVICE	T0603705243	Alberto Grajeda	Other	U - Unknown	3/5/1992	5/3: - Abandoned site - Unresponsive RP	Ensure RP compliance (includes identify RP, enforcement, EAR account etc.)	
Unable to determine (Insufficient information in GeoTracker)	Appears to be stuck	LA CO FIRE STATION #14	T0603705160	John Awujo	Diesel	G - Government Entity (include School, Hospital, Utility)		5/3: - Agency requested in 2002 for additional workplan to fully define the extent of contamination - Unresponsive RP	Ensure RP compliance (includes identify RP, enforcement, EAR account etc.)	
Unable to determine (Insufficient information in GeoTracker)	Appears to be stuck	LA COUNTY FIRE DEPT. FIRE STATION #183	T0603713477	Manuel R. Regalado	Gasoline	G - Government Entity (include School, Hospital, Utility)	11/1/1992	5/3: - Agency will send follow-up letter to RP	Ensure RP compliance (includes identify RP, enforcement, EAR account etc.)	

ESTIMATED STATUS IN THE CLEANUP PIPELINE?	CHANGE IN STATUS IN THE CLEANUP PIPELINE ON MAY 3 AND AUGUST 4, 2011	ICASE LEAD AGENCY: LOS ANGELES COUNTY - LOCAL	GLOBAL ID	CASEWORKER	PRIMARY COC (In Geotracia	APPARENT TYPE OF RP	RELEASE DATE	DISCUSSION NOTES FROM MEETINGS (05-03-2011 AND 08-04-2011)	NEXT STEP FOR AGENCY	
Unable to determine (Insufficient information in GeoTracker)	Appears to be stuck	LA COUNTY FIRE DEPT. FIRE STATION #184	T0603728923	Manuel R. Regalado	Gasoline	G - Government Entity (include School, Hospital, Utility)	11/1/1992	5/3: - Agency will send follow-up letter to RP - Case is inactive	Ensure RP compliance (includes identify RP, enforcement, EAR account etc.)	
Unable to determine (Insufficient information in GeoTracker)	CLOSED (03/23/2009)	MOBIL	<u>T0603700066</u>	John Awujo	Gasoline	Z - Major Oil Company	1/20/1992	CLOSED (03/23/2009)	CLOSED (03/23/2009)	
Unable to determine (Insufficient information in GeoTracker)	TRANSFERRED TO LA-RWQCB (03/07/2011)	PARAMOUNT READY MIX	<u>T0603703771</u>	John Awujo	Diesel	S - Small Private Business	4/30/1992	TRANSFERRED TO LA-RWQCB (03/07/2011)	TRANSFERRED TO LA-RWQCB (03/07/2011)	
Unable to determine (Insufficient information in GeoTracker)	Appears to be stuck	VEH. STOR. YARD CITY OF HAWAIIAN GARDENS	T0603792931	John Awujo	Gasoline	G - Government Entity (include School, Hospital, Utility)	5/21/1992	5/3: - Case status shows "Open - Remediation (5/21/1992)" - Agency will research files to determine closure	Push for additional/alternate remediation ineffective)	
Unable to determine (Insufficient information in GeoTracker)	CLOSED (01/09/1995)	CHESTER WASHINGTON GOLF COURSE	<u>T0603705158</u>	John Awujo	Gasoline	G - Government Entity (include School, Hospital, Utility)	1/25/1993	CLOSED (01/09/1995)	CLOSED (01/09/1995)	
Unable to determine (Insufficient information in GeoTracker)	Appears near completion within 1-year	COMPTON COMMUNITY DEVELOPMENT	<u>T0603704467</u>	John Awujo	Gasoline	S - Small Private Business	11/8/1993	5/3: - Likely completed (closed) in 1-year	Complete closure process in 1-year (includes well decommission)	
Unable to determine (Insufficient information in GeoTracker)	Appears to be stuck	LA CO SHERIFF LANCASTER STATION	<u>T0603795150</u>	John Awujo		G - Government Entity (include School, Hospital, Utility)	7/22/1993	5/3: - Agency sent a letter in 2008 - Unresponsive RP - Agency will send another follow-up letter to RP	Ensure RP compliance (includes identify RP, enforcement, EAR account etc.)	

ESTIMATED STATUS IN THE CLEANUP PIPELINE?	CHANGE IN STATUS IN THE CLEANUP PIPELINE ON MAY 3 AND AUGUST 4, 2011	(CASE LEAD AGENCY: LOS ANGELES COUNTY - LOCAL	GI DEAL ID	CASEWORKER	PRIMARY COC (In Geotrack	APPARENT TYPE OF RP	RELEASE DATE	DISCUSSION NOTES FROM MEETINGS (DS-03-2011 AND 08-04-2011)	MEXT STEP FOR AGENCY	
Unable to determine (Insufficient information in GeoTracker)	Appears to be on track	LA COUNTY DEPARTMENT OF PUBLIC WORKS RMD 536	<u>T0603799956</u>	Manuel R. Regalado	Gasoline	G - Government Entity (include School, Hospital, Utility)		5/3: - Agency sent a workplan approval letter on 12/20/2010 - Agency updated statuses in GeoTracker	Push for new/additional remedial investigation (RI)/risk assessment	
Unable to determine (Insufficient information in GeoTracker)	Appears to be stuck	LA COUNTY SHERIFF NORWALK STATION	T0603764213	John Awujo	Gasoline	G - Government Entity (include School, Hospital, Utility)	4/1/1993	5/3: - Agency will send a letter to RP	Ensure RP compliance (includes identify RP, enforcement, EAR account etc.)	
Unable to determine (Insufficient information in GeoTracker)	Appears to be stuck	LA COUNTY SHERIFF- LAKEWOOD STATION	T0603767123	John Awujo	Gasoline	G - Government Entity (include School, Hospital, Utility)	11/4/1988	5/3: - Recalcitrant RP - Agency will send another letter to RP - LA County has another UST work at this location	Ensure RP compliance (includes identify RP, enforcement, EAR account etc.)	
Unable to determine (Insufficient information in GeoTracker)	CLOSED (04/24/2008)	MOBIL #11-MR3	<u>T0603704562</u>	John Awujo	Gasoline	Z - Major Oil Company	12/16/1993	CLOSED (04/24/2008)	CLOSED (04/24/2008)	
Unable to determine (Insufficient information in GeoTracker)	Appears to be stuck	Oscars Auto Service	<u>T10000001879</u>	Alberto Grajeda	Multiple	U - Unknown	3/4/1994	5/3: - Agency sent a letter in 2009 requesting for site assessment - Recalcitrant RP - Agency updated activities in GeoTracker	Ensure RP compliance (includes identify RP, enforcement, EAR account etc.)	
Unable to determine (Insufficient information in GeoTracker)	CASE DELETED	SOUTH BAY PLATING	T0603705444	Rani Iyer	Diesel	I - Industry (Railroad, Steel etc)	4/25/1995	CASE DELETED - Industrial waste site	CASE DELETED	
Unable to determine (Insufficient information in GeoTracker)	CLOSED (06/21/2000)	TEMPLE CITY CARWASH	<u>T0603702780</u>	John Awujo	Gasoline	S - Small Private Business	3/14/1995	CLOSED (06/21/2000)	CLOSED (06/21/2000)	

ESTIMATED STATUS IN THE CLEANUP PIPELINE?	CHANGE IN STATUS IN THE CLEANUP PIPELINE ON MAY 3 AND AUGUST 4, 2011	(CASE LEAD AGENCY: LOS ANGELES COUNTY - LOS ANGELES	70603703638 T0603703638	CASEWORKER	PRIMARY COC (In Geotrace	G - Government Entity (include School, Hospital, Utility)	RELEASE DATE	in 2006 - New age of case is	/2002 and approved workplan	Push for new/addit investigation (RI)/r		
NOT FEDERAL UST CASE	NOT A FEDERAL UST SITE	AIRCRAFT HYDROFORMING	<u>T0603700012</u>	Manuel R. Regalado	Gasoline	I - Industry (Railroad, Steel etc)	11/26/1985	i	ERAL UST SITE acker to "Cleanup Program Site"	NOT A FEDER	RAL UST SITE	

Attachment 1

Draft Report (October 08, 2010)
Review of Leaking Underground Storage Tank (LUST) Cases
(Not in Cleanup Fund and Open Over 15 Years)

The contents of this attachment are provided in electronic format only

Draft

October 08, 2010

Review of Leaking Underground Storage Tank (LUST) Cases (Not in Cleanup Fund and Open Over 15 Years)

Los Angeles County – Local Implementing Agency (LIA) Cases

Prepared as in-kind task as part of
Cooperative Agreement LS-96934701-1
between
USEPA Region 9
and the
California State Water Resources Control Board

CONTENTS

Secti	on	Page
Case	Review Analysis	1
Case	Review Summary Table	3
Case	Location Map	7
Case	Review Power Point Slides – Site List	
1.	T0603778285 (Unocal Corp SS 6177)	9
2.	T0603700253 (Lancaster Moving and Storage)	11
3.	T0603704839 (Chevron No. 9-4784)	13
4.	T0603704739 (Flow-KEM Products)	15
5.	T0603700041 (Proposed 7-11)	17
6.	T0603702728 (Union Oil Co - Unocal Station)	19
7.	T0603700040 (Cypress Feet Pit)	21
8.	T0603703628 (Downey First National Bank)	23
9.	T0603704959 (LA Co Fire No. 116)	25
10.	T0603704671 (Shell No 204 4540 1704)	27
11.	T0603721529 (Anvil Iron Inc)	29
12.	T0603700065 (Coast Foundry & MFG)	31
13.	T0603704569 (GAF Corp)	33
14.	T0603705066 (Alhambra City Yard)	35
15.	T0603703561 (General Dynamics)	37
16.	T0603700063 (Mobil)	39
17.	T0603746885 (Ray Jackson Tire Center Former)	41
18.	T0603701587 (Don-A-Vee)	43
19.	T0603700104 (FMD Barley Flats)	45
20.	T0603704685 (Texaco)	47
21.	T0603704895 (Vita-Part Citrus Products)	49
22.	T0603700287 (City of Lancaster)	51
23.	T0603700115 (Cynthia E Coleman Property)	53
24.	T0603702698 (GATX Terminals Corp)	55
25.	T0603702960 (Imperial Paving Co. Inc)	57
26.	T0603700031 (Los Angeles Die Mold)	59
27.	T0603704641 (Mobil No 11-MAF)	61
28.	T0603700094 (Monterey Meat Co.)	63

CONTENTS

(Continued)

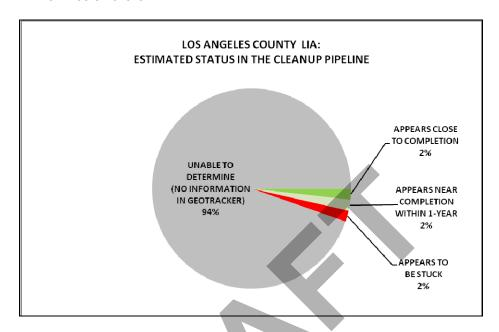
Sectio	on	Page
29.	T0603700212 (Prestoh Weed Control)	65
30.	T0603702754 (Service Plating Company Inc)	67
31.	T0603705259 (Sopp Chevrolet)	69
32.	T0603700202 (USDA Forest Service)	71
33.	T0603700204 (USDA Forest Service, Oak Grove)	73
34.	T0603704650 (East Los Angeles Sheriff St)	75
35.	T0603702972 (Hacienda Golf Club)	77
36.	T0603702892 (Oshmans Sporting Goods)	79
37.	T0603704023 (Ralphs Grocery Co)	81
38.	T0603749296 (Budget Car and Truck Rental)	83
39.	T0603705243 (Hongs Service)	85
40.	T0603705160 (LA Co Fire Station No.14)	87
41.	T0603713477 (LA County Fire Dept. Fire Station No.183)	89
42.	T0603728923 (LA County Fire Dept. Fire Station No.184)	91
43.	T0603700066 (Mobil)	93
44.	T0603703771 (Paramount Ready Mix)	95
45.	T0603792931 (Transportation Vehicle Storage Yard)	97
46.	T0603705158 (Chester Washington Golf Course)	99
47.	T0603704467 (Compton Community Development)	101
48.	T0603795150 (LA CO Sheriff Lancaster Station)	103
49.	T0603799956 (LA County Dept of Public Works RMD 536)	105
50.	T0603764213 (LA County Sheriff Norwalk Station)	107
51.	T0603767123 (LA County Sheriff – Lakewood Station)	109
52.	T0603704562 (Mobil #11-MR3)	111
53.	T10000001879 (Oscars Auto Service)	113
54.	T0603705444 (South Bay Plating)	115
55.	T0603702780 (Temple City Carwash)	117
56.	T0603703638 (Transportation Dept Facility)	119
57.	T0603700012 (Aircraft Hydroforming) – Not Federal UST	121

LOS ANGELES COUNTY LOCAL IMPLEMENTING AGENCY (LIA) OPEN LEAKING UST: NOT IN CLEAN-UP FUND AND OPEN>15 YEARS (DATA IN GEOTRACKER, OCTOBER 2010)

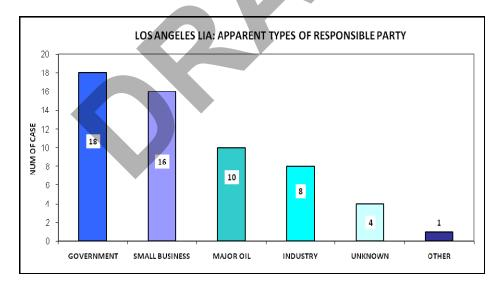
SUMMARY OF CASE REVIEW

TOTAL NUMBER OF CASES REVIEWED = 57 NUMBER OF ACTIVE LUST CASE ON OCTOBER 1, 2010 = 361 CASES

1) APPARENT STATUS OF CASES REVIEWED



2) RESPONSIBLE PARTY TYPES

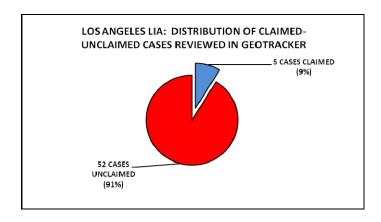


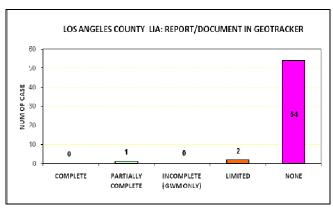
3) APPARENT MAIN BARRIERS (ENVIRONMENTAL AND NON-ENVIRONMENTAL) TO CLOSURE

RANK	ENVIRONMENTAL	NUM OF CASE	% OF CASE REVIEWED
1	OTHER	56	98%
2	INCOMPLETE ASSESSMENT	1	2%

RANK	NON-ENVIRONMENTAL	NUM OF CASE	% OF CASE REVIEWED
1	NO DATA IN GEOTRACKER	53	93%
2	NONE	1	2%
2	OTHER	1	2%
2	NON-RESPONSIVE RP	1	2%
2	UNKNOWN	1	2%

4) DATA IN GEOTRACKER

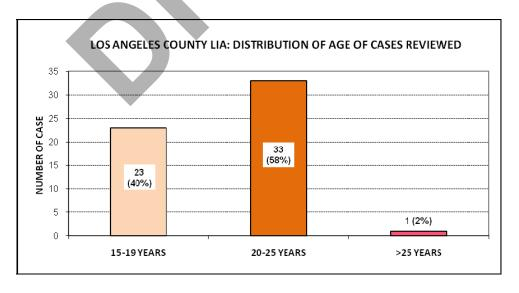




5) CASE ACTIVITIES IN GEOTRACKER



6) AGE OF CASES

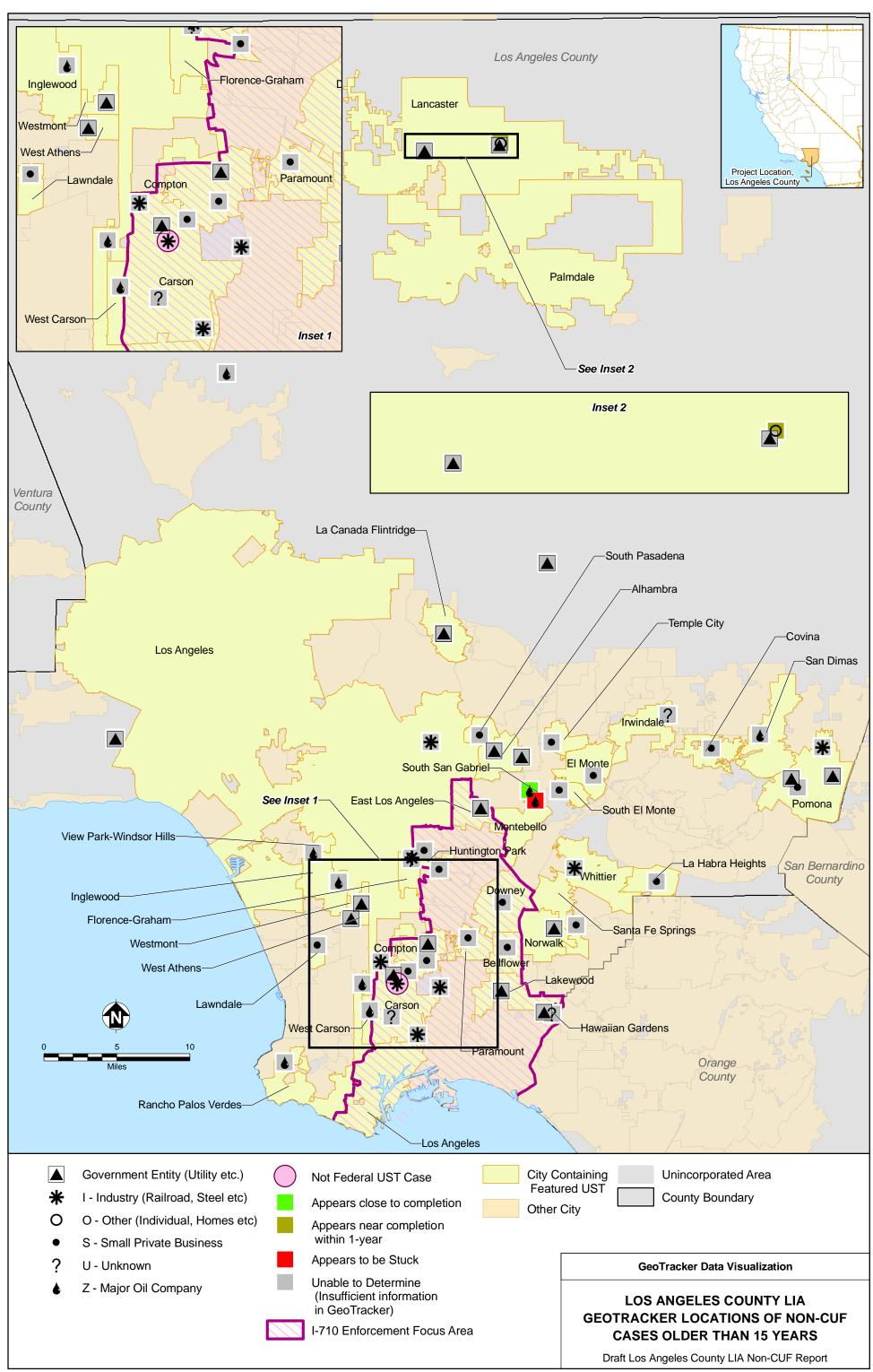


ESTINATED STATUS IN THE CLEANUP PIPELINE?	ICASE LEAD AGENCY: LOS ANGELES COUNTY - LOCA.	The line.	GLOBALID.	LOCAL CASE ID NUMBER	САЅЕМОЯКЕР	CURRENT CASE STATUS	APPARENT PRIMARY ENVIRONMENTALE	regulatory Ag	PRIMARY COC (In Go.	APPARENT TYPE OF RP	DOES SITE APPEARS TO HAVE BEEN.	DOES SITE APPEARS TO HAVE CLIDAR.	USAGE? "WENT PETROLEUM CLAIMED IN GEOTRACIO	GROUNDWATER MONTORING	INVESTIGATION (LAST 5-YEARS)	REMEDIATION (LAST 5-YEARS)	KY 0	iNCE 2004?) ED FOR INC.	DATA IN GEOTRACKER	RELEASE DATE	AGE	NEXT STEP FOR AGENCY	
	UNOCAL CORP SS 6177	SAN GABRIEL	<u>T0603778285</u>	#011060-011054	Rani Iyer	Open - Site Assessment	O - Other	N - None	Gasoline	Z - Major Oil Company	Yes	Unknown	Yes	Yes	Yes	No	No	No P	Partially Complete (Missing some data)	8/22/1994	16		
Appears near completion within 1-year	LANCASTER MOVING AND STORAGE	LANCASTER	<u>T0603700253</u>	6B1900171T	Manuel R. Regalado	Open - Site Assessment	O - Other	ND - No Data in GeoTracker	Gasoline	O - Other (Individual, Homes etc)	Yes	No	No	No	No	No	No	Yes	None	10/23/1989	21		
Appears to be stuck	CHEVRON #9-4784	MONTEBELLO	<u>T0603704839</u>	R-06591 (LA-RWQCB)	John Awujo	Open - Site Assessment	I - Incomplete Assessment	U - Unknown	Gasoline	Z - Major Oil Company	No	Yes	Yes	Yes	Yes	No	No	Yes	Limited	4/10/1985	23		
	FLOW-KEM PRODUCTS	COMPTON	<u>T0603704739</u>	R-06591 (LA-RWQCB)	John Awujo	Open - Inactive	O - Other	ND - No Data in GeoTracker	Other	L - Industry (Railroad, Steel etc)	No	Unknown	No	No	No	No	No	Yes	Limited	4/10/1985	26		
Unable to determine (Insufficient information in GeoTracker)	PROPOSED 7-11	CARSON	<u>T0603700041</u>	#004037	John Awujo	Open - Site Assessment	O - Other	ND - No Data in GeoTracker	Other	U - Unknown	Unknown	No	No	No	No	No	No	Yes	None	7/19/1985	25		
(Insufficient information in	UNION OIL COMPANY/UNOCAL STATION	VALENCIA	<u>T0603702728</u>	I-00696 LA-RWQCB	John Awujo	Open - Site Assessment	O - Other	ND - No Data in GeoTracker	Gasoline	Z - Major Oil Company	No	Yes	No	No	No	No	No	Yes	None	5/1/1985	25		
Unable to determine (Insufficient information in GeoTracker)	CYPRESS FEE PIT	INGLEWOOD	<u>T0603700040</u>	#004031	John Awujo	Open - Site Assessment	O - Other	ND - No Data in GeoTracker	Multiple	Z - Major Oil Company	Yes	No	No	No	No	No	No	Yes	None	3/26/1986	25		
	DOWNEY FIRST NATIONAL BANK	DOWNEY	<u>T0603703628</u>	#010627-010565	John Awujo	Open - Inactive	O - Other	ND - No Data in GeoTracker	Solvent	S - Small Private Business	No	Unknown	No	No	No	No	No	Yes	None	1/2/1986	25		
Unable to determine (Insufficient information in GeoTracker)	LA CO FIRE #116	CARSON	<u>T0603704959</u>	#010812-010774	John Awujo	Open - Site Assessment	O - Other	ND - No Data in GeoTracker	Gasoline	G - Government Entity (include School, Hospital, Utility)	No	Unknown	No	No	No	No	No	Yes	None	9/2/1986	24		
Unable to determine	SHELL # 204-4540- 1704	LOS ANGELES	<u>T0603704671</u>	#005009-005198	Alberto Grajeda	Open - Site Assessment	O - Other	ND - No Data in GeoTracker	Gasoline		No	Yes	No	No	No	No	No	Yes	None	5/1/1986	24		
Unable to determine (Insufficient information in GeoTracker)	ANVIL IRON INC.	CARSON	<u>T0603721529</u>	#005403-005604	Phillip Gharibians- Tabrizi	Open - Site Assessment	O - Other	ND - No Data in GeoTracker	Gasoline	I - Industry (Railroad, Steel etc)	No	Unknown	No	No	No	No	No	Yes	None	9/16/1987	23		
	COAST FOUNDRY & MANUFACTURING	POMONA	<u>T0603700065</u>	#030689-04 (LA-RWQCB)	John Awujo	Open - Site Assessment	O - Other	ND - No Data in GeoTracker	Other	I - Industry (Railroad, Steel etc)	No	Unknown	No	No	No	No	No	Yes	None	9/1/1987	23		
Unable to determine (Insufficient information in GeoTracker)	GAF CORPORATION	IRWINDALE	<u>T0603704569</u>	None	John Awujo	Open - Site Assessment	O - Other	ND - No Data in GeoTracker	Other	U - Unknown	Unknown	Unknown	No	No	No	No	No	Yes	None	3/2/1987	24		
(Insufficient information in	ALHAMBRA CITY YARD	ALHAMBRA	<u>T0603705066</u>	R-11708 (LA-RWQCB)	John Awujo	Open - Remediation	O - Other	ND - No Data in GeoTracker	Gasoline	G - Government Entity (include School, Hospital, Utility)	Unknown	Unknown	No	No	No	No	No	Yes	None	11/4/1988	22		
Unable to determine (Insufficient information in GeoTracker)	GENERAL DYNAMICS	POMONA	<u>T0603703561</u>	I-10057 LA-RWQCB	None assigned	Open - Remediation	O - Other	ND - No Data in GeoTracker	Solvent	S - Small Private Business	No	Unknown	No	No	No	No	No	Yes	None	3/1/1988	23		

ESTIMATED STATUS IN THE CLEANUP PIPELINE? (CASE LEAD AGENCY: LOS ANGELES COUNTY, 1.0	CITY	GLOBAL ID	LOCAL CASE ID NUMBER	САЅЕШОПКЕR	CURRENT CASE STATUS	APPARENT PRIMARY ENVIRONMENTAL BARBUT	APPARENT NON-ENVIRONMENTAL BARRIER TO CLOSURE PRIMAA	APPARENT TYPE OF RP	DOES SITE APPEARS TO HAVE BEEN DO	DOES SITE APPEARS TO HAVE CITE.	USAGE? WRENT PETROLEUM CLAIMED IN GEOTRACKE.	GROUNDWATER MONTORING	INVESTIGATION (LAST-S-YEARS)	REMEDIATION (LAST 5-YEARS)	/ ~ ;	PERCEPTION OF NEED	DATA IN GEOTRACKER	RELEASE DATE	AGE	NEXT STEP FOR AGENCY	
Unable to determine (Insufficient information in GeoTracker) MOBIL	MONTE NIDO	<u>T0603700063</u>	#030389-08	John Awujo	Open - Site Assessment	O - Other	ND - No Data in GeoTracker	z - Major Oil Compar	y Yes	Unknown	No	No	No	No	No	Yes	None	5/6/1988	22		
Unable to determine (Insufficient information in GeoTracker) RAY JACKSON TIRE CENTER (FORMER)	HUNTINGTON PARK	<u>T0603746885</u>	#013878-014338	Rani Iyer	Open - Site Assessment	O - Other	ND - No Data in GeoTracker	S - Small Private Business	No	Unknown	No	No	No	No	No	Yes	None	10/12/1988	22		
Unable to determine (Insufficient information in GeoTracker)	BELLFLOWER	<u>T0603701587</u>	907060043 (LA-RWQCB)	John Awujo	Open - Site Assessment	O - Other	ND - No Data in GeoTracker Other	S - Small Private Business	Unknown	Unknown	No	No	No	No	No	Yes	None	1/30/1989	22		
Unable to determine (Insufficient information in FMD BARLEY FLATS GeoTracker)	LA CANADA- FLINTRIDGE	<u>T0603700104</u>	#082092-02	John Awujo	Open - Site Assessment	O - Other	ND - No Data in GeoTracker Gasolin	G - Government Entire (include School, Hospital, Utility)	Unknown	Unknown	No	No	No	No	No	Yes	None	1/3/1989	22		
Unable to determine (Insufficient information in GeoTracker)	CARSON	<u>T0603704685</u>	#005439-005640	Alberto Grajeda	Open - Site Assessment	O - Other	ND - No Data in GeoTracker Multiple	Z - Major Oil Compar	y No	Yes	No	No	No	No	No	Yes	None	3/21/1989	22		
Unable to determine (Insufficient information in GeoTracker) VITA-PART CITRUS PRODUCTS	COVINA	<u>T0603704895</u>	R-10024 (LA-RWQCB)	John Awujo	Open - Site Assessment	O - Other	ND - No Data in GeoTracker Diesel	S - Small Private Business	No	Unknown	No	No	No	No	No	Yes	None	3/17/1989	22		
Unable to determine (Insufficient information in GeoTracker)	LANCASTER	<u>T0603700287</u>	NONE	Manuel R. Regalado	Open - Site Assessment	O - Other	ND - No Data in GeoTracker Unknow	G - Government Enti n (include School, Hospital, Utility)	No No	Unknown	No	No	No	No	No	Yes	None	9/25/1990	20		
Unable to determine (Insufficient information in GeoTracker) CYNTHIA E COLEMAI PROPERTY	COMPTON	<u>T0603700115</u>	100390-11	John Awujo	Open - Site Assessment	O - Other	ND - No Data in GeoTracker Gasolin	G - Government Entire (include School, Hospital, Utility)	Unknown	No	No	No	No	No	No	Yes	None	7/24/1990	20		
Unable to determine (Insufficient information in GeoTracker) GATX TERMINALS CORP	CARSON	<u>T0603702698</u>	#000292 000293	John Awujo	Open - Site Assessment	O - Other	ND - No Data in GeoTracker Multiple	I - Industry (Railroad, Steel etc)	No	Yes	No	No	No	No	No	Yes	None	10/29/1990	20		
Unable to determine (Insufficient information in GeoTracker) IMPERIAL PAVING CO. INC.	WHITTIER	<u>T0603702960</u>	I-04013	John Awujo	Open - Reopen Case	O - Other	ND - No Data in GeoTracker Gasoline	S - Small Private Business	Unknown	Unknown	No	No	No	No	No	Yes	None	8/2/1990	20		
Unable to determine (Insufficient information in GeoTracker) LOS ANGELES DIE MOLD	SOUTH EL MONTE	<u>T0603700031</u>	#001749-001824	John Awujo	Open - Site Assessment	O - Other	ND - No Data in GeoTracker Multiple	S - Small Private Business	Unknown	Unknown	No	No	No	No	No	Yes	None	3/12/1990	20		
Unable to determine (Insufficient information in GeoTracker) MOBIL #11-MAF	CARSON	<u>T0603704641</u>	None	John Awujo	Open - Site Assessment	O - Other	ND - No Data in GeoTracker	z - Major Oil Compar	y No	Yes	No	No	No	No	No	Yes	None	9/18/1990	20		
Unable to determine (Insufficient information in GeoTracker) MONTEREY MEAT CO.	SOUTH PASADENA	<u>T0603700094</u>	#062091-26	John Awujo	Open - Remediation	O - Other	ND - No Data in GeoTracker Gasolin	S - Small Private Business	Unknown	No	No	Yes	No	No	No	Yes	None	11/19/1990	20		
Unable to determine (Insufficient information in GeoTracker) PRESTOH WEED CONTROL	WHITTIER	<u>T0603700212</u>	121389-08	John Awujo	Open - Remediation	O - Other	ND - No Data in GeoTracker Other	I - Industry (Railroad, Steel etc)	Yes	Unknown	No	No	No	No	No	Yes	None	11/27/1989	21		
Unable to determine (Insufficient information in GeoTracker) SERVICE PLATING COMPANY INC	FLORENCE	<u>T0603702754</u>	#001062-001113	John Awujo	Open - Site Assessment	O - Other	ND - No Data in GeoTracker Other	I - Industry (Railroad, Steel etc)	No	Unknown	No	No	No	No	No	Yes	None	5/3/1990	20		

ESTIMATED STATUS IN THE CLEANUP PIPELINE? (CASE LEAD AGENCY: LOS ANGELES COUNTY - LOCA.	CITY	GLOBAL ID	LOCAL CASE ID NUMBER	CASEWORKER	CURRENT CASE STATUS	APPARENT PRIMARY ENVIRONMIENTAL BARDITE	<u> </u>	PRIMARY COC (In Geotter)	APPARENT TYPE OF RIP	DOES SITE APPEARS TO HAVE BEEN PET.	DOES SITE APPEARS TO HAVE CURPE.	USAGE? "WENT PETROLEUM CLAIMED IN GEOTRACKER?	GROUNDWATER MONTORING (LASTS-YEARE)	INVESTIGATION (LAST 5-YEARS)	REMEDIATION (LAST 5-YEARS)	LAST REGULATORY DIRECTURE.		DATA IN GEOTRACKER	RELEASE DATE	AGE	NEXT STEP FOR AGENCY	
Unable to determine (Insufficient information in GeoTracker)	HUNTINGTON PARK	<u>T0603705259</u>	R-15642 (LA-RWQCB)	Phillip Gharibians- Tabrizi	Open - Site Assessment	O - Other	ND - No Data in GeoTracker	Gasoline	S - Small Private Business	No	Unknown	No	No	No	No	No	Yes	None	9/13/1990	20		
Unable to determine (Insufficient information in GeoTracker) USDA FOREST SERVICE - Duplicate?	LA CANADA- FLINTRIDGE	<u>T0603700202</u>	120590-08	John Awujo	Open - Site Assessment	O - Other	ND - No Data in GeoTracker	Gasoline	G - Government Entity (include School, Hospital, Utility)	Unknown	No	No	No	No	No	No	Yes	None	8/28/1990	20		
Unable to determine (Insufficient information in GeoTracker) USDA FOREST SERVICE, OAK GROVE - Duplicate?	LA CANADA- FLINTRIDGE	<u>T0603700204</u>	120590-24	John Awujo	Open - Remediation	O - Other	ND - No Data in GeoTracker	Gasoline	G - Government Entity (include School, Hospital, Utility)	Unknown	No	No	No	No	No	No	Yes	None	8/4/1990	20		
Unable to determine (Insufficient information in GeoTracker) EAST LOS ANGELES SHERIFF ST.	EAST LOS ANGELES	<u>T0603704650</u>	R-04331 (LA-RWQCB)	John Awujo	Open - Site Assessment	O - Other	ND - No Data in GeoTracker	Gasoline	G - Government Entity (include School, Hospital, Utility)	No	Unknown	No	No	No	No	No	Yes	None	1/16/1991	20		
Unable to determine (Insufficient information in GeoTracker) HACIENDA GOLF CLUB	LA HABRA HEIGHTS	<u>T0603702972</u>	I-509635	John Awujo	Open - Reopen Case	O - Other	ND - No Data in GeoTracker	Gasoline	S - Small Private Business	No	No	No	No	No	No	No	Yes	None	8/27/1991	19		
Unable to determine (Insufficient information in GeoTracker) OSHMAN'S SPORTING GOODS	LAWNDALE	<u>T0603702892</u>	I-03120	Iheanacho Ofo	Open - Site Assessment	O - Other	ND - No Data in GeoTracker	Multiple	S - Small Private Business	No	Unknown	No	No	No	No	No	Yes	None	8/28/1991	19		
Unable to determine (Insufficient information in GeoTracker) RALPHS GROCERY COMPANY	COMPTON	<u>T0603704023</u>	12810-13011	John Awujo	Open - Reopen Case	O - Other	ND - No Data in GeoTracker	Gasoline	S - Small Private Business	Unknown	Unknown	No	No	No	No	No	Yes	None	8/28/1991	19		
Unable to determine (Insufficient information in GeoTracker) BUDGET CAR AND TRUCK RENTAL	EL MONTE	<u>T0603749296</u>	#015008-015885	Rani Iyer	Open - Site Assessment	O - Other	ND - No Data in GeoTracker	Gasoline	S - Small Private Business	No	Unknown	No	No	No	No	No	Yes	None	1/14/1992	19		
Unable to determine (Insufficient information in GeoTracker) HONGS SERVICE	HAWAIIAN GARDENS	<u>T0603705243</u>	#014472-015067	Alberto Grajeda	Open - Site Assessment	O - Other	RP - Non- Responsive RP	Other	U - Unknown	Yes	No	No	No	No	No	No	Yes	None	3/5/1992	19		
Unable to determine (Insufficient information in GeoTracker) LA CO FIRE STATION #14	LOS ANGELES	<u>T0603705160</u>	#012587-013754	John Awujo	Open - Site Assessment	O - Other	ND - No Data in GeoTracker	Diesel	G - Government Entity (include School, Hospital, Utility)	No	Unknown	No	No	No	No	No	Yes	None	12/17/1991	19		
Unable to determine (Insufficient information in GeoTracker) LA COUNTY FIRE DEPT. FIRE STATION #183	POMONA	<u>T0603713477</u>	#012291-012418	Manuel R. Regalado	Open - Site Assessment	O - Other	ND - No Data in GeoTracker	Gasoline	G - Government Entity (include School, Hospital, Utility)	No	Unknown	No	No	No	No	No	Yes	None	11/1/1992	18		
Unable to determine (Insufficient information in GeoTracker) LA COUNTY FIRE DEPT. FIRE STATION #184	POMONA	<u>T0603728923</u>	#012292-012419	Manuel R. Regalado	Open - Site Assessment	O - Other	ND - No Data in GeoTracker	Gasoline	G - Government Entity (include School, Hospital, Utility)	No	Unknown	No	No	No	No	No	Yes	None	11/1/1992	18		
Unable to determine (Insufficient information in GeoTracker) MOBIL	SAN DIMAS	<u>T0603700066</u>	#031092-02	John Awujo	Open - Remediation	O - Other	ND - No Data in GeoTracker	Gasoline	Z - Major Oil Company	No	Yes	Yes	No	No	No	No	Yes	None	1/20/1992	18		
Unable to determine (Insufficient information in GeoTracker) PARAMOUNT READY MIX	PARAMOUNT	<u>T0603703771</u>	#011235-011252	John Awujo	Open - Site Assessment	O - Other	ND - No Data in GeoTracker	Diesel	S - Small Private Business	Unknown	Unknown	No	No	No	No	No	Yes	None	4/30/1992	18		
Unable to determine (Insufficient information in GeoTracker) TRANSPORTATION VEH. STOR. YARD	HAWAIIAN GARDENS	<u>T0603792931</u>	R-22828 (LA-RWQCB)	John Awujo	Open - Remediation	O - Other	ND - No Data in GeoTracker	Gasoline	G - Government Entity (include School, Hospital, Utility)	Yes	Unknown	No	No	No	No	No	Yes	None	5/21/1992	18		
Unable to determine (Insufficient information in GeoTracker) CHESTER WASHINGTON GOLF COURSE	LOS ANGELES	<u>T0603705158</u>	R-12720 (LA-RWQCB)	John Awujo	Open - Site Assessment	O - Other	ND - No Data in GeoTracker	Gasoline	G - Government Entity (include School, Hospital, Utility)	No	No	No	No	No	No	No	Yes	None	1/25/1993	18		

ESTIMATED STATUS IN THE CLEANUP PIPELINE?	ICASE LEAD AGENCY: LOS ANGELES COUNTY - LOCAL	The line	GLOBALID	LOCAL CASE ID NUMBER	CASEWORKER	CURRENT CASE STATUS	APPARENT PRIMARY ENVIRONMENTAL D.	APPARENT NON-ENVIRONMENTAL RAD.	PRIMARY COC(I).	APPARENT TYPE OF RP	DOES SITE APPEARS TO HAVE BEEN.	DOES SITE APPEARS TO HAVE CLIDARY	USAGE? THEN PETROLEUM CLAIMED IN GEOTRACKEP.	GROUNDWATER MONITORING (LAST S-FEARCH	INVESTIGATION (LAST 5-YEARS)	REMEDIATION (LAST 5-YEARS)	LAST REGULATORY DIRECTIVE.	INCE 2004?) D FOR INCE	DATA IN GEOTRACKER	RELEASE DATE	AGE	NEXT STEP FOR AGENCY	
Unable to determine (Insufficient information in GeoTracker)	COMPTON COMMUNITY DEVELOPMENT	COMPTON	<u>T0603704467</u>	I-21135	John Awujo	Open - Inactive	O - Other	ND - No Data in GeoTracker	Gasoline	S - Small Private Business	Yes	Unknown	No	No	No	No	No	Yes	None	11/8/1993	17		
Unable to determine (Insufficient information in GeoTracker)	LA CO SHERIFF LANCASTER STATION	LANCASTER	<u>T0603795150</u>	#004242-004395	John Awujo	Open - Site Assessment	O - Other	ND - No Data in GeoTracker	Gasoline	G - Government Entity (include School, Hospital, Utility)	No	Unknown	No	No	No	No	No	Yes	None	7/22/1993	17		
Unable to determine (Insufficient information in GeoTracker)	LA COUNTY DEPARTMENT OF PUBLIC WORKS RMD	TOPANGA	<u>T0603799956</u>	#010771-010731	Manuel R. Regalado	Open - Site Assessment	O - Other	ND - No Data in GeoTracker	Gasoline	G - Government Entity (include School, Hospital, Utility)	Unknown	No	No	No	No	No	No	Yes	None	8/11/1993	17		
Unable to determine (Insufficient information in GeoTracker)	LA COUNTY SHERIFF NORWALK STATION	NORWALK	<u>T0603764213</u>	#005092-005284	John Awujo	Open - Site Assessment	O - Other	ND - No Data in GeoTracker	Gasoline	G - Government Entity (include School, Hospital, Utility)	No	Unknown	No	No	No	No	No	Yes	None	4/1/1993	18		
Unable to determine (Insufficient information in GeoTracker)	LA COUNTY SHERIFF- LAKEWOOD STATION	II AKEW/()()I)	<u>T0603767123</u>	R-11708 (LA-RWQCB)	John Awujo	Open - Site Assessment	O - Other	ND - No Data in GeoTracker	Gasoline	G - Government Entity (include School, Hospital, Utility)	No	No	No	No	No	No	No	Yes	None	11/4/1988	17		
Unable to determine (Insufficient information in GeoTracker)	MOBIL #11-MR3	ROLLING HILLS ESTATES	<u>T0603704562</u>	None	John Awujo	Open - Site Assessment	O - Other	ND - No Data in GeoTracker	Gasoline	Z - Major Oil Company	No	Yes	Yes	No	No	No	No	Yes	None	12/16/1993	17		
Unable to determine (Insufficient information in GeoTracker)	Oscars Auto Service	Los Angeles	<u>T10000001879</u>	#003365-003481	Alberto Grajeda	Open - Site Assessment	O - Other	ND - No Data in GeoTracker	Multiple	U - Unknown	No	Yes	No	No	No	No	No	Yes	None	3/4/1994	16		
Unable to determine (Insufficient information in GeoTracker)	SOUTH BAY PLATING	COMPTON	T0603705444	R-24317 (LA-RWQCB)	Rani Iyer	Open - Site Assessment	O - Other	ND - No Data in GeoTracker	Diesel	I - Industry (Railroad, Steel etc)	No	Unknown	No	No	No	No	No	Yes	None	4/25/1995	15		
Unable to determine (Insufficient information in GeoTracker)	TEMPLE CITY CARWASH	TEMPLE CITY	<u>T0603702780</u>	I-01432	John Awujo	Open - Site Assessment	Q - Other	ND - No Data in GeoTracker	Gasoline	S - Small Private Business	No	Unknown	No	No	No	No	No	Yes	None	3/14/1995	15		
Unable to determine (Insufficient information in GeoTracker)	TRANSPORTATION DEPT FACILITY	ALHAMBRA	<u>T0603703638</u>	I-10625	John Awujo	Open - Reopen Case	O - Other	ND - No Data in GeoTracker	Gasoline	G - Government Entity (include School, Hospital, Utility)	No	Unknown	No	No	No	No	No	Yes	None	1/25/1995	15		
NOT FEDERAL UST CASE	AIRCRAFT HYDROFORMING	CARSON	<u>T0603700012</u>	#003810-003940	Manuel R. Regalado	Open - Site Assessment	O - Other	O - Other	Gasoline	I - Industry (Railroad, Steel etc)	Unknown	Unknown	Yes	No	Yes	No	No	Yes	None	11/26/1985	25		



UNOCAL CORP SS 6177 (T0603778285)

1935 Del Mar Ave S., San Gabriel, CA 91776



Case Age: 16 years Primary COC: Gasoline

CLEANUP OVERSIGHT AGENCIES

RP Identified: Edward A. Battle (Unocal Corp) **Potential Media Affected: Under Investigation**

Current land use: Residential Well Network: 3 wells

Possible Reasons Why This Case Is So Old

- Multiple tanks removed over different periods (1998 and 2002)
- Appears to have years of gap in the beginning with no site activities conducted
- Closure requested in October 2009

NOTE: Data queried from GeoTracker and reviewed in October 2010



ACTIVITIES REPORT	ACTIVITY TYPE FILTER: Show All Activities	Go
ACTION TYPE	ACTION	ACTION DATE
RESPONSE - REPORTS	Monitoring Report - Other	1/15/2009
LEAK ACTION	Leak Reported	8/22/1994
CLEANUP ACTION		8/22/1994
LEAK ACTION	Leak Discovery	8/17/1994
LEAK ACTION	<u>Leak Began</u>	1/1/1965

Activities Conducted to Date Based on GeoTracker Info T0603778285

Assessment last 5 years

- 2009: GWM wells
- 2008: Sensitive Receptor Survey Report
- 2005: Soil borings

Remediation last 5 years

NONE REPORTED

Assessment older than 5 years

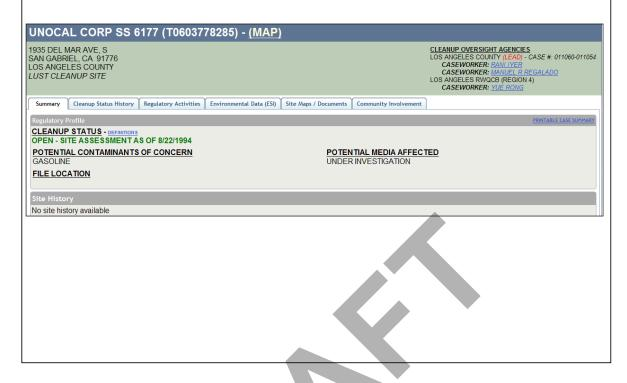
- 2000, 2002: Soil sampling
- 1994, 1998: Air monitoring and soil sampling

Remediation older than 5 years

1994: Soil removed from excavation

DRAFT: OCT 8, 2010 NOT UPDATED

as reported by regulatory agency



Review Conclusions T0603778285

- Review indicates:
 - RP requested low risk closure in Oct 2009
 - Based on 2009 sampling, maximum concentrations of TPH-g (0.11-mg/kg), benzene (0.0081-mg/kg), toluene (0.0048-mg/kg), and MTBE (0.0018-mg/kg)
 - Last GWM sampling indicated maximum concentrations of TPH-g (88-ug/L), benzene (0.40J-ug/L), ethyl-benzene (0.24J0ug/L) and total xylenes (0.84J-ug/L)
- Discussion:
 - Review the closure request and consider completing case closure

Possible case closure consideration

LANCASTER MOVING AND STORAGE (T0603700253)

44813 Yucca Ave N., Lancaster, CA 93535



Case Age: 21 years
Primary COC: Gasoline

RP Identified: Mr. Vern Hitchcock - Unclaimed

in GeoTracker

Potential Media Affected: Under Investigation

Current land use: Vacant Lot (Fenced)

Well Network: N/A

CLEANUP OVERSIGHT AGENCIES
LOS ANGELES COUNTY (LEAD)
CASEWORKER: Manual Regalado - SUPERVISOR: NONE SPECIFIED
LAHONTAN RWQCB (REGION 6V) - CASE #: 6B1900171T
CASEWORKER: OMAR PACHECO - SUPERVISOR: CINDI MITTON

Possible Reasons Why This Case Is So Old

- Not report/document/letter upload to GeoTracker
- Appears no site activities conducted
- Appears to have no/limited oversight and RP involvement

ACTIVITIES REPORT	ACTIVITY TYPE FILTER:	Show All Activities	▼ Go					* INDICATES A REVISED DUE
ACTION TYPE	ACTION	ACTION DATE	RECEIVED / ISSUE DATE	ACTION	DESCRIPTI	<u>ON</u>		
ENFORCEMENT/ORDERS	Staff Letter	4/3/2002	4/3/2002	AEO-sig	ned mass	mailed lett	ter reminding RF	of EDF submittal requirement pe
OTHER REGULATORY ACTIONS	Closure/No Further Action Letter	4/24/1990	4/24/1990					
LEAK ACTION	Leak Reported	10/23/1989						
ENFORCEMENT - OTHER	* No Action	1/1/1965	1/1/1965					

NOTE: Data queried from GeoTracker and reviewed in October 2010

Activities Conducted to Date Based on GeoTracker Info

Assessment last 5 years

NONE REPORTED

Remediation last 5 years

NONE REPORTED

Assessment older than 5 years

NONE REPORTED

Remediation older than 5 years

NONE REPORTED

DRAFT: OCT 8, 2010 NOT UPDATED



Review Conclusions T0603700253

Review indicates:

Open - Case Begin Date

10/23/1989

- No reports/documents/letters uploaded to GeoTracker
- Activities Report indicates "Closure/No Further Action" in 1990
- Site appears to be a vacant lot
- Cleanup Status History indicates Case Closed and Reopened in 1990, a site assessment in 1990
- Discussion:
 - Next step: confirm closure in 1990 complete case closure

Possible closed case

CHEVRON #9-4784 (T0603704839)

1761 Paramount Blvd N., Montebello, CA 90640



Case Age: 23 years
Primary COC: Gasoline
RP Identified: Chevron USA
Potential Media Affected: Soil
Current land use: Gas station (Valero)

Well Network: 3 Wells

CLEANUP OVERSIGHT AGENCIES

LOS ANGELES COUNTY (LEAD)

CASEWORKER: JOHN AWUJO - SUPERVISOR: MANUEL R REGALADO
LOS ANGELES RWOCB (REGION 4) - CASE # R-06591

CASEWORKER: YUE RONG - SUPERVISOR: NONE SPECIFIED

Possible Reasons Why This Case Is So Old

- GW contamination detected in 2008
- Lateral extent of dissolved-phase constituents has not been delineated
- Limited site assessment and cleanup activities



ACTIVITIES REPORT

ACTIVITY TYPE FILTER: Show All Activities

ACTION TYPE

ACTION

ACTION ACTION DATE

LEAK ACTION

Leak Reported

4/10/1985

NOTE: Data gueried from GeoTracker and reviewed in October 2010

Activities Conducted to Date Based on GeoTracker Info T0603704839

Assessment last 5 years

2009: GWM

2008: 3 GWM wells

Remediation last 5 years

NONE REPORTED

Assessment older than 5 years

- 2002: Soil borings
- 1987: USTs removed and replaced and soil borings drilled

Remediation older than 5 years

 Unknown: ~10 cubic yard of soil excavated



Review Conclusions T0603704839

Review indicates:

STATUS

Open - Case Begin Date

Open - Site Assessment

DATE

8/14/1987 8/14/1987

- 2009 GWM sampling detected TPH-g up to 6,300-ug/L, benzene up to 90-ug/L, MTBE up to 220-ug/L and TBA up to 2,300-ug/L
- Fourth Quarter 2009 GWM indicates a general downward trend for dissolved-phase benzene, MTBE and TBA
- Site is currently an active gas station
- Unclear if site has any additional cleanup activities since 2009
- Discussion:
 - Next step: (1) need for additional site assessment, and (2) case closure timeline

Possible closure consideration (pending GWM trend)

FLOW - KEM PRODUCTS (T0603704739)

19402 Susana Rd., Compton, CA 90221



Case Age: 26 years
Primary COC: Aviation

RP Identified: Flow-Kem Products -

Unclaimed in GeoTracker
Potential Media Affected: Soil
Current land use: Flo-Kem

Well Network: N/A

CLEANUP OVERSIGHT AGENCIES

LOS ANGELES COUNTY (LEAD)

CASEWORKER: JOHN AWUJO
LOS ANGELES RWQCB (REGION 4) - CASE #: R-06591

CASEWORKER: YUE RONG - SUPERVISOR: NONE SPECIFIED

Possible Reasons Why This Case Is So Old

- No reports/documents/letters uploaded to GeoTracker
- Appears no site activities conducted
- Appears to have no oversight and RP involvement

CTIVITIES REPORT

ACTIVITY TYPE BILTED. Show All Activities

NOTE: Data queried from GeoTracker and reviewed in October 2010

ACTIVITIES REPORT

ACTIVITY TYPE FILTER: Show All Activities

ACTION TYPE

ACTION

ACTION DATE

LEAK ACTION

Leak Reported

4/10/1985

Activities Conducted to Date Based on GeoTracker Info T0603704739

Assessment last 5 years

NONE REPORTED

Remediation last 5 years

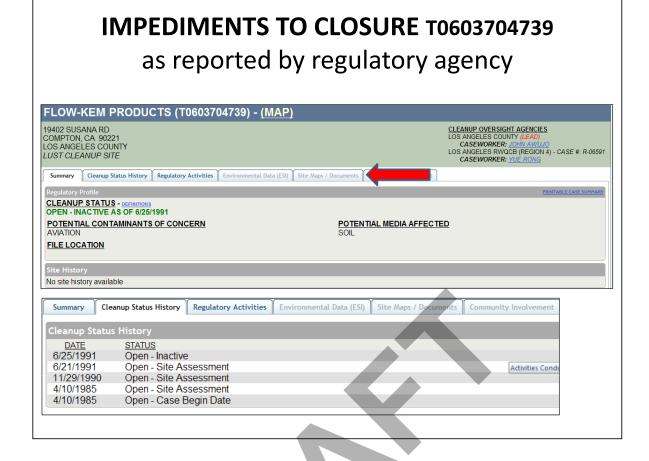
NONE REPORTED

Assessment older than 5 years

NONE REPORTED

Remediation older than 5 years

NONE REPORTED



Review Conclusions T0603704739

- Review indicates:
 - No reports/documents/letters uploaded to GeoTracker
 - Site currently appears to be an industrial area
 - Cleanup Status History in GeoTracker indicates site assessments in 1985, 1990 and 1991
 - Potential COC is aviation
- Discussion:
 - Next step: (1) need for site assessment, and/or (2) close case

Insufficient information to determine case status

PROPOSED 7-11 (T0603700041)

22225 Avalon Blvd., Carson, CA 90745



Case Age: 25 years

Primary COC: Other Solvent or Non-petroleum

hydrocarbon (Federal UST Tank?)

RP Identified: BLANK – Unclaimed in

GeoTracker

Potential Media Affected: Soil

Current land use: Convenient Store (7-Eleven)

CLEANUP OVERSIGHT AGENCIES

LOS ANGELES COUNTY (LEAD)

CASEWORKER: JOHN AWUJO - SUPERVISOR: MANUEL R REGALADO
LOS ANGELES RWQCB (REGION 4) - CASE #. 004037

CASEWORKER: YUE RONG - SUPERVISOR: NONE SPECIFIED

Possible Reasons Why This Case Is So Old

- No report/document/letter upload to GeoTracker
- Appears no site activities conducted
- Appears to have no/limited oversight and RP involvement

ACTIVITIES REPORT

ACTIVITY TYPE FILTER: Show All Activities

ACTION TYPE

ACTION ACTION ACTION DATE

LEAK ACTION Leak Reported 7/19/1985

NOTE: Data gueried from GeoTracker and reviewed in October 2010

Activities Conducted to Date Based on GeoTracker Info T0603700041

Assessment last 5 years

NONE REPORTED

Remediation last 5 years

NONE REPORTED

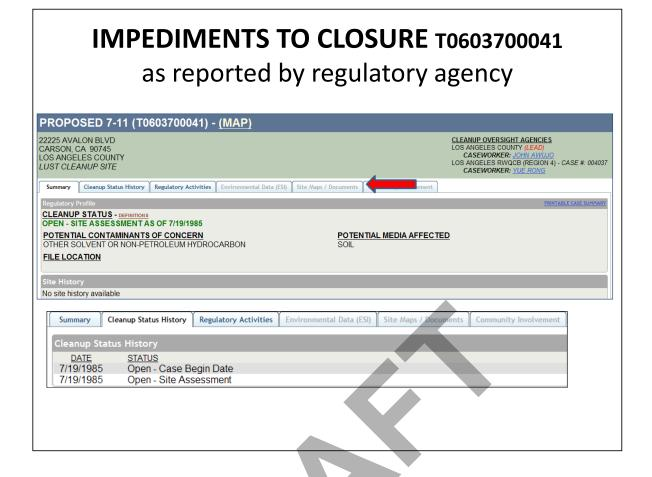
Assessment older than 5 years

NONE REPORTED

Remediation older than 5 years

NONE REPORTED

DRAFT: OCT 8, 2010 NOT UPDATED



Review Conclusions T0603700041

- Review indicates:
 - No reports/documents/letters uploaded to GeoTracker
 - Site appears to be a 7-11 store (not "Proposed 7-11")
 - Cleanup Status History indicates a site assessment in 1985
 - Potential COC is other solvent or non-petroleum hydrocarbon (Federal UST Tank?)
- Discussion:
 - Next step: (1) need for site assessment, and/or (2) close case

Insufficient information to determine case status

UNION OIL CO./UNOCAL STATION (T0603702728)

Del Valle Oil Field, Valencia, CA 91350



Case Age: 25 years
Primary COC: Gasoline

RP Identified: Union Oil Company - Unclaimed

in GeoTracker

Potential Media Affected: Soil Current land use: Unknown

Well Network: N/A NOTE: No street view

Possible Reasons Why This Case Is So Old

- Not reports/documents/letters uploaded to GeoTracker
- Appears no site activities conducted
- Appears to have no oversight and RP involvement

CLEANUP OVERSIGHT AGENCIES

LOS ANGELES COUNTY (LEAD)

CASEWORKER: JOHN AWUJO
LOS ANGELES RWQCB (REGION 4) - CASE #: I-00696

CASEWORKER: YUE RONG - SUPERVISOR: NONE SPECIFIED

ACTIVITIES REPORT ACTIVITY TO	YPE FILTER: Show All Activities
ACTION TYPE ACTION	ACTION DATE
LEAK ACTION Leak Discovery	5/1/1985
LEAK ACTION Leak Reported	5/1/1985

NOTE: Data gueried from GeoTracker and reviewed in October 2010

Activities Conducted to Date Based on GeoTracker Info

Assessment last 5 years

NONE REPORTED

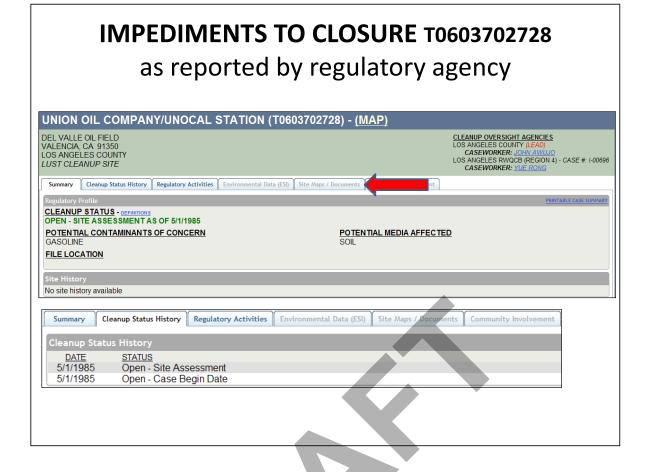
Remediation last 5 years

NONE REPORTED

Assessment older than 5 years

NONE REPORTED

Remediation older than 5 years



- Review indicates:
 - No reports/documents/letters uploaded to GeoTracker
 - Site appears to be an open space oil field?
 - Cleanup Status History indicates a site assessment in 1985
- Discussion:
 - Next step: (1) evaluate the need for site assessment, and/or (2) close case

CYPRESS FEE PIT (T0603700040)

12001 Forum Rd., Inglewood, CA 90305



Case Age: 25 years
Primary COC: Waste

Oil/Motor/Hydraulic/Lubricating

RP Identified: Texaco USA - Unclaimed in

GeoTracker

Potential Media Affected: Soil

Current land use: Parking lot? (near residential)

CLEANUP OVERSIGHT AGENCIES

OS ANGELES COUNTY (LEAD)

CASEWORKER: JOHN AWUJO - SUPERVISOR: MANUEL R REGALADO
OS ANGELES RWQCB (REGION 4) - CASE # 004031

CASEWORKER: YUE RONG - SUPERVISOR: NONE SPECIFIED

Possible Reasons Why This Case Is So Old

- No reports/documents/letters uploaded to GeoTracker
- Appears no site activities conducted
- Appears to have no/limited oversight and RP involvement



ACTIVITIES REPORT ACTIVITY TYPE FILTER: Show All Activities

ACTION TYPE

LEAK ACTION

Leak Reported

ACTION DATE

Leak Reported

3/26/1986

NOTE: Data queried from GeoTracker and reviewed in October 2010

Activities Conducted to Date Based on GeoTracker Info T0603700040

Assessment last 5 years

NONE REPORTED

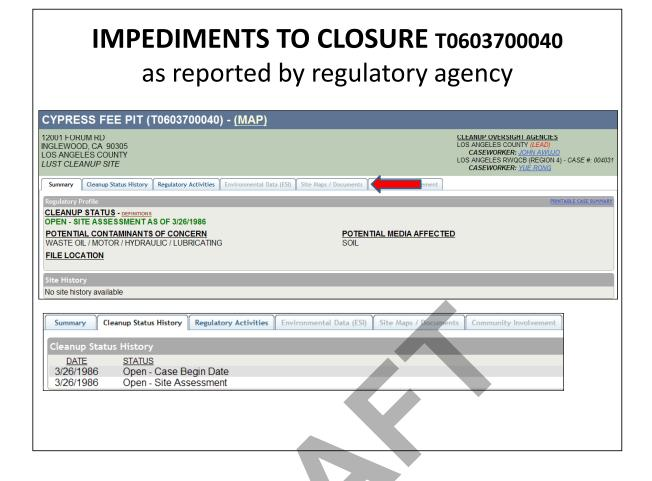
Remediation last 5 years

NONE REPORTED

Assessment older than 5 years

NONE REPORTED

Remediation older than 5 years



- Review indicates:
 - No reports/documents/letters uploaded to GeoTracker
 - Site appears to be a vacant/parking lot near residential area
 - Cleanup Status History indicates a site assessment in 1986
- Discussion:
 - Next step: (1) evaluate the need for site assessment, and/or (2) close case

DOWNEY FIRST NATIONAL BANK (T0603703628)

8345 Firestone Blvd E., Downey, CA 90241



Case Age: 25 years

Primary COC: Solvents (Federal UST Tank?) RP Identified: William J.D. - Unclaimed in

GeoTracker

Potential Media Affected: Soil

Current land use: Law Firm (Judith Leland Law

Office

Well Network: N/A

CLEANUP OVERSIGHT AGENCIES

LOS ANGELES COUNTY (LEAD) - CASE #: 010627-010565

CASEWORKER: JOHN AWUJO - SUPERVISOR: MANUEL R REGALADO
LOS ANGELES RWQCB (REGION 4) - CASE #: I-10565

Possible Reasons Why This Case Is So Old

- No reports/documents/letters uploaded to GeoTracker
- Appears no site activities conducted
- Appears to have no oversight and RP involvement



ACTIVITIES REPORT	ACTIVITY TYPE F	ILTER: Show All Activities
ACTION TYPE	ACTION	ACTION DATE
LEAK ACTION	Leak Discovery	1/2/1986
LEAK ACTION	Leak Stopped	1/2/1986
LEAK ACTION	Leak Reported	1/2/1986

NOTE: Data queried from GeoTracker and reviewed in October 2010

Activities Conducted to Date Based on GeoTracker Info T0603703628

Assessment last 5 years

NONE REPORTED

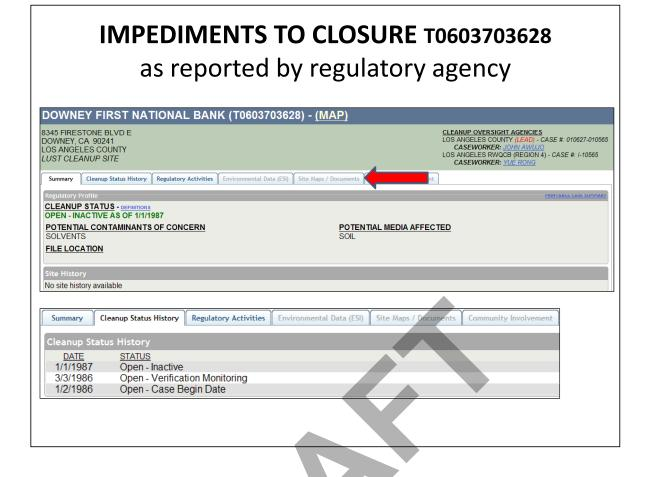
Remediation last 5 years

NONE REPORTED

Assessment older than 5 years

NONE REPORTED

Remediation older than 5 years



- Review indicates:
 - No reports/documents/letters uploaded to GeoTracker
 - Site is a commercial area
 - Cleanup Status History indicates a verification monitoring in 1986
 - Potential COC is solvents
- Discussion:
 - Next step: (1) evaluate the need for site assessment,
 and/or (2) close case

LA CO. FIRE #116 (T0603704959)

755 Victoria St. E., Carson, CA 90746



Case Age: 24 years
Primary COC: Gasoline

RP Identified: Los Angeles County Fire Dept -

Unclaimed in GeoTracker

Potential Media Affected: Soil Current land use: Firehouse Station

Well Network: N/A

CLEANUP OVERSIGHT AGENCIES

LOS ANGELES COUNTY (LEAD) - CASE #: 010812-010774

CASEWORKER: JOHN AWUJO - SUPERVISOR: MANUEL R REGALADO
LOS ANGELES RWQCB (REGION 4) - CASE #: R-10774

CASEWORKER: YUE RONG - SUPERVISOR: NONE SPECIFIED

Possible Reasons Why This Case Is So Old

- No reports/documents/letters uploaded to GeoTracker
- Appears no site activities conducted
- Appears to have no oversight and RP involvement



ACTIVITIES REPORT	ACTIVITY TYPE F	ILTER: Show All Activities
ACTION TYPE	ACTION	ACTION DATE
LEAK ACTION	Leak Discovery	9/2/1986
LEAK ACTION	Leak Reported	9/2/1986

NOTE: Data gueried from GeoTracker and reviewed in October 2010

Activities Conducted to Date Based on GeoTracker Info T0603704959

Assessment last 5 years

NONE REPORTED

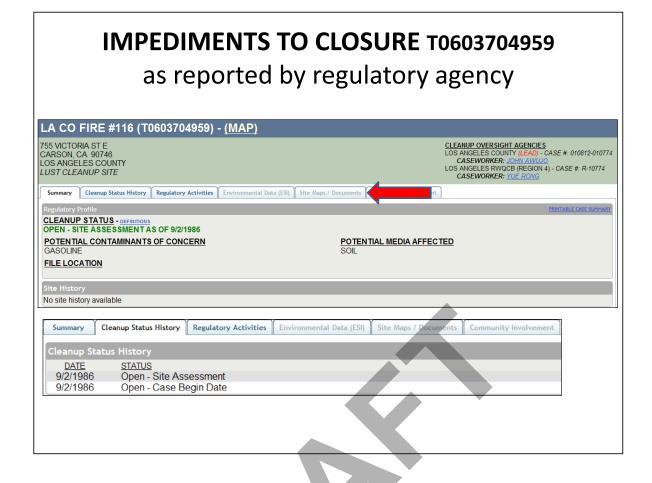
Remediation last 5 years

NONE REPORTED

Assessment older than 5 years

NONE REPORTED

Remediation older than 5 years



- Review indicates:
 - No reports/documents/letters uploaded to GeoTracker
 - Site is a commercial area
 - Cleanup Status History indicates a verification monitoring in 1986
- Discussion:
 - Next step: (1) evaluate the need for site assessment, and/or (2) close case

SHELL # 204-4540-1704 (T0603704671)

4660 Slauson Ave W., Los Angeles, CA 90043



Case Age: 24 years Primary COC: Gasoline

RP Identified: Shell Oil Products Co -

Unclaimed in GeoTracker Potential Media Affected: Soil Current land use: Firehouse Station

Well Network: N/A

CLEANUP OVERSIGHT AGENCIES

LEANUP OVERSIGHT AGENCIES
LOS ANGELES COUNTY (LEAD) - CASE #: 005009-005198

CASEWORKER: ALBERTO GRAJEDA - SUPERVISOR: MANUEL R REGALADO
LOS ANGELES RWQCB (REGION 4) - CASE #: R-05198

CASEWORKER: YUE RONG - SUPERVISOR: NONE SPECIFIED

Possible Reasons Why This Case Is So Old

- No reports/documents/letters uploaded to GeoTracker
- Appears no site activities conducted
- Appears to have no oversight and RP involvement



ACTIVITIES REPORT	ACTIVITY TYPE FILTE	R: Show All Activities
ACTION TYPE	ACTION	ACTION DATE
LEAK ACTION	Leak Discovery	5/1/1986
LEAK ACTION	Leak Reported	5/1/1986

NOTE: Data gueried from GeoTracker and reviewed in October 2010

Activities Conducted to Date Based on GeoTracker Info T0603704671

Assessment last 5 years

NONE REPORTED

Remediation last 5 years

NONE REPORTED

Assessment older than 5 years

NONE REPORTED

Remediation older than 5 years



- Review indicates:
 - No reports/documents/letters uploaded to GeoTracker
 - Site is a commercial area
 - Cleanup Status History indicates case opened in 1986, site assessment in 1993
- Discussion:
 - Next step: (1) evaluate the need for additional site assessment, and/or (2) close case

ANVIL IRON INC. (T0603721529)

137 West 168th St., Carson, CA 90248



Case Age: 23 years
Primary COC: Gasoline

RP Identified: Phil Shallenberger (Anvil Iron Inc)

Unclaimed in GeoTracker
 Potential Media Affected: Soil

Current land use: Industrial (Anvil Iron Inc.)

Well Network: N/A

CLEANUP OVERSIGHT AGENCIES
LOS ANGELES COUNTY (LEAD) - CASE #: 005403-005604

CASEWORKER: PHILLIP GHARIBIANS-TABRIZI - SUPERVISOR: MANUEL R REGALADO
LOS ANGELES RWQCB (REGION 4)

CASEWORKER: YUE RONG - SUPERVISOR: NONE SPECIFIED

Possible Reasons Why This Case Is So Old

- No reports/documents/letters uploaded to GeoTracker
- Appears no site activities conducted
- Appears to have no oversight and RP involvement



ACTIVITIES REPORT	ACTIVITY TYPE FILTER:	Show All Activities
ACTION TYPE	ACTION	ACTION DATE
LEAK ACTION	Leak Reported	9/16/1987
LEAK ACTION	Leak Discovery	8/24/1987
LEAK ACTION	<u>Leak Began</u>	1/1/1965

NOTE: Data queried from GeoTracker and reviewed in October 2010

Activities Conducted to Date Based on GeoTracker Info T0603721529

Assessment last 5 years

NONE REPORTED

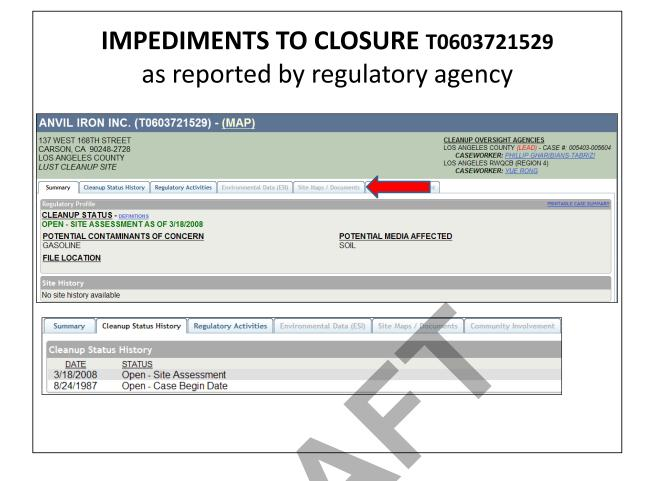
Remediation last 5 years

NONE REPORTED

Assessment older than 5 years

NONE REPORTED

Remediation older than 5 years



- Review indicates:
 - No reports/documents/letters uploaded to GeoTracker
 - Site is a commercial area
 - Cleanup Status History indicates case opened in 1987, site assessment phase in 2008
- Discussion:
 - Next step: (1) evaluate the need for additional site assessment (was a report produced in 2008?), and/or (2) close case

COAST FOUNDRY MANUFACTURING (T0603700065)

2707 Garey Ave N, Pomona, CA 91767



Case Age: 23 years
Primary COC: Aviation

RP Identified: Coast Foundry & Manufacturing

Unclaimed in GeoTracker
 Potential Media Affected: Soil
 Current land use: Coast Foundry &

Manufacturing

(No direct street view)

CLEANUP OVERSIGHT AGENCIES

LOS ANGELES COUNTY (LEAD)

CASEWORKER: JOHN AWILIO
- SUPERVISOR: MANUEL R REGALADO
LOS ANGELES RWQCB (REGION 4) - CASE #: 030689-04

CASEWORKER: YUE RONG - SUPERVISOR: NONE SPECIFIED

_

Possible Reasons Why This Case Is So Old

- No reports/documents/letters uploaded to GeoTracker
- Appears no site activities conducted
- Appears to have no oversight and RP involvement



ACTIVITIES REPORT	ACTIVITY TYPE I	FILTER: Show All Activities
ACTION TYPE	ACTION	ACTION DATE
LEAK ACTION	Leak Reported	9/1/1987
LEAK ACTION	Leak Discovery	6/17/1987

NOTE: Data queried from GeoTracker and reviewed in October 2010

Activities Conducted to Date Based on GeoTracker Info T0603700065

Assessment last 5 years

NONE REPORTED

Remediation last 5 years

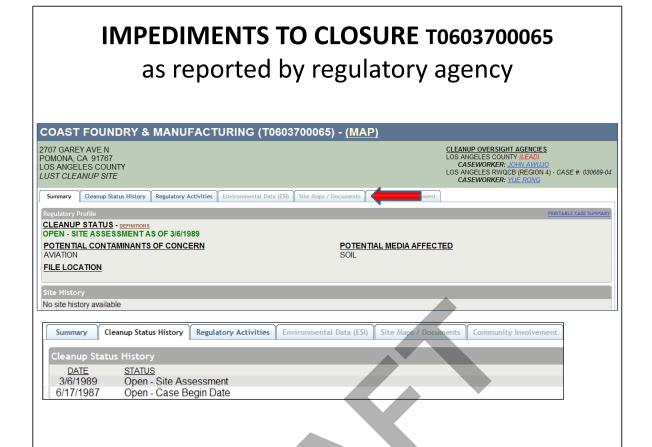
NONE REPORTED

Assessment older than 5 years

NONE REPORTED

Remediation older than 5 years

DRAFT: OCT 8, 2010 NOT UPDATED



Review Conclusions T0603700065

- Review indicates:
 - No reports/documents/letters uploaded to GeoTracker
 - Site is a commercial area
 - Cleanup Status History indicates site opened in 1987, site assessment phase in 1989
 - Potential COC is aviation
- Discussion:
 - Next step: (1) evaluate the need for additional site assessment (any reports from 1989?), and/or (2) close case

GAF CORPORATION (T0603704569)

6230 Irwindale Ave., Irwindale, CA 91706



Case Age: 24 years
Primary COC: Aviation

RP Identified: GAF Corporation - Unclaimed

in GeoTracker

Potential Media Affected: Soil

Current land use: Undetermined – Power

station?

Well Network: N/A

CLEANUP OVERSIGHT AGENCIES
LOS ANGELES COUNTY (LEAD)
CASEWORKER: JOHN AWULIO
LOS ANGELES REVOED (REGION 4) - CASE #: R-01658
CASEWORKER: YUE RONG - SUPERVISOR: NONE SPECIFIED

Possible Reasons Why This Case Is So Old

- No reports/documents/letters uploaded to GeoTracker
- Appears no site activities conducted
- Appears to have no oversight and RP involvement

ACTIVITYES REPORT ACTIVITY TYPE FILTER: Show All Activities

ACTION TYPE ACTION ACTION DATE

LEAK ACTION Leak Reported 3/2/1987

NOTE: Data queried from GeoTracker and reviewed in October 2010

Activities Conducted to Date Based on GeoTracker Info T0603704569

Assessment last 5 years

NONE REPORTED

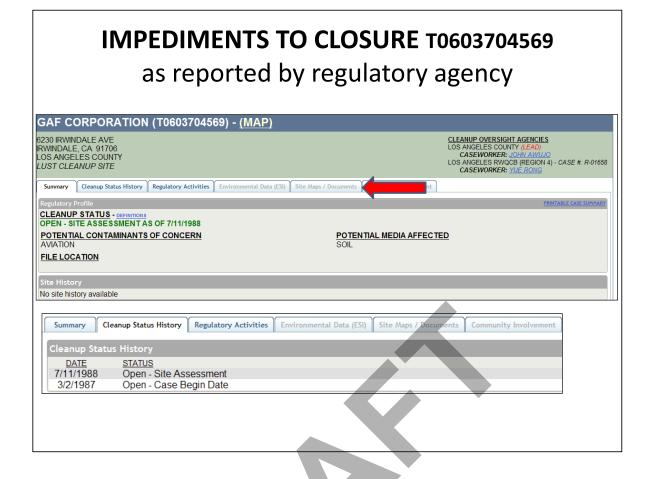
Remediation last 5 years

NONE REPORTED

Assessment older than 5 years

NONE REPORTED

Remediation older than 5 years



- Review indicates:
 - No reports/documents/letters uploaded to GeoTracker
 - Site is a commercial area
 - Cleanup Status History indicates a case opened in 1987,
 Site Assessment phase in 1988
 - Potential COC is aviation
- Discussion:
 - Next step: (1) evaluate the need for additional site
 assessment (was a report prepared in 1988?), and/or (2)
 close case

ALHAMBRA CITY YARD (T0603705066)

900 New Ave S., Alhambra, CA 91801



Case Age: 22 years Primary COC: Gasoline

RP Identified: City of Alhambra - Unclaimed in

GeoTracker

Potential Media Affected: Soil Current land use: Residential

Well Network: NA

CLEANUP OVERSIGHT AGENCIES

LOS ANGELES COUNTY (LEAD)

CASEWORKER: JOHN AWUJO - SUPERVISOR: MANUEL R REGALADO

LOS ANGELES RWOCB (REGION 4) - CASE # .R-11708

LOS ANGELES RWOCB (REGION 4) - CASE # .R-11708 CASEWORKER: YUÈ RONG - SUPERVISOR: NONE SPECIFIED

Possible Reasons Why This Case Is So Old

- No reports/documents/letters uploaded to GeoTracker
- Appears no site activities conducted
- Appears to have no oversight and RP involvement



ACTIVITIES REPORT ACTIVITY TYPE FILTER: Show All Activities ACTION TYPE ACTION DATE LEAK ACTION Leak Reported 11/4/1988 LEAK ACTION **Leak Discovery** 10/12/1988

NOTE: Data queried from GeoTracker and reviewed in October 2010

Activities Conducted to Date Based on GeoTracker Info T0603705066

Assessment last 5 years

NONE REPORTED

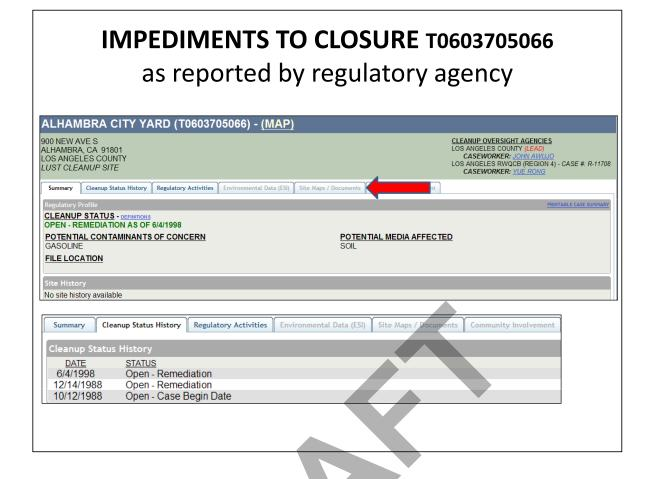
Remediation last 5 years

NONE REPORTED

Assessment older than 5 years

NONE REPORTED

Remediation older than 5 years



- Review indicates:
 - No reports/documents/letters uploaded to GeoTracker
 - Cleanup Status History indicates site open in 1988, remediation in 1988 and in 1998
- Discussion:
 - Next step: (1) evaluate the need for additional site assessment (any reports from the reported remediation?), and/or (2) close case

GENERAL DYNAMICS (T0603703561)

1675 Mission Blvd W., Pomona, CA 91766



Case Age: 23 years

Primary COC: Other Solvent or Non-Petroleum

Hydrocarbon (Federal UST Tank?)

RP Identified: General Dynamics - Unclaimed

in GeoTracker

Potential Media Affected: Soil Current land use: Building Complex

Well Network: N/A

CLEANUP OVERSIGHT AGENCIES

LOS ANGELES RWQCB (REGION 4) - CASE #: I-10057

CASEWORKER: YUE RONG - SUPERVISOR: NONE SPECIFIED

Well Network. N/A

Possible Reasons Why This Case Is So Old

- No reports/documents/letters uploaded to GeoTracker
- Appears no site activities conducted
- Appears to have no oversight and RP involvement

NOTE: Data gueried from GeoTracker and reviewed in October 2010



ACTIVITIES REPORT	ACTIVITY TYPE FILTER: Sh	now All Activities
ACTION TYPE	<u>ACTION</u>	ACTION DATE
LEAK ACTION	Leak Discovery	3/1/1988
LEAK ACTION	Leak Reported	3/1/1988
ENFORCEMENT/ORDERS	Staff Letter	1/1/1965

Activities Conducted to Date Based on GeoTracker Info T0603703561

Assessment last 5 years

NONE REPORTED

Remediation last 5 years

NONE REPORTED

Assessment older than 5 years

NONE REPORTED

Remediation older than 5 years



- Review indicates:
 - No reports/documents/letters uploaded to GeoTracker
 - Cleanup Status History indicates site in remediation phase in 1991, no data for verification
 - Potential COC is other solvent or non-petroleum hydrocarbon (Federal UST Tank?)
- Discussion:
 - Next step: (1) evaluate the need for site assessment,
 was remediation completed? and/or (2) close case

MOBIL (T0603700063)

Parkway Calabasas, Monte Nido, CA 91302



Case Age: 22 years
Primary COC: Gasoline

RP Identified: Mobil Oil - Unclaimed in

GeoTracker

Potential Media Affected: Soil

Current land use: Golf Course (Calabasas Golf

and Country Club)

CLEANUP OVERSIGHT AGENCIES

LOS ANGELES COUNTY (LEAD)

CASEWORKER: JOHN AWUJO - SUPERVISOR: MANUEL R REGALADO
LOS ANGELES RWQCB (REGION 4) - CASE #: 030389-08

CASEWORKER: YUE RONG - SUPERVISOR: NONE SPECIFIED

Possible Reasons Why This Case Is So Old

- No reports/documents/letters uploaded to GeoTracker
- Appears no site activities conducted
- Appears to have no oversight and RP involvement

 ACTIVITIES REPORT
 ACTIVITY TYPE FILTER: Show All Activities

 ACTION TYPE
 ACTION

 LEAK ACTION
 Leak Reported
 5/6/1988

 LEAK ACTION
 Leak Discovery
 5/6/1988

NOTE: Data gueried from GeoTracker and reviewed in October 2010

Activities Conducted to Date Based on GeoTracker Info T0603700063

Assessment last 5 years

NONE REPORTED

Remediation last 5 years

NONE REPORTED

Assessment older than 5 years

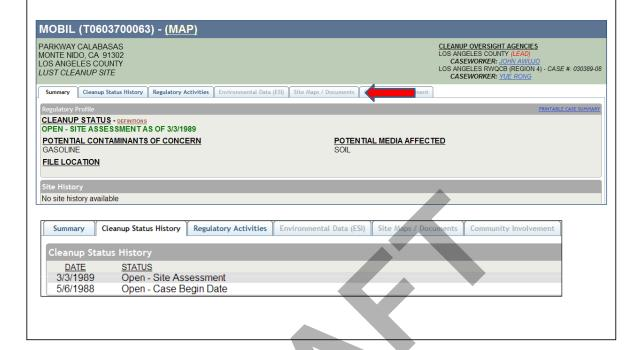
NONE REPORTED

Remediation older than 5 years

DRAFT: OCT 8, 2010 NOT UPDATED

IMPEDIMENTS TO CLOSURE T0603700063

as reported by regulatory agency



Review Conclusions T0603700063

- Review indicates:
 - No reports/documents/letters uploaded to GeoTracker
 - Site is a commercial area
 - Cleanup Status History indicates case opened in 1988, site assessment phase in 1989
- Discussion:
 - Next step: (1) evaluate the need for additional site assessment (any reports from 1989?), and/or (2) close case

RAY JACKSON TIRE CENTER (FORMER) (T0603746885)

3332 E. Florence Ave., Huntington Park, CA 90255



Case Age: 22 years

Primary COC: Gasoline, Waste Oil/Motor/Hydraulic/Lubricating

RP Identified: Michael J. Burk - Unclaimed in

GeoTracker

LEAK ACTION

Potential Media Affected: Under Investigation **Current land use:** Automotive (Impact Tire Svcs)

Well Network: N/A

CLEANUP OVERSIGHT AGENCIES

CLEANUP OVERSIGHT AGENCIES LOS ANGELES COUNTY (LEAD) CASEWORKER: RANI IYER - SUPERVISOR: MANUEL R REGALADO - SUPERVISOR NONE SPECIFIED CASEWORKER: MANUEL R LOS ANGELES RWQCB (REGION 4) CASEWORKER: YUE RONG - SUPERVISOR: NONE SPECIFIED

Possible Reasons Why This Case Is So Old

- No reports/documents/letters uploaded to GeoTracker
- Appears no site activities conducted
- Appears to have no oversight and RP involvement

ACTIVITIES REPORT ACTIVITY TYPE FILTER: Show All Activities <u>ACTION</u> ACTION TYPE LEAK ACTION Leak Reported 10/12/1988 CLEANUP ACTION 10/12/1988 Leak Discovery LEAK ACTION 9/28/1988

1/1/1965

<u>Leak Began</u>

NOTE: Data queried from GeoTracker and reviewed in October 2010

Activities Conducted to Date Based on GeoTracker Info T0603746885

Assessment last 5 years

NONE REPORTED

Remediation last 5 years

NONE REPORTED

Assessment older than 5 years

NONE REPORTED

Remediation older than 5 years



- Review indicates:
 - No reports/documents/letters uploaded to GeoTracker
 - Cleanup Status History indicates case begin in 1988, then Site Assessment phase in 2006
- Discussion:
 - Next step: (1) evaluate the need for site
 assessment, was site assessment performed in
 2006? and/or (2) close case

DON-A-VEE (T0603701587)

15337 Bellflower Blvd., Bellflower, CA 90706



Case Age: 22 years
Primary COC: Aviation

RP Identified: Isacc Inc - Unclaimed in

GeoTracker

Potential Media Affected: Soil Current land use: Residential

Well Network: N/A

CLEANUP OVERSIGHT AGENCIES

LOS ANGELES COUNTY (LEAD)

CASEWORKER: JOHN AWUJO - SUPERVISOR: MANUEL R REGALADO

LOS ANGELES RWQCB (REGION 4) - CASE #: 907060043

CASEWORKER: YUE RONG - SUPERVISOR: NONE SPECIFIED

Possible Reasons Why This Case Is So Old

- No reports/documents/letters uploaded to GeoTracker
- Appears no site activities conducted
- Appears to have no oversight and RP involvement



ACTIVITIES RE	PORT	ACTIVITY TY	PE FILTER: Show All Activities
ACTION TYPE	AC	TION	ACTION DATE
LEAK ACTION	<u>Le</u>	ak Discovery	1/30/1989
LEAK ACTION	<u>Le</u>	ak Reported	1/30/1989

NOTE: Data gueried from GeoTracker and reviewed in October 2010

Activities Conducted to Date Based on GeoTracker Info

Assessment last 5 years

NONE REPORTED

Remediation last 5 years

NONE REPORTED

Assessment older than 5 years

NONE REPORTED

Remediation older than 5 years



- Review indicates:
 - No reports/documents/letters uploaded to GeoTracker
 - Cleanup Status History indicates site assessment phase in 1989, no other data
 - Potential COC is aviation
- Discussion:
 - Next step: (1) evaluate the need for site assessment, and/or (2) close case

FMD BARLEY FLATS (T0603700104)

Star Route 2. La Canada-Flintridge, CA 91011



Case Age: 22 years Primary COC: Gasoline

RP Identified: State Dept of Transportation -

Unclaimed in GeoTracker Potential Media Affected: Soil

Current land use: Forest (Angeles National

CLEANUP OVERSIGHT AGENCIES

CLEANUP OVERSIGHT (SEAD)
LOS ANGELES COUNTY (LEAD)
CASEWORKER: JOHN AWUJO
LOS ANGELES RWQCB (REGION 4) - CASE #: 082092-02
CASEWORKER: YUE RONG - SUPERVISOR: NONE SPECIFIED

Possible Reasons Why This Case Is So Old • No reports/documents/letters uploaded

- to GeoTracker
- Appears no site activities conducted
- Appears to have no oversight and RP involvement



ACTIVITIES REPORT	ACTIVITY TYPE FILTER: Show All Activities	▼ Go
ACTION TYPE	ACTION	ACTION DATE
LEAK ACTION	Leak Reported	1/3/1989
ENFORCEMENT/ORDERS	* Historical Enforcement	1/1/1965

NOTE: Data queried from GeoTracker and reviewed in October 2010

Activities Conducted to Date Based on GeoTracker Info T0603700104

Assessment last 5 years

NONE REPORTED

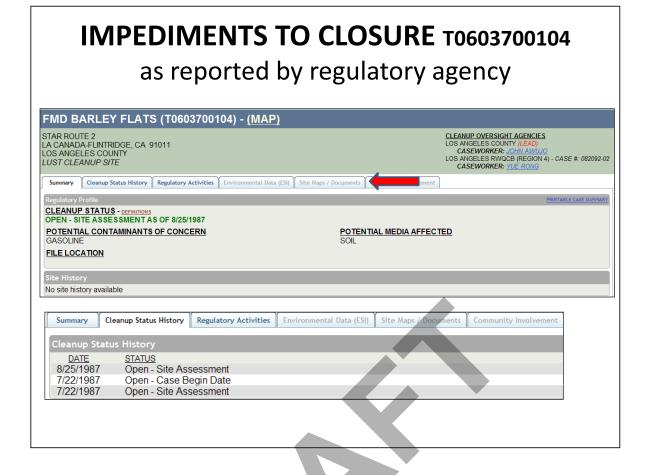
Remediation last 5 years

NONE REPORTED

Assessment older than 5 years

NONE REPORTED

Remediation older than 5 years



- Review indicates:
 - No reports/documents/letters uploaded to GeoTracker
 - Cleanup Status History indicates site opened in 1987, no records of work being performed
- Discussion:
 - Next step: (1) evaluate the need for site assessment, and/or (2) close case

TEXACO (T0603704685)

19008 Normandie Ave S., Carson, CA 90502



Case Age: 22 years

Primary COC: Gasoline, Waste Oil/Motor/Hydraulic/Lubricating

RP Identified: Texaco Refining & Marketing -

Unclaimed in GeoTracker

Potential Media Affected: Soil Current land use: Gas Station (Shell)

Well Network: N/A

CLEANUP OVERSIGHT AGENCIES

CLEANUP OVERSIGHT AGENUES
LOS ANGELES COUNTY (LEAD) - CASE #: 005439-005640

CASEWORKER: ALBERTO GRAJEDA - SUPERVISOR: MANUEL R REGALADO
LOS ANGELES RWQCB (REGION 4) - CASE #: R-05640

CASEWORKER: YUE RONG - SUPERVISOR: NONE SPECIFIED

Possible Reasons Why This Case Is So Old

- No reports/documents/letters uploaded to GeoTracker
- Appears no site activities conducted
- Appears to have no oversight and RP involvement

NOTE: Data queried from GeoTracker and reviewed in October 2010



ACTIVITIES REPORT	ACTIVITY TYPE F	ILTER: Show All Activities
ACTION TYPE	ACTION	ACTION DATE
LEAK ACTION	Leak Reported	3/21/1989
LEAK ACTION	Leak Discovery	2/23/1989
LEAK ACTION	Leak Stopped	2/23/1989

Activities Conducted to Date Based on GeoTracker Info T0603704685

Assessment last 5 years

NONE REPORTED

Remediation last 5 years

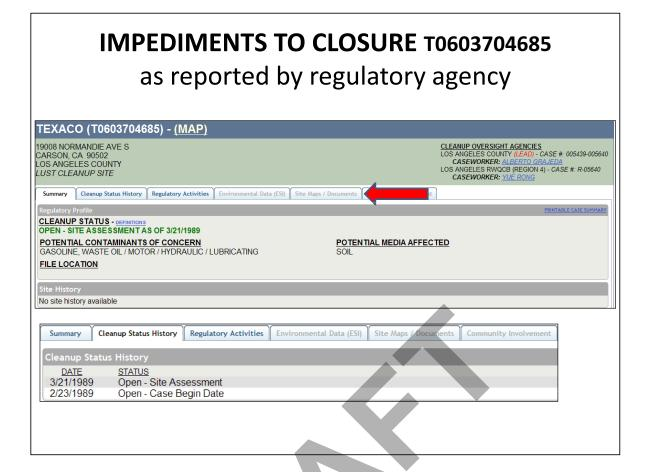
NONE REPORTED

Assessment older than 5 years

NONE REPORTED

Remediation older than 5 years

DRAFT: OCT 8, 2010 NOT UPDATED

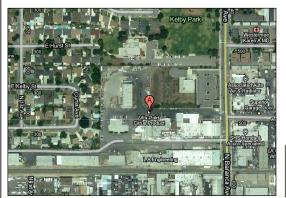


Review Conclusions T0603704685

- Review indicates:
 - No reports/documents/letters uploaded to GeoTracker
 - Site is a commercial area
 - Cleanup Status History indicates site opened in 1989, no record of work being performed
- Discussion:
 - Next step: (1) evaluate the need for site assessment, and/or (2) close case

VITA-PART CITRUS PRODUCTS (T0603704895)

707 Barranca Ave N., Covina, CA 91723



Case Age: 22 years **Primary COC:** Diesel

RP Identified: Vita-Part Citrus Products Co -

Unclaimed in GeoTracker

Potential Media Affected: Soil

Current land use: Industrial (Vita-Pakt Citrus

Product)

Well Network: N/A

CLEANUP OVERSIGHT AGENCIES

LOS ANGELES COUNTY (LEAD)

CASEWORKER: JOHN AWUJO
- SUPERVISOR: MANUEL R REGALADO
LOS ANGELES RWQCB (REGION 4) - CASE #: R-10024

CASEWORKER: YUE RONG - SUPERVISOR: NONE SPECIFIED

Possible Reasons Why This Case Is So Old

- No reports/documents/letters uploaded to GeoTracker
- Appears no site activities conducted
- Appears to have no oversight and RP involvement

ACTIVITIES REPORT	ACTIVITY TYPE I	FILTER: Show All Activities
ACTION TYPE	ACTION	ACTION DATE
LEAK ACTION	Leak Reported	3/27/1989
LEAK ACTION	Leak Discovery	3/7/1989
LEAK ACTION	Leak Stopped	3/7/1989

NOTE: Data queried from GeoTracker and reviewed in October 2010

Activities Conducted to Date Based on GeoTracker Info T0603704895

Assessment last 5 years

NONE REPORTED

Remediation last 5 years

NONE REPORTED

Assessment older than 5 years

NONE REPORTED

Remediation older than 5 years



- Review indicates:
 - No reports/documents/letters uploaded to GeoTracker
 - Site is a commercial area
 - Cleanup Status History indicates opened in 1989, no other work since
- Discussion:
 - Next step: (1) evaluate the need for site assessment, and/or (2) close case

CITY OF LANCASTER (T0603700287)

44733 Sierra Hwy N., Lancaster, CA 93534



Case Age: 20 years **Primary COC:** Unlisted

RP Identified: City of Lancaster - Unclaimed in

GeoTracker

Potential Media Affected: Under Investigation Current land use: Automotive (Five Star Auto

Body)

Well Network: N/A

CLEANUP OVERSIGHT AGENCIES

LOS ANGELES COUNTY (LEAD)

CASEWORKER: Manual Regalado - SUPERVISOR: NONE SPECIFIED

LAHONTAN RWQCB (REGION 6V) - CASE #: 6B1900259T

CASEWORKER: OMAR PACHECO - SUPERVISOR: CINDI MITTON

Possible Reasons Why This Case Is So Old

- No reports/documents/letters uploaded to GeoTracker
- Appears no site activities conducted
- Appears to have no oversight and RP involvement



ACTION TYPE ACTION ACTION DATE RECEIVED / ISSUE DATE ACTION DESCRIPTION	
ENFORCEMENT/ORDERS Staff Letter 4/3/2002 4/3/2002 AEO-signed mass mailed letter reminding RP of EDF submittal requirement processing the state of th	r AB 2886
LEAK ACTION Leak Reported 9/25/1990	

NOTE: Data queried from GeoTracker and reviewed in October 2010

Activities Conducted to Date Based on GeoTracker Info T0603700287

Assessment last 5 years

NONE REPORTED

Remediation last 5 years

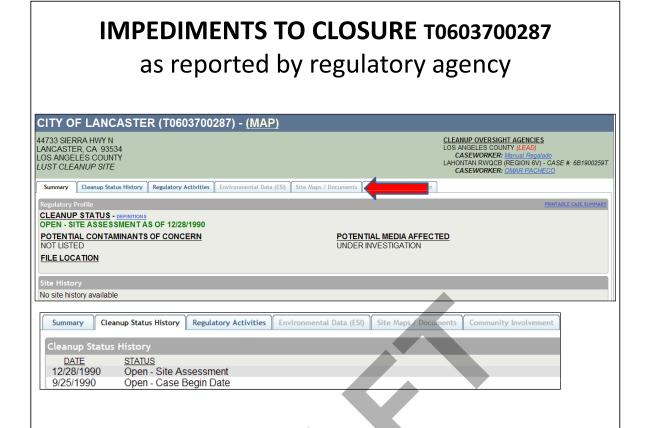
NONE REPORTED

Assessment older than 5 years

NONE REPORTED

Remediation older than 5 years

DRAFT: OCT 8, 2010 NOT UPDATED



Review Conclusions T0603700287

- Review indicates:
 - No reports/documents/letters uploaded to GeoTracker
 - Site is a commercial area
 - Cleanup Status History indicates a site assessment phase in 1990, letter to RP in 2002
 - Potential COC is not listed
- Discussion:
 - Next step: (1) evaluate the need for site assessment, and/or (2) close case

CYNTHIA E COLEMAN PROPERTY (T0603700115)

Alameda St & Palmer St., Compton, CA 90220



Case Age: 20 years
Primary COC: Gasoline

RP Identified: City of Compton - Unclaimed in

GeoTracker

Potential Media Affected: Soil Current land use: Appears Vacant (?)

CLEANUP OVERSIGHT AGENCIES
LOS ANGELES COUNTY (LEAD)

CASEWORKER: JOHN AWUJO - SUPERVISOR: MANUEL R REGALADO LOS ANGELES RWQCB (REGION 4) - CASE #: 100390-11

CASEWORKER: YUE RONG - SUPERVISOR: NONE SPECIFIED

Possible Reasons Why This Case Is So Old

- No reports/documents/letters uploaded to GeoTracker
- Appears no site activities conducted
- Appears to have no oversight and RP involvement

8	and date
	The state of the s

ACTIVITIES REPORT	ACTIVITY TYPE FILTER:	Show All Activities
ACTION TYPE	ACTION	ACTION DATE
LEAK ACTION	Leak Reported	7/24/1990
LEAK ACTION	<u>Leak Discovery</u>	6/18/1990
LEAK ACTION	<u>Leak Stopped</u>	6/18/1990

NOTE: Data queried from GeoTracker and reviewed in October 2010

Activities Conducted to Date Based on GeoTracker Info T0603700115

Assessment last 5 years

NONE REPORTED

Remediation last 5 years

NONE REPORTED

Assessment older than 5 years

NONE REPORTED

Remediation older than 5 years

DRAFT: OCT 8, 2010 NOT UPDATED



Review Conclusions T0603700115

- Review indicates:
 - No reports/documents/letters uploaded to GeoTracker
 - Site is a commercial area
 - Cleanup Status History indicates site open in 1990, no work performed since
- Discussion:
 - Next step: (1) evaluate the need for site assessment, and/or (2) close case

GATX TERMINALS CORP (T0603702698)

2000 Sepulveda Blvd E., Carson, CA 90745



Case Age: 20 years (24 years from original

date opened)

Primary COC: Waste

Oil/Motor/Hydraulic/Lubricating

RP Identified: GATX Terminals Corp —

Unclaimed in GeoTracker

Potential Media Affected: Soil Current land use: Kinder Morgan Terminals

Well Network: N/A

Possible Reasons Why This Case Is So Old

- No reports/documents/letters uploaded to GeoTracker
- Appears no site activities conducted
- Appears to have no oversight and RP involvement

NOTE: Data queried from GeoTracker and reviewed in October 2010



ACTIVITIES REPORT	ACTIVITY TYPE FILTER: Sho	w All Activities 🔻 🕝
ACTION TYPE	<u>ACTION</u>	ACTION DATE
LEAK ACTION	Leak Reported	10/29/1990
LEAK ACTION	Leak Discovery	9/12/1990
LEAK ACTION	Leak Stopped	9/12/1990
ENFORCEMENT/ORDERS	Staff Letter	1/1/1965

Activities Conducted to Date Based on GeoTracker Info

Assessment last 5 years

NONE REPORTED

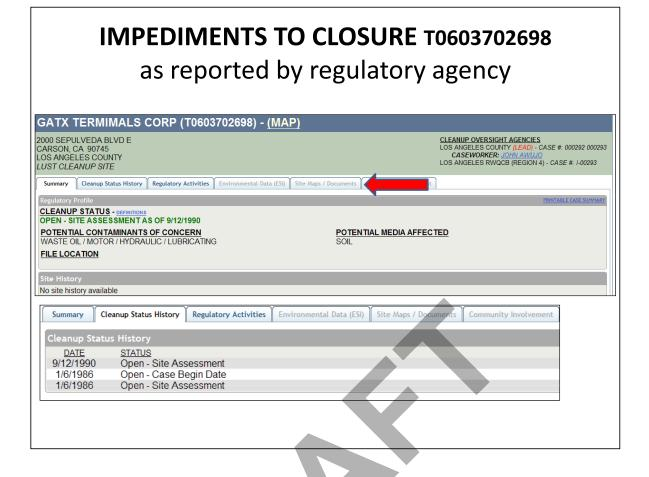
Remediation last 5 years

NONE REPORTED

Assessment older than 5 years

NONE REPORTED

Remediation older than 5 years



- Review indicates:
 - No reports/documents/letters uploaded to GeoTracker
 - Site is a commercial area
 - Site appears to have had no assessment work
- Discussion:
 - Next step: (1) evaluate the need for site assessment, and/or (2) close case

IMPERIAL PAVING CO. INC. (T0603702960) 13555 Imperial Hwy E., Whittier, CA 90605



Case Age: 20 years (files says closed in 91, re-

opened in 2001, only 9 years old?)

Primary COC: Gasoline

RP Identified: Imperial Paving Co Inc - Unclaimed

in GeoTracker

LEAK ACTION

LEAK ACTION

LEAK ACTION

Potential Media Affected: Soil

Current land use: Industrial (Imperial Paving Co.)

Well Network: N/A

CLEANUP OVERSIGHT AGENCIES

LOS ANGELES COUNTY (LEAD)

CASEWORKER: JOHN AWUJO - SUPERVISOR: MANUEL R REGALADO
LOS ANGELES RWQCB (REGION 4) - CASE # 1-04013

SUPERVISOR: NONE SPECIFIED

Leak Reported

Leak Discovery

Possible Reasons Why This Case Is So Old

- No reports/documents/letters uploaded to GeoTracker
- Appears no site activities conducted
- Appears to have no oversight and RP involvement
- Case may only be 9 years old, re-opened in 2001?

ACTIVITIES REPOR

8/2/1990

7/12/1990

NOTE: Data queried from GeoTracker and reviewed in October 2010

Activities Conducted to Date Based on GeoTracker Info T0603702960

Assessment last 5 years

NONE REPORTED

Remediation last 5 years

NONE REPORTED

Assessment older than 5 years

NONE REPORTED

Remediation older than 5 years



- Review indicates:
 - No reports/documents/letters uploaded to GeoTracker
 - Cleanup Status History indicates case closed in 1991, re-opened in 2001, need to verify
- Discussion:
 - Next step: (1) evaluate the need for site assessment, and/or (2) close case

LOS ANGELES DIE MOLD (T0603700031)

1942 Rosemead Blvd N., South El Monte, CA 91733



Case Age: 20 years

Primary COC: Waste Oil / Motor / Hydraulic/

Lubricating

RP Identified: Los Angeles Die Mold -

Unclaimed in GeoTracker

Potential Media Affected: Other GW (Uses

Other Than Drinking Water)

Current land use: Industrial (Gingde USA Intl.

Co.)

Possible Reasons Why This Case Is So Old

- No reports/documents/letters uploaded to GeoTracker
- Appears no site activities conducted
- Appears to have no oversight and RP involvement

NOTE: Data gueried from GeoTracker and reviewed in October 2010



ACTIVITIES REPORT	ACTIVITY TYPE F	ILTER: Show All Activities
ACTION TYPE	ACTION	ACTION DATE
LEAK ACTION	Leak Reported	3/12/1990
LEAK ACTION	Leak Discovery	2/7/1989
LEAK ACTION	<u>Leak Stopped</u>	2/7/1989

Activities Conducted to Date Based on GeoTracker Info T0603700031

Assessment last 5 years

NONE REPORTED

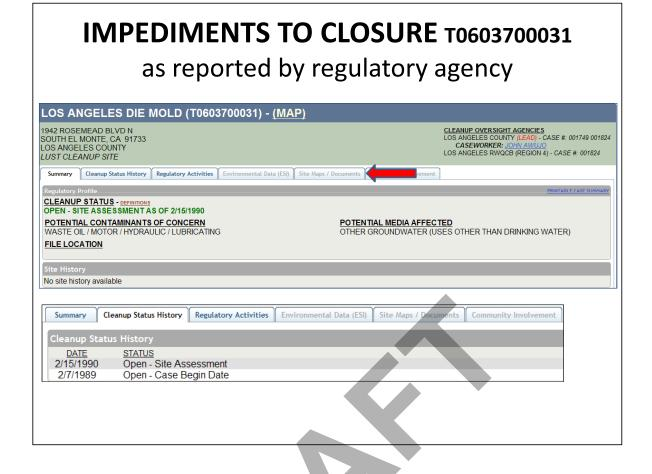
Remediation last 5 years

NONE REPORTED

Assessment older than 5 years

NONE REPORTED

Remediation older than 5 years



- Review indicates:
 - No reports/documents/letters uploaded to GeoTracker
 - Case Summary in GeoTracker indicates case was discovered through subsurface monitoring in 1989
 - Cleanup Status History indicates a site assessment in 1990
- Discussion:
 - Next step: (1) need for site assessment should be evaluated, and/or (2) close case

MOBIL #11-MAF (T0603704641)

21700 Vermont Ave S., Carson, CA 90502



Case Age: 20 years
Primary COC: Gasoline

RP Identified: Mobil - Unclaimed in GeoTracker

Potential Media Affected: Soil

Current land use: Gas Station(Lee's Mobil)

Well Network: N/A

CLEANUP OVERSIGHT AGENCIES

LOS ANGELES COUNTY (LEAD)

CASEWORKER: JOHN AWUJO
LOS ANGELES RWQCB (REGION 4) - CASE #: R-04331

Mobil Control of the Control of the

ACTIVITIES REPORT	ACTIVITY TYPE FILTER:	Show All Activities
ACTION TYPE AC	CTION	ACTION DATE
LEAK ACTION Le	eak Discovery	9/18/1990
LEAK ACTION Le	eak Stopped	9/18/1990
LEAK ACTION Le	eak Reported	9/18/1990

Possible Reasons Why This Case Is So Old

- No reports/documents/letters uploaded to GeoTracker
- Appears no site activities conducted
- Appears to have no oversight and RP involvement

NOTE: Data gueried from GeoTracker and reviewed in October 2010

Activities Conducted to Date Based on GeoTracker Info T0603704641

Assessment last 5 years

NONE REPORTED

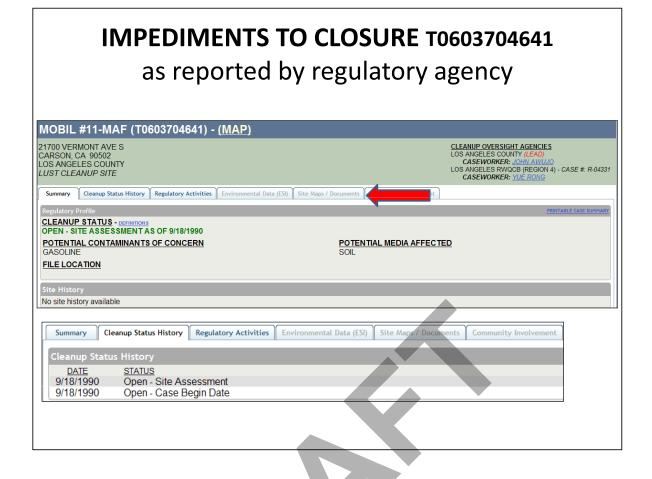
Remediation last 5 years

NONE REPORTED

Assessment older than 5 years

NONE REPORTED

Remediation older than 5 years



- Review indicates:
 - No reports/documents/letters uploaded to GeoTracker
 - Site is currently an active gas station
 - Cleanup Status History indicates a site assessment in 1900
- Discussion:
 - Next step: (1) need for site assessment should be evaluated, and/or (2) close case

MONTEREY MEAT COMPANY (T0603700094)

890 Flores de Oro. South Pasadena, CA 91030



Case Age: 20 years Primary COC: Gasoline

RP Identified: Monterey Meat Co - Unclaimed

in GeoTracker

Potential Media Affected: Soil

Current land use: Residential (Tennis Court)

CLEANUP OVERSIGHT AGENCIES

LOS ANGELES COUNTY (LEAD) - CASE #: 1111

CASEWORKER: JOHN AWUJO - SUPERVISOR: MANUEL R REGALADO
LOS ANGELES RWQCB (REGION 4) - CASE #: 062091-26

Possible Reasons Why This Case Is So Old

- No reports/documents/letters uploaded to GeoTracker
- Appears no site activities conducted
- Appears to have no oversight and RP involvement

ACTIVITIES REPORT	ACTIVITY TYPE F	ACTIVITY TYPE FILTER: Show All Activities	
ACTION TYPE	ACTION	ACTION DATE	
LEAK ACTION	Leak Reported	11/19/1990	
LEAK ACTION	Leak Discovery	11/19/1990	

NOTE: Data queried from GeoTracker and reviewed in October 2010

Activities Conducted to Date Based on GeoTracker Info T0603700094

Assessment last 5 years

NONE REPORTED

Remediation last 5 years

NONE REPORTED

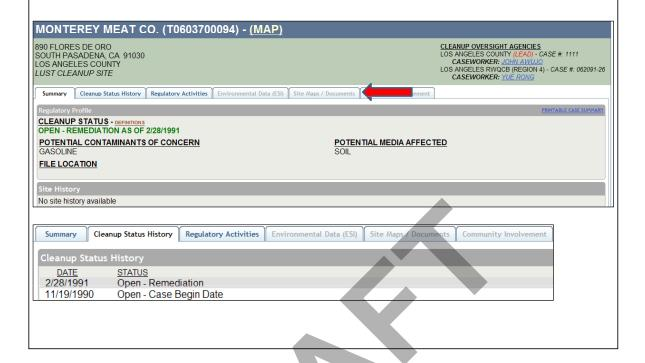
Assessment older than 5 years

NONE REPORTED

Remediation older than 5 years

DRAFT: OCT 8, 2010 NOT UPDATED

as reported by regulatory agency



Review Conclusions T0603700094

- Review indicates:
 - No reports/documents/letters uploaded to GeoTracker
 - According to address in GeoTracker, site is currently a tennis court in a residential area
 - Cleanup Status History indicates remediation in 1991
- Discussion:
 - Next step: (1) check site address, (2) need for site assessment, and/or (3) close case

PRESTOH WEED CONTROL (T0603700212)

12363 Whittier Blvd. Whittier, CA 90602



Case Age: 21 years **Primary COC:** Aviation

RP Identified: Union Pacific Corp -

Unclaimed in GeoTracker

Potential Media Affected: Soil Current land use: Vacant?

Well Network: N/A

CLEANUP OVERSIGHT AGENCIES
LOS ANGELES COUNTY (LEAD)
CASEWORKER: JOHN AWUJO - SUPERVISOR: MANUEL R REGALADO OS ANGELES RWQCB (REGION 4) - CASE #: 121389-08

CASEWORKER: YU

Possible Reasons Why This Case Is So Old

- No reports/documents/letters uploaded to GeoTracker
- Appears no site activities conducted
- Appears to have no oversight and RP involvement



ACTIVITIES RE	PORT	ACTIVITY TY	PE FILTER: Show All Activities	T
ACTION TYPE	<u>AC</u>	PION	ACTION DATE	
LEAK ACTION	Lea	k Reported	11/27/1989	

NOTE: Data queried from GeoTracker and reviewed in October 2010

Activities Conducted to Date Based on GeoTracker Info T0603700212

Assessment last 5 years

NONE REPORTED

Remediation last 5 years

NONE REPORTED

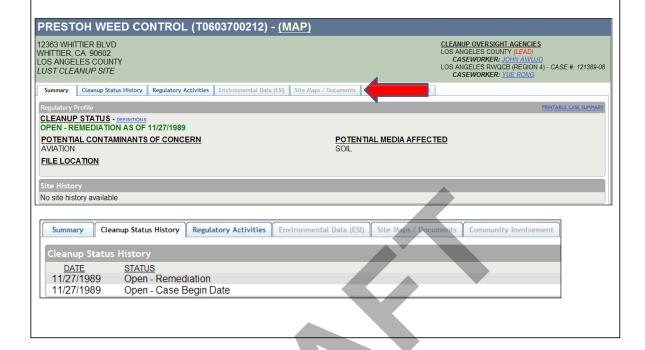
Assessment older than 5 years

NONE REPORTED

Remediation older than 5 years

DRAFT: OCT 8, 2010 NOT UPDATED

as reported by regulatory agency

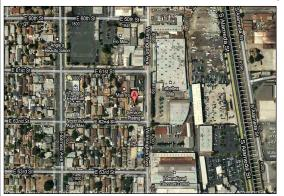


Review Conclusions T0603700212

- Review indicates:
 - No reports/documents/letters uploaded to GeoTracker
 - Site appears to be a vacant lot
 - Cleanup Status History indicates remediation in 1989
 - Potential COC is aviation
- Discussion:
 - Next step: (1) evaluate need for site assessment,
 and/or (2) close case

SERVICE PLATING COMPANY INC (T0603702754)

1855 062nd St E., Florence, CA 90001



Case Age: 20 years **Primary COC:** Aviation

RP Identified: Service Plating Co Inc -

Unclaimed in GeoTracker

Potential Media Affected: Soil

Current land use: Industrial (Service Plating

Company Inc) Well Network: N/A

CLEANUP OVERSIGHT AGENCIES

LOS ANGELES COUNTY (LEAD) - CASE #: 001062-001113

CASEWORKER: JOHN AWUJO - SUPERVISOR: MANUEL R REGALADO

LOS ANGELES RWQCB (REGION 4) - CASE #: CASEWORKER: YUE RONG - SUPERVIS





ACTIVITIES REPORT	ACTIVITY TYPE FILT	ER: Show All Activities
ACTION TYPE	ACTION	ACTION DATE
LEAK ACTION	Leak Reported	5/3/1990
LEAK ACTION	<u>Leak Discovery</u>	4/10/1990
LEAK ACTION	Leak Stopped	4/10/1990

Possible Reasons Why This Case Is So Old

- No reports/documents/letters uploaded to GeoTracker
- Appears no site activities conducted
- Appears to have no oversight and RP involvement

NOTE: Data queried from GeoTracker and reviewed in October 2010

Activities Conducted to Date Based on GeoTracker Info T0603702754

Assessment last 5 years

NONE REPORTED

Remediation last 5 years

NONE REPORTED

Assessment older than 5 years

NONE REPORTED

Remediation older than 5 years

DRAFT: OCT 8, 2010 NOT UPDATED



Review Conclusions T0603702754

- Review indicates:
 - No reports/documents/letters uploaded to GeoTracker
 - Site appears to be an industrial area
 - Cleanup Status History indicates a site assessment in 1990
 - Potential COC is aviation
- Discussion:
 - Next step: (1) evaluate the need for site assessment,
 and/or (2) close case

SOPP CHEVROLET (T0603705259)

5721 Pacific Blvd., Huntington Park, CA 90255



Case Age: 20 years
Primary COC: Gasoline

RP Identified: Sopp Chevrolet - Unclaimed in

GeoTracker

Potential Media Affected: Soil

Current land use: Commercial (Sopp Truck

Center)

Well Network: N/A

CLEANUP OVERSIGHT AGENCIES

LOS ANGELES COUNTY (LEAD)

CASEWORKER: PHILLIP GHARIBIANS-TABRIZI - SUPERVISOR: MANUEL R REGALADO

LOS ANGELES RWQCB (REGION 4) - CASE #: R-15642

CASEWORKER: YUE RONG - SUPERVISOR: NONE SPECIFIED

Possible Reasons Why This Case Is So Old

- No reports/documents/letters uploaded to GeoTracker
- Appears no site activities conducted
- Appears to have no oversight and RP involvement



ACTIVITIES REPORT	ACTIVITY TYPE FILTER:	Show All Activities
ACTION TYPE	ACTION	ACTION DATE
LEAK ACTION	Leak Reported	9/13/1990
LEAK ACTION	Leak Discovery	8/20/1990
LEAK ACTION	Leak Stopped	8/20/1990

NOTE: Data queried from GeoTracker and reviewed in October 2010

Activities Conducted to Date Based on GeoTracker Info T0603705259

Assessment last 5 years

NONE REPORTED

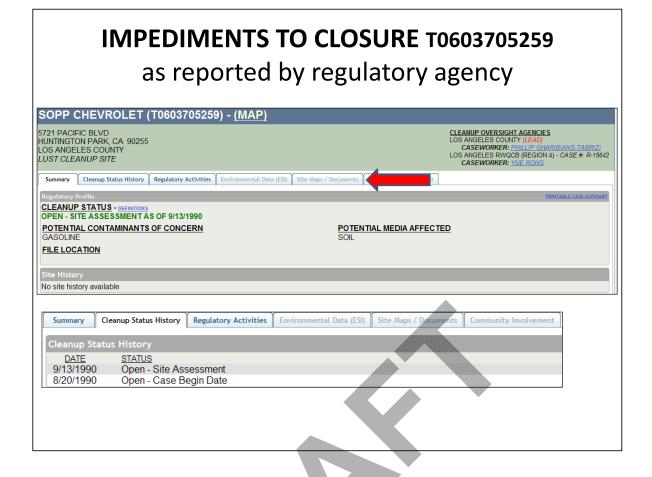
Remediation last 5 years

NONE REPORTED

Assessment older than 5 years

NONE REPORTED

Remediation older than 5 years



- Review indicates:
 - No reports/documents/letters uploaded to GeoTracker
 - Site is currently a commercial area
 - Cleanup Status History in GeoTracker indicates assessment in 1990
- Discussion:
 - Next step: (1) evaluate the need for site assessment, and/or (2) close case

USDA FOREST SERVICE (T0603700202)

Angeles Crest Hwy., La Canada-Flintridge, CA 91011



Case Age: 20 years **Primary COC:** Gasoline

RP Identified: USDA Forest Service -

Unclaimed in GeoTracker Potential Media Affected: Soil Current land use: Residential NOTE: Duplicate of T0603700204?

CLEANUP OVERSIGHT AGENCIES

OS ANGELES COUNTY (LEAD)

CASEWORKER: JOHN AWUJO - SUPERVISOR: MANUEL R REGALADO OS ANGELES RWQCB (REGION 4) - CASE #: 120590-08



ACTIVITIES REPORT	ACTIVITY TYPE FILTER: Show All Activities	▼ Go	
ACTION TYPE	ACTION	ACTION DATE	
LEAK ACTION	Leak Reported	8/28/1990	
LEAK ACTION	Leak Discovery	8/4/1990	
LEAK ACTION	Leak Stopped	8/4/1990	
ENFORCEMENT/ORDERS	* Historical Enforcement	1/1/1965	

Possible Reasons Why This Case Is So Old

- No reports/documents/letters uploaded to GeoTracker
- Appears no site activities conducted
- Appears to have no oversight and RP involvement
- Government RP -- funding issues?

NOTE: Data queried from GeoTracker and reviewed in October 2010

Activities Conducted to Date Based on GeoTracker Info T0603700202

Assessment last 5 years

NONE REPORTED

Remediation last 5 years

NONE REPORTED

Assessment older than 5 years

NONE REPORTED

Remediation older than 5 years

DRAFT: OCT 8, 2010 NOT UPDATED

IMPEDIMENTS TO CLOSURE T0603700202 as reported by regulatory agency USDA FOREST SERVICE (T0603700202) - (MAP) CLEANUP OVERSIGHT AGENCIES LOS ANGELES COUNTY (LEAD) CASEWORKER: JOHN AWUJO LOS ANGELES RIVOCS (REGION 4) - CASE #: 120590-08 CASEWORKER: YUE RONG ANGELES CREST HWY LA CANADA-FLINTRIDGE, CA 91011 LOS ANGELES COUNTY LUST CLEANUP SITE mary Cleanup Status History Regulatory Activities Envi CLEANUP STATUS - DEFIN OPEN - SITE ASSESSMENT AS OF 7/3/1990 POTENTIAL CONTAMINANTS OF CONCERN POTENTIAL MEDIA AFFECTED FILE LOCATION No site history available Cleanup Status History Regulatory Activities **STATUS** DATE 7/3/1990 Open - Site Assessment 7/3/1990 Open - Case Begin Date

Review Conclusions T0603700202

- Review indicates:
 - No reports/documents/letters uploaded to GeoTracker
 - Site appears to be residential
 - RP is USDA Forest Service
 - Cleanup Status History indicates a site assessment in 1990
- Discussion:
 - Next step: (1) Evalute need for site assessment, and/or (2) close case, (3) check if duplicate of T0603700204

USDA FOREST SERVICE, OAK GROVE (T0603700204)

Oak Grove Dr N., La Canada-Flintridge, CA 91011



Case Age: 20 years
Primary COC: Gasoline

RP Identified: USDA Forest Service Potential Media Affected: Soil Current land use: Residential NOTE: Duplicate of T0603700202?

CLEANUP OVERSIGHT AGENCIES
LOS ANGELES COUNTY (LEAD)

CASEWORKER: <u>JOHN AWUJO</u> - SUPERVISOR: MANUEL R REGALADO LOS ANGELES RWQCB (REGION 4) - CASE #. 120590-24 CASEWORKER: <u>YUE RONG</u> - SUPERVISOR: NONE SPECIFIED



ACTIVITIES REPORT ACTIVITY TYPE FILTER: Show All Activities ACTION TYPE ACTION Leak Discovery B/4/1990 LEAK ACTION Leak Stopped B/4/1990 Leak ACTION Leak Reported ENFORCEMENT/ORDERS * Historical Enforcement 1/1/1965

Possible Reasons Why This Case Is So Old

- No reports/documents/letters uploaded to GeoTracker
- Appears no site activities conducted
- Appears to have no oversight and RP involvement
- Government RP -- funding issues?

NOTE: Data gueried from GeoTracker and reviewed in October 2010

Activities Conducted to Date Based on GeoTracker Info T0603700204

Assessment last 5 years

NONE REPORTED

Remediation last 5 years

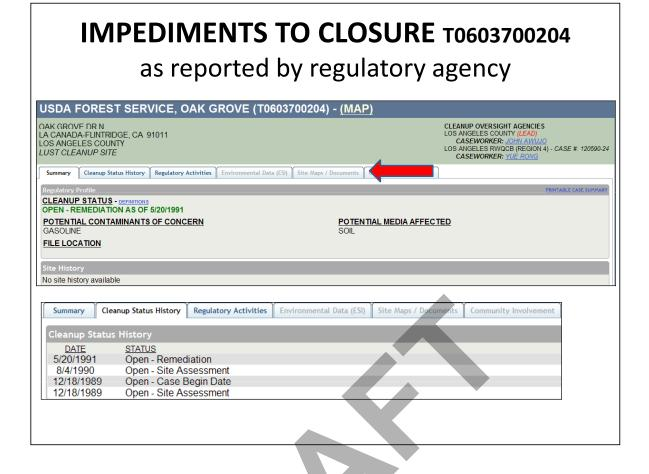
NONE REPORTED

Assessment older than 5 years

NONE REPORTED

Remediation older than 5 years

DRAFT: OCT 8, 2010 NOT UPDATED



Review Conclusions T0603700204

- Review indicates:
 - No reports/documents/letters uploaded to GeoTracker
 - Site appears to be residential
 - RP is USDA Forest Service
 - Cleanup Status History indicates site assessment in 1989 and 1990, and remediation in 1991
- Discussion:
 - Next step: (1) need for site assessment, and/or (2)
 close case, (3) check if duplicate of T0603700202

EAST LOS ANGELES SHERIFF ST. (T0603704650)

5019 003rd St E., East Lost Angeles, CA 90022



Case Age: 20 years Primary COC: Gasoline

RP Identified: Blank - Unclaimed in GeoTracker

Potential Media Affected: Soil

Current land use: Law Enforcement (LA County

Sheriff)

Well Network: N/A

CLEANUP OVERSIGHT AGENCIES

LOS ANGELES COUNTY (LEAD)

CASEWORKER: JOHN AWUJO
LOS ANGELES RWQCB (REGION 4) - CASE #: R-04331

LEAK ACTION

Possible Reasons Why This Case Is So Old • No reports/documents/letters uploaded to

- GeoTracker
- Appears no site activities conducted
- Appears to have no oversight and RP involvement
- Government entity site -- funding issues?

NOTE: Data queried from GeoTracker and reviewed in October 2010



6/1/1989

Leak Stopped

Activities Conducted to Date Based on GeoTracker Info T0603704650

Assessment last 5 years

NONE REPORTED

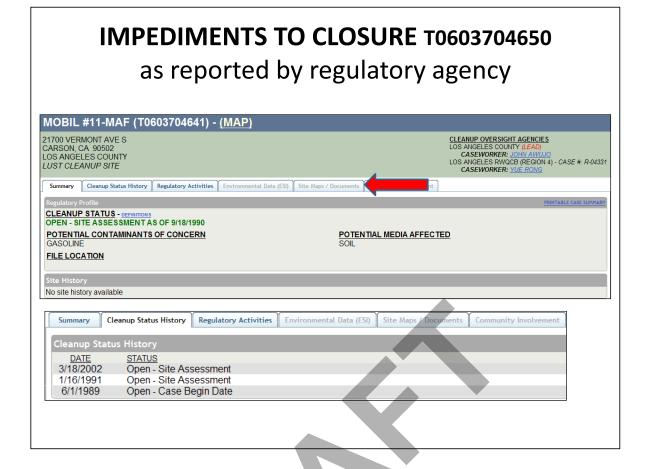
Remediation last 5 years

NONE REPORTED

Assessment older than 5 years

NONE REPORTED

Remediation older than 5 years



- Review indicates:
 - No reports/documents/letters uploaded to GeoTracker
 - Cleanup Status History in GeoTracker indicates site assessment conducted in 1991 and 2002
- Discussion:
 - Next step: (1) evaluate the need for site assessment, and/or (2) close case

HACIENDA GOLF CLUB (T0603702972)

718 East Rd E., La Habra Heights, CA 90631



Possible Reasons Why This Case Is So Old

- No reports/documents/letters uploaded to GeoTracker
- Appears no site activities conducted
- Appears to have no oversight and RP involvement

Case Age: 19 years Primary COC: Gasoline

RP Identified: Hacienda Golf Club - Unclaimed

in GeoTracker

Potential Media Affected: Soil

Current land use: Recreation (Hacienda Golf

Club)

Well Network: N/A

CLEANUP OVERSIGHT AGENCIES

LOS ANGELES COUNTY (LEAD) - CASE #: L509635

CASEWORKER: JOHN AWULO - SUPERVISOR: MANUEL R REGALADO

LOS ANGELES RWQCB (REGION 4) - CASE #: I-04282

CASEWORKER: YUE RONG - SUPERVISOR: NONE SPECIFIED



ACTIVITIES REPORT	ACTIVITY TYPE F	ILTER: Show All Activities
ACTION TYPE	ACTION	ACTION DATE
LEAK ACTION	Leak Reported	8/27/1991
LEAK ACTION	Leak Discovery	2/26/1991
LEAK ACTION	Leak Stopped	2/26/1991

NOTE: Data queried from GeoTracker and reviewed in October 2010

Activities Conducted to Date Based on GeoTracker Info

Assessment last 5 years

NONE REPORTED

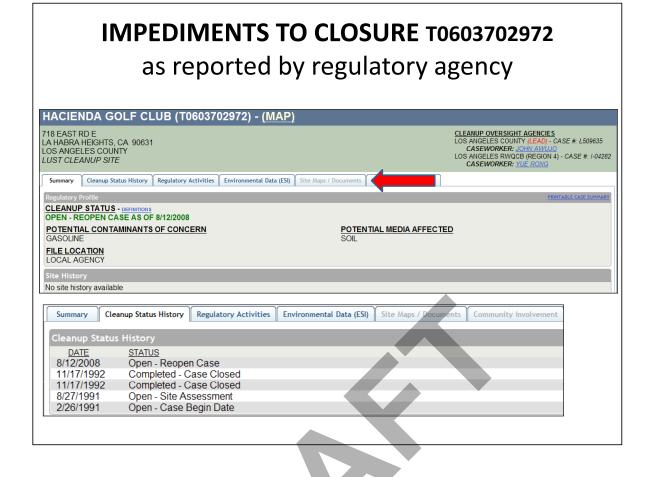
Remediation last 5 years

NONE REPORTED

Assessment older than 5 years

NONE REPORTED

Remediation older than 5 years



- Review indicates:
 - No reports/documents/letters uploaded to GeoTracker
 - Site is a golf club
 - Cleanup Status History indicates site assessment in 1991, case closed in 1992, and reopened in 2008
- Discussion:
 - Next step: (1) evaluate need for additional site assessment, and/or (2) close case, (3) what evidence led to case being re-opened?

OSHMAN'S SPORTING GOODS (T0603702892)

14901 Hawthorne Blvd., Lawndale, CA 90260



Case Age: 19 years

Primary COC: Waste Oil / Motor / Hydraulic /

Lubricating

RP Identified: Oshman's Sporting Goods -

Unclaimed in GeoTracker

Potential Media Affected: Soil

Current land use: Commercial (99 Cents Only

Stores)

Well Network: N/A

CLEANUP OVERSIGHT AGENCIES

S ANGELES COUNTY (LEAD) CASEWORKER: <u>|HEANACHO_OFO</u> - SUPERVISOR: MANUEL R REGALADO LOS ANGELES RWQCB (REGION 4) - CASE #: I-03120

CASEWORKER: YUE RONG - SUPERVISOR: NONE SPECIFIED

Possible Reasons Why This Case Is So Old

- No reports/documents/letters uploaded to GeoTracker
- Appears no site activities conducted
- Appears to have no oversight and RP involvement

NOTE: Data gueried from GeoTracker and reviewed in October 2010

			The same of the sa
	ACTIVITIES REPORT	ACTIVITY TYPE	FILTER: Show All Activities
	ACTION TYPE	ACTION	ACTION DATE
	LEAK ACTION	Leak Reported	8/28/1991
	LEAK ACTION	Leak Discovery	3/13/1991
Ь	LEAK ACTION	Leak Stopped	3/13/1991

Activities Conducted to Date Based on GeoTracker Info T0603702892

Assessment last 5 years

NONE REPORTED

Remediation last 5 years

NONE REPORTED

Assessment older than 5 years

NONE REPORTED

Remediation older than 5 years



Review indicates:

STATUS

Open - Site Assessment

Open - Case Begin Date

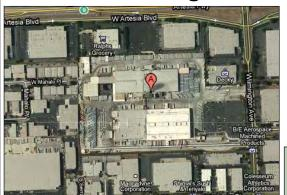
8/28/1991

3/13/1991

- No reports/documents/letters uploaded to GeoTracker
- Site appears to be a commercial area
- Cleanup Status History indicates a site assessment in 1991
- Discussion:
 - Next step: (1) evaluate the need for site assessment, and/or (2) close case

RALPHS GROCERY COMPANY (T0603704023)

2201 Wilmington Ave S., Compton, CA 90220



Case Age: 19 years
Primary COC: Gasoline

RP Identified: Ralphs Grocery Co - Unclaimed

in GeoTracker

Potential Media Affected: Soil
Current land use: Undetermined

Well Network: N/A

CLEANUP OVERSIGHT AGENCIES

OS ANGELES COUNTY (LEAD) - CASE #: 12810-13011

CASEWORKER: JOHN AWUJO - SUPERVISOR: MANUEL R REGALADO
OS ANGELES RWQCB (REGION 4) - CASE #: 1-13011

CASEWORKER: YUE RONG - SUPERVISOR: NONE SPECIFIED

Possible Reasons Why This Case Is So Old

- No reports/documents/letters uploaded to GeoTracker
- Appears no site activities conducted
- Appears to have no oversight and RP involvement
- Site status states re-opened and remediation?

NOTE: Data queried from GeoTracker and reviewed in October 2010



ACTIVITIES REPORT	ACTIVITY TY	PE FILTER: Show All Activities	~
ACTION TYPE	<u>ACTION</u>	ACTION DATE	
LEAK ACTION	Leak Reported	8/28/1991	
LEAK ACTION	Leak Discovery	2/25/1991	
LEAK ACTION	<u>Leak Stopped</u>	2/25/1991	

Activities Conducted to Date Based on GeoTracker Info

Assessment last 5 years

NONE REPORTED

Remediation last 5 years

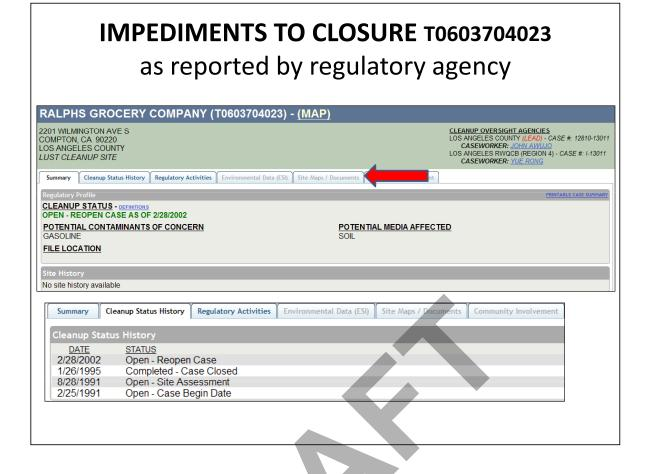
NONE REPORTED

Assessment older than 5 years

NONE REPORTED

Remediation older than 5 years

DRAFT: OCT 8, 2010 NOT UPDATED



Review Conclusions T0603704023

- Review indicates:
 - No reports/documents/letters uploaded to GeoTracker
 - Unable to determine the current site use
 - Cleanup Status History indicates a site assessment in 1991, case closed in 1995 and reopen in 2002 and remediation phase in 2010, any reports?
- Discussion:
 - Next step: (1) evaluate need for site work,
 evaluate remediation, (2) upload reports

BUDGET CAR AND TRUCK RENTAL (T0603749296)

11747 Valley Blvd E., El Monte, CA 91733



Case Age: 19 years Primary COC: Gasoline

RP Identified: Phillip Stalians (Budget Car and Truck Rental) - Unclaimed in GeoTracker Potential Media Affected: Under Investigation

Current land use: Budget Rent-A-Car

Well Network: N/A

CLEANUP OVERSIGHT AGENCIES

LOS ANGELES COUNTY (LEAD) - CASE #: 015008-015885

CASEWORKER: RANI I YER - SUPERVISOR: MANUEL R REGALADO

CASEWORKER: MANUEL R REGALADO - SUPERVISOR: NONE SPECIFIED

LOS ANGELES RYGCB (REGION 4)

CASEWORKER: YU

Possible Reasons Why This Case Is So Old

- No reports/documents/letters uploaded to GeoTracker
- Appears no site activities conducted
- Appears to have no oversight and RP involvement

ACTIVITIES REPORT CTION TYPE LEAK ACTION Leak Reported 1/14/1992 CLEANUP ACTION 1/14/1992 LEAK ACTION Leak Discovery 1/1/1992

1/1/1965

<u>Leak Began</u>

NOTE: Data queried from GeoTracker and reviewed in October 2010

Activities Conducted to Date Based on GeoTracker Info T0603749296

LEAK ACTION

Assessment last 5 years

NONE REPORTED

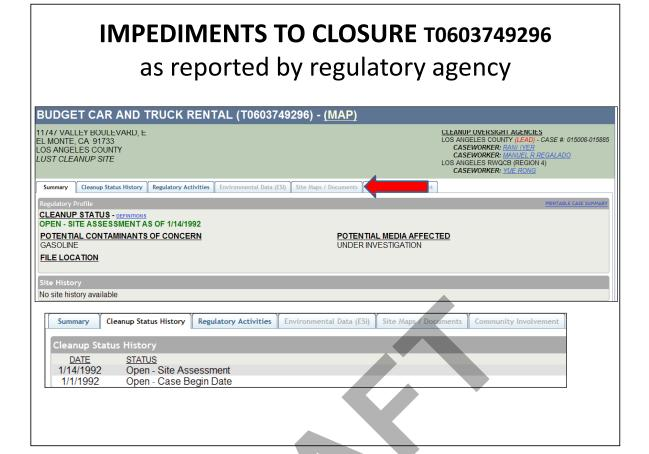
Remediation last 5 years

NONE REPORTED

Assessment older than 5 years

NONE REPORTED

Remediation older than 5 years



- Review indicates:
 - No reports/documents/letters uploaded to GeoTracker
 - Site is currently a mixed use and residential area
 - Cleanup Status History in GeoTracker indicates assessment in 1992
- Discussion:
 - Next step: (1) evaluate the need for site assessment, and/or (2) close case

HONGS SERVICE (T0603705243)

22025 Norwalk Blvd., Hawaiian Gardens, CA 90716



Case Age: 19 years Primary COC: Aviation

RP Identified: BLANK - Unclaimed in

GeoTracker

Potential Media Affected: Soil Current land use: Vacant Lot

Well Network: N/A

CLEANUP OVERSIGHT AGENCIES

LOS ANGELES COUNTY (LEAD) - CASE #: 014472-015067

CASEWORKER: ALBERTO GRAJEDA - SUPERVISOR: MANUEL R REGALADO

LOS ANGELES RWOCB (REGION 4) - CASE #: R-15067

CASEWORKER: YUE RONG - SUPERVISOR: NONE SPECIFIED

Possible Reasons Why This Case Is So Old

- No reports/documents/letters uploaded to GeoTracker
- Appears no site activities conducted
- Appears to have no oversight and RP involvement

ACTIVITIES REPORT

ACTION TYPE

ACTION ACTION ACTION DATE

LEAK ACTION

Leak Reported

3/5/1992

NOTE: Data queried from GeoTracker and reviewed in October 2010

Activities Conducted to Date Based on GeoTracker Info T0603705243

Assessment last 5 years

NONE REPORTED

Remediation last 5 years

NONE REPORTED

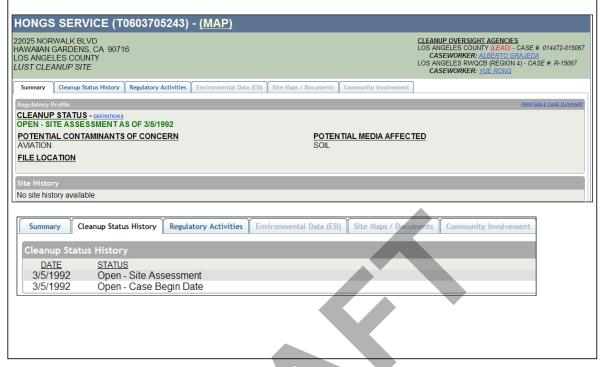
Assessment older than 5 years

NONE REPORTED

Remediation older than 5 years

DRAFT: OCT 8, 2010 NOT UPDATED

as reported by regulatory agency



Review Conclusions T0603705243

- Review indicates:
 - No reports/documents/letters uploaded to GeoTracker
 - Site is currently a vacant lot
 - Cleanup Status History in GeoTracker indicates assessment in 1992
 - Potential COC is aviation
- Discussion:
 - Next step: (1) identify RP, (2) evaluate the need for site assessment, and/or (3) close case

LA CO FIRE STATION #14 (T0603705160)

1401 108th St W., Los Angeles, CA 90047



Case Age: 19 years Primary COC: Diesel

RP Identified: County of Los Angeles -

Unclaimed in GeoTracker

Potential Media Affected: Soil

Current land use: Los Angeles County Fire

Well Network: N/A

CLEANUP OVERSIGHT AGENCIES

LOS ANGELES COUNTY (LEAD) - CASE #: 012587-012754

CASEWORKER: JOHN AWUJO - SUPERVISOR: MANUEL R REGALADO

LOS ANGELES RWQCB (REGION 4) - CASE #: R-12754

SUPERVISOR: NONE SPECIFIED

CASEWORKER: YUE RONG - SUPERVISOR: NONE SPECIFIED

Possible Reasons Why This Case Is So Old • No reports/documents/letters uploaded

Appears no site activities conducted

to GeoTracker

- Appears to have no oversight and RP involvement
- Government entity site -- funding issues?

NOTE: Data queried from GeoTracker and reviewed in October 2010



ACTIVITIES REPORT	ACTIVITY TYPE FIL	TER: Show All Activities
ACTION TYPE	ACTION	ACTION DATE
LEAK ACTION	Leak Reported	12/17/1991
LEAK ACTION	Leak Discovery	12/13/1991
LEAK ACTION	Leak Stopped	12/13/1991

Activities Conducted to Date Based on GeoTracker Info T0603705160

Assessment last 5 years

NONE REPORTED

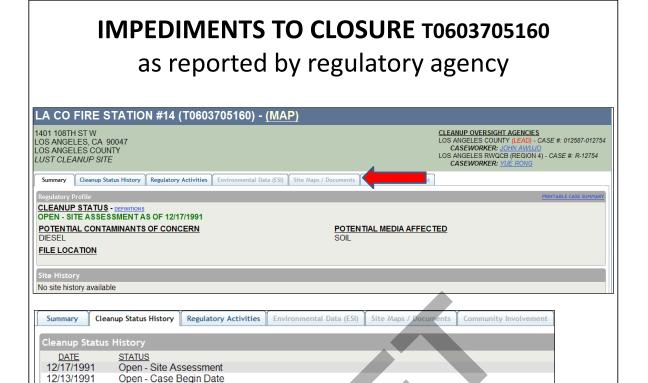
Remediation last 5 years

NONE REPORTED

Assessment older than 5 years

NONE REPORTED

Remediation older than 5 years



- Review indicates:
 - No reports/documents/letters uploaded to GeoTracker
 - Site is located in a mostly residential area
 - Cleanup Status History in GeoTracker indicates a site assessment in 1991
- Discussion:
 - Next step: (1) evaluate the need for site assessment, and/or (2) close case

LA COUNTY FIRE DEPT. FIRE STATION #183 (T0603713477)

710 N San Antonio Ave., Pomona, CA 91767



Case Age: 18 years
Primary COC: Gasoline

RP Identified: LA County Fire Dept - Unclaimed

in GeoTracker

Potential Media Affected: Under Investigation

Current land use: LA County Fire Station

Well Network: N/A

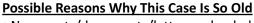
CLEANUP OVERSIGHT AGENCIES

LOS ANGELES COUNTY (LEAD) - CASE #: 012291-012418

CASEWORKER: MANUEL R REGALADO - SUPERVISOR: NONE SPECIFIED
CASEWORKER: JOHN AWUJO - SUPERVISOR: MANUEL R REGALADO
LOS ANGELES DIMOGRA (PEGIONAL)

LOS ANGELES RWQCB (REGION 4)

CASEWORKER: YUE RONG - SUPERVISOR: NONE SPECIFIED



- No reports/documents/letters uploaded to GeoTracker
- Appears no site activities conducted
- Appears to have no oversight and RP involvement
- Government entity site -- funding issues?

NOTE: Data queried from GeoTracker and reviewed in October 2010



ACTIVITIES REPORT	ACTIVITY TYPE FILTER: Show All Activities	
ACTION TYPE	ACTION	ACTION DATE
LEAK ACTION	Leak Discovery	11/1/1992
LEAK ACTION	Leak Reported	11/1/1992
LEAK ACTION	<u>Leak Began</u>	1/1/1965

Activities Conducted to Date Based on GeoTracker Info T0603713477

Assessment last 5 years

NONE REPORTED

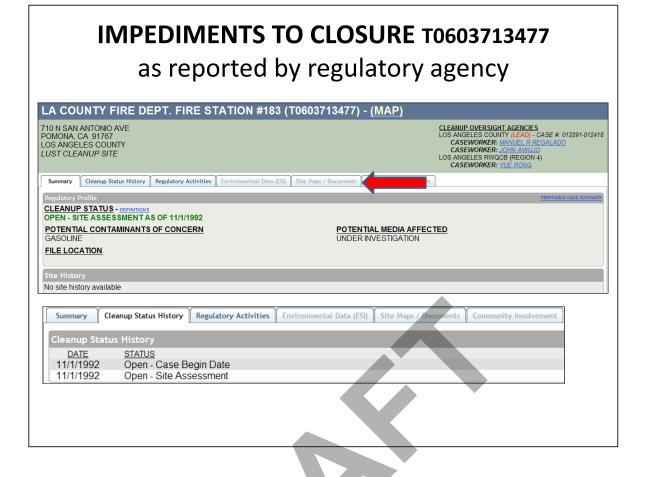
Remediation last 5 years

NONE REPORTED

Assessment older than 5 years

NONE REPORTED

Remediation older than 5 years



- Review indicates:
 - No reports/documents/letters uploaded to GeoTracker
 - Cleanup Status History in GeoTracker indicates assessment in 1992
- Discussion:
 - Next step: (1) evaluate the need for site assessment, and/or (2) close case

LA COUNTY FIRE DEPT. FIRE STATION #184 (T0603728923)

1980 W Orange Grove Ave., Pomona, CA 91768



Case Age: 18 years Primary COC: Gasoline

RP Identified: LA County Fire Department -

Unclaimed in GeoTracker

Potential Media Affected: Under Investigation Current land use: LA County Fire Station

Well Network: N/A

CLEANUP OVERSIGHT AGENCIES

LEAK ACTION

__ CASE #: 012292-012419 REGALADO - SUPERVISOR: NONE SPECIFIED LOS ANGELES COUNTY (LEAD) - CAS CASEWORKER: MANUEL R REGA CASEWORKER: JOHN AWUJO - SUPERVISOR: MANUEL R REGALADO LOS ANGELES RWQCB (REGION 4)

CASEWORKER: YUE RONG - SUPERVISOR: NONE SPECIFIED

Possible Reasons Why This Case Is So Old

- No reports/documents/letters uploaded to GeoTracker
- Appears no site activities conducted
- Appears to have no oversight and RP involvement
- Government entity site -- funding issues?

NOTE: Data gueried from GeoTracker and reviewed in October 2010



1/1/1965

<u>Leak Began</u>

Activities Conducted to Date Based on GeoTracker Info T0603728923

Assessment last 5 years

NONE REPORTED

Remediation last 5 years

NONE REPORTED

Assessment older than 5 years

NONE REPORTED

Remediation older than 5 years



- Review indicates:
 - No reports/documents/letters uploaded to GeoTracker
 - Cleanup Status History in GeoTracker indicates assessment in 1992 and 2009
- Discussion:
 - Next step: (1) upload assessment results into GeoTracker, (2) evaluate the need for site assessment, and/or (3) close case

MOBIL (T0603700066)

845 Arrow Hwy W., San Dimas, CA 91773



Case Age: 18 years
Primary COC: Gasoline
RP Identified: Mobil Oil Corp
Potential Media Affected: Soil
Current land use: Gas Station (Mobil)

Well Network: N/A

CLEANUP OVERSIGHT AGENCIES

LOS ANGELES COUNTY (LEAD)

CASEWORKER: JOHN AWUJO - SUPERVISOR: MANUEL R REGALADO
LOS ANGELES RWQCB (REGION 4) - CASE #: 03/1092-02

Possible Reasons Why This Case Is So Old

- No reports/documents/letters uploaded to GeoTracker
- Appears no site activities conducted
- Appears to have no oversight and RP involvement

ACTIVITIES REPORT	ACTIVITY TYPE	FILTER: Show All Activities
ACTION TYPE	ACTION	ACTION DATE
LEAK ACTION	Leak Reported	1/20/1992
LEAK ACTION	Leak Discovery	1/14/1992
LEAK ACTION	Leak Stopped	1/14/1992

NOTE: Data gueried from GeoTracker and reviewed in October 2010

Activities Conducted to Date Based on GeoTracker Info

Assessment last 5 years

NONE REPORTED

Remediation last 5 years

NONE REPORTED

Assessment older than 5 years

NONE REPORTED

Remediation older than 5 years

DRAFT: OCT 8, 2010 NOT UPDATED

IMPEDIMENTS TO CLOSURE T0603700066 as reported by regulatory agency MOBIL (T0603700066) - (MAP) 845 ARROW HWY W SAN DIMAS, CA 91773 LOS ANGELES COUNTY (LEAD) LOS ANGELES TWOCK (REGION 4) - CASE #: 031092-02 CASEWORKER: YUE FONG Regulatory Profile CLEANUP STATUS - DEFMINOUS OPEN - REMEDIATION A SOF 1/20/1992 POTENTIAL CONTAMINANTS OF CONCERN GASOLINE FILE LOCATION Site History No site history available

Environmental Data (ESI)

Review Conclusions T0603700066

Review indicates:

STATUS

Open - Remediation

Open - Case Begin Date

DATE 1/20/1992

1/14/1992

Cleanup Status History Regulatory Activities

- No reports/documents/letters uploaded to GeoTracker
- Site is currently an active gas station
- Cleanup Status History indicates remediation in 1992
- Discussion:
 - Next step: (1) evaluate the need for site assessment, and/or (2) close case

PARAMOUNT READY MIX (T0603703771)

7277 Rosecrans Ave., Paramount, CA 90273



Case Age: 18 years
Primary COC: Diesel

RP Identified: Beverly Giacomini - Unclaimed

in GeoTracker

Potential Media Affected: Soil Current land use: Undetermined

Well Network: N/A

CLEANUP OVERSIGHT AGENCIES

LOS ANGELES COUNTY (LEAD) - CASE #: 011235-011252

CASEWORKER: JOHN AWWUO - SUPERVISOR: MANUEL R REGALADO
LOS ANGELES RWQCB (REGION 4) - CASE #: I-11252

Possible Reasons Why This Case Is So Old

- No reports/documents/letters uploaded to GeoTracker
- Appears no site activities conducted
- Appears to have no oversight and RP involvement



ACTIVITIES REPORT	ACTIVITY TYPE FILTER: She	ow All Activities
ACTION TYPE	ACTION	ACTION DATE
LEAK ACTION	Leak Reported	4/30/1992
LEAK ACTION	Leak Discovery	8/16/1991
ENFORCEMENT/ORDERS	Staff Letter	1/1/1965

NOTE: Data gueried from GeoTracker and reviewed in October 2010

Activities Conducted to Date Based on GeoTracker Info

Assessment last 5 years

NONE REPORTED

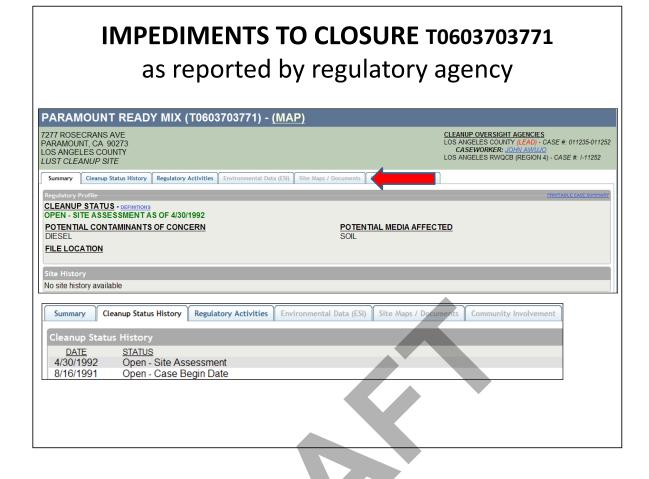
Remediation last 5 years

NONE REPORTED

Assessment older than 5 years

NONE REPORTED

Remediation older than 5 years



- Review indicates:
 - No reports/documents/letters uploaded to GeoTracker
 - Unclear current use of site
 - Cleanup Status History indicates a site assessment in 1992
- Discussion:
 - Next step: (1) upload assessment results into GeoTracker, (2) evaluate the need for site assessment, and/or (3) close case

TRANSPORTATION VEHICLE STORAGE YARD (T0603792931) 21815 Pioneer Blvd. Hawaiian Gardens, CA 90716



Case Age: 18 years
Primary COC: Gasoline

RP Identified: City of Hawaii Gardens -

Unclaimed in GeoTracker
Potential Media Affected: Soil

Current land use: Municipal (Hawaiian Gardens

Recreation)

Well Network: N/A

CLEANUP OVERSIGHT AGENCIES

LOS ANGELES COUNTY (LEAD)

CASEWORKER: JOHN AWUJO - SUPERVISOR: MANUEL R REGALADO
LOS ANGELES RWQCB (REGION 4) - CASE #: R-22828

CASEWORKER: YUE RONG - SUPERVISOR: NONE SPECIFIED

Possible Reasons Why This Case Is So Old

- No reports/documents/letters uploaded to GeoTracker
- Appears no site activities conducted
- Appears to have no oversight and RP involvement



ACTIVITIES REPORT	ACTIVITY TYPE FIL	TER: Show All Activities
ACTION TYPE	ACTION	ACTION DATE
LEAK ACTION	Leak Reported	5/21/1992
LEAK ACTION	<u>Leak Discovery</u>	4/8/1992

NOTE: Data gueried from GeoTracker and reviewed in October 2010

Activities Conducted to Date Based on GeoTracker Info T0603792931

Assessment last 5 years

NONE REPORTED

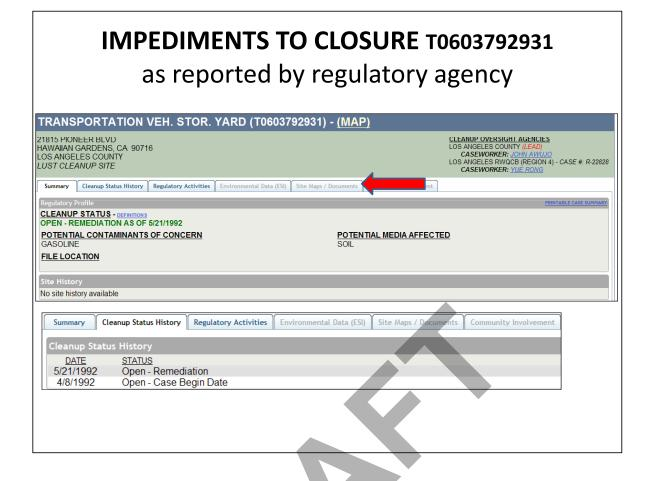
Remediation last 5 years

NONE REPORTED

Assessment older than 5 years

NONE REPORTED

Remediation older than 5 years



- Review indicates:
 - No reports/documents/letters uploaded to GeoTracker
 - Cleanup Status History in GeoTracker indicates remediation in 1992
- Discussion:
 - Next step: (1) evaluate the need for site assessment, and/or (2) close case

CHESTER WASHINGTON GOLF COURSE (T0603705158)

1930 120TH ST W., Los Angeles, CA 90047



Case Age: 18 years **Primary COC:** Gasoline

RP Identified: Dept of Parks & Recreation -

Unclaimed in GeoTracker

Potential Media Affected: Soil

Current land use: Recreation (Chester

Washington Golf Course) Well Network: N/A

CLEANUP OVERSIGHT AGENCIES

LEANUP OVERSIGHT AGENCIES
LOS ANGELES COUNTY (LEAD)

CASEWORKER: JOHN AWUJO - SUPERVISOR: MANUEL R REGALADO
LOS ANGELES RWQCB (REGION 4) - CASE #: R-12720

CASEWORKER: YUE RONG - SUPERVISOR: NONE SPECIFIED

Possible Reasons Why This Case Is So Old

- No reports/documents/letters uploaded to GeoTracker
- Appears no site activities conducted
- Appears to have no oversight and RP involvement

NOTE: Data queried from GeoTracker and reviewed in October 2010



ACTIVITIES REPORT	ACTIVITY TYPE	FILTER: Show All Activities
ACTION TYPE	ACTION	ACTION DATE
LEAK ACTION	Leak Reported	1/25/1993
LEAK ACTION	Leak Discovery	12/3/1992

Activities Conducted to Date Based on GeoTracker Info T0603705158

Assessment last 5 years

NONE REPORTED

Remediation last 5 years

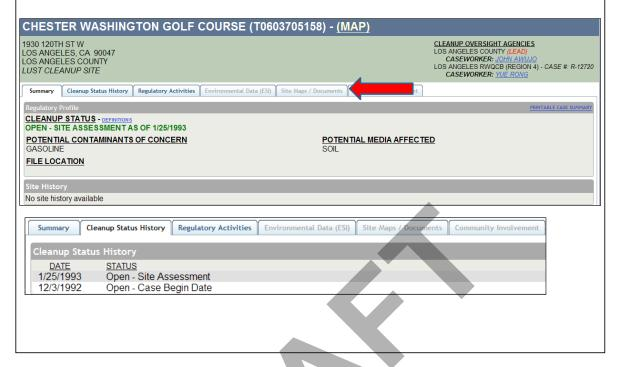
NONE REPORTED

Assessment older than 5 years

NONE REPORTED

Remediation older than 5 years

as reported by regulatory agency



Review Conclusions T0603705158

- Review indicates:
 - No reports/documents/letters uploaded to GeoTracker
 - Site is currently a golf course
 - Cleanup Status History in GeoTracker indicates assessment 1993
- Discussion:
 - Next step: (1) evaluate the need for site assessment,
 and/or (2) close case

COMPTON COMMUNITY DEVELOPMENT (T0603704467)

200 Auto Dr. S, Compton, CA 90220



Case Age: 17 years Primary COC: Gasoline

RP Identified: Compton Redevelopment -

Unclaimed in GeoTracker

Potential Media Affected: Soil Current land use: Undetermined

Well Network: N/A

CLEANUP OVERSIGHT AGENCIES

LOS ANGELES COUNTY (LEAD)

CASEWORKER: JOHN AWUJO
LOS ANGELES RWQCB (REGION 4) - CASE #: I-21135

CASEWORKER: YUE RONG - SUPERVISOR: NONE SPECIFIED

Possible Reasons Why This Case Is So Old

- No reports/documents/letters uploaded to GeoTracker
- Appears no site activities conducted
- Appears to have no oversight and RP involvement



ACTIVITIES REPORT ACTIVITY TYPE FILTER: Show All Activities ACTION TYPE **ACTION** ACTION DATE LEAK ACTION Leak Reported 11/8/1993

NOTE: Data queried from GeoTracker and reviewed in October 2010

Activities Conducted to Date Based on GeoTracker Info T0603704467

Assessment last 5 years

NONE REPORTED

Remediation last 5 years

NONE REPORTED

Assessment older than 5 years

NONE REPORTED

Remediation older than 5 years



- Review indicates:
 - No reports/documents/letters uploaded to GeoTracker
 - Site appears to be redeveloped or is redeveloping
 - Cleanup Status History indicates a site assessment in 1993, open inactive in 1994
- Discussion:
 - Next step: (1) evaluate the need for site assessment, and/or (2) close case

LA CO SHERIFF LANCASTER STATION (T0603795150)

1010 W Ave J. Lancaster, CA 93534



Case Age: 17 years Primary COC: Gasoline

RP Identified: Tom Bellizia (Sheriff's Dept, County of Los Angeles) - Unclaimed in GeoTracker Potential Media Affected: Under Investigation **Current land use:** LA Supreme Court Lancaster

Courthouse Sheriff's Dept.

Well Network: N/A

CLEANUP OVERSIGHT AGENCIES

LOS ANGELES COUNTY (LEAD) - CASE #: 004242-004395

CASEWORKER: JOHN AWUJO - SUPERVISOR: MAN - SUPERVISOR: MANUEL R REGALADO

LOS ANGELES RWQCB (REGION 4)

CASEWORKER: YUE RONG - SUPERVISOR: NONE SPECIFIED





ACTIVITIES REPORT	ACTIVITY TYPE FILTE	R: Show All Activities
ACTION TYPE	ACTION	ACTION DATE
CLEANUP ACTION		4/9/2008
LEAK ACTION	Leak Discovery	7/22/1993
LEAK ACTION	Leak Reported	7/22/1993
LEAK ACTION	<u>Leak Began</u>	1/1/1965

Possible Reasons Why This Case Is So Old

- No reports/documents/letters uploaded to GeoTracker
- Appears no site activities conducted
- Appears to have no oversight and RP involvement
- Government entity site -- funding issues?

NOTE: Data queried from GeoTracker and reviewed in October 2010

Activities Conducted to Date Based on GeoTracker Info T0603795150

Assessment last 5 years

NONE REPORTED

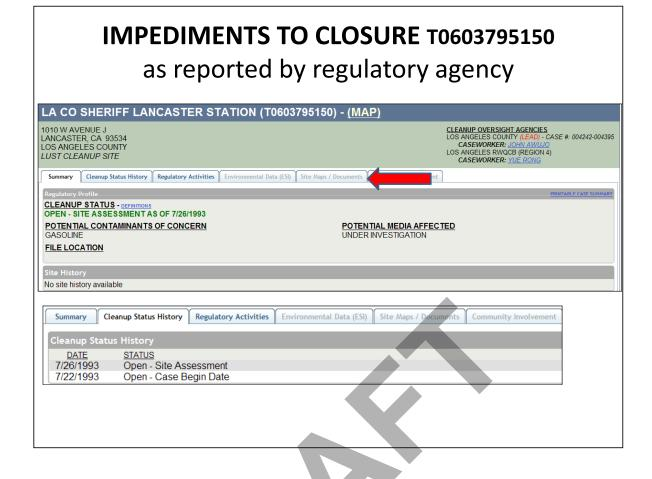
Remediation last 5 years

NONE REPORTED

Assessment older than 5 years

NONE REPORTED

Remediation older than 5 years



- Review indicates:
 - No reports/documents/letters uploaded to GeoTracker
 - Cleanup Status History in GeoTracker indicates assessment in 1993
- Discussion:
 - Next step: (1) evaluate the need for site assessment, and/or (2) close case

LA COUNTY DEPT OF PUBLIC WORKS RMD 536 (T0603799956)

801 North Topanga Canyon Blvd., Topanga, CA 90290



Case Age: 17 years
Primary COC: Gasoline

RP Identified: Los Angeles County DPW -

Unclaimed in GeoTracker

Potential Media Affected: Under Investigation

Current land use: Residential

Well Network: N/A

CLEANUP OVERSIGHT AGENCIES

LOS ANGELES COUNTY (LEAD) - CASE #: 010771-010731

CASEWORKER: MANUEL R REGALADO - SUPERVISOR: NONE SPECIFIED
CASEWORKER: JOHN AWUJO - SUPERVISOR: MANUEL R REGALADO
LOS ANGELES RWOCB (REGION 4)

CASEWORKER: YUE RONG - SUPERVISOR: NONE SPECIFIED

Possible Reasons Why This Case Is So Old

- No reports/documents/letters uploaded to GeoTracker
- Appears no site activities conducted
- Appears to have no oversight and RP involvement
- Government entity site -- funding issues?

ACTIVITIES REPORT

ACTION TYPE

LEAK ACTION

LEAK BEGAN

LEAK B

NOTE: Data queried from GeoTracker and reviewed in October 2010

Activities Conducted to Date Based on GeoTracker Info T0603799956

Assessment last 5 years

NONE REPORTED

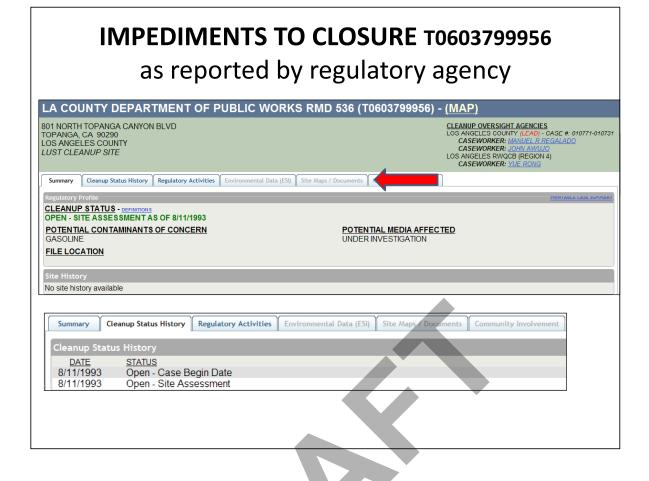
Remediation last 5 years

NONE REPORTED

Assessment older than 5 years

NONE REPORTED

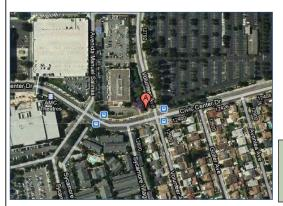
Remediation older than 5 years



- Review indicates:
 - No reports/documents/letters uploaded to GeoTracker
 - Site is currently an open space
 - Cleanup Status History in GeoTracker indicates assessment in 1993
- Discussion:
 - Next step: (1) upload assessment results into GeoTracker, (2) evaluate the need for site assessment, and/or (3) close case

LA COUNTY SHERIFF NORWALK STATION (T0603764213)

12335 E Civic Center Dr., Norwalk, CA 90650



Case Age: 18 years Primary COC: Gasoline

RP Identified: LA County Sheriff's Dept -

Unclaimed in GeoTracker

Potential Media Affected: Under Investigation **Current land use:** Government (City of Norwalk)

Well Network: N/A

CLEANUP OVERSIGHT AGENCIES

CLEANUP OVERSIGHT AGENCIES

LOS ANGELES COUNTY (LEAD) - CASE #: 005092-005284

CASEWORKER: JOHN AWUJO - SUPERVISOR: MANUEL R REGALADO

CASEWORKER: MANUEL R REGALADO - SUPERVISOR: NONE SPECIFIED

LOS ANGELES RWQCB (REGION 4)

Possible Reasons Why This Case Is So Old

- No reports/documents/letters uploaded to GeoTracker
- Appears no site activities conducted
- Appears to have no oversight and RP involvement
- Government entity site -- funding issues?

NOTE: Data queried from GeoTracker and reviewed in October 2010



ACTIVITIES REPORT	ACTIVITY TYPE FILTER:	Show All Activities
ACTION TYPE	ACTION	ACTION DATE
LEAK ACTION	Leak Discovery	4/1/1993
LEAK ACTION	Leak Reported	4/1/1993
LEAK ACTION	<u>Leak Began</u>	1/1/1965

Activities Conducted to Date Based on GeoTracker Info T0603764213

Assessment last 5 years

NONE REPORTED

Remediation last 5 years

NONE REPORTED

Assessment older than 5 years

NONE REPORTED

Remediation older than 5 years



- Review indicates:
 - No reports/documents/letters uploaded to GeoTracker
 - Cleanup Status History in GeoTracker indicates assessment in 1993
 - Site appears to be active sheriff offices
- Discussion:
 - Next step: (1) upload assessment results into
 GeoTracker, (2) evaluate the need for site
 assessment, and/or (3) close case

LA COUNTY SHERIFF-LAKEWOOD STATION (T0603767123) 5130 N Clark Ave., Lakewood, CA 90712



Case Age: 17 years
Primary COC: Gasoline

RP Identified: City of Alhambra - Unclaimed in

GeoTracker

Potential Media Affected: Under Investigation Current land use: Law Enforcement (LA County

Sheriff's Department)
Well Network: N/A

CLEANUP OVERSIGHT AGENCIES

LOS ANGELES COUNTY (LEAD)

CASEWORKER: JOHN AWUJO
- SUPERVISOR: MANUEL R REGALADO
LOS ANGELES RWOOD (REGION 4) - CASE #: R-11708

CASEWORKER: YUE RONG
- SUPERVISOR: NONE SPECIFIED

Possible Reasons Why This Case Is So Old

- No reports/documents/letters uploaded to GeoTracker
- Appears no site activities conducted
- Appears to have no oversight and RP involvement
- Government entity site -- funding issues?

S DEDORT A CTURTY TYPE FILL TED. Chaus All Ashirities

ACTIVITIES REPORT

ACTIVITY TYPE FILTER: Show All Activities

ACTION TYPE

ACTION

ACTION DATE

LEAK ACTION

Leak Reported

LEAK ACTION

Leak Discovery

10/12/1988

NOTE: Data queried from GeoTracker and reviewed in October 2010

Activities Conducted to Date Based on GeoTracker Info T0603767123

Assessment last 5 years

NONE REPORTED

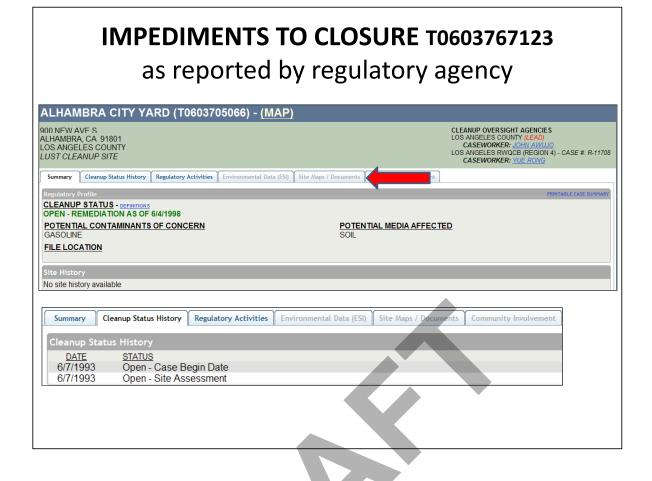
Remediation last 5 years

NONE REPORTED

Assessment older than 5 years

NONE REPORTED

Remediation older than 5 years



- Review indicates:
 - No reports/documents/letters uploaded to GeoTracker
 - Cleanup Status History in GeoTracker indicates site assessment in 1993
 - Site appears to be active sheriff offices
- Discussion:
 - Next step: (1) upload assessment results into GeoTracker, (2) evaluate the need for site assessment, and/or (3) close case

MOBIL #11-MR3 (T0603704562)

28103 Hawthorne Blvd., Rolling Hills Estates, CA 90274



Case Age: 17 years
Primary COC: Gasoline
RP Identified: Mobil Oil Corp
Potential Media Affected: Soil

Current land use: Gas station (Valero)

Well Network: N/A

CLEANUP OVERSIGHT AGENCIES

Possible Reasons Why This Case Is So Old

- No reports/documents/letters uploaded to GeoTracker
- Appears no site activities conducted
- Appears to have no oversight and RP involvement

ANGELES RWQCB (REGION 4) - CASE #: R-01504 CASEWORKER: YUE RONG - SUPERVISOR: NONE SPECIFIED	

LOS ANGELES COUNTY (LEAD)

CASEWORKER: JOHN AWUJO - SUPERVISOR: MANUEL R REGALADO

ACTIVITIES REPORT	ACTIVITY TYPE FII	LTER: Show All Activities
ACTION TYPE	ACTION	ACTION DATE
LEAK ACTION	Leak Reported	12/16/1993
LEAK ACTION	Leak Discovery	12/15/1993

NOTE: Data queried from GeoTracker and reviewed in October 2010

Activities Conducted to Date Based on GeoTracker Info T0603704562

Assessment last 5 years

NONE REPORTED

Remediation last 5 years

NONE REPORTED

Assessment older than 5 years

NONE REPORTED

Remediation older than 5 years



- Review indicates:
 - No reports/documents/letters uploaded to GeoTracker
 - Case is claimed by RP (Mobil Oil Corp) in GeoTracker
 - Site appears to be an active gas station
 - Cleanup Status History indicates site assessment in 1993 and 1996
- Discussion:
 - Next step: (1) upload assessment results into
 GeoTracker, (2) evaluate the need for site assessment,
 and/or (3) close case

OSCARS AUTO SERVICE (T10000001879)

6320 S Holmes Ave., Los Angeles, CA 90001



Case Age: 16 years

Primary COC: Benzene, Gasoline, Toluene and

Xylene

RP Identified: BLANK - Unclaimed in

GeoTracker

LEAK ACTION

Potential Media Affected: Not Investigated **Current land use:** Gas Station (Oscar's Texaco)

Well Network: N/A

CLEANUP OVERSIGHT AGENCIES

LOS ANGELES COUNTY (LEAD) - CASE #: 003365-003481

CASEWORKER: ALBERTO GRAJEDA - SUPERVISOR: MANUEL R REGALADO
LOS ANGELES RWQCB (REGION 4)

CASEWORKER: YUE RONG - SUPERVISOR: NONE SPECIFIED

Possible Reasons Why This Case Is So Old

- No reports/documents/letters uploaded to GeoTracker
- Appears no site activities conducted
- Appears to have no oversight and RP involvement

ACTIVITIES REPORT

ACTION TYPE

LEAK ACTION

Leak Reported

LEAK ACTION

Leak Began

LEAK ACTION

Leak Discovery

Leak Discovery

ACTION All Activities

ACTION DATE

10/18/1993

Leak Stopped

10/18/1993

NOTE: Data gueried from GeoTracker and reviewed in October 2010

Activities Conducted to Date Based on GeoTracker Info T10000001879

Assessment last 5 years

NONE REPORTED

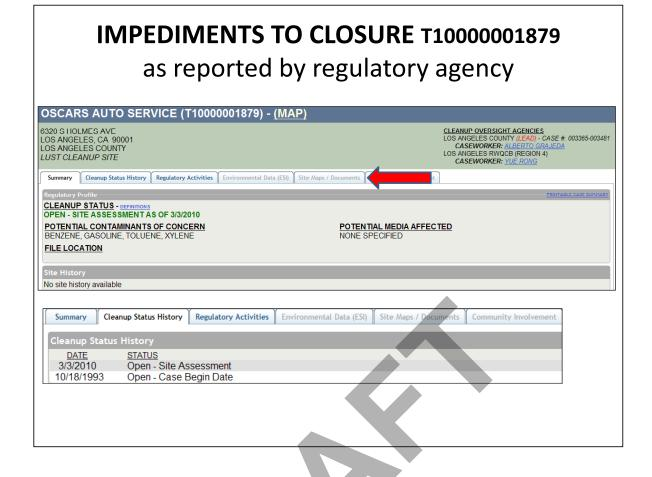
Remediation last 5 years

NONE REPORTED

Assessment older than 5 years

NONE REPORTED

Remediation older than 5 years



- Review indicates:
 - No reports/documents/letters uploaded to GeoTracker
 - Site is currently an active gas station
 - Cleanup Status History in GeoTracker indicates assessment in 2010 (any reports available to upload?)
- Discussion:
 - Next step: (1) identify RP and upload assessment results into GeoTracker, (2) evaluate the need for further site assessment, and/or (3) close case

SOUTH BAY PLATING (T0603705444)

1022 Petrolia Ave S., Compton, CA 90221



Case Age: 15 years Primary COC: Diesel

RP Identified: BLANK - Unclaimed in

GeoTracker

Potential Media Affected: Soil

Current land use: Industrial (Performance

Metal Finishing Inc)
Well Network: N/A

CLEANUP OVERSIGHT AGENCIES

LOS ANGELES COUNTY (LEAD)

CASEWORKER: RANL IYER - SUPERVISOR: MANUEL R REGALADO

LOS ANGELES RWQCB (REGION 4) - CASE #: R-24317

CASEWORKER: YUE RONG - SUPERVISOR: NONE SPECIFIED

Possible Reasons Why This Case Is So Old No reports/documents/letters uploaded

- No reports/documents/letters uploaded to GeoTracker
- Appears no site activities conducted
- Appears to have no oversight and RP involvement

NOTE: Data queried from GeoTracker and reviewed in October 2010



ACTIVITIES REPORT	ACTIVITY TYPE FILT	TER: Show All Activities
ACTION TYPE	ACTION	ACTION DATE
LEAK ACTION	Leak Discovery	4/25/1995
LEAK ACTION	Leak Reported	4/25/1995

Activities Conducted to Date Based on GeoTracker Info T0603705444

Assessment last 5 years

NONE REPORTED

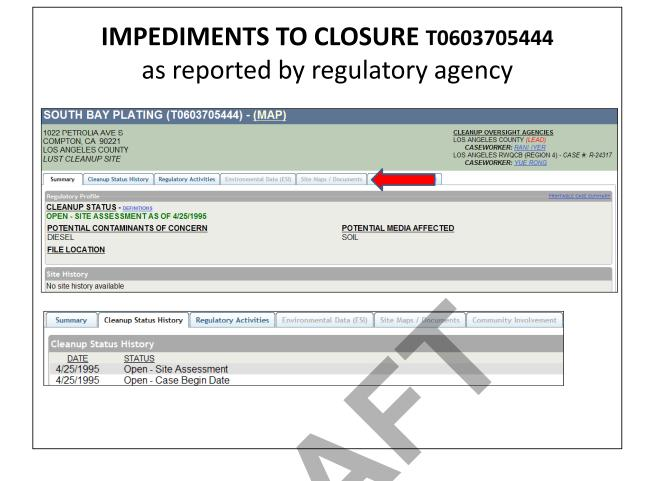
Remediation last 5 years

NONE REPORTED

Assessment older than 5 years

NONE REPORTED

Remediation older than 5 years



- Review indicates:
 - No reports/documents/letters uploaded to GeoTracker
 - Site is currently an industrial area
 - Cleanup Status History in GeoTracker indicates a site assessment in 1995
- Discussion:
 - Next step: (1) identify RP and upload assessment results into GeoTracker, (2) evaluate the need for further site assessment, and/or (3) close case

TEMPLE CITY CARWASH (T0603702780)

5508 Rosemead Blvd., Temple City, CA 91780



Case Age: 15 years
Primary COC: Gasoline

RP Identified: Temple City Carwash -

Unclaimed in GeoTracker
Potential Media Affected: Soil

Current land use: Commercial (Temple City Car

Wash)

Well Network: N/A

CLEANUP OVERSIGHT AGENCIES

LOS ANGELES COUNTY (LEAD)

CASEWORKER: JOHN AWUJO

- SUPERVISOR: MANUEL R REGALADO

LOS ANGELES RWQCB (REGION 4) - CASE #: I-01432

CASEWORKER: YUE RONG

- SUPERVISOR: NONE SPECIFIED

Possible Reasons Why This Case Is So Old

- No reports/documents/letters uploaded to GeoTracker
- Appears no site activities conducted
- Appears to have no oversight and RP involvement

NOTE: Data queried from GeoTracker and reviewed in October 2010



ACTIVITIES REPORT	ACTIVITY TYPE F	ILTER: Show All Activities
ACTION TYPE	ACTION	ACTION DATE
LEAK ACTION	Leak Discovery	3/14/1995
LEAK ACTION	Leak Stopped	3/14/1995
LEAK ACTION	Leak Reported	3/14/1995

Activities Conducted to Date Based on GeoTracker Info

Assessment last 5 years

NONE REPORTED

Remediation last 5 years

NONE REPORTED

Assessment older than 5 years

NONE REPORTED

Remediation older than 5 years



- Review indicates:
 - No reports/documents/letters uploaded to GeoTracker
 - Site appears to be a commercial area
 - Cleanup Status History indicates a site assessment in 1995
- Discussion:
 - Next step: (1) upload assessment results into
 GeoTracker, (2) evaluate the need for further site
 assessment, and/or (3) close case

TRANSPORTATION DEPT FACILITY (T0603703638)

24 Marengo Ave S., Alhambra, CA 91802



Case Age: 15 years
Primary COC: Gasoline

RP Identified: Alhambra School District -

Unclaimed in GeoTracker
Potential Media Affected: Soil

Current land use: Car Dealership(Goudy Honda)

Well Network: N/A

CLEANUP OVERSIGHT AGENCIES

CASEWORKER: JOHN AWUJO - SUPERVISOR: MANUEL R REGALADO
OS ANGELES RWQCB (REGION 4) - CASE #: I-10625
CASEWORKER: YUE RONG - SUPERVISOR: NONE SPECIFIED

Possible Reasons Why This Case Is So Old

- No reports/documents/letters uploaded to GeoTracker
- Appears no site activities conducted
- Appears to have no oversight and RP involvement
- School site -- funding issues?

NOTE: Data queried from GeoTracker and reviewed in October 2010



ACTIVITIES REPORT	ACTIVITY TYPE FILTER:	Show All Activities
ACTION TYPE	ACTION	ACTION DATE
LEAK ACTION	Leak Reported	1/25/1995
LEAK ACTION	Leak Discovery	5/25/1989

Activities Conducted to Date Based on GeoTracker Info T0603703638

Assessment last 5 years

NONE REPORTED

Remediation last 5 years

NONE REPORTED

Assessment older than 5 years

NONE REPORTED

Remediation older than 5 years



- Review indicates:
 - No reports/documents/letters uploaded to GeoTracker
 - Site is a commercial area (Honda dealer)
 - Cleanup Status History indicates site assessment in 1995, case closed in 1996 and reopened in 2002
- Discussion:
 - Next step: (1) upload assessment results into GeoTracker, (2) evaluate the need for site assessment, and/or (3) close case

AIRCRAFT HYDROFORMING (T0603700012)

444 Gardena Blvd E., Carson, CA 90746



STORAGE TANK

NOTE: NOT FEDERAL CASE -- ABOVEGROUND

Case Age: 25 years Primary COC: Gasoline

RP Identified: Aircraft Hydroforming Potential Media Affected: Soil

Current land use: Industrial (Industrial Portable Welding and Crisol Metal Fishing)

Well Network: N/A No street view

Possible Reasons Why This Case Is So Old

- Aboveground storage tanks (NOT FEDERAL **LUST CASE)**
- Soil sampling 2009 indicates detections of Aluminum, Barium, and Total Chromium

CLEANUP OVERSIGHT AGENCIES

LOS ANGELES COUNTY (LEAD) - CASE #: 003810-003940 CASEWORKER: MANUEL R REGALADO - SUPERVIS CASEWORKER: RANLIYER - SUPERVISOR: MANUEL REGALADO - SUPERVISOR: NONE SPECIFIED - SUPERVISOR: MANUEL R REGALADO CASEWORKER: YUE SUPERVISOR: NONE SPECIFIED

ACTIVITIES REPORT ACTIVITY TYPE FILTER: Show All Activities ACTION TYPE ACTION DATE <u>ACTION</u> LEAK ACTION 11/26/1985 LEAK ACTION Leak Discovery 11/22/1985

11/22/1985

NOTE: Data gueried from GeoTracker and reviewed in October 2010

Activities Conducted to Date Based on GeoTracker Info T0603700012

Assessment last 5 years

2009: Soil sampling

Remediation last 5 years

None

LEAK ACTION

Assessment older than 5 years

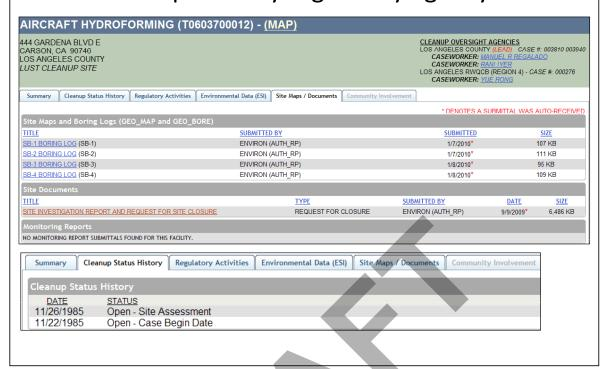
2001 – Subsurface investigation

Remediation older than 5 years

2001: Tanks removed

DRAFT: OCT 8, 2010 NOT UPDATED

as reported by regulatory agency



Review Conclusions T0603700012

- Review indicates:
 - Does not fit the definition of a Federal LUST Tank case > aboveground storage tanks
 - Closure requested by RP in 2003, but LACDPW requested additional site investigation in 2008
 - 2001 subsurface investigation indicates no releases from the tanks
 - Based on soil sampling conducted is 2009, RP once again requested site closure → no response yet from regulator
- Discussion:
 - Move case out of LUST in GeoTracker and complete closure

NOT A FEDERAL UST CASE - closure candidate