

September 2006

# **Table of Contents**

W OR REVISED FACT SHEETS	5
ISTING RECOMMENDATIONS	6
American River, South Fork (below Slab Creek Reservoir to Folsom Lake)	7
Mercury	7
Carson Creek (from WWTP to Deer Creek)	
Aluminum	
Cosumnes River	
Exotic Species	
Deer Creek (Sacramento County)	
Iron	
Del Puerto Creek	
Pyrethroids	
Delta Waterways (Stockton Ship Channel)	
Exotic Species	17
Delta Waterways (central portion)	
Exotic Species	
Delta Waterways (eastern portion)	
Exotic Species	
Delta Waterways (export area)	
Exotic Species	
Delta Waterways (northern portion)	
Exotic Species	
Polychlorinated biphenyls	
Delta Waterways (northwestern portion)	
Exotic Species	
Delta Waterways (southern portion)	
Exotic Species Delta Waterways (western portion)	
Exotic Species	
Feather River, North Fork (below Lake Almanor)	
Mercury	
Temperature, water	
Ingram Creek (from confluence with Hospital Creek to Hwy 33 crossing)	
Pyrethroids	
Ingram Creek (from confluence with San Joaquin River to confluence	
with Hospital Creek)	55
Pyrethroids	
Kaweah Lake	
Mercury	
Merced River, Lower (McSwain Reservoir to San Joaquin River)	
Mercury	
Mokelumne River, North Fork	61
Copper	

Natoma, Lake	
Mercury	
Panoche Creek (Silver Creek to Belmont Avenue)	
Selenium	
Sacramento River ( Red Bluff to Knights Landing) Mercury	
San Joaquin River (Stanislaus River to Delta Boundary)	
Toxaphene	
Wadsworth Canal	
Diazinon	
Willow Creek (Madera County)	
Temperature, water	
LIST AS BEING ADDRESSED RECOMMENDATIONS	77
Arcade Creek	
Chlorpyrifos	
Arcade Creek	
Diazinon	
Bear Creek	
Mercury	
Cache Creek, Lower (Clear Lake Dam to Cache Creek Settling Basin	
near Yolo Bypass)	
Mercury	
Calaveras River, Lower	
Diazinon	
Chicken Ranch Slough	
Chlorpyrifos	
Diazinon	
Clear Lake	
Mercury	
Delta Waterways (Stockton Ship Channel)	
Chlorpyrifos	
Diazinon	
Oxygen, Dissolved	
Delta Waterways (eastern portion)	
Chlorpyrifos	
Diazinon	
Delta Waterways (western portion)	
Chlorpyrifos	
Diazinon	
Elder Creek	
Chlorpyrifos Diazinon	
Elk Grove Creek	
Diazinon	
Five Mile Slough (Alexandria Place to Fourteen Mile Slough)	
Chlorpyrifos	
Diazinon	
Grasslands Marshes	
Selenium	
Colonium	

Harley Gulch	107
Mercury	
Mendota Pool	108
Selenium	108
Mosher Slough (downstream of I-5)	109
Chlorpyrifos	
Diazinon	
Mud Slough	111
Selenium	
Sacramento River (Keswick Dam to Cottonwood Creek)	
Cadmium	
Copper	
Zinc	
San Joaquin River (Bear Creek to Mud Slough)	
Chlorpyrifos	
Diazinon	
San Joaquin River (Mendota Pool to Bear Creek)	
Chlorpyrifos	
Diazinon	
San Joaquin River (Merced River to Tuolumne River)	
Chlorpyrifos	
Diazinon	
Selenium	
San Joaquin River (Mud Slough to Merced River)	
Chlorpyrifos	
Diazinon	
Selenium	
San Joaquin River (Stanislaus River to Delta Boundary)	
Chlorpyrifos	
Diazinon	
Selenium	
San Joaquin River (Tuolumne River to Stanislaus River)	
Chlorpyrifos	
Diazinon	
Selenium	
Smith Canal	
Organophosphorus Pesticides	
Strong Ranch Slough	
Chlorpyrifos	
Diazinon	
Sulphur Creek (Colusa County)	
Mercury	134
DELISTING RECOMMENDATIONS	135
Feather River, Lower (Lake Oroville Dam to Confluence with Sacramento River)	
Diazinon	
Harding Drain (Turlock Irrigation District Lateral #5)	
Ammonia	
Diazinon	
Morrison Creek.	
Diazinon	143

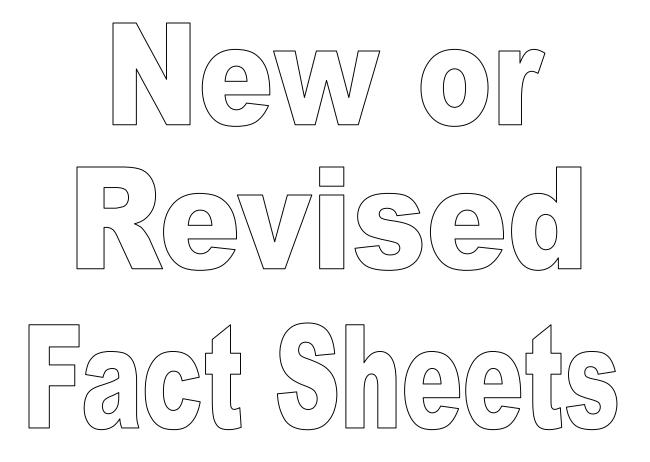
Sacramento River (Knights Landing to the Delta)	145
Diazinon	
Sacramento Slough	
Diazinon	
AREA CHANGE RECOMMENDATIONS	150
Delta Waterways (Stockton Ship Channel)	
Delta Waterways (eastern portion)	
Delta Waterways (western portion)	
Ingram Creek (from confluence with Hospital Creek to Hwy 33 crossing)	154
Ingram Creek (from confluence with San Joaquin River to confluence	
with Hospital Creek)	
Marsh Creek (Dunn Creek to Marsh Creek Reservoir)	
Marsh Creek (Marsh Creek Reservoir to San Joaquin River)	
Putah Creek (Solano Lake to Putah Creek Sinks)	
San Joaquin River (Merced River to Tuolumne River)	
San Joaquin River (Stanislaus River to Delta Boundary)	
San Joaquin River (Tuolumne River to Stanislaus River)	
Stockton Deep Water Channel, Upper (Port Turning Basin)	

# ORIGINAL FACT SHEETS

163

LISTING RECOMMENDATIONS	164
Bear River (Amador Co, Lower Bear River Reservoir to Mokelumne River, N Fork)	165
Copper	
Carson Creek (from WWTP to Deer Creek)	167
Manganese	
Delta Waterways (northern portion)	169
DDT	
Mercury	
Delta Waterways (southern portion)	
DDT	-
Feather River, Lower (Lake Oroville Dam to Confluence with Sacramento River)	
Chlorpyrifos	175
Grayson Drain (at outfall)	
Sediment Toxicity	
Lower Bear River Reservoir	
Copper	180
Main Drainage Canal	
Diazinon	-
Morrison Creek	
Chlorpyrifos	
Orestimba Creek (below Kilburn Road)	
Sediment Toxicity	
San Joaquin River (Friant Dam to Mendota Pool)	
Exotic Species	
Sugar Pine Creek (tributary to Lower Bear River Reservoir)	
Copper	190
DELISTING RECOMMENDATIONS	192
Sutter Bypass	-
Diazinon	

# Central Valley Region (5)



# New or Revised Fact Sheets

# Central Valley Region (5)



# Recommendations to place waters and pollutants on the section 303(d) List

Water Segment:	American River, South Fork (below Slab Creek Reservoir to Folsom Lake)
Pollutant:	Mercury
Decision:	List
Weight of Evidence:	This pollutant is being considered for placement on the section 303(d) list under section 3.5 of the Listing Policy. Under section 3.5 a single line of evidence is necessary to assess listing status.
	Two lines of evidence are available in the administrative record to assess this pollutant. A large number of samples exceed the mercury tissue guideline. The listing should start below Slab Creek Reservoir.
	Based on the readily available data and information, the weight of evidence indicates that there is sufficient justification in favor of placing this water segment-pollutant combination on the section 303(d) list in the Water Quality Limited Segments category.
	<ul> <li>This conclusion is based on the staff findings that:</li> <li>1. The guideline used satisfies the requirements of section 6.1.3 of the Policy.</li> <li>2. The data used satisfies the data quality requirements of section 6.1.4 of the Policy.</li> <li>3. The data used satisfies the data quantity requirements of section 6.1.5 of the Policy.</li> <li>4. Eleven of 24 samples exceeded the mercury guideline and this exceeds the</li> </ul>
	allowable frequency listed in Table 3.1 of the Listing Policy. 5. Pursuant to section 3.11 of the Listing Policy, no additional data and information are available indicating that standards are not met.
SWRCB Staff Recommendation:	After review of the available data and information, SWRCB staff concludes that the water body-pollutant combination should be placed on the section 303(d) list because applicable water quality standards are exceeded and a pollutant contributes to or causes the problem.

Numeric Line of Evidence	Pollutant-Tissue
Beneficial Use:	CM - Commercial and Sport Fishing (CA), R1 - Water Contact Recreation
Matrix:	Tissue
Water Quality Objective/ Water Quality Criterion:	All waters shall be maintained free of toxic substances in concentrations that produce detrimental physiological responses in human, plant, animal, or aquatic life. The objective applies regardless of whether the toxicity is caused by a single substance or the interactive effect of multiple substances.
Evaluation Guideline:	An OEHHA guideline of 0.3 mg/kg wet weight was used (Brodberg and Pollock, 1999).
Data Used to Assess Water Quality:	Eleven of 24 samples exceeded the mercury tissue guideline. Fish tissue was analyzed from Sacramento pike minnow, rainbow trout, and brown trout. The reporting limit was 0.01 mg/kg (CDFG, 2005).
Spatial Representation:	Samples were collected in one location in the Camp Lotus reach of the South Fork of the American River and at Slab Creek Reservoir.
Temporal Representation:	Samples were collected between 6/15/2004 and 7/29/2004.
Data Quality Assessment:	DFG Office of Spill Prevention and Response Laboratory QAPP. Data quality requirements acceptable.
Line of Evidence	Testimonial Evidence
Beneficial Use	CM - Commercial and Sport Fishing (CA), R1 - Water Contact Recreation
Information Used to Assess Water Quality:	Information from RWQCB staff: The listing should start below Slab Creek Reservoir and extend to Folsom Lake.

Water Segment:	Carson Creek (from WWTP to Deer Creek)
Pollutant:	Aluminum
Decision:	List
Weight of Evidence:	This pollutant is being considered for placement on the section 303(d) list under section 3.1 of the Listing Policy. Under section 3.1 a single line of evidence is necessary to assess listing status.
	One line of evidence is available in the administrative record to assess this pollutant. Three samples exceed the chemical constituents water quality objective.
	Based on the readily available data and information, the weight of evidence indicates that there is sufficient justification in favor of placing this water segment-pollutant combination on the section 303(d) list in the Water Quality Limited Segments category.
	<ul> <li>This conclusion is based on the staff findings that:</li> <li>1. The data used satisfies the data quality requirements of section 6.1.4 of the Policy.</li> <li>2. The data used satisfies the data quantity requirements of section 6.1.5 of the Policy.</li> <li>3. Two of 11 samples exceeded the MCLs Secondary criteria; 3 of the 11 exceeded the Primary MCL criteria and this exceeds the allowable frequency listed in Table 3.1 of the Listing Policy.</li> <li>4. Pursuant to section 3.11 of the Listing Policy, no additional data and information are available indicating that standards are not met.</li> </ul>
SWRCB Staff Recommendation:	After review of the available data and information, SWRCB staff concludes that the water body-pollutant combination should be placed on the section 303(d) list because applicable water quality standards are exceeded and a pollutant contributes to or causes the problem.

Numeric Line of Evidence	Pollutant-Water
Beneficial Use:	MU - Municipal & Domestic, WA - Warm Freshwater Habitat
Matrix:	Water
Water Quality Objective/ Water Quality Criterion:	At a minimum, water designated for use as domestic or municipal supply (MUN) shall not contain concentrations of chemical constituents in excess of the maximum contaminant levels (MCLs) specified in the following provisions of Title 22 of the California Code of Regulations, which are incorporated by reference into this Basin Plan.
Evaluation Guideline:	MCLs Title 22 Primary and Secondary.
Data Used to Assess Water Quality:	Two out of 11 samples exceed the secondary MCL. Three measurements of 11 exceed the Primary MCL. All receiving water samples were grab samples (Central Valley RWQCB, 2003a).
Spatial Representation:	Samples were collected at one station.
Temporal Representation:	Receiving water samples were collected from March 2001 through Feb. 2002.
Data Quality Assessment:	The effluent and receiving water monitoring study was initiated in March 2001, consistent with the QAPP prepared by RBI (RBI 2001) and submitted to and reviewed by the RWQCB permitting staff.

Water Segment:	Cosumnes River
Pollutant:	Exotic Species
Decision:	List
Weight of Evidence:	This pollutant is being considered for placement on the section 303(d) list under section 3.10 of the Listing Policy. Under section 3.10 one line of evidence is necessary to assess listing status.
	One line of evidence is available in the administrative record to assess this pollutant. Over a three-year period, this study strongly indicated that non-native presence was responsible for sharp native species abundance declines in the Cosumnes River basin.
	Based on the readily available data and information, the weight of evidence indicates that there is sufficient justification in favor of placing this water segment-pollutant combination on the section 303(d) list in the Water Quality Limited Segments category.
	<ul> <li>This conclusion is based on the staff findings that:</li> <li>1. This study was conducted from 1999-2001.</li> <li>2. Trends analysis was examined using Pearson Correlation Coefficients between abundances of fish species at forty-four sampling sites.</li> <li>3. Where non-native fish species were present, native fish species abundance was low or non-existent. Natives had been extirpated from many sites.</li> <li>4. Some native species distribution overlapped with non-natives, highly suggesting that predation by non-natives was responsible for native abundance declines. This model supports the overall pattern of gradual disappearance of native fishes from the Cosumnes basin.</li> <li>5. It cannot be determined if the trend in water quality is expected to meet water standards by the next listing cycle.</li> <li>6. Pursuant to section 3.11 of the Listing Policy, no additional data and information are available indicating that standards are not met.</li> </ul>
SWRCB Staff Recommendation:	After review of the available data and information, SWRCB staff concludes that the water body-pollutant combination should be placed on the section 303(d) list because applicable water quality standards are exceeded and a pollutant contributes to or causes the problem. This listing covers the mainstem and North, Middle and South Forks of the upper watershed of the Cosumnes River.
Lines of Evidence:	
Numeric Line of Eviden	ce Population/Community Degradation
Beneficial Use:	WA - Warm Freshwater Habitat
Matrix:	Water

Water Quality Objective/ Water Quality Criterion:	All waters shall be maintained free of toxic substances in concentrations that produce detrimental physiological responses in human, plant, animal, or aquatic life. This objective applies regardless of whether the toxicity is caused by a single substance or the interactive effect of multiple substances. Compliance with this objective will be determined by analyses of indicator organisms, species diversity, population density, growth anomalies, and biotoxicity tests of appropriate duration or other methods as specified by the Regional Water Board (Central Valley Regional Board Basin Plan, Page III-8.00, Water Quality Objectives.)
Data Used to Assess Water Quality:	The species assessed in support of this listing are green sunfish and redeye bass. Of the 25 species captured during the study, 18 were alien species. The most widely distributed alien species was redeye bass (at 31 sites). Only 7 of 11 native species expected were collected. Rainbow trout was the only native species that occupied much of its native range in headwater streams protected from invasion of non-natives due to downstream barriers. Native species, hardhead and speckled dace appear to have been extirpated from the watershed in recent years. Redeye bass and green sunfish now occupy most of the suitable habitat for both species. Predation by redeye bass appears to be responsible for the decline in numbers of the Sacramento pikeminnow. It appears that predation by certain alien species, such as redeye bass, has caused the elimination or reduction of native fishes from permanent pools in the lower reaches of the Cosumnes River. Non-native species were found primarily in low-land habitats on the valley floor of the foothills. Where non-native fish species were present, native fish species abundance was low or non-existent. Trends analysis was examined using Pearson Correlation Coefficients between abundances of fish species at forty-four sites (Moyle, P.B. et al. 2003).
Spatial Representation:	In July, August and September of 1999-2001, this study sampled a total of 44 sites throughout the Cosumnes River watershed. Twenty-four of the sites were sampled once in the 3-year period, 14 sites were sampled twice, and 8 sites were sampled all 3 years. At each site, 50 to 100m of stream for fish were sampled. The data assessed shows that the entire watershed is impaired with exotic species. The entire Cosumnes River watershed, including the north, middle and south forks of the upper watershed are being mapped as impaired.
Temporal Representation:	Sampling occurred in July, August and September of 1999, 2000 and 2001. Twenty-four sites were sampled once in the 3 year period, 14 sites were sampled twice and 8 were sampled all 3 years.
Environmental Conditions:	Changes in relative diversity and abundance of native species may also be driven by habitat alteration, flow changes, or hydromodification.
Data Quality Assessment:	Peer Reviewed Journal Article and Reports.

Water Segment:	Deer Creek (Sacramento County)
Pollutant:	Iron
Decision:	List
Weight of Evidence:	This pollutant is being considered for placement on the section 303(d) list under section 3.1 of the Listing Policy. Under section 3.1 a single line of evidence is necessary to assess listing status.
	One line of evidence is available in the administrative record to assess this pollutant. Five samples exceed the water quality objective.
	Based on the readily available data and information, the weight of evidence indicates that there is sufficient justification in favor of placing this water segment-pollutant combination on the section 303(d) list in the Water Quality Limited Segments category.
	This conclusion is based on the staff findings that: 1. The data used satisfies the data quality requirements of section 6.1.4 of the Policy.
	2. The data used satisfies the data quantity requirements of section 6.1.5 of the Policy.
	3. Five of 12 samples exceeded the chemical constituents water quality objective and this exceeds the allowable frequency listed in Table 3.1 of the Listing Policy.
	4. Pursuant to section 3.11 of the Listing Policy, no additional data and information are available indicating that standards are not met.
SWRCB Staff Recommendation:	After review of the available data and information, SWRCB staff concludes that the water body-pollutant combination should be placed on the section 303(d) list because applicable water quality standards are exceeded and a pollutant contributes to or causes the problem.
Lines of Evidence:	
Numeric Line of Evidence	ce Pollutant-Water
Beneficial Use:	MU - Municipal & Domestic
Matrix:	Water
Water Quality Objective/ Water Quality Criterion:	Waters shall not contain chemical constituents in concentrations that adversely affect beneficial uses. At a minimum, water designated for use as domestic or municipal supply (MUN) shall not contain concentrations of chemical constituents in excess of the maximum contaminant levels (MCLs) specified in the following provisions of Title 22 of the California Code of Regulations, which are incorporated by reference into this plan: Tables 64431-A (Inorganic Chemicals) and 64431-B (Fluoride) of Section

	64431, Table 64444-A (Organic Chemicals) of Section 64444, and Tables 64449-A (Secondary Maximum Contaminant Levels-Consumer Acceptance Limits) and 64449-B (Secondary Maximum Contaminant Levels- Ranges) of Section 64449. This incorporation-by-reference is prospective, including future changes to the incorporated provisions as the changes take effect.
Evaluation Guideline:	California DHS Secondary MCL metal (300 µg/L).
Data Used to Assess Water Quality:	All receiving water samples were grab samples. Concentrations of iron (expressed as total recoverable) ranged from 50 ug/l in June 2002 to 590 ug/l in May 2002. The samples collected in February, May, July, August and December 2002 had total recoverable iron concentrations ranging from 300 to 590 ug/l, which are greater than the DHS secondary MCL of 300 ug/l. Five samples out of 12 receiving water samples contained levels of total recoverable iron that exceeded the MCL (Central Valley RWQCB, 2003a).
Spatial Representation:	The Deer Creek Wastewater Treatment Plant is located in the Section 16, T9N, R9E, MDB&M, adjacent to Deer Creek, a tributary to the Cosumnes River. Receiving water samples were collected at the NPDES permit R1 monitoring location, which is located in Deer Creek at the gauging station upstream of the point of discharge at the first bridge crossing Deer Creek as part of the access road to the DCWWTP.
Temporal Representation:	Receiving water sampling was conducted between February 2002 and February 2003.
Data Quality Assessment:	The QAPP demonstrates that all field-sampling procedures were conducted in a technically appropriate, efficient, and cost-effective manner, ultimately contributing to the project goals.

	Del Dueste Oreelu
Water Segment:	Del Puerto Creek
Pollutant:	Pyrethroids
Decision:	List
Weight of Evidence:	This pollutant is being considered for placement on the section 303(d) list under section 3.6 of the Listing Policy. Under section 3.6 a single line of evidence is necessary to assess listing status.
	Two lines of evidence are available in the administrative record to assess this pollutant. Based on section 3.6 the site has significant sediment toxicity and the pollutant is likely to cause or contribute to the toxic effect. A TIE is available that indicates pyrethroid pesticides are a likely cause of toxicity.
	Based on the readily available data and information, the weight of evidence indicates that there is sufficient justification in favor of placing this water segment-pollutant combination on the section 303(d) list in the Water Quality Limited Segments category.
	<ul> <li>This conclusion is based on the staff findings that:</li> <li>1. The data used satisfies the data quality requirements of section 6.1.4 of the Policy.</li> <li>2. The data used satisfies the data quantity requirements of section 6.1.5 of the Policy.</li> <li>3. Five of 7 samples exhibit sediment toxicity and this exceeds the allowable frequency listed in Table 3.1 of the Listing Policy. A TIE has been completed and the likely cause of toxicity is pyrethroid pesticides.</li> <li>4. Pursuant to section 3.11 of the Listing Policy, no additional data and information are available indicating that standards are not met.</li> </ul>
SWRCB Staff Recommendation:	After review of the available data and information, SWRCB staff concludes that the water body-pollutant combination should be placed on the section 303(d) list because applicable water quality standards are exceeded and a pollutant contributes to or causes the problem.
Lines of Evidence:	
Numeric Line of Eviden	<b>ce</b> Toxicity

Numeric Line of Evidence	Toxicity
Beneficial Use:	WA - Warm Freshwater Habitat
Matrix:	Sediment
Water Quality Objective/ Water Quality Criterion:	Waters are to remain free of toxic substances in concentrations that produce detrimental physiological responses in human, plant, animal or aquatic life. Toxicity may be caused by a single substance or the interactive effect of multiple substances (Region 5 Basin Plan, September, 1998).

Data Used to Assess Water Quality:	Five out of seven samples displayed statistically significant toxicity in the survival endpoint when compared to the negative control based on a statistical test with alpha of less than 5%. All samples were tested using the 10-day Hyalella azteca test. Samples were collected at: -Del Puerto Creek at Vineyard, on 10/9/2001, 5/29/2002 (CVRWQCB, 2002), 10/28/2002, 9/11/2002 (CVRWQCB, 2002), 4/11/2003 -Del Puerto Creek at Hwy 33 on 10/28/2002 -Del Puerto Creek 100 feet upstream of Vineyard Lane bridge on 10/28/2002 -note: samples also were collected from Del Puerto Creek at Rogers Road on 10/28/04; however, these samples did not meet the QA requirements, and have not been included in the counts (SWAMP, 2004).
Spatial Representation:	Samples were collected at three sites. Toxicity in the survival endpoint was detected at two sites.
Temporal Representation:	Samples were collected between October 2001 through October 2002. Samples were collected October 9, 2001 at Vineyard; October. 28, 2002 at Highway 33, Vineyard, and 100 feet upstream of the Vineyard Lane Bridge; and May 29, 2002 at Vineyard.
Environmental Conditions:	San Joaquin River Sub-Basin; located in Stanislaus County, on the west side of the valley floor. This stream reaches the San Joaquin River downstream of the Merced River mouth and upstream of the Tuolumne River. The sampling sites are located at Del Puerto Creek at Vineyard, Del Puerto Creek at Rogers Road, Del Puerto Creek at Highway 33, Del Puerto Creek 100 feet upstream of Vineyard Lane bridge.
Data Quality Assessment:	SWAMP QAPP. None of the samples displaying toxicity in the survival endpoint and considered as part of the data assessed had any associated QA qualifiers. Samples also were collected from Del Puerto Creek at Rogers Road on 10/28/04; however, these samples did not meet the QA requirements, and were not considered here.
Line of Evidence	Pollutant-Water
Beneficial Use	WA - Warm Freshwater Habitat
Non-Numeric Objective:	Waters are to remain free of toxic substances in concentrations that produce detrimental physiological responses in human, plant, animal or aquatic life. Toxicity may be caused by a single substance or the interactive effect of multiple substances (Region 5 Basin Plan, September, 1998)
Data Used to Assess Water Quality:	Toxicity Identification Evaluations (TIEs) were conducted on samples collected from Del Puerto Creek at Vineyard on 5/29/2002 and 9/11/2002. Toxicity was increased by the following TIE manipulations: addition of PBO and decrease of test temperatures, both suggesting evidence of pyrethroid pesticides (Central Valley Regional Water Quality Control Board, 2002).

Water Segment:	Delta Waterways (Stockton Ship Channel)
Pollutant:	Exotic Species
Decision:	List
Weight of Evidence:	This pollutant is being considered for placement on the section 303(d) list under section 3.10 of the Listing Policy. Under section 3.10 one line of evidence is necessary to assess listing status.
	Two lines of evidence are available in the administrative record to assess this pollutant. There have been numerous studies since the late 1960's showing sharp declines in phytoplankton biomass and in native species, such as the delta smelt, which has declined ten-fold over the last 20 years. Non-native species are believed to be responsible, in part, for this alteration in the Delta food web and extirpating native species.
	Based on the readily available data and information, the weight of evidence indicates that there is sufficient justification in favor of placing this water segment-pollutant combination on the section 303(d) list in the Water Quality Limited Segments category.
	<ul> <li>This conclusion is based on the staff findings that:</li> <li>1. There are numerous studies since the late 1960's.</li> <li>2. Baseline data is from data acquired from these earlier studies.</li> <li>3. Trends were determined using statistical analyses on graphs and tables.</li> <li>4. Summer chlorophyll-a decreased markedly after invasion of the non-native Asian clam. Phytoplankton is a significant source during the spring and summer for many species in the delta.</li> </ul>
	5. Phytoplankton biomass has declined over the past few decades, affecting food biomass availability for higher tropic levels. Some non-native species compete with zooplankton for food, or alter species composition of the food web. In areas where non-natives are abundant, native fishes are rare or absent.
	<ul> <li>6. It cannot be determined if the trend in water quality is expected to meet water standards by the next listing cycle.</li> <li>7. Pursuant to section 3.11 of the Listing Policy, no additional data and information are available indicating that standards are not met.</li> </ul>
SWRCB Staff Recommendation:	After review of the available data and information, SWRCB staff concludes that the water body-pollutant combination should be placed on the section 303(d) list because applicable water quality standards are exceeded and a pollutant contributes to or causes the problem.

Numeric Line of Evidence	Population/Community Degradation
Beneficial Use:	WA - Warm Freshwater Habitat
Matrix:	Water
Water Quality Objective/ Water Quality Criterion:	All waters shall be maintained free of toxic substances in concentrations that produce detrimental physiological responses in human, plant, animal, or aquatic life. This objective applies regardless of whether the toxicity is caused by a single substance or the interactive effect of multiple substances. Compliance with this objective will be determined by analyses of indicator organisms, species diversity, population density, growth anomalies, and biotoxicity tests of appropriate duration or other methods as specified by the Regional Water Board. Taken from Region 5 Basin Plan, Page III-8.00, Water Quality Objectives.
Data Used to Assess Water Quality:	The Asian clam is the species that was assessed in support of this listing. Thousands of chlorophyll-a measurements have been made in the Delta since the late 1960s and 55-93% of these measurements, depending on the year, are below 10 ug/L. Growth rates of some primary consumers are closely tied to phytoplankton availability below about 10ug/L. There is a statistically significant downward trend of phytoplankton from 1975- 1995 (Jassby et al., 2003). In 1986 the non-native Asian clam invaded Suisun Bay. The Asian clam is a consumer of phytoplankton, changing phytoplankton dynamics in Suisun Bay and the western Delta. Summer chlorophyll decreased markedly after the Asian clam invaded and phytoplankton biomass has declined over the past few decades, affecting food biomass availability for higher tropic levels of the Delta. Some non- native species compete with zooplankton for food, or alter species composition of the food web, affecting native species survival. Recent studies in the central Delta show that introduced fishes dominate (USFWS, 2004. Five-Year Review of Recovery Plan for Delta Smelt. Federal Register 68(148):45270-45271). In areas where non-natives are abundant, native fishes are rare or absent. Over the last 20 years, the native delta smelt population has taken a ten-fold decline in numbers, due in part by non-native species predation and lack of adequate food supply (USFWS, 2004).
Spatial Representation:	The Sacramento-San Joaquin Delta extends from Chipps Island to include leveed and flooded islands; river channels; sloughs; and tidal marshes. Stations were distributed throughout the Delta for sampling by the Dept. of Water Resources to assess water quality, some since the late 1960's.
Temporal Representation:	Numerous studies since the late 1960s.
Environmental Conditions:	Changes in relative diversity and abundance of native species may also be driven by habitat alteration, flow changes, or hydromodification.
Data Quality Assessment:	Peer Reviewed Journal Article and Reports.

Line of Evidence	Population/Community Degradation
Beneficial Use	WA - Warm Freshwater Habitat
Non-Numeric Objective:	All waters shall be maintained free of toxic substances in concentrations that produce detrimental physiological responses in human, plant, animal, or aquatic life. This objective applies regardless of whether the toxicity is caused by a single substance or the interactive effect of multiple substances. Compliance with this objective will be determined by analyses of indicator organisms, species diversity, population density, growth anomalies, and biotoxicity tests of appropriate duration or other methods as specified by the Regional Water Board. Taken from Region 5 Basin Plan, Page III-8.00, Water Quality Objectives.
Data Used to Assess Water Quality:	The species assessed in support of this listing are: fathead minnow, bigscale logperch, catfish, carp, and brook trout. American shad were planted in the Sacramento River in 1871, and by 1879 a commercial fishery had developed. The next successful introductions, in 1872, were carp and brook trout. In 1874, tank cars brought in four species of catfish and two species of black bass. The striped bass became one of the most successful introductions. It became one of the most abundant fish species in the Sacramento-San Joaquin Delta following the planting of a total of 432 fish in 1879 and 1882. The bigscale logperch was introduced into the Central Valley when ponds overflowed during a wet year at Beale Air Force Base. In the Central Valley, the few streams that are now dominated by fathead minnows were probably originally dominated by California roach (Moyle, P.B. 1976).
Spatial Representation:	The Sacramento-San Joaquin Delta extends from Chipps Island to include leveed and flooded islands; river channels; sloughs; and tidal marshes.

Water Segment:	Delta Waterways (central portion)
Pollutant:	Exotic Species
Decision:	List
Weight of Evidence:	This pollutant is being considered for placement on the section 303(d) list under section 3.10 of the Listing Policy. Under section 3.10 one line of evidence is necessary to assess listing status.
	Two lines of evidence are available in the administrative record to assess this pollutant. There have been numerous studies since the late 1960's showing sharp declines in phytoplankton biomass and in native species, such as the delta smelt, which has declined ten-fold over the last 20 years. Non-native species are believed to be responsible for this alteration in the Delta food web and extirpating native species.
	Based on the readily available data and information, the weight of evidence indicates that there is sufficient justification in favor of placing this water segment-pollutant combination on the section 303(d) list in the Water Quality Limited Segments category.
	<ul> <li>This conclusion is based on the staff findings that:</li> <li>1. There are numerous studies since the late 1960's.</li> <li>2. Baseline data is from data acquired from these earlier studies.</li> <li>3. Trends were determined using statistical analyses on graphs and tables.</li> <li>4. Summer chlorophyll-a decreased markedly after invasion of the non-native Asian clam. Phytoplankton is a significant source during the spring and summer for many species in the Delta.</li> </ul>
	<ol> <li>5. Phytoplankton biomass has declined over the past few decades, affecting food biomass availability for higher tropic levels. Some non-native species compete with zooplankton for food, or alter species composition of the food web. In areas where non-natives are abundant, native fishes are rare or absent.</li> <li>6. It cannot be determined if the trend in water quality is expected to meet water standards by the next listing cycle.</li> <li>7. Pursuant to section 3.11 of the Listing Policy, no additional data and</li> </ol>
	information are available indicating that standards are not met.
SWRCB Staff Recommendation:	After review of the available data and information, SWRCB staff concludes that the water body-pollutant combination should be placed on the section 303(d) list because applicable water quality standards are exceeded and a pollutant contributes to or causes the problem.

Numeric Line of Evidence	Population/Community Degradation
Beneficial Use:	WA - Warm Freshwater Habitat
Matrix:	Water
Water Quality Objective/ Water Quality Criterion:	All waters shall be maintained free of toxic substances in concentrations that produce detrimental physiological responses in human, plant, animal, or aquatic life. This objective applies regardless of whether the toxicity is caused by a single substance or the interactive effect of multiple substances. Compliance with this objective will be determined by analyses of indicator organisms, species diversity, population density, growth anomalies, and biotoxicity tests of appropriate duration or other methods as specified by the Regional Water Board. Taken from Region 5 Basin Plan, Page III-8.00, Water Quality Objectives.
Data Used to Assess Water Quality:	The Asian clam was the species assessed in support of this listing. Thousands of chlorophyll-a measurements have been made in the Delta since the late 1960s and 55-93% of these measurements, depending on the year, are below 10 ug/L. Growth rates of some primary consumers are closely tied to phytoplankton availability below about 10ug/L. There is a statistically significant downward trend of phytoplankton from 1975- 1995 (Jassby et al., 2003). In 1986 the non-native Asian clam invaded Suisun Bay. The Asian clam is a consumer of phytoplankton, changing phytoplankton dynamics in Suisun Bay and the western Delta. Summer chlorophyll decreased markedly after the Asian clam invaded and phytoplankton biomass has declined over the past few decades, affecting food biomass availability for higher tropic levels of the Delta. Some non- native species compete with zooplankton for food, or alter species composition of the food web, affecting native species survival. Recent studies in the central Delta show that introduced fishes dominate (USFWS, 2004. Five-Year Review of Recovery Plan for Delta Smelt. Federal Register 68(148):45270-45271). In areas where non-natives are abundant, native fishes are rare or absent. Over the last 20 years, the native delta smelt population has taken a ten-fold decline in numbers, due in part by non-native species predation and lack of adequate food supply (USFWS, 2004).
Spatial Representation:	The Sacramento-San Joaquin Delta extends from Chipps Island to include leveed and flooded islands; river channels; sloughs; and tidal marshes. Stations were distributed throughout the Delta for sampling by the Dept. of Water Resources to assess water quality, some since the late 1960's.
Temporal Representation:	Numerous studies since the late 1960s.
Environmental Conditions:	Changes in relative diversity and abundance of native species may also be driven by habitat alteration, flow changes, or hydromodification.
Data Quality Assessment:	Peer Reviewed Article and Reports.

Line of Evidence	Population/Community Degradation
Beneficial Use	WA - Warm Freshwater Habitat
Non-Numeric Objective:	All waters shall be maintained free of toxic substances in concentrations that produce detrimental physiological responses in human, plant, animal, or aquatic life. This objective applies regardless of whether the toxicity is caused by a single substance or the interactive effect of multiple substances. Compliance with this objective will be determined by analyses of indicator organisms, species diversity, population density, growth anomalies, and biotoxicity tests of appropriate duration or other methods as specified by the Regional Water Board. Taken from Region 5 Basin Plan, Page III-8.00, Water Quality Objectives.
Data Used to Assess Water Quality:	The species assessed in support of this listing are: fathead minnow, bigscale logperch, catfish, carp, and brook trout. American shad were planted in the Sacramento River in 1871, and by 1879 a commercial fishery had developed. The next successful introductions, in 1872, were carp and brook trout. In 1874, tank cars brought in four species of catfish and two species of black bass. The striped bass became one of the most successful introductions. It became one of the most abundant fish species in the Sacramento-San Joaquin Delta following the planting of a total of 432 fish in 1879 and 1882. The bigscale logperch was introduced into the Central Valley when ponds overflowed during a wet year at Beale Air Force Base. In the Central Valley, the few streams that are now dominated by fathead minnows were probably originally dominated by California roach (Moyle, P.B. 1976).
Spatial Representation:	The Sacramento-San Joaquin Delta extends from Chipps Island to include leveed and flooded islands; river channels; sloughs; and tidal marshes.

Water Segment:	Delta Waterways (eastern portion)
-	
Pollutant:	Exotic Species
Decision:	List
Weight of Evidence:	This pollutant is being considered for placement on the section 303(d) list under section 3.10 of the Listing Policy. Under section 3.10 one line of evidence is necessary to assess listing status.
	Two lines of evidence are available in the administrative record to assess this pollutant. There have been numerous studies since the late 1960's showing sharp declines in phytoplankton biomass and in native species, such as the delta smelt, which has declined ten-fold over the last 20 years. Non-native species are believed to be responsible for this alteration in the Delta food web and extirpating native species.
	Based on the readily available data and information, the weight of evidence indicates that there is sufficient justification in favor of placing this water segment-pollutant combination on the section 303(d) list in the Water Quality Limited Segments category.
	<ul> <li>This conclusion is based on the staff findings that:</li> <li>1. There are numerous studies since the late 1960's.</li> <li>2. Baseline data is from data acquired from these earlier studies.</li> <li>3. Trends were determined using statistical analyses on graphs and tables.</li> <li>4. Summer chlorophyll-a decreased markedly after invasion of the non-native Asian clam. Phytoplankton is a significant source during the spring and summer for many species in the Delta.</li> </ul>
	5. Phytoplankton biomass has declined over the past few decades, affecting food biomass availability for higher tropic levels. Some non-native species compete with zooplankton for food, or alter species composition of the food web. In areas where non-natives are abundant, native fishes are rare or absent.
	<ul><li>6. It cannot be determined if the trend in water quality is expected to meet water standards by the next listing cycle.</li><li>7. Pursuant to section 3.11 of the Listing Policy, no additional data and information are available indicating that standards are not met.</li></ul>
SWRCB Staff Recommendation:	After review of the available data and information, SWRCB staff concludes that the water body-pollutant combination should be placed on the section 303(d) list because applicable water quality standards are exceeded and a pollutant contributes to or causes the problem.

Numeric Line of Evidence	Population/Community Degradation
Beneficial Use:	WA - Warm Freshwater Habitat
Matrix:	Water
Water Quality Objective/ Water Quality Criterion:	All waters shall be maintained free of toxic substances in concentrations that produce detrimental physiological responses in human, plant, animal, or aquatic life. This objective applies regardless of whether the toxicity is caused by a single substance or the interactive effect of multiple substances. Compliance with this objective will be determined by analyses of indicator organisms, species diversity, population density, growth anomalies, and biotoxicity tests of appropriate duration or other methods as specified by the Regional Water Board. Taken from Region 5 Basin Plan, Page III-8.00, Water Quality Objectives.
Data Used to Assess Water Quality:	The Asian clam was the species assessed in support of this listing. Thousands of chlorophyll-a measurements have been made in the Delta since the late 1960s and 55-93% of these measurements, depending on the year, are below 10 ug/L. Growth rates of some primary consumers are closely tied to phytoplankton availability below about 10ug/L. There is a statistically significant downward trend of phytoplankton from 1975- 1995 (Jassby et al., 2003). In 1986 the non-native Asian clam invaded Suisun Bay. The Asian clam is a consumer of phytoplankton, changing phytoplankton dynamics in Suisun Bay and the western Delta. Summer chlorophyll decreased markedly after the Asian clam invaded and phytoplankton biomass has declined over the past few decades, affecting food biomass availability for higher tropic levels of the Delta. Some non- native species compete with zooplankton for food, or alter species composition of the food web, affecting native species survival. Recent studies in the central Delta show that introduced fishes dominate (USFWS, 2004. Five-Year Review of Recovery Plan for Delta Smelt. Federal Register 68(148):45270-45271). In areas where non-natives are abundant, native fishes are rare or absent. Over the last 20 years, the native delta smelt population has taken a ten-fold decline in numbers, due in part by non-native species predation and lack of adequate food supply (USFWS, 2004).
Spatial Representation:	The Sacramento-San Joaquin Delta extends from Chipps Island to include leveed and flooded islands; river channels; sloughs; and tidal marshes. Stations were distributed throughout the Delta for sampling by the Dept. of Water Resources to assess water quality, some since the late 1960's.
Temporal Representation:	Numerous studies since the late 1960s.
Environmental Conditions:	Changes in relative diversity and abundance of native species may also be driven by habitat alteration, flow changes, or hydromodification.
Data Quality Assessment:	Peer Reviewed Journal Article and Reports.

Line of Evidence	Population/Community Degradation
Beneficial Use	WA - Warm Freshwater Habitat
Data Used to Assess Water Quality:	The species assessed in support of this listing are: fathead minnow, bigscale logperch, catfish, carp, and brook trout. American shad were planted in the Sacramento River in 1871, and by 1879 a commercial fishery had developed. The next successful introductions, in 1872, were carp and brook trout. In 1874, tank cars brought in four species of catfish and two species of black bass. The striped bass became one of the most successful introductions. It became one of the most abundant fish species in the Sacramento-San Joaquin Delta following the planting of a total of 432 fish in 1879 and 1882. The bigscale logperch was introduced into the Central Valley when ponds overflowed during a wet year at Beale Air Force Base. In the Central Valley, the few streams that are now dominated by fathead minnows were probably originally dominated by California roach (Moyle, P.B. 1976).
Spatial Representation:	The Sacramento-San Joaquin Delta extends from Chipps Island to include leveed and flooded islands; river channels; sloughs; and tidal marshes.

Water Segment:	Delta Waterways (export area)
Pollutant:	Exotic Species
Decision:	List
Weight of Evidence:	This pollutant is being considered for placement on the section 303(d) list under section 3.10 of the Listing Policy. Under section 3.10 one line of evidence is necessary to assess listing status.
	Two lines of evidence are available in the administrative record to assess this pollutant. There have been numerous studies since the late 1960's showing sharp declines in phytoplankton biomass and in native species, such as the delta smelt, which has declined ten-fold over the last 20 years. Non-native species are believed to be responsible for this alteration in the Delta food web and extirpating native species.
	Based on the readily available data and information, the weight of evidence indicates that there is sufficient justification in favor of placing this water segment-pollutant combination on the section 303(d) list in the Water Quality Limited Segments category.
	<ul> <li>This conclusion is based on the staff findings that:</li> <li>1. There are numerous studies since the late 1960's.</li> <li>2. Baseline data is from data acquired from these earlier studies.</li> <li>3. Trends were determined using statistical analyses on graphs and tables.</li> <li>4. Summer chlorophyll-a decreased markedly after invasion of the non-native Asian clam. Phytoplankton is a significant source during the spring and summer for many species in the Delta.</li> </ul>
	<ul> <li>5. Phytoplankton biomass has declined over the past few decades, affecting food biomass availability for higher tropic levels. Some non-native species compete with zooplankton for food, or alter species composition of the food web. In areas where non-natives are abundant, native fishes are rare or absent.</li> <li>6. It cannot be determined if the trend in water quality is expected to meet approximate the part of the part of</li></ul>
	water standards by the next listing cycle. 7. Pursuant to section 3.11 of the Listing Policy, no additional data and information are available indicating that standards are not met.
SWRCB Staff Recommendation:	After review of the available data and information, SWRCB staff concludes that the water body-pollutant combination should be placed on the section 303(d) list because applicable water quality standards are exceeded and a pollutant contributes to or causes the problem.

Numeric Line of Evidence	Benulation (Community Benuadation
Numeric Line of Evidence	Population/Community Degradation
Beneficial Use:	WA - Warm Freshwater Habitat
Matrix:	Water
Water Quality Objective/ Water Quality Criterion:	All waters shall be maintained free of toxic substances in concentrations that produce detrimental physiological responses in human, plant, animal, or aquatic life. This objective applies regardless of whether the toxicity is caused by a single substance or the interactive effect of multiple substances. Compliance with this objective will be determined by analyses of indicator organisms, species diversity, population density, growth anomalies, and biotoxicity tests of appropriate duration or other methods as specified by the Regional Water Board. Taken from Region 5 Basin Plan, Page III-8.00, Water Quality Objectives.
Data Used to Assess Water Quality:	The Asian clam was the species assessed in support of this listing. Thousands of chlorophyll-a measurements have been made in the Delta since the late 1960s and 55-93% of these measurements, depending on the year, are below 10 ug/L. Growth rates of some primary consumers are closely tied to phytoplankton availability below about 10ug/L. There is a statistically significant downward trend of phytoplankton from 1975- 1995 (Jassby et al., 2003). In 1986 the non-native Asian clam invaded Suisun Bay. The Asian clam is a consumer of phytoplankton, changing phytoplankton dynamics in Suisun Bay and the western Delta. Summer chlorophyll decreased markedly after the Asian clam invaded and phytoplankton biomass has declined over the past few decades, affecting food biomass availability for higher tropic levels of the Delta. Some non- native species compete with zooplankton for food, or alter species composition of the food web, affecting native species survival. Recent studies in the central Delta show that introduced fishes dominate (USFWS, 2004. Five-Year Review of Recovery Plan for Delta Smelt. Federal Register 68(148):45270-45271). In areas where non-natives are abundant, native fishes are rare or absent. Over the last 20 years, the native delta smelt population has taken a ten-fold decline in numbers, due in part by non-native species predation and lack of adequate food supply (USFWS, 2004).
Spatial Representation:	The Sacramento-San Joaquin Delta extends from Chipps Island to include leveed and flooded islands; river channels; sloughs; and tidal marshes. Stations were distributed throughout the Delta for sampling by the Dept. of Water Resources to assess water quality, some since the late 1960's.
Temporal Representation:	Numerous studies since the late 1960s.
Environmental Conditions:	Changes in relative diversity and abundance of native species may also be driven by habitat alteration, flow changes, or hydromodification.
Data Quality Assessment:	Peer Reviewed Journal Article and Reports.

Line of Evidence	Population/Community Degradation
Beneficial Use	WA - Warm Freshwater Habitat
Data Used to Assess Water Quality:	The species assessed in support of this listing are: fathead minnow, bigscale logperch, catfish, carp, and brook trout. American shad were planted in the Sacramento River in 1871, and by 1879 a commercial fishery had developed. The next successful introductions, in 1872, were carp and brook trout. In 1874, tank cars brought in four species of catfish and two species of black bass. The striped bass became one of the most successful introductions. It became one of the most abundant fish species in the Sacramento-San Joaquin Delta following the planting of a total of 432 fish in 1879 and 1882. The bigscale logperch was introduced into the Central Valley when ponds overflowed during a wet year at Beale Air Force Base. In the Central Valley, the few streams that are now dominated by fathead minnows were probably originally dominated by California roach (Moyle, P.B. 1976).
Spatial Representation:	The Sacramento-San Joaquin Delta extends from Chipps Island to include leveed and flooded islands; river channels; sloughs; and tidal marshes.

Water Segment:	Delta Waterways (northern portion)
Pollutant:	Exotic Species
Decision:	List
Weight of Evidence:	This pollutant is being considered for placement on the section 303(d) list under section 3.10 of the Listing Policy. Under section 3.10 one line of evidence is necessary to assess listing status.
	Two lines of evidence are available in the administrative record to assess this pollutant. There have been numerous studies since the late 1960's showing sharp declines in phytoplankton biomass and in native species, such as the delta smelt, which has declined ten-fold over the last 20 years. Non-native species are believed to be responsible for this alteration in the Delta food web and extirpating native species.
	Based on the readily available data and information, the weight of evidence indicates that there is sufficient justification in favor of placing this water segment-pollutant combination on the section 303(d) list in the Water Quality Limited Segments category.
	<ul> <li>This conclusion is based on the staff findings that:</li> <li>1. There are numerous studies since the late 1960's.</li> <li>2. Baseline data is from data acquired from these earlier studies.</li> <li>3. Trends were determined using statistical analyses on graphs and tables.</li> <li>4. Summer chlorophyll-a decreased markedly after invasion of the non-native Asian clam. Phytoplankton is a significant source during the spring and summer for many species in the Delta.</li> </ul>
	<ol> <li>5. Phytoplankton biomass has declined over the past few decades, affecting food biomass availability for higher tropic levels. Some non-native species compete with zooplankton for food, or alter species composition of the food web. In areas where non-natives are abundant, native fishes are rare or absent.</li> <li>6. It cannot be determined if the trend in water quality is expected to meet water standards by the next listing cycle.</li> <li>7. Pursuant to section 3.11 of the Listing Policy, no additional data and</li> </ol>
SWRCB Staff Recommendation:	information are available indicating that standards are not met. After review of the available data and information, SWRCB staff concludes that the water body-pollutant combination should be placed on the section 303(d) list because applicable water quality standards are exceeded and a pollutant contributes to or causes the problem.

Numeric Line of Evidence	Population/Community Degradation
Beneficial Use:	WA - Warm Freshwater Habitat
Matrix:	Water
Water Quality Objective/ Water Quality Criterion:	All waters shall be maintained free of toxic substances in concentrations that produce detrimental physiological responses in human, plant, animal, or aquatic life. This objective applies regardless of whether the toxicity is caused by a single substance or the interactive effect of multiple substances. Compliance with this objective will be determined by analyses of indicator organisms, species diversity, population density, growth anomalies, and biotoxicity tests of appropriate duration or other methods as specified by the Regional Water Board. Taken from Region 5 Basin Plan, Page III-8.00, Water Quality Objectives.
Data Used to Assess Water Quality:	The Asian clam was the species assessed in support of this listing. Thousands of chlorophyll-a measurements have been made in the Delta since the late 1960s and 55-93% of these measurements, depending on the year, are below 10 ug/L. Growth rates of some primary consumers are closely tied to phytoplankton availability below about 10ug/L. There is a statistically significant downward trend of phytoplankton from 1975- 1995 (Jassby et al., 2003). In 1986 the non-native Asian clam invaded Suisun Bay. The Asian clam is a consumer of phytoplankton, changing phytoplankton dynamics in Suisun Bay and the western Delta. Summer chlorophyll decreased markedly after the Asian clam invaded and phytoplankton biomass has declined over the past few decades, affecting food biomass availability for higher tropic levels of the Delta. Some non- native species compete with zooplankton for food, or alter species composition of the food web, affecting native species survival. Recent studies in the central Delta show that introduced fishes dominate (USFWS, 2004. Five-Year Review of Recovery Plan for Delta Smelt. Federal Register 68(148):45270-45271). In areas where non-natives are abundant, native fishes are rare or absent. Over the last 20 years, the native delta smelt population has taken a ten-fold decline in numbers, due in part by non-native species predation and lack of adequate food supply (USFWS, 2004).
Spatial Representation:	The Sacramento-San Joaquin Delta extends from Chipps Island to include leveed and flooded islands, river channels, sloughs, and tidal marshes. Stations were distributed throughout the Delta for sampling by the Dept. of Water Resources to assess water quality, some since the late 1960's.
Temporal Representation:	Numerous studies since the late 1960s.
Environmental Conditions:	Changes in relative diversity and abundance of native species may also be driven by habitat alteration, flow changes, or hydromodification.
Data Quality Assessment:	Peer Reviewed Journal Article and Reports.

Line of Evidence	Population/Community Degradation
Beneficial Use	WA - Warm Freshwater Habitat
Non-Numeric Objective:	All waters shall be maintained free of toxic substances in concentrations that produce detrimental physiological responses in human, plant, animal, or aquatic life. This objective applies regardless of whether the toxicity is caused by a single substance or the interactive effect of multiple substances. Compliance with this objective will be determined by analyses of indicator organisms, species diversity, population density, growth anomalies, and biotoxicity tests of appropriate duration or other methods as specified by the Regional Water Board. Taken from Region 5 Basin Plan, Page III-8.00, Water Quality Objectives.
Data Used to Assess Water Quality:	The species assessed in support of this listing are: fathead minnow, bigscale logperch, catfish, carp, and brook trout. American shad were planted in the Sacramento River in 1871, and by 1879 a commercial fishery had developed. The next successful introductions, in 1872, were carp and brook trout. In 1874, tank cars brought in four species of catfish and two species of black bass. The striped bass became one of the most successful introductions. It became one of the most abundant fish species in the Sacramento-San Joaquin Delta following the planting of a total of 432 fish in 1879 and 1882. The bigscale logperch was introduced into the Central Valley when ponds overflowed during a wet year at Beale Air Force Base. In the Central Valley, the few streams that are now dominated by fathead minnows were probably originally dominated by California roach (Moyle, P.B. 1976).
Spatial Representation:	The Sacramento-San Joaquin Delta extends from Chipps Island to include leveed and flooded islands, river channels, sloughs, and tidal marshes.

Quality:

Water Segment:	Delta Waterways (northern portion)
Pollutant:	Polychlorinated biphenyls
Decision:	List
Weight of Evidence:	This pollutant is being considered for placement on the section 303(d) list under section 3.5 of the Listing Policy. One line of evidence is available in the administrative record to assess this pollutant.
	Based on the readily available data and information, the weight of evidence indicates that there is sufficient justification in favor of placing this water segment-pollutant combination on the section 303(d) list in the Water Quality Limited Segments category.
	This conclusion is based on the staff findings that: 1. The data used satisfies the data quality requirements of section 6.1.4 of the Policy.
	2. The data used satisfies the data quantity requirements of section 6.1.5 of the Policy.
	<ul> <li>3. Two of the 6 samples exceeded the OEHHA Screening Value and this exceeds the allowable frequency listed in Table 3.1 of the Listing Policy.</li> <li>4. Pursuant to section 3.11 of the Listing Policy, no additional data and information are available indicating that standards are not met.</li> </ul>
SWRCB Staff Recommendation:	After review of the available data and information, SWRCB staff concludes that the water body-pollutant combination should be placed on the section 303(d) list because applicable water quality standards are exceeded and a pollutant contributes to or causes the problem.
Lines of Evidence:	
Numeric Line of Evidenc	e Pollutant-Tissue
Beneficial Use:	CM - Commercial and Sport Fishing (CA), R1 - Water Contact Recreation
Matrix:	Tissue
Water Quality Objective/ Water Quality Criterion:	Central Valley RWQCB Basin Plan: All waters shall be maintained free of toxic substances in concentrations that are toxic to, or produce detrimental physiological responses in human, plant, animal, or aquatic life.
Evaluation Guideline:	OEHHA Screening Value of 20 ng/g for total PCBs (Brodberg & Pollock, 1999).
Data Used to Assess Wate	er Two out of 6 samples exceeded. A total of 3 filet composite samples of

Two out of 6 samples exceeded. A total of 3 filet composite samples of Data Used to Assess Water white catfish, one filet composite of smallmouth bass, and individual filet samples of channel catfish and largemouth bass were collected. White catfish were collected in 1992-93 and 1998. Channel catfish were

	collected in 1993. Largemouth bass were collected in 1998 and smallmouth bass in 2001. The guideline was exceeded in 1992 and 1998 catfish samples (TSMP, 2002).
Spatial Representation:	One station near Hood located in the river stretch from Clarksburg to Courtland along the Sacramento/Yolo County line.
Temporal Representation:	Samples were collected annually 1992-93, 1998, and 2001.
Data Quality Assessment:	Toxic Substances Monitoring Program 1992-93 Data Report.
	Environmental Chemistry Quality Assurance and Data Report for the Toxic Substances Monitoring Program, 1996-2000. Department of Fish and Game.
	Environmental Chemistry Quality Assurance and Data Report for the Toxic Substances Monitoring Program, 2001-2002. Department of Fish and Game.

Water Segment:	Delta Waterways (northwestern portion)
Pollutant:	Exotic Species
Decision:	List
Decision:	List
Weight of Evidence:	This pollutant is being considered for placement on the section 303(d) list under section 3.10 of the Listing Policy. Under section 3.10 one line of evidence is necessary to assess listing status.
	Two lines of evidence are available in the administrative record to assess this pollutant. There have been numerous studies since the late 1960's showing sharp declines in phytoplankton biomass and in native species, such as the delta smelt, which has declined ten-fold over the last 20 years. Non-native species are believed to be responsible for this alteration in the Delta food web and extirpating native species.
	Based on the readily available data and information, the weight of evidence indicates that there is sufficient justification in favor of placing this water segment-pollutant combination on the section 303(d) list in the Water Quality Limited Segments category.
	<ul> <li>This conclusion is based on the staff findings that:</li> <li>1. There are numerous studies since the late 1960's.</li> <li>2. Baseline data is from data acquired from these earlier studies.</li> <li>3. Trends were determined using statistical analyses on graphs and tables.</li> <li>4. Summer chlorophyll-a decreased markedly after invasion of the non-native Asian clam. Phytoplankton is a significant source during the spring and summer for many species in the Delta.</li> <li>5. Phytoplankton biomass has declined over the past few decades, affecting food biomass availability for higher tropic levels. Some non-native species compete with zooplankton for food, or alter species composition of the food web. In areas where non-natives are abundant, native fishes are rare or</li> </ul>
	<ul> <li>absent.</li> <li>6. It cannot be determined if the trend in water quality is expected to meet water standards by the next listing cycle.</li> <li>7. Pursuant to section 3.11 of the Listing Policy, no additional data and information are available indicating that standards are not met.</li> </ul>
SWRCB Staff Recommendation:	After review of the available data and information, SWRCB staff concludes that the water body-pollutant combination should be placed on the section 303(d) list because applicable water quality standards are exceeded and a pollutant contributes to or causes the problem.

Numeric Line of Evidence	Population/Community Degradation
Beneficial Use:	WA - Warm Freshwater Habitat
Matrix:	Water
Water Quality Objective/ Water Quality Criterion:	All waters shall be maintained free of toxic substances in concentrations that produce detrimental physiological responses in human, plant, animal, or aquatic life. This objective applies regardless of whether the toxicity is caused by a single substance or the interactive effect of multiple substances. Compliance with this objective will be determined by analyses of indicator organisms, species diversity, population density, growth anomalies, and biotoxicity tests of appropriate duration or other methods as specified by the Regional Water Board (Central Valley Regional Board Basin Plan, Page III-8.00, Water Quality Objectives.)
Data Used to Assess Water Quality:	The Asian clam was the species assessed in support of this listing. Thousands of chlorophyll-a measurements have been made in the Delta since the late 1960s and 55-93% of these measurements, depending on the year, are below 10 ug/L. Growth rates of some primary consumers are closely tied to phytoplankton availability below about 10ug/L. There is a statistically significant downward trend of phytoplankton from 1975- 1995 (Jassby et al., 2003). In 1986 the non-native Asian clam invaded Suisun Bay. The Asian clam is a consumer of phytoplankton, changing phytoplankton dynamics in Suisun Bay and the western Delta. Summer chlorophyll decreased markedly after the Asian clam invaded and phytoplankton biomass has declined over the past few decades, affecting food biomass availability for higher tropic levels of the Delta. Some non- native species compete with zooplankton for food, or alter species composition of the food web, affecting native species survival. Recent studies in the central Delta show that introduced fishes dominate (USFWS, 2004. Five-Year Review of Recovery Plan for Delta Smelt. Federal Register 68(148):45270-45271). In areas where non-natives are abundant, native fishes are rare or absent. Over the last 20 years, the native delta smelt population has taken a ten-fold decline in numbers, due in part by non-native species predation and lack of adequate food supply (USFWS, 2004).
Spatial Representation:	The Sacramento-San Joaquin Delta extends from Chipps Island to include leveed and flooded islands; river channels; sloughs; and tidal marshes. Stations were distributed throughout the Delta for sampling by the Dept. of Water Resources to assess water quality, some since the late 1960's.
Temporal Representation:	Numerous studies since the late 1960s.
Environmental Conditions:	Changes in relative diversity and abundance of native species may also be driven by habitat alteration, flow changes, or hydromodification.
Data Quality Assessment:	Peer Reviewed Journal Article and Reports.

Line of Evidence	Population/Community Degradation
Beneficial Use	WA - Warm Freshwater Habitat
Data Used to Assess Water Quality:	The species assessed in support of this listing are: fathead minnow, bigscale logperch, catfish, carp, brook trout and American shad. American shad were planted in the Sacramento River in 1871, and by 1879 a commercial fishery had developed. The next successful introductions, in 1872, were carp and brook trout. In 1874, tank cars brought in four species of catfish and two species of black bass. The striped bass became one of the most successful introductions. It became one of the most abundant fish species in the Sacramento-San Joaquin Delta following the planting of a total of 432 fish in 1879 and 1882. The bigscale logperch was introduced into the Central Valley when ponds overflowed during a wet year at Beale Air Force Base. In the Central Valley, the few streams that are now dominated by fathead minnows were probably originally dominated by California roach (Moyle, P.B. 1976).
Spatial Representation:	The Sacramento-San Joaquin Delta extends from Chipps Island to include leveed and flooded islands; river channels; sloughs; and tidal marshes.

Water Segment:	Delta Waterways (southern portion)
Pollutant:	Exotic Species
Decision:	List
Weight of Evidence:	This pollutant is being considered for placement on the section 303(d) list under section 3.10 of the Listing Policy. Under section 3.10 one line of evidence is necessary to assess listing status.
	Two lines of evidence are available in the administrative record to assess this pollutant. There have been numerous studies since the late 1960's showing sharp declines in phytoplankton biomass and in native species, such as the delta smelt, which has declined ten-fold over the last 20 years. Non-native species are believed to be responsible for this alteration in the Delta food web and extirpating native species.
	Based on the readily available data and information, the weight of evidence indicates that there is sufficient justification in favor of placing this water segment-pollutant combination on the section 303(d) list in the Water Quality Limited Segments category.
	<ul> <li>This conclusion is based on the staff findings that:</li> <li>1. There are numerous studies since the late 1960's.</li> <li>2. Baseline data is from data acquired from these earlier studies.</li> <li>3. Trends were determined using statistical analyses on graphs and tables.</li> <li>4. Summer chlorophyll-a decreased markedly after invasion of the non-native Asian clam. Phytoplankton is a significant source during the spring and summer for many species in the Delta.</li> <li>5. Phytoplankton biomass has declined over the past few decades, affecting</li> </ul>
	<ul> <li>food biomass availability for higher tropic levels. Some non-native species compete with zooplankton for food, or alter species composition of the food web. In areas where non-natives are abundant, native fishes are rare or absent.</li> <li>6. It cannot be determined if the trend in water quality is expected to meet water standards by the next listing cycle.</li> <li>7. Pursuant to section 3.11 of the Listing Policy, no additional data and information are available indicating that standards are not met.</li> </ul>
SWRCB Staff Recommendation:	After review of the available data and information, SWRCB staff concludes that the water body-pollutant combination should be placed on the section 303(d) list because applicable water quality standards are exceeded and a pollutant contributes to or causes the problem.

Numeric Line of Evidence	Population/Community Degradation
Beneficial Use:	WA - Warm Freshwater Habitat
Matrix:	Water
Water Quality Objective/ Water Quality Criterion:	All waters shall be maintained free of toxic substances in concentrations that produce detrimental physiological responses in human, plant, animal, or aquatic life. This objective applies regardless of whether the toxicity is caused by a single substance or the interactive effect of multiple substances. Compliance with this objective will be determined by analyses of indicator organisms, species diversity, population density, growth anomalies, and biotoxicity tests of appropriate duration or other methods as specified by the Regional Water Board (Central Valley Regional Board Basin Plan, Page III-8.00, Water Quality Objectives.)
Data Used to Assess Water Quality:	The Asian clam was the species assessed in support of this listing. Thousands of chlorophyll-a measurements have been made in the Delta since the late 1960s and 55-93% of these measurements, depending on the year, are below 10 ug/L. Growth rates of some primary consumers are closely tied to phytoplankton availability below about 10ug/L. There is a statistically significant downward trend of phytoplankton from 1975- 1995 (Jassby et al., 2003). In 1986 the non-native Asian clam invaded Suisun Bay. The Asian clam is a consumer of phytoplankton, changing phytoplankton dynamics in Suisun Bay and the western Delta. Summer chlorophyll decreased markedly after the Asian clam invaded and phytoplankton biomass has declined over the past few decades, affecting food biomass availability for higher tropic levels of the Delta. Some non- native species compete with zooplankton for food, or alter species composition of the food web, affecting native species survival. Recent studies in the central Delta show that introduced fishes dominate (USFWS, 2004. Five-Year Review of Recovery Plan for Delta Smelt. Federal Register 68(148):45270-45271). In areas where non-natives are abundant, native fishes are rare or absent. Over the last 20 years, the native delta smelt population has taken a ten-fold decline in numbers, due in part by non-native species predation and lack of adequate food supply (USFWS, 2004).
Spatial Representation:	The Sacramento-San Joaquin Delta extends from Chipps Island to include leveed and flooded islands; river channels; sloughs; and tidal marshes. Stations were distributed throughout the Delta for sampling by the Dept. of Water Resources to assess water quality, some since the late 1960's.
Temporal Representation:	Numerous studies since the late 1960s.
Environmental Conditions:	Changes in relative diversity and abundance of native species may also be driven by habitat alteration, flow changes, or hydromodification.
Data Quality Assessment:	Peer Reviewed Journal Article and Reports.

Line of Evidence	Population/Community Degradation
Beneficial Use	WA - Warm Freshwater Habitat
Non-Numeric Objective:	All waters shall be maintained free of toxic substances in concentrations that produce detrimental physiological responses in human, plant, animal, or aquatic life. This objective applies regardless of whether the toxicity is caused by a single substance or the interactive effect of multiple substances. Compliance with this objective will be determined by analyses of indicator organisms, species diversity, population density, growth anomalies, and biotoxicity tests of appropriate duration or other methods as specified by the Regional Water Board. Taken from Region 5 Basin Plan, Page III-8.00, Water Quality Objectives.
Data Used to Assess Water Quality:	The species assessed in support of this listing are: fathead minnow, bigscale logperch, catfish, carp, and brook trout. American shad were planted in the Sacramento River in 1871, and by 1879 a commercial fishery had developed. The next successful introductions, in 1872, were carp and brook trout. In 1874, tank cars brought in four species of catfish and two species of black bass. The striped bass became one of the most successful introductions. It became one of the most abundant fish species in the Sacramento-San Joaquin Delta following the planting of a total of 432 fish in 1879 and 1882. The bigscale logperch was introduced into the Central Valley when ponds overflowed during a wet year at Beale Air Force Base. In the Central Valley, the few streams that are now dominated by fathead minnows were probably originally dominated by California roach (Moyle, P.B. 1976).
Spatial Representation:	The Sacramento-San Joaquin Delta extends from Chipps Island to include leveed and flooded islands, river channels, sloughs, and tidal marshes.

Water Segment:	Delta Waterways (western portion)
Pollutant:	Exotic Species
Decision:	List
Weight of Evidence:	This pollutant is being considered for placement on the section 303(d) list under section 3.10 of the Listing Policy. Under section 3.10 one line of evidence is necessary to assess listing status.
	Two lines of evidence are available in the administrative record to assess this pollutant. There have been numerous studies since the late 1960's showing sharp declines in phytoplankton biomass and in native species, such as the delta smelt, which has declined ten-fold over the last 20 years. Non-native species are believed to be responsible for this alteration in the Delta food web and extirpating native species.
	Based on the readily available data and information, the weight of evidence indicates that there is sufficient justification in favor of placing this water segment-pollutant combination on the section 303(d) list in the Water Quality Limited Segments category.
	<ul> <li>This conclusion is based on the staff findings that:</li> <li>1. There are numerous studies since the late 1960's.</li> <li>2. Baseline data is from data acquired from these earlier studies.</li> <li>3. Trends were determined using statistical analyses on graphs and tables.</li> <li>4. Summer chlorophyll-a decreased markedly after invasion of the non-native Asian clam. Phytoplankton is a significant source during the spring and summer for many species in the Delta.</li> </ul>
	<ul> <li>5. Phytoplankton biomass has declined over the past few decades, affecting food biomass availability for higher tropic levels. Some non-native species compete with zooplankton for food, or alter species composition of the food web. In areas where non-natives are abundant, native fishes are rare or absent.</li> <li>6. It cannot be determined if the trend in water quality is expected to meet</li> </ul>
	water standards by the next listing cycle. 7. Pursuant to section 3.11 of the Listing Policy, no additional data and information are available indicating that standards are not met.
SWRCB Staff Recommendation:	After review of the available data and information, SWRCB staff concludes that the water body-pollutant combination should be placed on the section 303(d) list because applicable water quality standards are exceeded and a pollutant contributes to or causes the problem.

Numeric Line of Evidence	Population/Community Degradation
Beneficial Use:	WA - Warm Freshwater Habitat
Matrix:	Water
Water Quality Objective/ Water Quality Criterion:	All waters shall be maintained free of toxic substances in concentrations that produce detrimental physiological responses in human, plant, animal, or aquatic life. This objective applies regardless of whether the toxicity is caused by a single substance or the interactive effect of multiple substances. Compliance with this objective will be determined by analyses of indicator organisms, species diversity, population density, growth anomalies, and biotoxicity tests of appropriate duration or other methods as specified by the Regional Water Board (Central Valley Regional Board Basin Plan, Page III-8.00, Water Quality Objectives.)
Data Used to Assess Water Quality:	The Asian clam was the species assessed in support of this listing. Thousands of chlorophyll-a measurements have been made in the Delta since the late 1960's and 55-93% of these measurements, depending on the year, are below 10 ug/L. Growth rates of some primary consumers are closely tied to phytoplankton availability below about 10ug/L. There is statistically significant downward trend of phytoplankton from 1975-1995 (Jassby et al., 2003). In 1986 the non-native Asian clam invaded Suisun Bay. The Asian clam is a consumer of phytoplankton, changing phytoplankton dynamics in Suisun Bay and the western Delta. Summer chlorophyll decreased markedly after the Asian clam invaded and phytoplankton biomass has declined over the past few decades, affecting food biomass availability for higher tropic levels of the Delta. Some non- native species compete with zooplankton for food, or alter species composition of the food web, affecting native species survival. Recent studies in the central Delta show that introduced fishes dominate (USFWS, 2004. Five-Year Review of Recovery Plan for Delta Smelt. Federal Register 68(148):45270-45271). In areas where non-natives are abundant, native fishes are rare or absent. Over the last 20 years, the native delta smelt population has taken a ten-fold decline in numbers, due in part by non-native species predation and lack of adequate food supply (USFWS, 2004).
Spatial Representation:	The Sacramento-San Joaquin Delta extends from Chipps Island to include leveed and flooded islands, river channels, sloughs, and tidal marshes. Stations were distributed throughout the Delta for sampling by the Dept. of Water Resources to assess water quality, some since the late 1960's.
Temporal Representation:	Numerous studies since the late 1960's.
Environmental Conditions:	Changes in relative diversity and abundance of native species may also be driven by habitat alteration, flow changes, or hydromodification.
Data Quality Assessment:	Peer Reviewed Journal Article and Reports.

Line of Evidence	Population/Community Degradation
Beneficial Use	WA - Warm Freshwater Habitat
Non-Numeric Objective:	All waters shall be maintained free of toxic substances in concentrations that produce detrimental physiological responses in human, plant, animal, or aquatic life. This objective applies regardless of whether the toxicity is caused by a single substance or the interactive effect of multiple substances. Compliance with this objective will be determined by analyses of indicator organisms, species diversity, population density, growth anomalies, and biotoxicity tests of appropriate duration or other methods as specified by the Regional Water Board. Taken from Region 5 Basin Plan, Page III-8.00, Water Quality Objectives.
Data Used to Assess Water Quality:	The species assessed in support of this listing are: fathead minnow, bigscale logperch, catfish, carp, and brook trout. American shad were planted in the Sacramento River in 1871, and by 1879 a commercial fishery had developed. The next successful introductions, in 1872, were carp and brook trout. In 1874, tank cars brought in four species of catfish and two species of black bass. The striped bass became one of the most successful introductions. It became one of the most abundant fish species in the Sacramento-San Joaquin Delta following the planting of a total of 432 fish in 1879 and 1882. The bigscale logperch was introduced into the Central Valley when ponds overflowed during a wet year at Beale Air Force Base. In the Central Valley, the few streams that are now dominated by fathead minnows were probably originally dominated by California roach (Moyle, P.B. 1976).
Spatial Representation:	The Sacramento-San Joaquin Delta extends from Chipps Island to include leveed and flooded islands, river channels, sloughs, and tidal marshes.

Water Segment:	Feather River, North Fork (below Lake Almanor)
Pollutant:	Mercury
Decision:	List
Weight of Evidence:	This pollutant is being considered for placement on the section 303(d) list under section 3.5 of the Listing Policy. Under section 3.5 a single line of evidence is necessary to assess listing status.
	Two lines of evidence are available in the administrative record to assess this pollutant. A large number of tissue samples exceed the OEHHA Screening Value for mercury.
	Based on the readily available data and information, the weight of evidence indicates that there is sufficient justification in favor of placing this water segment-pollutant combination on the section 303(d) list in the Water Quality Limited Segments category.
	<ul> <li>This conclusion is based on the staff findings that:</li> <li>1. The data used satisfies the data quality requirements of section 6.1.4 of the Policy.</li> <li>2. The data used satisfies the data quantity requirements of section 6.1.5 of the Policy.</li> <li>3. Fourteen of 59 tissue samples exceeded the OEHHA screening value for mercury and this exceeds the allowable frequency listed in Table 3.1 of the Listing Policy.</li> <li>4. Pursuant to section 3.11 of the Listing Policy, no additional data and information are available indicating that standards are not met.</li> </ul>
SWRCB Staff Recommendation:	After review of the available data and information, SWRCB staff concludes that the water body-pollutant combination should be placed on the section 303(d) list because applicable water quality standards are not being exceeded.
Lines of Evidence:	
Numeric Line of Evidence	e Pollutant-Tissue
Beneficial Use: Matrix:	CM - Commercial and Sport Fishing (CA), CO - Cold Freshwater Habitat Tissue
Evaluation Guideline:	The OEHHA screening value for protection of humans eating fish is 0.3 ppm or 300 ppb for mercury.

Data Used to Assess Water Quality: Three Sacramento suckers, 1 rainbow trout, 1 brown trout, 2 smallmouth bass, and several crayfish were collected from Belden Forebay (upstream of dredge disposal pile). Belden total mercury values in suckers ranged from 54.7-92.8 ppb. The trout values were 54.5 ppb

Spatial Representation: Temporal Representation: Environmental Conditions: Data Quality Assessment:	<ul> <li>(rainbow) and 70.6 ppb (brown). The bass total mercury values were 114.0 and 56.7 ppb. The crayfish value was 33.3 ppb. No data were available from the North Fork of the Feather River (below the dredge disposal pile) (PG&amp;E, 2002).</li> <li>Seven upstream fish samples were taken at Belden Forebay.</li> <li>Upstream samples were collected August 14, 2001.</li> <li>Unknown, probably relatively low flows.</li> <li>Extensive QA/QC information included in report. Appears to follow standard laboratory requirements.</li> </ul>
Numeric Line of Evidence	Pollutant-Tissue
Beneficial Use:	CM - Commercial and Sport Fishing (CA), CO - Cold Freshwater Habitat
Matrix:	Tissue
Evaluation Guideline:	The OEHHA screening value for protection of humans eating fish is 0.3 ppm for mercury (Brodberg & Pollock, 1999).
Data Used to Assess Water Quality:	Six Sacramento suckers, 1 rainbow trout, 2 Sacramento pike minnow, and 9 smallmouth bass were collected upstream (of Poe Powerhouse). Upstream total mercury values in smallmouth bass ranged from 0.09- 0.27 ppm (average = 0.13 ppm), however only 1 sample exceeded with a value of 0.90 ppm. The trout value was 0.07 ppm. The two pike minnow values were 0.33 and 0.18 ppm, with the 0.33 ppm sample exceeding the objective. Upstream Sacramento sucker values were unavailable. Six Sacramento suckers, 2 rainbow trout, 8 Sacramento pike minnow, 9 smallmouth bass, and 9 spotted bass were collected downstream (of Poe Powerhouse). Downstream total mercury values in smallmouth bass ranged from 0.11-0.32 ppm (average = 0.17 ppm), however 1 of the 9 samples exceeded the objective. Mercury values in spotted bass ranged from 0.19-0.65 ppm (average = 0.33 ppm), however 4 of the 9 samples exceeded the objective. Mercury values in pike minnows ranged from 0.22-0.98 ppm (average = 0.57 ppm), however 7 of the 8 samples exceeded the objective. The two trout values were 0.03 and 0.04 ppm. Downstream Sacramento sucker values were unavailable (PG&E, 2003a).
Spatial Representation:	Sampling: 18 upstream (of Poe Powerhouse) and 34 downstream fish tissue samples taken.
Temporal Representation:	Upstream data collected 11/21/2002 and 6/16/2003 as part of overall Poe Project (Poe Reservoir and Big Bend Dam reservoir below Poe Powerhouse). This data covers both winter (wet) and summer (dry) periods.
	Downstream data collected 12/4/2002, 12/5/2002, and 6/19/2003.
Environmental Conditions:	Data from both relatively low and relatively high flow periods are included.
Data Quality Assessment:	Unknown, but PG&E was responsible.

Water Segment:	Feather River, North Fork (below Lake Almanor)
Pollutant:	Temperature, water
Decision:	List
Weight of Evidence:	This pollutant is being considered for placement on the section 303(d) list under section 3.2 of the Listing Policy. Under section 3.2 a single line of evidence is necessary to assess listing status.
	Eight lines of evidence are available in the administrative record to assess this pollutant. A large number of annual maximum temperature values exceeded the 21.0°C criteria. Historical and current fisheries data shows that native fish species decline and change in abundance could be attributed to water temperature.
	Based on the readily available data and information, the weight of evidence indicates that there is sufficient justification in favor of placing this water segment-pollutant combination on the section 303(d) list in the Water Quality Limited Segments category.
	This conclusion is based on the staff findings that: 1. The data used satisfies the data quality requirements of section 6.1.4 of the Policy.
	<ol> <li>2. The data used satisfies the data quantity requirements of section 6.1.5 of the Policy.</li> <li>3. The total number of annual maximum temperatures was 41. Of this total, there were 35 values that exceeded the 21.0°C steelhead criteria and this exceeds the allowable frequency listed in Table 3.2 of the Listing Policy.</li> <li>4. Pursuant to section 3.11 of the Listing Policy, no additional data and information are available indicating that standards are not met.</li> </ol>
SWRCB Staff Recommendation:	After review of the available data and information, SWRCB staff concludes that the water body-pollutant combination should be placed on the section 303(d) list because applicable water quality standards are exceeded and a pollutant contributes to or causes the problem.
Lines of Evidence:	
Numeric Line of Evidence	ce Pollutant-Water
Beneficial Use:	CO - Cold Freshwater Habitat
Matrix:	Water
Water Quality Objective/ Water Quality Criterion:	"The natural receiving water temperature of intrastate waters shall not be altered unless it can be demonstrated to the satisfaction of the Regional Water Board that such alteration in temperature does not adversely affect

"The natural receiving water temperature of intrastate waters shall not be altered unless it can be demonstrated to the satisfaction of the Regional Water Board that such alteration in temperature does not adversely affect beneficial uses."

	"At no time or place shall the temperature of COLD or WARM intrastate waters be increased more than 5°F above natural receiving water temperature. Temperature changes due to controllable factors shall be limited for the water bodies specified as described in Table III-4. To the extent of any conflict with the above, the more stringent objective applies."
Evaluation Guideline:	The guideline used was from Sullivan et al. (2000). Published Temperature Thresholds-Peer Reviewed Literature, which includes reviewed sub-lethal and acute temperature thresholds from a wide range of studies, incorporating information from laboratory-based research, field observations, and risk assessment approaches. This report calculated the Annual Maximum (instantaneous maximum observed during the summer) upper threshold criterion for steelhead trout as 21.0°C. The risk assessment approach used by Sullivan et al. (2000) suggests that an upper threshold for the Annual Maximum of 21.0°C for steelhead will reduce average growth 10% from optimum.
Data Used to Assess Water Quality:	Temperature measurements were taken over the span of 4 years (1999, 2000, 2002 and 2003) from May or June to September at 25 different monitoring stations along the North Fork of the Feather River. For each station, temperature monitoring was continuous and taken at 5 or 15 minute intervals, depending on the station and year monitored, using digital thermographs. Based on the data provided, all 10 monitoring stations exceeded the 21.0°C annual maximum criterion for steelhead either once or more than once during the sampling period from 1999 to 2003. For each monitoring year, each station had a set of 4 to 5 hourly maximum temperature values (except for those months when sampling did not occur), a value for each month. Based on each set of values the annual maximum temperature for each year was determined. There was a total of 41 annual maximum temperature values that exceeded the 21.0°C criteria (PG&E, 2003c; PG&E, 2003a).
Spatial Representation:	There were 25 sampling stations spanning the length of the North Fork of the Feather River. Ten of these stations were for years 1999, 2000 and 2003. Fifteen stations were for 2002.
Temporal Representation:	Samples were taken during 1999, 2000, 2002 and 2003 from either May or June to September. For each station, temperature monitoring was continuous and taken at 5 or 15 minute intervals, depending on the station and year monitored.
Data Quality Assessment:	High Quality - automatic data loggers, several years/water year types. Quality assurance well documented.
Numeric Line of Evidence	Population/Community Degradation
Beneficial Use:	CO - Cold Freshwater Habitat
Matrix:	-N/A
Water Quality Objective/ Water Quality Criterion:	In the absence of necessary data to interpret numeric water quality objectives, recent temperature monitoring data shall be compared to the temperature requirements of aquatic life in the water segment. In many cases, fisheries, particularly salmonids, represent the beneficial uses

	most sensitive to temperature. Information on current and historic conditions and distribution of sensitive beneficial uses (e.g., fishery resources) in the water segment is necessary, as well as recent temperature data reflective of conditions experienced by the most sensitive life stage of the aquatic life species. If temperature data from past (historic) periods corresponding to times when the beneficial use was fully supported are not available, information about presence/absence or abundance of sensitive aquatic life species shall be used to infer past (historic) temperature conditions if loss of habitat, diversions, toxic spills, and other factors are also considered (Water Quality Control Policy for CWA Section 303(d) List, 2004).
Data Used to Assess Water Quality:	Trout were measured from the tip of the snout to the next larger 1/10 inch beyond the fork of the tail. Data were segregated into two halves, according to place of origin in the census section, using Mosquito Creek as the dividing line. Since anglers fished both above and below the Creek, there are three data categories: upper, lower and both sections. The average trout fork length was 10.17 inches. Trout consisted of 79.3% of total catch, suckers (Catostomus occidentalis) 11.6%, and hardheads (Mylopharodon conocephalus and Ptychocheilus grandis) 9.1%. Rainbow trout made up of about 60% of total catch and rough fish were 20.7%. Percentage of suckers in the catch remained remarkably similar throughout the summer. Rock Creek Reservoir is known to contain large numbers of hardheads and is two miles downstream of the census section. Hardheads did migrate into the lower section but did not migrate to any extent into the upper section. Total trout catch number was 6,615 with 3,795 trout caught in 11,511.5 angler-hours. Study concluded that catch numbers are dependent on skill of anglers, amount of angler-hours, and amount of fish in river. Conditions for growth were equally good in each section, since weight-length curves were virtually identical. Rainbow trout from the reduced flow Rock Creek Section 5-15 miles downstream weighed decidedly less at any length than those in the census section. Trout caught on season opening weekend of 1954 averaged a full inch longer than those caught in 1953; 10.7 inches versus 9.7 inches. In 1952, 40,000 rainbow trout fingerlings were planted. In 1953, 38,500 rainbow trout fingerlings were planted. In 1954, no rainbow trout fingerlings were planted (Rowley, W. 1955).
Spatial Representation:	Feather River, North Fork between Caribou Powerhouse and lower end of Gansner Bar. Census was divided into upper and lower sections. The upper section is designated from the Caribou Powerhouse to Mosquito Creek. The lower section is designated from the lower end of Gansner Bar to Mosquito Creek. Total length of the census section was 8.3 miles.
Temporal Representation:	Census was conducted in 1954 from May 29 to September 10. Other historical data from 1952 and 1953 were included in the report. Data collected in the 15-week census period were grouped into three 5-week periods, each of which included one of the 3-day holiday weekends.
Environmental Conditions:	Changes in relative diversity and abundance of native cold freshwater species may also be driven by habitat alteration, flow changes, sedimentation, hydromodification or the introduction of non-native species.

Numeric Line of Evidence	Population/Community Degradation
Beneficial Use:	CO - Cold Freshwater Habitat
Matrix:	-N/A
Water Quality Objective/ Water Quality Criterion:	In the absence of necessary data to interpret numeric water quality objectives, recent temperature monitoring data shall be compared to the temperature requirements of aquatic life in the water segment. In many cases, fisheries, particularly salmonids, represent the beneficial uses most sensitive to temperature. Information on current and historic conditions and distribution of sensitive beneficial uses (e.g., fishery resources) in the water segment is necessary, as well as recent temperature data reflective of conditions experienced by the most sensitive life stage of the aquatic life species. If temperature data from past (historic) periods corresponding to times when the beneficial use was fully supported are not available, information about presence/absence or abundance of sensitive aquatic life species shall be used to infer past (historic) temperature conditions if loss of habitat, diversions, toxic spills, and other factors are also considered (Water Quality Control Policy for CWA Section 303(d) List, 2004).
Data Used to Assess Water Quality:	The completion in 1950 of the Rock Creek-Cresta Project on the North Fork Feather River has resulted in major reductions in the trout fishery. Prior to 1950 the river was a trophy rainbow trout fishery. Both rainbow and brown trout were in abundance prior to 1950. In 1946 there were an estimated 31,500 angler days with 3 trout caught per angler day or 1 fish per angler hour. By 1954 the catch per angler hour was 0.23 and 0.29. In 1976 there were approximately 2,000 angler days. By 1981 through 1985, the mean annual values of catch per angler hour were 0.21 and 0.18 respectively. For this study, which occurred from 1981-1986, daily minimum water temperatures exceeded 20 degrees C during much of midsummer and occasionally exceeded 22.5 degrees C. Daily maximum temperatures reached as high as 23.5 degrees C. Temperatures were even higher under extreme low flow conditions. Infectious fish diseases, such as C. Shasta, perpetuate more rapidly with increased water temperatures. This causes induced losses in native salmonids. This disease was found each year in fish sampled for this study. In this study, rainbow trout averaged 17.08 and 22.89% of the fish caught (Wixom, L.H. 1989).
Spatial Representation:	North Fork Feather River including the Rock Creek Cresta area.
Temporal Representation:	Monitoring occurred each fall from 1982 to 1985.
Environmental Conditions:	Changes in relative diversity and abundance of native cold freshwater species may also be driven by habitat alteration, flow changes, sedimentation, hydromodification or the introduction of non-native species.
Numeric Line of Evidence	Population/Community Degradation
Beneficial Use:	CO - Cold Freshwater Habitat
Matrix:	-N/A
Water Quality Objective/ Water Quality Criterion:	In the absence of necessary data to interpret numeric water quality objectives, recent temperature monitoring data shall be compared to the

	temperature requirements of aquatic life in the water segment. In many cases, fisheries, particularly salmonids, represent the beneficial uses most sensitive to temperature. Information on current and historic conditions and distribution of sensitive beneficial uses (e.g., fishery resources) in the water segment is necessary, as well as recent temperature data reflective of conditions experienced by the most sensitive life stage of the aquatic life species. If temperature data from past (historic) periods corresponding to times when the beneficial use was fully supported are not available, information about presence/absence or abundance of sensitive aquatic life species shall be used to infer past (historic) temperature conditions if loss of habitat, diversions, toxic spills, and other factors are also considered (Water Quality Control Policy for CWA Section 303(d) List, 2004).
Data Used to Assess Water Quality:	Species of fishes present in the North Fork Feather River as of 1950 were: rainbow trout (in abundance), brown trout (in abundance), black bass (large & small mouth), suckers, squawfish (Sacramento pike), hardheads (Mylopharodon), carp, bullheads (cottoids), and dace. Rainbow trout spawn from December to May. Brown trout spawn from October to December. Historical surface water temperature records taken at Lake Almanor on the North Fork have shown the temperature approaching 80 degrees Fahrenheit, which is very near the limit of tolerance for trout. Shasta reservoir historical surface water temperature records have recorded temperatures of 90 degrees Fahrenheit. These temperatures were taken prior to the construction of the Rock Creek Dam and Cresta Dam diversions by PG&E (Wales et al. 1952).
Spatial Representation:	Feather River, North Fork and also at Lake Almanor on the Feather River and Shasta reservoir.
Temporal Representation:	1950.
Environmental Conditions:	Changes in relative diversity and abundance of native cold freshwater species may also be driven by habitat alteration, flow changes, sedimentation, hydromodification or the introduction of non-native species.
Data Quality Assessment:	Unknown.
Data Quality Assessment:	-
Numeric Line of Evidence	Unknown. Population/Community Degradation
	Unknown.

	used to infer past (historic) temperature conditions if loss of habitat, diversions, toxic spills, and other factors are also considered (Water Quality Control Policy for CWA Section 303(d) List, 2004).
Data Used to Assess Water Quality:	Both native and non-native species; Sacramento sucker, smallmouth bass, hardhead, Sacramento pikeminnow, and riffle sculpin were captured at all 3 sampling sites within the Poe Project bypass reach on the North Fork Feather River. Common carp and rainbow trout were captured at Bardee Bar and common carp were captured at the Poe Powerhouse site. For all sites combined, there was a total of 313 fish caught. Of this total, only 1 rainbow trout was caught. This adult trout was caught by gillnet during the day at the Bardee Bar site. The number of fish caught at all the sites combined were: 118 Sacramento suckers, 83 smallmouth bass, 86 hardhead, 16 Sacramento pikeminnow, 6 riffle sculpin, 3 common carp and 1 rainbow trout (PG&E, 2003a).
Spatial Representation:	Three sites were sampled. They were located on the North Fork Feather River. The sites were the Bardee Bar site, at the Mill Creek Confluence site, and at the Poe Powerhouse site.
Temporal Representation:	Fish were surveyed during daylight and twilight hours based on this schedule: Mill Creek site on 9/26/00 from 10:40am-4:03pm and 4:50pm-6:30pm; Bardee Bar site on 9/27/00 from 11:25am-3:50pm and 4:25pm-5:50pm; and at the Poe Powerhouse site on 9/28/00 from 11:26am-4:37pm and 4:44pm-6:16pm.
Environmental Conditions:	Changes in relative diversity and abundance of native cold freshwater species may also be driven by habitat alteration, flow changes, sedimentation, hydromodification or the introduction of non-native species.
Numeric Line of Evidence	Population/Community Degradation
Numeric Line of Evidence Beneficial Use:	
	Population/Community Degradation
Beneficial Use:	Population/Community Degradation CO - Cold Freshwater Habitat

	to Belden, percent composition by length: 0% were Fry, 5% were Yearlings, and 95% were Adults. North Fork Feather River, Rock Creek Dam to Cresta Powerhouse, percent composition by length: 0% were Fry, 2% were Yearlings, and 98% were Adults. In 1969 on the N.F. Feather River downstream from Caribou Powerhouse, the mean minimum flow was reduced from 1000 to 100 cfs. During 1954, before water diversion, the stream yielded 63 lbs/acre of trout to anglers. The standing crop was probably of similar magnitude. In 1972, three years after the flow had been reduced, the wild trout population dropped to 10 lbs/acre. This was probably due to a number of factors including but not limited to, decreased flow, increased surface water temperature, and possibly non-native species competition (Gerstung, E.R. 1973).
Spatial Representation:	Fish population estimates were collected by electro fishing and rotenone from 289 study sections on 102 coldwater streams within the northern Sierra Nevada.
Temporal Representation:	In the late summer. It appears the study occurred in 1972 and/or 1973.
Environmental Conditions:	Changes in relative diversity and abundance of native cold freshwater species may also be driven by habitat alteration, flow changes, sedimentation, hydromodification or the introduction of non-native species.
Data Quality Assessment:	Peer Reviewed Journal Article.
Line of Evidence	Population/Community Degradation
Beneficial Use	CO - Cold Freshwater Habitat
Non-Numeric Objective:	In the absence of necessary data to interpret numeric water quality objectives, recent temperature monitoring data shall be compared to the temperature requirements of aquatic life in the water segment. In many
	cases, fisheries, particularly salmonids, represent the beneficial uses most sensitive to temperature. Information on current and historic conditions and distribution of sensitive beneficial uses (e.g., fishery resources) in the water segment is necessary, as well as recent temperature data reflective of conditions experienced by the most sensitive life stage of the aquatic life species. If temperature data from past (historic) periods corresponding to times when the beneficial use was fully supported are not available, information about presence/absence or abundance of sensitive aquatic life species shall be used to infer past (historic) temperature conditions if loss of habitat, diversions, toxic spills, and other factors are also considered (Water Quality Control Policy for CWA Section 303(d) List, 2004).
Data Used to Assess Water Quality:	cases, fisheries, particularly salmonids, represent the beneficial uses most sensitive to temperature. Information on current and historic conditions and distribution of sensitive beneficial uses (e.g., fishery resources) in the water segment is necessary, as well as recent temperature data reflective of conditions experienced by the most sensitive life stage of the aquatic life species. If temperature data from past (historic) periods corresponding to times when the beneficial use was fully supported are not available, information about presence/absence or abundance of sensitive aquatic life species shall be used to infer past (historic) temperature conditions if loss of habitat, diversions, toxic spills, and other factors are also considered (Water
	<ul> <li>cases, fisheries, particularly salmonids, represent the beneficial uses most sensitive to temperature. Information on current and historic conditions and distribution of sensitive beneficial uses (e.g., fishery resources) in the water segment is necessary, as well as recent temperature data reflective of conditions experienced by the most sensitive life stage of the aquatic life species. If temperature data from past (historic) periods corresponding to times when the beneficial use was fully supported are not available, information about presence/absence or abundance of sensitive aquatic life species shall be used to infer past (historic) temperature conditions if loss of habitat, diversions, toxic spills, and other factors are also considered (Water Quality Control Policy for CWA Section 303(d) List, 2004).</li> <li>A photo from 1915 shows a Maidu Indian woman with her catch of fish for the day from the North Fork Feather River. There are 9 fish on her</li> </ul>

Line of Evidence	Population/Community Degradation
Beneficial Use	CO - Cold Freshwater Habitat
Non-Numeric Objective:	In the absence of necessary data to interpret numeric water quality objectives, recent temperature monitoring data shall be compared to the temperature requirements of aquatic life in the water segment. In many cases, fisheries, particularly salmonids, represent the beneficial uses most sensitive to temperature. Information on current and historic conditions and distribution of sensitive beneficial uses (e.g., fishery resources) in the water segment is necessary, as well as recent temperature data reflective of conditions experienced by the most sensitive life stage of the aquatic life species. If temperature data from past (historic) periods corresponding to times when the beneficial use was fully supported are not available, information about presence/absence or abundance of sensitive aquatic life species shall be used to infer past (historic) temperature conditions if loss of habitat, diversions, toxic spills, and other factors are also considered (Water Quality Control Policy for CWA Section 303(d) List, 2004).
Data Used to Assess Water Quality:	There are 2 photos of anglers on the Feather River with baskets full of rainbow trout after a day of fishing (Parkhurst, G.Y. 1911).
Spatial Representation:	Photos of fishermen on the North Fork Feather River.
Temporal Representation:	The article was written in May of 1911.

Water Segment:	Ingram Creek (from confluence with Hospital Creek to Hwy 33 crossing)
Pollutant:	Pyrethroids
Decision:	List
Weight of Evidence:	This pollutant is being considered for placement on the section 303(d) list under section 3.6 of the Listing Policy. Under section 3.6 a single line of evidence is necessary to assess listing status.
	Two lines of evidence are available in the administrative record to assess this pollutant. Several samples exhibit toxicity. Toxicity Identification Evaluations indicate the likely cause of the toxicity is pyrethroid pesticides.
	Based on the readily available data and information, the weight of evidence indicates that there is sufficient justification in favor of placing this water segment-pollutant combination on the section 303(d) list in the Water Quality Limited Segments category.
	This conclusion is based on the staff findings that: 1. The data used satisfies the data quality requirements of section 6.1.4 of the Policy.
	2. The data used satisfies the data quantity requirements of section 6.1.5 of the Policy.
	3. All samples exhibit toxicity and TIEs indicate pyrethroid pesticides are the
	likely cause. 4. Pursuant to section 3.11 of the Listing Policy, no additional data and information are available indicating that standards are not met.
SWRCB Staff Recommendation:	After review of the available data and information, SWRCB staff concludes that the water body-pollutant combination should be placed on the section 303(d) list because applicable water quality standards are exceeded and a pollutant contributes to or causes the problem.
Lines of Evidence:	
Numeric Line of Evidence	e Toxicity
Beneficial Use:	WA - Warm Freshwater Habitat
Matrix:	Sediment
Water Quality Objective/ Water Quality Criterion:	Waters are to remain free of toxic substances in concentrations that produce detrimental physiological responses in human, plant, animal or aquatic life. Toxicity may be caused by a single substance or the interactive effect of multiple substances (Region 5 Basin Plan, September, 1998)
Data Used to Assess Wate Quality:	Five out of five samples displayed statistically significant toxicity in the survival endpoint when compared to the negative control based on a

	statistical test with alpha of less than 5%. All samples were tested using the test organism Hyalella azteca test, either as 10 or 4 day tests (SWAMP, 2004).
Spatial Representation:	Samples were collected at one site, Ingram Creek at River Road.
Temporal Representation:	Samples were collected between September 2002 and September 2004 (Sampling dates: September 24, 2002; April 11, 2003; July 15, 2003; November 13, 2003; September 13, 2004).
Environmental Conditions:	San Joaquin River Sub-Basin; located in Stanislaus County.
Data Quality Assessment:	SWAMP QAPP.
Line of Evidence	Pollutant-Water
Line of Evidence Beneficial Use	Pollutant-Water WA - Warm Freshwater Habitat

Water Segment:	Ingram Creek (from confluence with San Joaquin River to confluence with Hospital Creek)
Pollutant:	Pyrethroids
Decision:	List
Weight of Evidence:	This pollutant is being considered for placement on the section 303(d) list under section 3.6 of the Listing Policy. Under section 3.6 a single line of evidence is necessary to assess listing status.
	Multiple lines of evidence are available in the administrative record to assess this pollutant. Several samples exhibit toxicity. Toxicity Identification Evaluations indicate the likely cause of the toxicity is pyrethroid pesticides.
	Based on the readily available data and information, the weight of evidence indicates that there is sufficient justification in favor of placing this water segment-pollutant combination on the section 303(d) list in the Water Quality Limited Segments category.
	<ul> <li>This conclusion is based on the staff findings that:</li> <li>1. The data used satisfies the data quality requirements of section 6.1.4 of the Policy.</li> <li>2. The data used satisfies the data quantity requirements of section 6.1.5 of the Policy.</li> <li>3. All samples exhibit toxicity and TIEs indicate pyrethroid pesticides are the likely cause.</li> <li>4. Pursuant to section 3.11 of the Listing Policy, no additional data and information are available indicating that standards are not met.</li> </ul>
SWRCB Staff Recommendation:	After review of the available data and information, SWRCB staff concludes that the water body-pollutant combination should be placed on the section 303(d) list because applicable water quality standards are exceeded and a pollutant contributes to or causes the problem.
Lines of Evidence:	
Numeric Line of Evidend	
Beneficial Use:	WA - Warm Freshwater Habitat
Matrix:	Sediment
Water Quality Objective/ Water Quality Criterion:	Waters are to remain free of toxic substances in concentrations that produce detrimental physiological responses in human, plant, animal or aquatic life. Toxicity may be caused by a single substance or the interactive effect of multiple substances (Region 5 Basin Plan, September, 1998)

Data Used to Assess Water Quality:	Five out of five samples displayed statistically significant toxicity in the survival endpoint when compared to the negative control based on a statistical test with alpha of less than 5%. All samples were tested using the test organism Hyalella azteca test, either as 10 or 4 day tests (SWAMP, 2004).
Spatial Representation:	Samples were collected at one site, Ingram Creek at River Road.
Temporal Representation:	Samples were collected between September 2002 and September 2004 (Sampling dates: September 24, 2002; April 11, 2003; July 15, 2003; November 13, 2003; September 13, 2004).
Environmental Conditions:	San Joaquin River Sub-Basin; located in Stanislaus County.
Data Quality Assessment:	SWAMP QAPP.
Line of Evidence	Pollutant-Water
Line of Evidence Beneficial Use	Pollutant-Water WA - Warm Freshwater Habitat

Water Segment:	Kaweah Lake
Pollutant:	Mercury
Decision:	List
Weight of Evidence:	This pollutant is being considered for placement on the section 303(d) list under section 3.5 of the Listing Policy. One line of evidence is available in the administrative record to assess this pollutant.
	Based on the readily available data and information, the weight of evidence indicates that there is sufficient justification in favor of placing this water segment-pollutant combination on the section 303(d) list in the Water Quality Limited Segments category.
	This conclusion is based on the staff findings that: 1. The data used satisfies the data quality requirements of section 6.1.4 of the Policy.
	2. The data used satisfies the data quantity requirements of section 6.1.5 of the Policy.
	<ol> <li>Three of the 3 samples exceeded the OEHHA Screening Value and this exceeds the allowable frequency listed in Table 3.1 of the Listing Policy.</li> <li>Pursuant to section 3.11 of the Listing Policy, no additional data and information are available indicating that standards are not met.</li> </ol>
SWRCB Staff Recommendation:	After review of the available data and information, SWRCB staff concludes that the water body-pollutant combination should be placed on the section 303(d) list because applicable water quality standards are exceeded and a pollutant contributes to or causes the problem.
Lines of Evidence:	
Numeric Line of Evidenc	e Pollutant-Tissue
Beneficial Use:	CM - Commercial and Sport Fishing (CA), R1 - Water Contact Recreation
Matrix:	Tissue
Water Quality Objective/ Water Quality Criterion:	Central Valley RWQCB Basin Plan: All waters shall be maintained free of toxic substances in concentrations that are toxic to, or produce detrimental physiological responses in human, plant, animal, or aquatic life.
Evaluation Guideline:	OEHHA Screening Value of 0.3 μg/g for mercury (Brodberg & Pollock, 1999).
Data Used to Assess Wate Quality:	Three out of 3 samples exceeded. Three filet composite samples of largemouth bass were collected. Bass were collected in 1993, 2001, and 2003. All samples exceeded the guideline (TSMP, 2002)

Spatial Representation: One station located in the center of this lake.

Temporal Representation:	Samples were collected 9/1/93, 11/6/01, and 6/17/03.
Data Quality Assessment:	Toxic Substances Monitoring Program 1992-93 Data Report. Environmental Chemistry Quality Assurance and Data Report for the Toxic Substances Monitoring Program, 2001-2002. Department of Fish and Game.

Water Segment:	Merced River, Lower (McSwain Reservoir to San Joaquin River)
Pollutant:	Mercury
Decision:	List
Weight of Evidence:	This pollutant is being considered for placement on the section 303(d) list under section 3.5 of the Listing Policy. One line of evidence is available in the administrative record to assess this pollutant.
	Based on the readily available data and information, the weight of evidence indicates that there is sufficient justification in favor of placing this water segment-pollutant combination on the section 303(d) list in the Water Quality Limited Segments category.
	<ul> <li>This conclusion is based on the staff findings that:</li> <li>1. The data used satisfies the data quality requirements of section 6.1.4 of the Policy.</li> <li>2. The data used satisfies the data quantity requirements of section 6.1.5 of the Policy.</li> <li>3. Two of the 2 samples exceeded the OEHHA Screening Value and this exceeds the allowable frequency listed in Table 3.1 of the Listing Policy.</li> <li>4. Pursuant to section 3.11 of the Listing Policy, no additional data and information are available indicating that standards are not met.</li> </ul>
SWRCB Staff Recommendation:	After review of the available data and information, SWRCB staff concludes that the water body-pollutant combination should be placed on the section 303(d) list because applicable water quality standards are exceeded and a pollutant contributes to or causes the problem.

Numeric Line of Evidence	Pollutant-Tissue
Beneficial Use:	CM - Commercial and Sport Fishing (CA), R1 - Water Contact Recreation
Matrix:	Tissue
Water Quality Objective/ Water Quality Criterion:	Central Valley RWQCB Basin Plan: All waters shall be maintained free of toxic substances in concentrations that are toxic to, or produce detrimental physiological responses in human, plant, animal, or aquatic life.
Evaluation Guideline:	OEHHA Screening Value of 0.3 $\mu$ g/g for mercury (Brodberg & Pollock, 1999).
Data Used to Assess Water Quality:	Two out of 2 samples exceeded. Two filet composite samples were collected in 1998. One sample each of largemouth bass and one of channel catfish. Both samples exceeded the guideline (TSMP, 2002).
Spatial Representation:	One station located at George J. Hatfield State Recreation Area.
Temporal Representation:	Samples were collected on 11/5/98.
Data Quality Assessment:	Environmental Chemistry Quality Assurance and Data Report for the Toxic Substances Monitoring Program,1996-2000. Department of Fish and Game.

Water Segment:	Mokelumne River, North Fork
Pollutant:	Copper
Decision:	List
Weight of Evidence:	This pollutant is being considered for placement on the section 303(d) list under sections 3.1 of the Listing Policy. Under section 3.1 a single line of evidence is necessary to assess listing status.
	One line of evidence is available in the administrative record to assess this pollutant. Three measurements exceed the water quality criterion.
	Based on the readily available data and information, the weight of evidence indicates that there is sufficient justification in favor of placing this water segment-pollutant combination on the section 303(d) list in the Water Quality Limited Segments category.
	<ul> <li>This conclusion is based on the staff findings that:</li> <li>1. The data used satisfies the data quality requirements of section 6.1.4 of the Policy.</li> <li>2. The data used satisfies the data quantity requirements of section 6.1.5 of the Policy.</li> <li>3. Three of 30 samples exceeded the CTR criteria for freshwater acute (CMC) and this exceeds the allowable frequency listed in Table 3.1 of the Listing Policy.</li> <li>4. Pursuant to section 3.11 of the Listing Policy, no additional data and information are available indicating that standards are not met.</li> </ul>
SWRCB Staff Recommendation:	After review of the available data and information, SWRCB staff concludes that the water body-pollutant combination should be placed on the section 303(d) list because applicable water quality standards are exceeded and a pollutant contributes to or causes the problem.

Numeric Line of Evidence	Pollutant-Water
	1 olidiant Watch
Beneficial Use:	CO - Cold Freshwater Habitat, WA - Warm Freshwater Habitat
Matrix:	Water
Water Quality Objective/ Water Quality Criterion:	Hardness based criteria from USEPA (CTR) for freshwater acute (CMC) 13.44 ppb.
Data Used to Assess Water Quality:	Three out of 30 samples exceeded the CTR criteria for dissolved copper. Historical Water Quality Results for Analytical Laboratory Measurements PG&E Company Mokelumne River Project (FERC 137) [Table A2] (PG&E, 2003b).
Spatial Representation:	Three stations along the north fork.
Temporal Representation:	Samples taken between 3/14/2001 and 5/14/2002.
Data Quality Assessment:	Well documented QA/QC including report on certified analytical reports and Chain-of-Custody documentation.

Water Segment:	Natoma, Lake
Pollutant:	Mercury
Decision:	List
Weight of Evidence:	This pollutant is being considered for placement on the section 303(d) list under sections 3.4 and 3.5 of the Listing Policy. Under sections 3.5 a single line of evidence is necessary to assess listing status while under section 3.4, a minimum of two lines of evidence are needed to assess listing status.
	Three lines of evidence are available in the administrative record to assess this pollutant. A health advisory against the consumption of edible resident organisms has been issued by OEHHA and water segment-specific data indicates the evaluation guideline for tissue has been exceeded. In addition many measurements of tissue mercury concentration exceed the available guideline.
	Based on the readily available data and information, the weight of evidence indicates that there is sufficient justification in favor of placing this water segment-pollutant combination on the section 303(d) list in the Water Quality Limited Segments category.
	<ul> <li>This conclusion is based on the staff findings that:</li> <li>1. The data used satisfies the data quality requirements of section 6.1.4 of the Policy.</li> <li>2. The data used satisfies the data quantity requirements of section 6.1.5 of the Policy.</li> <li>3. A total of 11 fish species were collected. Exceedances of the CDFG criteria were recorded in 10 channel catfish (ranged from 1.1 to 1.9 mg/kg) and 14 largemouth bass (ranged from 0.27 to 0.86 mg/kg). These samples provide documentation in support of the fish consumption health advisory issued by OEHHA in September 2004 and this exceeds the allowable frequency listed in Table 3.1 of the Listing Policy.</li> <li>4. Pursuant to section 3.11 of the Listing Policy, no additional data and information are available indicating that standards are not met.</li> </ul>
SWRCB Staff Recommendation:	After review of the available data and information, SWRCB staff concludes that the water body-pollutant combination should be placed on the section 303(d) list because applicable water quality standards are exceeded and a pollutant contributes to or causes the problem.

Numeric Line of Evidence	Pollutant-Tissue
Beneficial Use:	CM - Commercial and Sport Fishing (CA), R1 - Water Contact Recreation
Matrix:	Tissue
Water Quality Objective/ Water Quality Criterion:	Central Valley RWQCB Basin Plan: All waters shall be maintained free of toxic substances in concentrations that are toxic to, or produce detrimental physiological responses in human, plant, animal, or aquatic life.
Evaluation Guideline:	USEPA criteria of 0.30 mg methyl mercury/kg wet weight as the fish tissue residue criterion that should not be exceeded (Klasing & Brodberg, 2004).
Data Used to Assess Water Quality:	Water, bed sediment, and biota in Lake Natoma and two tributaries in the lower American River watershed were sampled during 2002 and 2003, providing one of the first comprehensive assessments of mercury (Hg) and methyl mercury (MeHg) contamination and bioaccumulation associated with large-scale gold dredging in the Sierra Nevada. Larger fish from Lake Natoma had elevated Hg concentrations in axial muscle tissue (wet basis): 10 channel catfish (505 to 750 mm total length) ranged from 1.1 to 1.9 mg/kg; 14 largemouth bass (LMB) of legal catch size (340 to 490 mm) ranged from 0.27 to 0.86 mg/kg. Smaller fish (bluegill, redear sunfish, green sunfish, and LMB < 270 mm) generally had Hg < 0.30 mg/kg. At ten sites in Willow and Alder creeks, concentrations of MeHg in unfiltered water (0.05 to 0.76 ng/L) and filtered water (0.04 to 0.56 ng/L) correlated spatially with concentrations of MeHg in two taxa of invertebrates: Hydropsyche (caddisfly larvae, n=7) and Coenagrionidae (damselfly nymphs, n=6). In bed sediments (0-2 cm depth), potential rates of Hg methylation and demethylation correlated strongly with organic matter content, acid extractable Fe(II) concentration, and total reduced sulfur, but not with microbial sulfate reduction rates, indicating the possible role of iron-reducing bacteria in mercury methylation and demethylation (Saiki et al., 2004).
Spatial Representation:	USGS and UCD collected a total of 11 fish species at several sites in Lake Natoma, including the vicinity of Negro Bar and Mississippi Bar, the mouths of Willow Creek and Alder Creek, Natomas Slough, and near Nimbus Dam.
Temporal Representation:	USGS and UCD collected a total of 11 fish species by electrofishing equipment or gill nets in August 2000, from September to October 2002, and in July 2003.
Environmental Conditions:	Documentation in support of fish consumption health advisory issued by OEHHA in September 2004. The specific objective was to determine if total mercury concentrations in skinless fillets of selected sport fish approach or exceed criteria for human health concerns.

Numeric Line of Evidence	Health Advisories
Beneficial Use:	CM - Commercial and Sport Fishing (CA), R1 - Water Contact Recreation
Matrix:	Tissue
Water Quality Objective/ Water Quality Criterion:	Fish consumption health advisory issued by OEHHA in September 2004.
Evaluation Guideline:	OEHHA guidance tissue levels for methyl mercury (Klasing & Brodberg, 2004).
Data Used to Assess Water Quality:	USGS and UCD collected a total of 11 fish species by electrofishing equipment or gill nets in August 2000, from September to October 2002, and in July 2003, at several sites in Lake Natoma, including the vicinity of Negro Bar and Mississippi Bar, the mouths of Willow Creek and Alder Creek, Natomas Slough, and near Nimbus Dam (Saiki et al., 2004; Alpers et al., 2004). Species collected included largemouth bass, smallmouth bass, spotted bass, channel catfish, white catfish, brown bullhead, black bullhead, redear sunfish, green sunfish, bluegill, and rainbow trout. Fish were measured and weighed; boneless and skinless individual fillets were submitted to University of California, Davis (the August 2000 and July 2003 samples) or the USGS Columbia Environmental Research Center (CERC) in Columbia, Missouri (the September to October 2002 samples) for total mercury analyses by atomic absorption spectrophotometry using either a Perkin Elmer Flow Injection Mercury System or a Milestone DMA-80 analyzer. Under TSMP, the California Department of Fish and Game (CDFG) collected largemouth bass (n= 15 in three composites), pike minnow (n= 16 in three composites), and sucker samples (n = 35 in nine composites) by electrofishing equipment or gill nets in 1979-1983, 1987, and 1990-1993 near the Highway 160 and Watt Avenue bridges on the lower American River. Fish were measured and weighed and made into composites using skin-off muscle fillet. Composite samples were homogenized at the CDFG Water Pollution Control Laboratory and analyzed for total mercury by cold vapor atomic absorption spectrophotometry (Rasmussen, 1995). For the Sacramento River Watershed Program, largemouth bass (n = 26 in seven composites), striped bass (n = 10), pike minnow (n = 25 in five composites), sucker (n = 35 in seven composites), white catfish (n = 9 in two composites), and redear sunfish (n = 10 in two composites) were collected by electroshock, nets, or hook and line from 1997 to 2002 at known fishing locations on the lower American River from Sunri
Spatial Representation:	Sample locations included Lake Natoma at Willow Creek, Mississippi Bar, Nimbus Dam, Alder Creek, Natomas Slough and Negro Bar.
Temporal Representation:	Collection dates for USGS and UCD sampling data from Lake Natoma ranged from Aug. 2000, Sept. and Oct. 2002, and July 2003.
Environmental Conditions:	Of the samples collected at Lake Natoma and the lower American River, largemouth bass (n = 64), bluegill (n = 78), pikeminnow (n = 41), sucker (n = 70), channel catfish (n = 11), white catfish (n = 10) and redear sunfish (n = 20) had sufficient sample size ( $\geq$ 9 fish per species) of legal/edible size fish to be considered representative of mercury levels in

	those species, thereby allowing adequate estimation of the health risks associated with their consumption.
Data Quality Assessment:	The health advisory was based on data from UC Davis monitoring programs and published U.S. Geological Survey (USGS) reports. The Policy considers documentation from these sources to be of adequate quality.
Line of Evidence	Pollutant-Tissue
Beneficial Use	CM - Commercial and Sport Fishing (CA), R1 - Water Contact Recreation
Information Used to Assess Water Quality:	Supplemental information from a relational database and GIS for Hg. The present study was intended to assess the fishing intensity and mercury concentrations in fish tissue data that are currently available. This assessment will inform this goal of the CALFED Mercury Strategy as well as the goal of the Delta Tributaries Mercury Council to reduce the risk of mercury exposure of humans and wildlife. In order to serve these goals, critical information includes the relative distribution of fishing intensity and fish concentrations of mercury and knowledge of the communities from which anglers are originating. Fish tissue mercury concentrations >0.3 ppm have been measured in the Upper American River.

Water Segment:	Panoche Creek (Silver Creek to Belmont Avenue)
Pollutant:	Selenium
Decision:	List
Weight of Evidence:	The data and information in the administrative record supports this change in estimated size affected.
SWRCB Staff Recommendation:	Map changes are recommended to more accurately identify the water quality limited segment. The CVRWQCB 5 requested that the affected size of Panoche Creek be expanded to include the length from Headwaters to Silver Creek, which will increase the entire segment by 27 miles. Selenium data from the Silver Creek to Belmont Avenue segment applies to this additional length.
Lines of Evidence:	
Line of Evidence	Narrative Description Data
Beneficial Use	AG - Agricultural Supply
Information Used to Asse Water Quality:	Map changes are recommended to more accurately identify the water quality limited segment. The CVRWQCB 5 requested that the affected size of Panoche Creek be expanded to include the length from Headwaters to Silver Creek, which will increase the entire segment by 27 miles. Sedimentation/Siltation data from the Silver Creek to Belmont Avenue segment applies to this additional length.

Water Segment:	Sacramento River (Red Bluff to Knights Landing)
Pollutant:	Mercury
Decision:	List
Weight of Evidence:	This pollutant is being considered for placement on the section 303(d) list under section 3.5 of the Listing Policy. Two lines of evidence are available in the administrative record to assess this pollutant.
	Based on the readily available data and information, the weight of evidence indicates that there is sufficient justification in favor of placing this water segment-pollutant combination on the section 303(d) list in the Water Quality Limited Segments category.
	This conclusion is based on the staff findings that: 1. The data used satisfies the data quality requirements of section 6.1.4 of the Policy. 2. The data used satisfies the data quantity requirements of section 6.1.5 of
	<ul> <li>the Policy.</li> <li>Thirty-six of the 149 samples exceeded the OEHHA Screening Value and this exceeds the allowable frequency listed in Table 3.1 of the Listing Policy.</li> <li>Pursuant to section 3.11 of the Listing Policy, no additional data and information are available indicating that standards are not met.</li> </ul>
SWRCB Staff Recommendation:	After review of the available data and information, SWRCB staff concludes that the water body-pollutant combination should be placed on the section 303(d) list because applicable water quality standards are exceeded and a pollutant contributes to or causes the problem.
Lines of Evidence:	
Numeric Line of Evidend	ce Pollutant-Tissue
Beneficial Use:	CM - Commercial and Sport Fishing (CA), R1 - Water Contact Recreation
Matrix:	Tissue
Water Quality Objective/ Water Quality Criterion:	Central Valley RWQCB Basin Plan: All waters shall be maintained free of toxic substances in concentrations that are toxic to, or produce detrimental physiological responses in human, plant, animal, or aquatic life.
Evaluation Guideline:	OEHHA Screening Value of 0.3 µg/g for mercury (Brodberg & Pollock,

Data Used to Assess Water<br/>Quality:Thirty-three out of 144 samples exceeded. All samples were collected in<br/>2002 and 2006 (TSMP, 2002; CVRWQCB, 2006).

*Spatial Representation:* Samples were collected on the Sacramento River between Red Bluff and Knights Landing. The area most impacted with exceedances is from

1999).

	Hamilton City to Knights Landing.
Temporal Representation:	Samples were collected in 2002 and 2006.
Data Quality Assessment:	Environmental Chemistry Quality Assurance and Data Report for the Toxic Substances Monitoring Program, 2001-2002. Department of Fish and Game.
Numeric Line of Evidence	Pollutant-Tissue
Beneficial Use:	CM - Commercial and Sport Fishing (CA), R1 - Water Contact Recreation
Matrix:	Tissue
Water Quality Objective/ Water Quality Criterion:	Central Valley RWQCB Basin Plan: All waters shall be maintained free of toxic substances in concentrations that are toxic to, or produce detrimental physiological responses in human, plant, animal, or aquatic life.
Evaluation Guideline:	0.3 ug/g - OEHHA Screening Value (Brodberg & Pollock, 1999).
Data Used to Assess Water Quality:	Three out of 5 samples exceeded. A total of 5 filet composites and one individual sample of largemouth bass were collected. The composite samples consisted of one each largemouth bass and Sacramento pike minnow, and 2 sucker composites. All samples were collected in 2002. Both largemouth bass samples and the pike minnow sample exceed the guideline. The sucker samples did not exceed the guideline (TSMP, 2002).
Spatial Representation:	Two stations were sampled: in the Arnold Bend area (Colusa) and about one mile upstream from Colusa Drain outlet (Knights Landing). Based on comments received from the Regional Board the impairment will begin at Bend Bridge, just upstream of Red Bluff. Based on the comment letter received from the Regional Board, data collected by their office showed impairment as far upstream as bend Bridge. The listing for mercury is beginning at Bend Bridge, just upstream of Red Bluff.
Temporal Representation:	Samples were collected 9/13/2002 and 10/29/2002.
Data Quality Assessment:	Toxic Substances Monitoring Program 1992-93 Data Report.
	Environmental Chemistry Quality Assurance and Data Report for the Toxic Substances Monitoring Program, 2001-2002. Department of Fish and Game.

Water Segment:	San Joaquin River (Stanislaus River to Delta Boundary)
Pollutant:	Toxaphene
Decision:	List
Weight of Evidence:	This pollutant is being considered for placement on the section 303(d) list under section 3.5 of the Listing Policy. One line of evidence is available in the administrative record to assess this pollutant.
	Based on the readily available data and information, the weight of evidence indicates that there is sufficient justification in favor of placing this water segment-pollutant combination on the section 303(d) list in the Water Quality Limited Segments category.
	<ul> <li>This conclusion is based on the staff findings that:</li> <li>1. The data used satisfies the data quality requirements of section 6.1.4 of the Policy.</li> <li>2. The data used satisfies the data quantity requirements of section 6.1.5 of the Policy.</li> <li>3. Three of the 3 samples exceeded the OEHHA Screening Value and this exceeds the allowable frequency listed in Table 3.1 of the Listing Policy.</li> <li>4. Pursuant to section 3.11 of the Listing Policy, no additional data and information are available indicating that standards are not met.</li> </ul>
SWRCB Staff Recommendation:	Based on the readily available data and information, the weight of evidence indicates that there is sufficient justification in favor of placing this water segment-pollutant combination on the section 303(d) list in the Water Quality Limited Segments category.

#### Lines of Evidence:

Numeric Line of Evidence	Pollutant-Tissue
Beneficial Use:	CM - Commercial and Sport Fishing (CA)
Matrix:	Tissue
Water Quality Objective/ Water Quality Criterion:	Central Valley RWQCB Basin Plan: All waters shall be maintained free of toxic substances in concentrations that are toxic to, or produce detrimental physiological responses in human, plant, animal, or aquatic life.
Evaluation Guideline:	30 ng/g - OEHHA Screening Value (Brodberg & Pollock, 1999).
Data Used to Assess Water Quality:	Three out of 3 samples exceeded. A total of 3 filet composite samples were collected: 2 largemouth bass and one sample of white catfish. Largemouth bass were collected in 1998 and 2000. White catfish were collected in 1998. The guidance was exceeded in all three samples (TSMP, 2002).
Spatial Representation:	One stations along the San Joaquin River about 4 miles upstream from South County Park near San Joaquin City (Vernalis) was sampled.
Temporal Representation:	Samples were collected annually 1998 and 2000.
Data Quality Assessment:	Environmental Chemistry Quality Assurance and Data Report for the Toxic Substances Monitoring Program, 1996-2000. Department of Fish and Game.

Water Segment:	Wadsworth Canal
Pollutant:	Diazinon
Decision:	List
Weight of Evidence:	This pollutant is being considered for placement on the section 303(d) list under section 3.1 of the Listing Policy. Under section 3.1 a single line of evidence is necessary to assess listing status.
	One line of evidence is available in the administrative record to assess this pollutant. Over half of the samples exceeded the water quality guideline.
	Based on the readily available data and information, the weight of evidence indicates that there is sufficient justification in favor of placing this water segment-pollutant combination on the section 303(d) list in the Water Quality Limited Segments category.
	<ul> <li>This conclusion is based on the staff findings that:</li> <li>1. The data used satisfies the data quality requirements of section 6.1.4 of the Policy.</li> <li>2. The data used satisfies the data quantity requirements of section 6.1.5 of the Policy.</li> <li>3. Eighty-seven of 162 exceeded the CDFG Hazard Assessment guideline and this exceeds the allowable frequency listed in Table 3.1 of the Listing Policy.</li> <li>4. Pursuant to section 3.11 of the Listing Policy, no additional data and information are available indicating that standards are not met.</li> </ul>
SWRCB Staff Recommendation:	After review of the available data and information, SWRCB staff concludes that the water body-pollutant combination should be placed on the section 303(d) list because applicable water quality standards are exceeded and a pollutant contributes to or causes the problem.

#### Lines of Evidence:

Numeric Line of Evidence	Pollutant-Water
Beneficial Use:	CO - Cold Freshwater Habitat, WA - Warm Freshwater Habitat
Matrix:	Water
Water Quality Objective/ Water Quality Criterion:	No individual pesticide or combination of pesticides shall be present in concentrations that adversely affect beneficial uses. Discharges shall not result in pesticide concentrations in bottom sediments or aquatic life that adversely affect beneficial uses.
Evaluation Guideline:	CDFG Hazard Assessment Criteria - 0.10 ug/L 4-day average and 0.16 ug/L 1-hour average (Finlayson, 2004).
Data Used to Assess Water Quality:	Eighty-seven of 162 samples exceeded the acute guideline (4-day average) (Dileanis et al., 2002; Dileanis, 2003a; Dileanis, 2003b; Gill, 2002; Holmes et al., 2000; Nordmark, 1999; Nordmark, 2000).
Spatial Representation:	Samples were collected at Wadsworth Canal at Franklin Road; in 2000 samples were also collected from Wadsworth Canal at South Butte Road.
Temporal Representation:	Samples were collected in Jan. and Feb (2/day) 1994, 1999, 2000, 2001 and 2002; 2 in Dec. 1998; in 2000 and 2001, 3 samples were collected in March, 3/day in 2002.
Data Quality Assessment:	Data from USGS reports are considered of adequate quality per section 6.1.4 of the Policy.

Water Segment:	Willow Creek (Madera County)
Pollutant:	Temperature, water
Decision:	List
Weight of Evidence:	This pollutant is being considered for placement on the section 303(d) list under section 3.2 of the Listing Policy. Under section 3.2 a single line of evidence is necessary to assess listing status.
	Two lines of evidence are available in the administrative record to assess this pollutant. A large number of temperature values exceeded the water quality objective. Native fish species decline and change in abundance could be attributed to water temperature.
	Based on the readily available data and information, the weight of evidence indicates that there is sufficient justification in favor of placing this water segment-pollutant combination on the section 303(d) list in the Water Quality Limited Segments category.
	This conclusion is based on the staff findings that: 1. The data used satisfies the data quality requirements of section 6.1.4 of the Policy.
	<ol> <li>The data used satisfies the data quantity requirements of section 6.1.5 of the Policy.</li> </ol>
	<ol> <li>Bight of 11 annual maximum temperature values for the South Fork of Willow Creek below Forest Service Road (SfWC 5.8 &amp; 7.7), exceeded the 21.0°C criteria for steelhead; and at location NFWC 11, two of 11 annual maximum temperature values exceeded the 21.0°C criteria. These exceed the allowable frequency listed in Table 3.2 of the Listing Policy.</li> <li>Pursuant to section 3.11 of the Listing Policy, no additional data and information are available indicating that standards are not met.</li> </ol>
SWRCB Staff Recommendation:	After review of the available data and information, SWRCB staff concludes that the water body-pollutant combination should be placed on the section 303(d) list because applicable water quality standards are exceeded and a pollutant contributes to or causes the problem.
Lines of Evidence:	
Numeric Line of Evidend	e Pollutant-Water
Beneficial Use:	CO - Cold Freshwater Habitat
Matrix:	Water
Water Quality Objective/ Water Quality Criterion:	The natural receiving water temperature of intrastate waters shall not be altered unless it can be demonstrated to the satisfaction of the Regional Water Board that such alteration in temperature does not adversely affect

	beneficial uses. Temperature objectives for COLD interstate waters, WARM interstate waters, and Enclosed Bays and Estuaries are as specified in the Water Quality Control Plan for Control of Temperature in the Coastal and Interstate Waters and Enclosed Bays of California including any revisions. There are also temperature objectives for the Delta in the State Water Board's May 1991 Water Quality Control Plan for Salinity. At no time or place shall the temperature of COLD or WARM intrastate waters be increased more than 5°F above natural receiving water temperature. Temperature changes due to controllable factors shall be limited for the water bodies specified as described in Table III-4. To the extent of any conflict with the above, the more stringent objective applies. In determining compliance with the water quality objectives for temperature, appropriate averaging periods may be applied provided that beneficial uses will be fully protected.
Evaluation Guideline:	The guideline used was from Sullivan et al. (2000). Published Temperature Thresholds-Peer Reviewed Literature, which includes reviewed sub-lethal and acute temperature thresholds from a wide range of studies, incorporating information from laboratory-based research, field observations, and risk assessment approaches. This report calculated the Annual Maximum (instantaneous maximum observed during the summer) upper threshold criterion for steelhead trout as 21.0°C. The risk assessment approach used by Sullivan et al. (2000) suggests that an upper threshold for the Annual Maximum of 21.0°C for steelhead will reduce average growth 10% from optimum.
Data Used to Assess Water Quality:	Stream temperatures were measured with Omnidata Model 112 temperature recorders at 2 locations on Willow Creek. Data was collected daily at different times of the day. Monitoring occurred from 1986 to 1996. At sampling location NFWC 11, below Bass Lake, two annual maximum temperature values (years 1990 and 1995 only) out of 11 annual values exceeded the 21.0°C criteria for steelhead. For sampling location SFWC 5.8 and 7.7, below Forest Service Road, 8 annual maximum temperature values of 11 annual values exceeded the 21.0°C criteria for steelhead (PG&E, 2001).
Spatial Representation:	Stream temperatures were monitored at the following stream segments: NFWC (North Fork Willow Creek) below Bass Lake (SfW 11), and SFWC (South Fork Willow Creek) below Forest Service Road (SfW 5.8 and 7.7).
Temporal Representation:	The data was collected on a daily basis at varying times of the day. Monitoring occurred in all years from 1986 to 1996.
Data Quality Assessment:	Data is supported by a Quality Assurance Project Plan (QAPP) pursuant to the requirements of 40 CFR 31.45 and are acceptable for use in developing the section 303(d) list.
Numeric Line of Evidence	Population/Community Degradation
Beneficial Use:	CO - Cold Freshwater Habitat
Matrix:	-N/A
Water Quality Objective/ Water Quality Criterion:	In the absence of necessary data to interpret numeric water quality objectives, recent temperature monitoring data shall be compared to the temperature requirements of aquatic life in the water segment. In many cases, fisheries, particularly salmonids, represent the beneficial uses

	most sensitive to temperature. Information on current and historic conditions and distribution of sensitive beneficial uses (e.g., fishery resources) in the water segment is necessary, as well as recent temperature data reflective of conditions experienced by the most sensitive life stage of the aquatic life species. If temperature data from past (historic) periods corresponding to times when the beneficial use was fully supported are not available, information about presence/absence or abundance of sensitive aquatic life species shall be used to infer past (historic) temperature conditions if loss of habitat, diversions, toxic spills, and other factors are also considered (Water Quality Control Policy for CWA Section 303(d) List, 2004).
Data Used to Assess Water Quality:	Rainbow trout, brown trout, Sacramento sucker, Sacramento pikeminnow, and green sunfish were collected at 4 sampling sites. Rainbow and brown trout were located in the upper section of Willow Creek and in Whisky Creek. Hardhead were not found at any the sites. Willow Creek provides fully functional rearing habitat for other cyprinid species, so the absence of hardhead is not due to lack of appropriate habitat in this reach. Hardhead is viable and healthy in the horseshoe bend of the San Joaquin River. Historically, hardhead resided in the San Joaquin River and its tributaries. A study in 1984 found 3 hardhead in the lower reaches of Willow Creek. In a 1964 study hardhead were found in most streams of the San Joaquin drainage. In the early 1970s they were only found at 9% of the sites sampled. Re-sampling many of the same sites about 15 years later found many of the populations had disappeared. During the 1984 study, no hardhead or pikeminnow were found in any of the stream reaches above the Whisky Creek confluence with Willow Creek. Follow-up surveys found none either. Willow Creek has reduced surface flow and water heats up due to solar radiation above the confluence with Whisky Creek. The measured temperature in this area was 29 degrees C at mid-day during this study. Whisky Creek has a coldwater input and has a healthy trout population (Price, 2002).
Spatial Representation:	Four study sites. Site 1 was located on Willow Creek upstream of the USGS gage 2465. Site 2 was located on Willow Creek above the confluence of San Joaquin River. Site 3 was located on Willow Creek above the confluence of Whisky Creek. And site 4 was located on Whisky Creek above the confluence of Willow Creek.
Temporal Representation:	October 3, 2000 and October 4, 2000.
Environmental Conditions:	Changes in relative diversity and abundance of native species may also be driven by habitat alteration, flow changes, sedimentation, hydromodification or the introduction of non-native species.

# Central Valley Region (5)



Recommendations to place waters and pollutants on the Being Addressed category of the section 303(d) List

Water Segment:	Arcade Creek
Pollutant:	Chlorpyrifos
Decision:	List in Being Addressed Category
Weight of Evidence:	This pollutant is being considered for removal from the section 303(d) list under sections 2.2 and 4.1 of the Listing Policy. Under section 4.1 a single line of evidence is necessary to assess delisting status. One line of evidence is available in the administrative record to assess this pollutant. Ten samples exceed the water quality objective.
	Based on the readily available data and information, the weight of evidence indicates that there is sufficient justification against removing this water segment-pollutant combination from the section 303(d) list and placing it in the Water Quality Limited Segments Being Addressed category because a TMDL and implementation plan has been approved and is expected to result in attainment of the standard.
	<ul> <li>This conclusion is based on the staff findings that:</li> <li>1. The data used satisfies the data quality requirements of section 6.1.4 of the Policy.</li> <li>2. The data used satisfies the data quantity requirements of section 6.1.5 of the Policy.</li> <li>3. Two of 10 samples exceeded the CDFG 4-day average (14 ng/L) and this exceeds the allowable frequency listed in Table 4.1 of the Listing Policy. At least 28 samples are needed before a pollutant can be considered for removal from the list using the frequencies presented in Table 4.1 of the Listing Policy.</li> </ul>
SWRCB Staff Recommendation:	After review of the available data and information for this recommendation, SWRCB staff concludes that the water body should be placed in the Water Quality Limited Segments Being Addressed category of the section 303(d) list because a TMDL has been approved by USEPA and an implementation plan has been approved.
Lines of Evidence:	
Numeric Line of Evidend	e Pollutant-Water
Beneficial Use:	CO - Cold Freshwater Habitat, WA - Warm Freshwater Habitat
Matrix:	Water
Water Quality Objective/ Water Quality Criterion:	<ul> <li>The narrative pesticide objectives state, in part:</li> <li>No individual pesticide or combination of pesticides shall be present in concentrations that adversely affect beneficial uses,</li> <li>Discharges shall not result in pesticide concentrations in bottom sediments or aquatic life that adversely affect beneficial uses,</li> <li>Pesticide concentrations shall not exceed those allowable by applicable</li> </ul>

	antidegradation policies, and - Pesticide concentrations shall not exceed the lowest levels technically and economically achievable.
	The Basin Plans narrative water quality objective for toxicity states that, 'all waters shall be maintained free of toxic substances in concentrations that produce detrimental physiological responses in human, plant, animal, or aquatic life.'
Evaluation Guideline:	CDFG Hazard Assessment Criteria - 14 ng/L 4-day average.
Data Used to Assess Water Quality:	Chlorpyrifos was detected 40 percent of the time at levels above the CDFG aquatic life water quality criterion for chlorpyrifos - 0.020 ug/L (Spector et al., 2004). Ten samples were collected in 2003 in Arcade Creek at Watt Ave.; two exceeded the CDFG 4-day average.
Spatial Representation:	The Arcade Creek surface water-sampling site (C1) is located at Watt Avenue; near the USGS Arcade Creek near Del Paso Heights flow gauge. Rainwater samples were collected at Arcade Creek at Greenback Lane.
	Samples were collected beneath the water surface as near as possible to the center of the stream when water levels were low or when access was only possible from the bank. Otherwise, three to four grab samples were collected as one integrated grab sample.
Temporal Representation:	Storm events were sampled during the orchard dormant spray season months of January and February 2001 and 2002, and January through April 2003, to determine pesticide concentrations in rain and creeks during and after the orchard dormant spray season.
Environmental Conditions:	Typical dry weather flows in Arcade Creek are less than 1 cubic foot per second (cfs), but, during rainfall events, storm runoff into Arcade Creek can create flows of over 2,200 cfs, as measured at the USGS gage station located at Watt Avenue.
Data Quality Assessment:	San Joaquin River TMDL Quality Assurance Project Plan.
Line of Evidence	Remedial Program in Place
Beneficial Use	CO - Cold Freshwater Habitat, WA - Warm Freshwater Habitat
Data Used to Assess Water Quality:	The Sacramento Urban Creeks TMDLs have been approved by the RWQCB in 2004 and subsequently approved by USEPA.

Water Segment:	Arcade Creek
Pollutant:	Diazinon
Decision:	List in Being Addressed Category
Weight of Evidence:	This pollutant is being considered for removal from the section 303(d) list under sections 2.2, 4.6 and 4.10 of the Listing Policy. Under section 4.6 a single line of evidence is necessary to assess delisting status while under section 4.10, a minimum of two lines of evidence are needed to assess listing status. Three lines of evidence are available in the administrative record to assess this pollutant. Based on section 4.6, the site has significant pesticide toxicity and the pollutant concentration exceeds the pesticide water quality objective.
	Based on the readily available data and information, the weight of evidence indicates that there is sufficient justification against removing this water segment-pollutant combination from the section 303(d) list and placing it in the Water Quality Limited Segments Being Addressed category because a TMDL and implementation plan has been approved and is expected to result in attainment of the standard.
	<ul> <li>This conclusion is based on the staff findings that:</li> <li>1. The data used satisfies the data quality requirements of section 6.1.4 of the Policy.</li> <li>2. The data used satisfies the data quantity requirements of section 6.1.5 of the Policy.</li> <li>3. Forty-six of 65 samples exceeded the CDFG 1 hour criteria and this exceeds the allowable frequency listed in Table 4.1 of the Listing Policy.</li> <li>4. Pursuant to section 4.11 of the Listing Policy, no additional data and information are available indicating that standards are met.</li> </ul>
SWRCB Staff Recommendation:	After review of the available data and information for this recommendation, SWRCB staff conclude that the water body should be placed in the Water Quality Limited Segments Being Addressed category of the section 303(d) list because a TMDL has been approved by USEPA and an implementation plan has been approved.

#### Lines of Evidence:

Numeric Line of Evidence	Pollutant-Water
Beneficial Use:	CO - Cold Freshwater Habitat, WA - Warm Freshwater Habitat
Matrix:	Water
Water Quality Objective/ Water Quality Criterion:	<ul> <li>The narrative pesticide objectives state, in part:</li> <li>No individual pesticide or combination of pesticides shall be present in concentrations that adversely affect beneficial uses,</li> <li>Discharges shall not result in pesticide concentrations in bottom sediments or aquatic life that adversely affect beneficial uses,</li> <li>Pesticide concentrations shall not exceed those allowable by applicable antidegradation policies, and</li> <li>Pesticide concentrations shall not exceed the lowest levels technically and economically achievable.</li> </ul>
	The Basin Plans narrative water quality objective for toxicity states that 'all waters shall be maintained free of toxic substances in concentrations that produce detrimental physiological responses in human, plant, animal, or aquatic life'.
Evaluation Guideline:	CDFG Hazard Assessment Criteria 0.16 ug/L 1-hour average (Siepman & Finlayson, 2000; Finlayson, 2004).
Data Used to Assess Water Quality:	Ninety percent of the time during the 2001-2002 sampling period, diazinon concentrations at the Arcade Creek site were greater than the CDFG aquatic life water quality criterion for diazinon. In 2003, 10 samples were taken; 3 exceeded the CDFG criteria (Spector et al., 2004).
Spatial Representation:	The Arcade Creek surface water-sampling site (C1) is located at Watt Avenue, near the USGS Arcade Creek near Del Paso Heights flow gauge. Rainwater samples were collected at Arcade Creek at Greenback Lane.
	Samples were collected beneath the water surface as near as possible to the center of the stream when water levels were low or when access was only possible from the bank. Otherwise, three to four grab samples were collected as one integrated grab sample.
Temporal Representation:	Storm events were sampled during the orchard dormant spray season months of January and February 2001 and 2002, and January through April 2003, to determine pesticide concentrations in rain and creeks during and after the orchard dormant spray season.
Environmental Conditions:	Typical dry weather flows in Arcade Creek are less than 1 cubic foot per second (cfs), but, during rainfall events, storm runoff into Arcade Creek can create flows of over 2,200 cfs, as measured at the USGS gage station located at Watt Avenue.
Data Quality Assessment:	San Joaquin River TMDL Quality Assurance Project Plan.

Numeric Line of Evidence	Pollutant-Water
Beneficial Use:	CO - Cold Freshwater Habitat, WA - Warm Freshwater Habitat
Matrix:	Water
Water Quality Objective/ Water Quality Criterion:	Pesticide concentrations shall not exceed those allowable by applicable antidegradation policies (see State Water Resources Control Board Resolution No. 68-16 and 40 C.F.R. Section 131.12). Pesticide concentrations shall not exceed the lowest levels technically and economically achievable. A trend in declining water quality has not been established per the Policy in section 3.1.10.
	No individual pesticide or combination of pesticides shall be present in concentrations that adversely affect beneficial uses. Discharges shall not result in pesticide concentrations in bottom sediments or aquatic life that adversely affect beneficial uses. Total identifiable persistent chlorinated hydrocarbon pesticides shall not be present in the water column at concentrations detectable within the accuracy of analytical methods approved by the Environmental Protection Agency or the executive Officer. Waters designated for use as domestic or municipal supply (MUN) shall not contain concentrations of pesticides in excess of the Maximum Contaminant Levels set forth in California Code of Regulations, Title 22, Division 4, Chapter 15.
Evaluation Guideline:	Diazinon - CDFG Hazard Assessment Criteria - 0.10 ug/L 4-day average and 0.16 ug/L 1-hour average (Siepman & Finlayson, 2000; Finlayson, 2004).
Data Used to Assess Water Quality:	Analysis methods used includes ELISA, GC, Gas or Liquid chromatograph in the EPA 8140 scan, EPA 8141A, GC/MS. All 22 samples at Del Paso Heights exceeded the CDFG 4-day average and 1- hour average. Out of 65 samples taken at Norwood Avenue, 46 exceeded the CDFG 1-hour average and 2 exceeded the 4 day average (USGS, 2005).
Spatial Representation:	Samples were taken at Arcade Creek at Norwood Ave and near Del Paso Heights.
Temporal Representation:	Samples for the Del Paso Heights were taken in 1996 (2x); 1997 (2/month for the year); and 1998 (1/month for the first 4 months). Samples at the Norwood Ave. site were taken in 1996 (2); 1997 (1/month 1-6); 1998-99 (1/month x 12); 2000 (2/12 months); 2001(7 samples) and 2002 (3 samples).
Data Quality Assessment:	Data from USGS reports are considered of adequate quality per section 6.1.4 of the Policy.
Line of Evidence	Remedial Program in Place
Beneficial Use	CO - Cold Freshwater Habitat, WA - Warm Freshwater Habitat
Data Used to Assess Water Quality:	The Sacramento Urban Creeks TMDLs have been approved by the RWQCB in 2004 and subsequently approved by USEPA.

Water Segment:	Bear Creek
Pollutant:	Mercury
Decision:	List in Being Addressed Category
Weight of Evidence:	This pollutant is being considered for listing under section 2.2 of the Listing Policy. Under this section of the Policy, a minimum of one line of evidence is needed to assess listing status.
	One line of evidence is available in the administrative record to assess this pollutant. A TMDL has been developed and approved by USEPA and an approved implementation plan is expected to result in attainment of the standard.
	Based on the readily available information, the weight of evidence indicates that there is sufficient justification in favor of placing this water segment-pollutant combination in the Water Quality Limited Segments Being Addressed portion of the section 303(d) list.
SWRCB Staff Recommendation:	After review of the available information for this recommendation, SWRCB staff conclude that the water body pollutant combination should be placed in the Water Quality Limited Segments Being Addressed category of the section 303(d) list because a TMDL has been approved.
Lines of Evidence:	
Line of Evidence	Remedial Program in Place
Beneficial Use	CM - Commercial and Sport Fishing (CA)
Data Used to Assess Wat Quality:	Fer A TMDL and implementation plan has been approved for this water segment-pollutant combination. The Cache Creek, Bear Creek and Harley Gulch Mercury TMDL was approved by the RWQCB in 2005 and subsequently approved by USEPA.

Water Segment:	Cache Creek, Lower (Clear Lake Dam to Cache Creek Settling Basin near Yolo Bypass)
Pollutant:	Mercury
Decision:	List in Being Addressed Category
Weight of Evidence:	This pollutant is being considered for listing under section 2.2 of the Listing Policy. Under this section of the Policy, a minimum of one line of evidence is needed to assess listing status.
	One line of evidence is available in the administrative record to assess this pollutant. A TMDL has been developed and approved by USEPA and an approved implementation plan is expected to result in attainment of the standard.
	Based on the readily available information, the weight of evidence indicates that there is sufficient justification in favor of placing this water segment-pollutant combination in the Water Quality Limited Segments Being Addressed portion of the section 303(d) list.
SWRCB Staff Recommendation:	After review of the available information for this recommendation, SWRCB staff conclude that the water body pollutant combination should be placed in the Water Quality Limited Segments Being Addressed category of the section 303(d) list because a TMDL has been approved.
Lines of Evidence:	
Line of Evidence	Remedial Program in Place
Beneficial Use	CM - Commercial and Sport Fishing (CA)
Data Used to Assess Wat Quality:	

Water Segment:	Calaveras River, Lower
Pollutant:	Diazinon
Decision:	List in Being Addressed Category
Weight of Evidence:	After review of the available information for this recommendation, SWRCB staff concludes that the water body pollutant combination should be placed in the Water Quality Limited Segments Being Addressed category of the section 303(d) list because a TMDL has been approved.
	This pollutant is being considered for listing under section 2.2 of the Listing Policy. Under this section of the Policy, a minimum of one line of evidence is needed to assess listing status.
	One line of evidence is available in the administrative record to assess this pollutant. A TMDL has been developed and approved by USEPA and an approved implementation plan is expected to result in attainment of the standard.
SWRCB Staff Recommendation:	Based on the readily available information, the weight of evidence indicates that there is sufficient justification in favor of placing this water segment-pollutant combination in the Water Quality Limited Segments Being Addressed portion of the section 303(d) list.
Lines of Evidence:	
Line of Evidence	Remedial Program in Place
Beneficial Use	WA - Warm Freshwater Habitat
Data Used to Assess Wat Quality:	er A TMDL and implementation plan has been approved for this water segment-pollutant combination. The Delta Diazinon and Chlorpyrifos TMDL was approved by the RWQCB in 2006 and subsequently approved by USEPA.

Water Comments	Chicken Danch Slough
Water Segment:	Chicken Ranch Slough
Pollutant:	Chlorpyrifos
Decision:	List in Being Addressed Category
Weight of Evidence:	This pollutant is being considered for listing under section 2.2 of the Listing Policy. Under this section of the Policy, a minimum of one line of evidence is needed to assess listing status.
	One line of evidence is available in the administrative record to assess this pollutant. Based on the applicable factor, a TMDL has been developed and approved by USEPA and an approved implementation plan is expected to result in attainment of the standard.
	Based on the readily available data and information, the weight of evidence indicates that there is sufficient justification in favor of placing this water segment-pollutant combination in the Water Quality Limited Segments Being Addressed portion of the section 303(d) list.
SWRCB Staff Recommendation:	After review of the available data and information for this recommendation, SWRCB staff conclude that the water body should be placed in the Water Quality Limited Segments Being Addressed category of the section 303(d) list because a TMDL has been approved by USEPA and an implementation plan has been approved.
Lines of Evidence:	
Line of Evidence	Remedial Program in Place
Beneficial Use	WA - Warm Freshwater Habitat
Data Used to Assess Wat Quality:	er The Sacramento Urban Creeks TMDLs has been approved by the RWQCB on 2004 and subsequently approved by USEPA.

Water Segment:	Chicken Ranch Slough
Pollutant:	Diazinon
Decision:	List in Being Addressed Category
Weight of Evidence:	This pollutant is being considered for listing under section 2.2 of the Listing Policy. Under this section of the Policy, a minimum of one line of evidence is needed to assess listing status.
	One line of evidence is available in the administrative record to assess this pollutant. Based on the applicable factor, a TMDL has been developed and approved by USEPA and an approved implementation plan is expected to result in attainment of the standard.
	Based on the readily available data and information, the weight of evidence indicates that there is sufficient justification in favor of placing this water segment-pollutant combination in the Water Quality Limited Segments Being Addressed portion of the section 303(d) list.
SWRCB Staff Recommendation:	After review of the available data and information for this recommendation, SWRCB staff conclude that the water body should be placed in the Water Quality Limited Segments Being Addressed category of the section 303(d) list because a TMDL has been approved by USEPA and an implementation plan has been approved.
Lines of Evidence:	
Line of Evidence	Remedial Program in Place
Beneficial Use	WA - Warm Freshwater Habitat
Data Used to Assess Wate Quality:	er The Sacramento Urban Creeks TMDLs has been approved by the RWQCB on 2004 and subsequently approved by USEPA.

Water Segment:	Clear Lake
Pollutant:	Mercury
Decision:	List in Being Addressed Category
Weight of Evidence:	This pollutant is being considered for listing under section 2.2 of the Listing Policy. Under this section of the Policy, a minimum of one line of evidence is needed to assess listing status.
	One line of evidence is available in the administrative record to assess this pollutant. Based on the applicable factor, a TMDL has been developed and approved by USEPA and an approved implementation plan is expected to result in attainment of the standard.
	Based on the readily available data and information, the weight of evidence indicates that there is sufficient justification in favor of placing this water segment-pollutant combination in the Water Quality Limited Segments Being Addressed portion of the section 303(d) list.
SWRCB Staff Recommendation:	After review of the available data and information for this recommendation, SWRCB staff conclude that the water body should be placed in the Water Quality Limited Segments Being Addressed category of the section 303(d) list because a TMDL has been approved by USEPA and an implementation plan has been approved.
Lines of Evidence:	
Line of Evidence	Remedial Program in Place
Beneficial Use	CM - Commercial and Sport Fishing (CA), R2 - Non-Contact Recreation
Information Used to Asses Water Quality:	The Clear Lake watershed contains the Sulphur Bank mercury mine, a USEPA Superfund site. The Clear Lake Mercury TMDL was approved by the RWQCB in 2002 and subsequently approved by USEPA on 10/20/03. This TMDL is in the implementation phase. Completion of tasks is dependent on funding from federal and state TMDL programs.

Water Segment:	Delta Waterways (Stockton Ship Channel)
Pollutant:	Chlorpyrifos
Decision:	List in Being Addressed Category
Weight of Evidence:	After review of the available information for this recommendation, SWRCB staff concludes that the water body pollutant combination should be placed in the Water Quality Limited Segments Being Addressed category of the section 303(d) list because a TMDL has been approved.
	This pollutant is being considered for listing under section 2.2 of the Listing Policy. Under this section of the Policy, a minimum of one line of evidence is needed to assess listing status.
	One line of evidence is available in the administrative record to assess this pollutant. A TMDL has been developed and approved by USEPA and an approved implementation plan is expected to result in attainment of the standard.
SWRCB Staff Recommendation:	Based on the readily available information, the weight of evidence indicates that there is sufficient justification in favor of placing this water segment-pollutant combination in the Water Quality Limited Segments Being Addressed portion of the section 303(d) list.
Lines of Evidence:	
Line of Evidence	Remedial Program in Place
Beneficial Use	WA - Warm Freshwater Habitat
Data Used to Assess Wat Quality:	er A TMDL and implementation plan has been approved for this water segment-pollutant combination. The Delta Diazinon and Chlorpyrifos TMDL was approved by RWQCB in 2006 and subsequently approved by USEPA.

Water Segment:	Delta Waterways (Stockton Ship Channel)
Pollutant:	Diazinon
Decision:	List in Being Addressed Category
Weight of Evidence:	After review of the available information for this recommendation, SWRCB staff concludes that the water body pollutant combination should be placed in the Water Quality Limited Segments Being Addressed category of the section 303(d) list because a TMDL has been approved.
	This pollutant is being considered for listing under section 2.2 of the Listing Policy. Under this section of the Policy, a minimum of one line of evidence is needed to assess listing status.
	One line of evidence is available in the administrative record to assess this pollutant. A TMDL has been developed and approved by USEPA and an approved implementation plan is expected to result in attainment of the standard.
SWRCB Staff Recommendation:	Based on the readily available information, the weight of evidence indicates that there is sufficient justification in favor of placing this water segment-pollutant combination in the Water Quality Limited Segments Being Addressed portion of the section 303(d) list.
Lines of Evidence:	
Line of Evidence	Remedial Program in Place
Beneficial Use	WA - Warm Freshwater Habitat
Data Used to Assess Wat Quality:	

Water Segment:	Delta Waterways (Stockton Ship Channel)
Pollutant:	Oxygen, Dissolved
Decision:	List in Being Addressed Category
Weight of Evidence:	This pollutant is being considered for listing under section 2.2 of the Listing Policy. Under this section of the Policy, a minimum of one line of evidence is needed to assess listing status.
	One line of evidence is available in the administrative record to assess this pollutant. A TMDL has been developed and approved by USEPA and an approved implementation plan is expected to result in attainment of the standard.
	Based on the readily available information, the weight of evidence indicates that there is sufficient justification in favor of placing this water segment-pollutant combination in the Water Quality Limited Segments Being Addressed portion of the section 303(d) list.
SWRCB Staff Recommendation:	After review of the available information for this recommendation, SWRCB staff conclude that the water body pollutant combination should be placed in the Water Quality Limited Segments Being Addressed category of the section 303(d) list because a TMDL has been approved.
Lines of Evidence:	
Line of Evidence	Remedial Program in Place
Beneficial Use	AG - Agricultural Supply
Data Used to Assess Wat Quality:	er A TMDL and implementation plan has been approved for this water segment-pollutant combination. The San Joaquin River Dissolved Oxygen TMDL was approved by RWQCB in 2005 and subsequently approved by USEPA.

Water Segment:	Delta Waterways (eastern portion)
Pollutant:	Chlorpyrifos
Decision:	List in Being Addressed Category
Weight of Evidence:	After review of the available information for this recommendation, SWRCB staff concludes that the water body pollutant combination should be placed in the Water Quality Limited Segments Being Addressed category of the section 303(d) list because a TMDL has been approved.
	This pollutant is being considered for listing under section 2.2 of the Listing Policy. Under this section of the Policy, a minimum of one line of evidence is needed to assess listing status.
	One line of evidence is available in the administrative record to assess this pollutant. A TMDL has been developed and approved by USEPA and an approved implementation plan is expected to result in attainment of the standard.
SWRCB Staff Recommendation:	Based on the readily available information, the weight of evidence indicates that there is sufficient justification in favor of placing this water segment-pollutant combination in the Water Quality Limited Segments Being Addressed portion of the section 303(d) list.
Lines of Evidence:	
Line of Evidence	Remedial Program in Place
Beneficial Use	WA - Warm Freshwater Habitat
Data Used to Assess Wat Quality:	er A TMDL and implementation plan has been approved for this water segment-pollutant combination. The Delta Diazinon and Chlorpyrifos TMDL was approved by RWQCB in 2006 and subsequently approved by USEPA.

Water Segment:	Delta Waterways (eastern portion)
Pollutant:	Diazinon
Decision:	List in Being Addressed Category
Weight of Evidence:	After review of the available information for this recommendation, SWRCB staff concludes that the water body pollutant combination should be placed in the Water Quality Limited Segments Being Addressed category of the section 303(d) list because a TMDL has been approved.
	This pollutant is being considered for listing under section 2.2 of the Listing Policy. Under this section of the Policy, a minimum of one line of evidence is needed to assess listing status.
	One line of evidence is available in the administrative record to assess this pollutant. A TMDL has been developed and approved by USEPA and an approved implementation plan is expected to result in attainment of the standard.
SWRCB Staff Recommendation:	Based on the readily available information, the weight of evidence indicates that there is sufficient justification in favor of placing this water segment-pollutant combination in the Water Quality Limited Segments Being Addressed portion of the section 303(d) list.
Lines of Evidence:	
Line of Evidence	Remedial Program in Place
Beneficial Use	WA - Warm Freshwater Habitat
Data Used to Assess Wat Quality:	er A TMDL and implementation plan has been approved for this water segment-pollutant combination. The Delta Diazinon and Chlorpyrifos TMDL was approved by RWQCB in 2006 and subsequently approved by USEPA.

Water Segment:	Delta Waterways (western portion)
Pollutant:	Chlorpyrifos
Decision:	List in Being Addressed Category
Weight of Evidence:	After review of the available information for this recommendation, SWRCB staff concludes that the water body pollutant combination should be placed in the Water Quality Limited Segments Being Addressed category of the section 303(d) list because a TMDL has been approved.
	This pollutant is being considered for listing under section 2.2 of the Listing Policy. Under this section of the Policy, a minimum of one line of evidence is needed to assess listing status.
	One line of evidence is available in the administrative record to assess this pollutant. A TMDL has been developed and approved by USEPA and an approved implementation plan is expected to result in attainment of the standard.
SWRCB Staff Recommendation:	Based on the readily available information, the weight of evidence indicates that there is sufficient justification in favor of placing this water segment-pollutant combination in the Water Quality Limited Segments Being Addressed portion of the section 303(d) list.
Lines of Evidence:	
Line of Evidence	Remedial Program in Place
Beneficial Use	MU - Municipal & Domestic
Data Used to Assess Wat Quality:	er A TMDL and implementation plan has been approved for this water segment-pollutant combination. The Delta Diazinon and Chlorpyrifos Project TMDL was approved by the RWQCB in 2006 and subsequently approved by USEPA.

Water Segment:	Delta Waterways (western portion)
Pollutant:	Diazinon
Decision:	List in Being Addressed Category
Weight of Evidence:	After review of the available information for this recommendation, SWRCB staff concludes that the water body pollutant combination should be placed in the Water Quality Limited Segments Being Addressed category of the section 303(d) list because a TMDL has been approved.
	This pollutant is being considered for listing under section 2.2 of the Listing Policy. Under this section of the Policy, a minimum of one line of evidence is needed to assess listing status.
	One line of evidence is available in the administrative record to assess this pollutant. A TMDL has been developed and approved by USEPA and an approved implementation plan is expected to result in attainment of the standard.
SWRCB Staff Recommendation:	Based on the readily available information, the weight of evidence indicates that there is sufficient justification in favor of placing this water segment-pollutant combination in the Water Quality Limited Segments Being Addressed portion of the section 303(d) list.
Lines of Evidence:	
Line of Evidence	Remedial Program in Place
Beneficial Use	MU - Municipal & Domestic
Data Used to Assess Wat Quality:	

Water Segment:	Elder Creek
Pollutant:	Chlorpyrifos
Decision:	List in Being Addressed Category
Weight of Evidence:	This pollutant is being considered for removal from the section 303(d) list under sections 2.2 and 4.1 of the Listing Policy. Under section 4.1 a single line of evidence is necessary to assess delisting status. Two lines of evidence are available in the administrative record to assess this pollutant. A large number of samples exceed the water quality objective.
	Based on the readily available data and information, the weight of evidence indicates that there is sufficient justification against removing this water segment-pollutant combination from the section 303(d) list and placing it in the Water Quality Limited Segments Being Addressed category because a TMDL and implementation plan has been approved and is expected to result in attainment of the standard.
	<ul> <li>This conclusion is based on the staff findings that:</li> <li>1. The data used satisfies the data quality requirements of section 6.1.4 of the Policy.</li> <li>2. The data used satisfies the data quantity requirements of section 6.1.5 of the Policy.</li> <li>3. Five of 40 samples exceeded the CDFG criteria; all five samples taken in 2001 were non-detects; in 2003, 70 percent of the detections were above the CDFG criterion (14 ng/L) and this exceeds the allowable frequency listed in Table 4.1 of the Listing Policy.</li> <li>4. Pursuant to section 4.11 of the Listing Policy, no additional data and information are available indicating that standards are met.</li> </ul>
SWRCB Staff Recommendation:	After review of the available data and information for this recommendation, SWRCB staff conclude that the water body should be placed in the Water Quality Limited Segments Being Addressed category of the section 303(d) list because a TMDL has been approved by USEPA and an implementation plan has been approved.

#### Lines of Evidence:

Numeric Line of Evidence	Pollutant-Water
Beneficial Use:	CO - Cold Freshwater Habitat, WA - Warm Freshwater Habitat
Matrix:	Water
Water Quality Objective/ Water Quality Criterion:	<ul> <li>The narrative pesticide objectives state, in part:</li> <li>No individual pesticide or combination of pesticides shall be present in concentrations that adversely affect beneficial uses,</li> <li>Discharges shall not result in pesticide concentrations in bottom sediments or aquatic life that adversely affect beneficial uses,</li> <li>Pesticide concentrations shall not exceed those allowable by applicable antidegradation policies, and</li> <li>Pesticide concentrations shall not exceed the lowest levels technically and economically achievable.</li> </ul>
	The Basin Plan's narrative water quality objective for toxicity states that 'all waters shall be maintained free of toxic substances in concentrations that produce detrimental physiological responses in human, plant, animal, or aquatic life.'
Evaluation Guideline:	CDFG Hazard Assessment Criteria - 14 ng/L 4-day average.
Data Used to Assess Water Quality:	In 2001 and 2003, Regional Board staff monitored the segment of Elder Creek that runs adjacent to a 250-acre commercial nursery to better characterize nursery contributions of pesticides to Elder Creek, a tributary of Morrison Creek. Five samples were taken in 2001; all were non-detects. In 2003, chlorpyrifos concentrations at the Elder Creek downstream monitoring site (downstream of a 250-acre commercial nursery) were the highest overall, with 70 percent of the chlorpyrifos detections above the CDFG aquatic life water quality criterion for chlorpyrifos (0.020 ug/L). From mid-March to mid-April 2003, chlorpyrifos concentrations in samples collected from the downstream Elder Creek monitoring site were consistently high (ranging from 0.035 ug/L to 0.320 ug/L) while samples collected from the upstream Elder Creek monitoring site had non-detectable chlorpyrifos concentrations 80 percent of the time. Twenty samples were taken at two locations; 5 samples at the Bradshaw Road site exceeded the CDFG criteria (Spector et al., 2004).
Spatial Representation:	Samples were collected beneath the water surface as near as possible to the center of the stream when water levels were low or when access was only possible from the bank. Otherwise, three to four grab samples were collected as one integrated grab sample. Elder Creek was monitored by Regional Board staff at two locations in 2003 - upstream and downstream of Village Nursery at Excelsior Road and Bradshaw Road. In 2001, Regional Board staff monitored Elder Creek at three sites, Elder Creek Road, Elk Grove-Florin Road, and Franklin Boulevard.
Temporal Representation:	Storm events were sampled during the orchard dormant spray season months of January and February 2001 and 2002, and January through April 2003, to determine pesticide concentrations in rain and creeks during and after the orchard dormant spray season.
Data Quality Assessment:	During each monitoring season, additional samples were collected for

quality assurance/quality control (QA/QC) purposes. Four types of quality assurance samples were collected to confirm the integrity of analytical results reported in this three-year monitoring study. The QA/QC samples included sample duplicates, equipment blanks, matrix spikes, and matrix spike duplicates. The procedures used for collecting the QA/QC samples are based on the San Joaquin River TMDL Quality Assurance Project Plan. During this 2001-2003 study, approximately 15-25 percent of the samples collected were either equipment blanks, sample duplicates, or matrix spikes and matrix spike duplicates.

Line of Evidence	Remedial Program in Place
Beneficial Use	CO - Cold Freshwater Habitat, WA - Warm Freshwater Habitat
Data Used to Assess Water Quality:	The Sacramento Area Urban Creeks TMDL has been approved by the RWQCB on 2004 and subsequently approved by USEPA.

Water Segment:	Elder Creek
Pollutant:	Diazinon
Decision:	List in Being Addressed Category
Weight of Evidence:	This pollutant is being considered for removal from the section 303(d) list under sections 2.2 and 4.1 of the Listing Policy. Under section 4.1 a single line of evidence is necessary to assess delisting status. Two lines of evidence are available in the administrative record to assess this pollutant. A large number of samples exceed the water quality objective.
	Based on the readily available data and information, the weight of evidence indicates that there is sufficient justification against removing this water segment-pollutant combination from the section 303(d) list and placing it in the Water Quality Limited Segments Being Addressed category because a TMDL and implementation plan has been approved and are expected to result in attainment of the standard.
	<ul> <li>This conclusion is based on the staff findings that:</li> <li>1. The data used satisfies the data quality requirements of section 6.1.4 of the Policy.</li> <li>2. The data used satisfies the data quantity requirements of section 6.1.5 of the Policy.</li> <li>3. One of 25 samples exceeded the CDFG criteria but the number of samples is insufficient to determine with the confidence and power required by the Listing Policy.</li> <li>4. Pursuant to section 4.11 of the Listing Policy, no additional data and information are available indicating that standards are met.</li> </ul>
SWRCB Staff Recommendation:	After review of the available data and information for this recommendation, SWRCB staff conclude that the water body should be placed in the Water Quality Limited Segments Being Addressed category of the section 303(d) list because a TMDL has been approved by USEPA and an implementation plan has been approved.

#### Lines of Evidence:

Numeric Line of Evidence	Pollutant-Water
Beneficial Use:	CO - Cold Freshwater Habitat, WA - Warm Freshwater Habitat
Matrix:	Water
Water Quality Objective/ Water Quality Criterion:	<ul> <li>The narrative pesticide objectives state, in part:</li> <li>No individual pesticide or combination of pesticides shall be present in concentrations that adversely affect beneficial uses,</li> <li>Discharges shall not result in pesticide concentrations in bottom sediments or aquatic life that adversely affect beneficial uses,</li> <li>Pesticide concentrations shall not exceed those allowable by applicable antidegradation policies, and</li> <li>Pesticide concentrations shall not exceed the lowest levels technically and economically achievable.</li> </ul>
	The Basin Plan's narrative water quality objective for toxicity states that "all waters shall be maintained free of toxic substances in concentrations that produce detrimental physiological responses in human, plant, animal, or aquatic life."
Evaluation Guideline:	CDFG Hazard Assessment Criteria 0.16 ug/L 1-hour average (Siepman & Finlayson, 2000; Finlayson, 2004).
Data Used to Assess Water Quality:	In 2001 and 2003, Regional Board staff monitored the segment of Elder Creek that runs adjacent to a 250-acre commercial nursery to better characterize nursery contributions of pesticides to Elder Creek, a tributary of Morrison Creek. Diazinon concentrations were low to non- detectable at the upstream and downstream Elder Creek monitoring sites. Five samples were taken in 2001 at three locations; one of the samples taken at Franklin Blvd. exceeded the CDFG criteria. In 2003, 20 samples were taken at two locations; none of the samples exceeded the CDFG criteria (Spector et al., 2004).
Spatial Representation:	Samples were collected beneath the water surface as near as possible to the center of the stream when water levels were low or when access was only possible from the bank. Otherwise, three to four grab samples were collected as one integrated grab sample. Elder Creek was monitored by Regional Board staff at two locations in 2003 - upstream and downstream of Village Nursery at Excelsior Road and Bradshaw Road. In 2001, Regional Board staff monitored Elder Creek at three sites, Elder Creek Road, Elk Grove-Florin Road, and Franklin Boulevard.
Temporal Representation:	Storm events were sampled during the orchard dormant spray season months of January and February 2001 and 2002, and January through April 2003, to determine pesticide concentrations in rain and creeks during and after the orchard dormant spray season.
Data Quality Assessment:	During each monitoring season, additional samples were collected for quality assurance/quality control (QA/QC) purposes. Four types of quality assurance samples were collected to confirm the integrity of analytical results reported in this three-year monitoring study. The QA/QC samples included sample duplicates, equipment blanks, matrix spikes, and matrix spike duplicates. The procedures used for collecting the QA/QC samples

are based on the San Joaquin River TMDL Quality Assurance Project Plan. During this 2001-2003 study, approximately 15-25 percent of the samples collected were either equipment blanks, sample duplicates, or matrix spikes and matrix spike duplicates.

Line of Evidence	Remedial Program in Place
Beneficial Use	CO - Cold Freshwater Habitat, WA - Warm Freshwater Habitat
Data Used to Assess Water Quality:	The Sacramento Area Urban Creeks TMDL has been approved by the RWQCB on 2004 and subsequently approved by USEPA.

Water Segment:	Elk Grove Creek
Pollutant:	Diazinon
Decision:	List in Being Addressed Category
Weight of Evidence:	This pollutant is being considered for removal from the section 303(d) list under sections 2.2 and 4.1 of the Listing Policy. Under section 4.1 a single line of evidence is necessary to assess listing status. Two lines of evidence are available in the administrative record to assess this pollutant. Two of the samples exceed the water quality objective but the number of samples is insufficient to determine with the confidence and power required by the Listing Policy.
	Based on the readily available data and information, the weight of evidence indicates that there is sufficient justification against removing this water segment pollutant combination from the section 303(d) list and placing it in the Water Quality Limited Segments Being Addressed category because a TMDL and implementation plan has been approved and is expected to result in attainment of the standard.
	<ul> <li>This conclusion is based on the staff findings that:</li> <li>1. The data used satisfies the data quality requirements of section 6.1.4 of the Policy.</li> <li>2. The data used satisfies the data quantity requirements of section 6.1.5 of the Policy.</li> <li>3. Four of the 6 samples exceeded the CDFG criterion. At least 28 samples are needed before a pollutant can be considered for removal from the list using the frequencies presented in Table 4.1 of the Listing Policy, but with 4 exceedances you would need a minimum of 48 samples in order to delist.</li> <li>4. Pursuant to section 4.11 of the Listing Policy, no additional data and information are available indicating that standards are met.</li> </ul>
SWRCB Staff Recommendation:	After review of the available data and information for this recommendation, SWRCB staff conclude that the water body should be placed in the Water Quality Limited Segments Being Addressed category of the section 303(d) list because a TMDL has been approved by USEPA and an implementation plan has been approved.

#### Lines of Evidence:

Numeric Line of Evidence	Pollutant-Water
Beneficial Use:	CO - Cold Freshwater Habitat, WA - Warm Freshwater Habitat
Matrix:	Water
Water Quality Objective/ Water Quality Criterion:	<ul> <li>The narrative pesticide objectives state, in part:</li> <li>No individual pesticide or combination of pesticides shall be present in concentrations that adversely affect beneficial uses,</li> <li>Discharges shall not result in pesticide concentrations in bottom sediments or aquatic life that adversely affect beneficial uses,</li> <li>Pesticide concentrations shall not exceed those allowable by applicable antidegradation policies, and</li> <li>Pesticide concentrations shall not exceed the lowest levels technically and economically achievable.</li> </ul>
	The Basin Plans narrative water quality objective for toxicity states that all waters shall be maintained free of toxic substances in concentrations that produce detrimental physiological responses in human, plant, animal, or aquatic life.
Evaluation Guideline:	CDFG Hazard Assessment Criteria 0.16 ug/L 1-hour average (Siepman & Finlayson, 2000; Finlayson, 2004).
Data Used to Assess Water Quality:	Samples were collected beneath the water surface as near as possible to the center of the stream when water levels were low or when access was only possible from the bank. Otherwise, three to four grab samples were collected as one integrated grab sample.
	In 2001, 6 samples were taken at 3 sampling sites; 2 samples at Waterman Road were non-detects; the 2 samples taken at Emerald Vista Drive and Florin Creek at Franklin Blvd. exceeded the CDFG criteria (Spector et al., 2004).
Spatial Representation:	In 2001, Elk Grove Creek was monitored by the Regional Board at two sites - at Waterman Road and at Emerald Vista Drive.
Temporal Representation:	Storm events were sampled during the orchard dormant spray season months of January and February 2001 and 2002, and January through April 2003, to determine pesticide concentrations in rain and creeks during and after the orchard dormant spray season.
Data Quality Assessment:	San Joaquin River TMDL Quality Assurance Project Plan.
Line of Evidence	Remedial Program in Place
Beneficial Use	CO - Cold Freshwater Habitat, WA - Warm Freshwater Habitat
Data Used to Assess Water Quality:	The Sacramento Area Urban Creeks TMDL has been approved by the RWQCB on 2004 and subsequently approved by USEPA.

Water Segment:	Five Mile Slough (Alexandria Place to Fourteen Mile Slough)
Pollutant:	Chlorpyrifos
Decision:	List in Being Addressed Category
Weight of Evidence:	After review of the available information for this recommendation, SWRCB staff concludes that the water body pollutant combination should be placed in the Water Quality Limited Segments Being Addressed category of the section 303(d) list because a TMDL has been approved.
	This pollutant is being considered for listing under section 2.2 of the Listing Policy. Under this section of the Policy, a minimum of one line of evidence is needed to assess listing status.
	One line of evidence is available in the administrative record to assess this pollutant. A TMDL has been developed and approved by USEPA and an approved implementation plan is expected to result in attainment of the standard.
SWRCB Staff Recommendation:	Based on the readily available information, the weight of evidence indicates that there is sufficient justification in favor of placing this water segment-pollutant combination in the Water Quality Limited Segments Being Addressed portion of the section 303(d) list.
Lines of Evidence:	
Line of Evidence	Romodial Program in Place
	Remedial Program in Place
Beneficial Use	WA - Warm Freshwater Habitat
Data Used to Assess Wate Quality:	A TMDL and implementation plan has been approved for this water segment-pollutant combination. The Delta Diazinon and Chlorpyrifos TMDL was approved by the RWQCB in 2006 and subsequently approved by USEPA.

Water Segment:	Five Mile Slough (Alexandria Place to Fourteen Mile Slough)
Pollutant:	Diazinon
Decision:	List in Being Addressed Category
Weight of Evidence:	After review of the available information for this recommendation, SWRCB staff concludes that the water body pollutant combination should be placed in the Water Quality Limited Segments Being Addressed category of the section 303(d) list because a TMDL has been approved.
	This pollutant is being considered for listing under section 2.2 of the Listing Policy. Under this section of the Policy, a minimum of one line of evidence is needed to assess listing status.
	One line of evidence is available in the administrative record to assess this pollutant. A TMDL has been developed and approved by USEPA and an approved implementation plan is expected to result in attainment of the standard.
SWRCB Staff Recommendation:	Based on the readily available information, the weight of evidence indicates that there is sufficient justification in favor of placing this water segment-pollutant combination in the Water Quality Limited Segments Being Addressed portion of the section 303(d) list.
Lines of Evidence:	
Line of Evidence	Demodial Dragram in Place
Line of Evidence	Remedial Program in Place
Beneficial Use	WA - Warm Freshwater Habitat
Data Used to Assess Wate Quality:	A TMDL and implementation plan has been approved for this water segment-pollutant combination. The Delta Diazinon and Chlorpyrifos TMDL was approved by the RWQCB in 2006 and subsequently approved by USEPA.

Water Segment:	Grasslands Marshes
Pollutant:	Selenium
Decision:	List in Being Addressed Category
Weight of Evidence:	This pollutant is being considered for listing under section 2.2 of the Listing Policy. Under this section of the Policy, a minimum of one line of evidence is needed to assess listing status.
	One line of evidence is available in the administrative record to assess this pollutant. A TMDL has been developed and approved by USEPA and an approved implementation plan is expected to result in attainment of the standard.
	Based on the readily available information, the weight of evidence indicates that there is sufficient justification in favor of placing this water segment-pollutant combination in the Water Quality Limited Segments Being Addressed portion of the section 303(d) list.
SWRCB Staff Recommendation:	After review of the available information for this recommendation, SWRCB staff conclude that the water body pollutant combination should be placed in the Water Quality Limited Segments Being Addressed category of the section 303(d) list because a TMDL has been approved.
Lines of Evidence:	
Line of Evidence	Demedial Dragram in Diace
Line of Evidence	Remedial Program in Place
Beneficial Use	WA - Warm Freshwater Habitat
Data Used to Assess Wat Quality:	er A TMDL and implementation plan has been approved for this water segment-pollutant combination. The Grasslands Marsh Selenium TMDL was approved by RWQCB in 1996 and subsequently approved by USEPA.

Water Segment:	Harley Gulch		
Pollutant:	Mercury		
Decision:	List in Being Addressed Category		
Weight of Evidence:	This pollutant is being considered for listing under section 2.2 of the Listing Policy. Under this section of the Policy, a minimum of one line of evidence is needed to assess listing status.		
	One line of evidence is available in the administrative record to assess this pollutant. A TMDL has been developed and approved by USEPA and an approved implementation plan is expected to result in attainment of the standard.		
	Based on the readily available information, the weight of evidence indicates that there is sufficient justification in favor of placing this water segment-pollutant combination in the Water Quality Limited Segments Being Addressed portion of the section 303(d) list		
SWRCB Staff Recommendation:	After review of the available information for this recommendation, SWRCB staff conclude that the water body pollutant combination should be placed in the Water Quality Limited Segments Being Addressed category of the section 303(d) list because a TMDL has been approved.		
Lines of Evidence:			
Line of Evidence	Remedial Program in Place		
Beneficial Use	WA - Warm Freshwater Habitat		
Data Used to Assess Wat Quality:	er A TMDL and implementation plan has been approved for this water segment-pollutant combination. The Cache Creek, Bear Creek, and Harley Gulch Mercury TMDL was approved by the RWQCB in 2005 and subsequently approved by USEPA.		

Water Segment:	Mendota Pool		
Pollutant:	Selenium		
Decision:	List in Being Addressed Category		
Weight of Evidence:	This pollutant is being considered for listing under section 2.2 of the Listing Policy. Under this section of the Policy, a minimum of one line of evidence is needed to assess listing status.		
	One line of evidence is available in the administrative record to assess this pollutant. A TMDL has been developed and approved by USEPA and an approved implementation plan is expected to result in attainment of the standard.		
	Based on the readily available information, the weight of evidence indicates that there is sufficient justification in favor of placing this water segment-pollutant combination in the Water Quality Limited Segments Being Addressed portion of the section 303(d) list.		
SWRCB Staff Recommendation:	After review of the available information for this recommendation, SWRCB staff conclude that the water body pollutant combination should be placed in the Water Quality Limited Segments Being Addressed category of the section 303(d) list because a TMDL has been approved.		
Lines of Evidence:			
Line of Evidence	Remedial Program in Place		
Beneficial Use	WI - Wildlife Habitat		
Data Used to Assess Wat Quality:	A TMDL and implementation plan has been approved for this water segment-pollutant combination. The San Joaquin River Watershed Selenium TMDL was approved by RWQCB in 1996 and subsequently approved by USEPA.		

Water Segment:	Mosher Slough (downstream of I-5)		
Pollutant:	Chlorpyrifos		
Decision:	List in Being Addressed Category		
Weight of Evidence:	This pollutant is being considered for listing under section 2.2 of the Listing Policy. Under this section of the Policy, a minimum of one line of evidence is needed to assess listing status.		
	One line of evidence is available in the administrative record to assess this pollutant. A TMDL has been developed and approved by USEPA and an approved implementation plan is expected to result in attainment of the standard.		
	Based on the readily available information, the weight of evidence indicates that there is sufficient justification in favor of placing this water segment-pollutant combination in the Water Quality Limited Segments Being Addressed portion of the section 303(d) list.		
SWRCB Staff Recommendation:	After review of the available information for this recommendation, SWRCB staff conclude that the water body pollutant combination should be placed in the Water Quality Limited Segments Being Addressed category of the section 303(d) list because a TMDL has been approved.		
Lines of Evidence:			
Line of Evidence	Remedial Program in Place		
Beneficial Use	WA - Warm Freshwater Habitat		
Data Used to Assess Wat Quality:	er A TMDL and implementation plan has been approved for this water segment-pollutant combination. The Delta Diazinon and Chlorpyrifos TMDL was approved by RWQCB in 2006 and subsequently approved by USEPA.		

Water Segment:	Mosher Slough (downstream of I-5)		
Pollutant:	Diazinon		
Decision:	List in Being Addressed Category		
Weight of Evidence:	This pollutant is being considered for listing under section 2.2 of the Listing Policy. Under this section of the Policy, a minimum of one line of evidence is needed to assess listing status.		
	One line of evidence is available in the administrative record to assess this pollutant. A TMDL has been developed and approved by USEPA and an approved implementation plan is expected to result in attainment of the standard.		
	Based on the readily available information, the weight of evidence indicates that there is sufficient justification in favor of placing this water segment-pollutant combination in the Water Quality Limited Segments Being Addressed portion of the section 303(d) list.		
SWRCB Staff Recommendation:	After review of the available information for this recommendation, SWRCB staff conclude that the water body pollutant combination should be placed in the Water Quality Limited Segments Being Addressed category of the section 303(d) list because a TMDL has been approved.		
Lines of Evidence:			
Line of Evidence	Remedial Program in Place		
Beneficial Use	WA - Warm Freshwater Habitat		
Data Used to Assess Wat Quality:	er A TMDL and implementation plan has been approved for this water segment-pollutant combination. The Delta Diazinon and Chlorpyrifos TMDL was approved by RWQCB 2006 and subsequently approved by USEPA.		

Water Segment:	Mud Slough		
Pollutant:	Selenium		
Decision:	List in Being Addressed Category		
Weight of Evidence:	This pollutant is being considered for listing under section 2.2 of the Listing Policy. Under this section of the Policy, a minimum of one line of evidence is needed to assess listing status.		
	One line of evidence is available in the administrative record to assess this pollutant. A TMDL has been developed and approved by USEPA and an approved implementation plan is expected to result in attainment of the standard.		
	Based on the readily available information, the weight of evidence indicates that there is sufficient justification in favor of placing this water segment-pollutant combination in the Water Quality Limited Segments Being Addressed portion of the section 303(d).		
SWRCB Staff Recommendation:	After review of the available information for this recommendation, SWRCB staff conclude that the water body pollutant combination should be placed in the Water Quality Limited Segments Being Addressed category of the section 303(d) list because a TMDL has been approved.		
Lines of Evidence:			
Line of Evidence	Remedial Program in Place		
Beneficial Use	AG - Agricultural Supply		
Data Used to Assess Wate Quality:			

Water Segment:	Sacramento River (Keswick Dam to Cottonwood Creek)		
Pollutant:	Cadmium		
Decision:	List in Being Addressed Category		
Weight of Evidence:	This pollutant is being considered for listing under section 2.2 of the Listing Policy. Under this section of the Policy, a minimum of one line of evidence is needed to assess listing status.		
	One line of evidence is available in the administrative record to assess this pollutant. Based on the applicable factor, a TMDL has been developed and approved by USEPA and an approved implementation plan is expected to result in attainment of the standard. This water segment-pollutant combination was moved off the section 303(d) list during the 2002 listing cycle.		
	Based on the readily available data and information, the weight of evidence indicates that there is sufficient justification in favor of placing this water segment-pollutant combination in the Water Quality Limited Segments Being Addressed portion of the section 303(d) list.		
SWRCB Staff Recommendation:	After review of the available data and information for this recommendation, SWRCB staff conclude that the water body should be placed in the Water Quality Limited Segments Being Addressed category of the section 303(d) list because a TMDL has been approved by USEPA and an implementation plan has been approved.		
Lines of Evidence:			
Line of Evidence	Remedial Program in Place		
Beneficial Use	WA - Warm Freshwater Habitat		
Information Used to Asses Water Quality:	sess The Sacramento River Cadmium TMDL was approved by the RWQC 2002 and subsequently approved by USEPA.		

Water Segment:	Sacramento River (Keswick Dam to Cottonwood Creek)		
Pollutant:	Copper		
Decision:	List in Being Addressed Category		
Weight of Evidence:	This pollutant is being considered for listing under section 2.2 of the Listing Policy. Under this section of the Policy, a minimum of one line of evidence is needed to assess listing status.		
	One line of evidence is available in the administrative record to assess this pollutant. Based on the applicable factor, a TMDL has been developed and approved by USEPA and an approved implementation plan is expected to result in attainment of the standard. This water segment-pollutant combination was moved off the section 303(d) list during the 2002 listing cycle.		
	Based on the readily available data and information, the weight of evidence indicates that there is sufficient justification in favor of placing this water segment-pollutant combination in the Water Quality Limited Segments Being Addressed portion of the section 303(d) list.		
SWRCB Staff Recommendation:	After review of the available data and information for this recommendation, SWRCB staff conclude that the water body should be placed in the Water Quality Limited Segments Being Addressed category of the section 303(d) list because a TMDL has been approved by USEPA and an implementation plan has been approved.		
Lines of Evidence:			
Line of Evidence	Remedial Program in Place		
Beneficial Use	WA - Warm Freshwater Habitat		
Information Used to Asses Water Quality:	sess The Sacramento Copper TMDL was approved the RWQCB in 2002 subsequently approved by USEPA.		

Water Segment:	Sacramento River (Keswick Dam to Cottonwood Creek)		
Pollutant:	Zinc		
Decision:	List in Being Addressed Category		
Weight of Evidence:	This pollutant is being considered for listing under section 2.2 of the Listing Policy. Under this section of the Policy, a minimum of one line of evidence is needed to assess listing status.		
	One line of evidence is available in the administrative record to assess this pollutant. Based on the applicable factor, a TMDL has been developed and approved by USEPA and an approved implementation plan is expected to result in attainment of the standard. This water segment-pollutant combination was moved off the section 303(d) list during the 2002 listing cycle.		
	Based on the readily available data and information, the weight of evidence indicates that there is sufficient justification in favor of placing this water segment-pollutant combination in the Water Quality Limited Segments Being Addressed portion of the section 303(d) list.		
SWRCB Staff Recommendation:	After review of the available data and information for this recommendation, SWRCB staff conclude that the water body should be placed in the Water Quality Limited Segments Being Addressed category of the section 303(d) list because a TMDL has been approved by USEPA and an implementation plan has been approved.		
Lines of Evidence:			
Line of Evidence	Remedial Program in Place		
	Remedial Program in Place		
Beneficial Use	WA - Warm Freshwater Habitat		
Information Used to Asses Water Quality:	s The Sacramento River Zinc TMDL was approved by the RWQCB in 2002 and subsequently approved by USEPA.		

Water Segment:	San Joaquin River (Bear Creek to Mud Slough)		
Pollutant:	Chlorpyrifos		
Decision:	List in Being Addressed Category		
Weight of Evidence:	This pollutant is being considered for listing under section 2.2 of the Listing Policy. Under this section of the Policy, a minimum of one line of evidence is needed to assess listing status.		
	One line of evidence is available in the administrative record to assess this pollutant. A TMDL has been developed and approved by USEPA and an approved implementation plan is expected to result in attainment of the standard.		
	Based on the readily available information, the weight of evidence indicates that there is sufficient justification in favor of placing this water segment-pollutant combination in the Water Quality Limited Segments Being Addressed portion of the section 303(d) list.		
SWRCB Staff Recommendation:	After review of the available information for this recommendation, SWRCB staff conclude that the water body pollutant combination should be placed in the Water Quality Limited Segments Being Addressed category of the section 303(d) list because a TMDL has been approved.		
Lines of Evidence:			
Line of Fridayse			
Line of Evidence	Remedial Program in Place		
Beneficial Use	AG - Agricultural Supply		
Data Used to Assess Wat Quality:	er A TMDL and implementation plan has been approved for this water segment-pollutant combination. The San Joaquin River Diazinon and Chlorpyrifos TMDL was approved by RWQCB in 2005 and subsequently approved by USEPA.		

Water Segment:	San Joaquin River (Bear Creek to Mud Slough)		
Pollutant:	Diazinon		
Decision:	List in Being Addressed Category		
Weight of Evidence:	This pollutant is being considered for listing under section 2.2 of the Listing Policy. Under this section of the Policy, a minimum of one line of evidence is needed to assess listing status.		
	One line of evidence is available in the administrative record to assess this pollutant. A TMDL has been developed and approved by USEPA and an approved implementation plan is expected to result in attainment of the standard.		
	Based on the readily available information, the weight of evidence indicates that there is sufficient justification in favor of placing this water segment-pollutant combination in the Water Quality Limited Segments Being Addressed portion of the section 303(d) list.		
SWRCB Staff Recommendation:	After review of the available information for this recommendation, SWRCB staff conclude that the water body pollutant combination should be placed in the Water Quality Limited Segments Being Addressed category of the section 303(d) list because a TMDL has been approved.		
Lines of Evidence:			
Line of Fuidence	Demodial Dragram in Diaco		
Line of Evidence	Remedial Program in Place		
Beneficial Use	AG - Agricultural Supply		
Data Used to Assess Wat Quality:	er A TMDL and implementation plan has been approved for this water segment-pollutant combination. The San Joaquin River Diazinon and Chlorpyrifos TMDL was approved by RWQCB in 2005 and subsequently approved by USEPA.		

Water Segment:	San Joaquin River (Mendota Pool to Bear Creek)		
Pollutant:	Chlorpyrifos		
Decision:	List in Being Addressed Category		
Weight of Evidence:	Policy.	This pollutant is being considered for listing under section 2.2 of the Listing Policy. Under this section of the Policy, a minimum of one line of evidence is needed to assess listing status.	
	pollutar	e of evidence is available in the administrative record to assess this t. A TMDL has been developed and approved by USEPA and an ed implementation plan is expected to result in attainment of the d.	
	that the pollutar	on the readily available information, the weight of evidence indicates re is sufficient justification in favor of placing this water segment- t combination in the Water Quality Limited Segments Being sed portion of the section 303(d) list.	
SWRCB Staff Recommendation:	After review of the available information for this recommendation, SWRCB staff conclude that the water body pollutant combination should be placed in the Water Quality Limited Segments Being Addressed category of the section 303(d) list because a TMDL has been approved.		
Lines of Evidence:			
Line of Evidence	De	readial Drawrana in Diago	
Line of Evidence		medial Program in Place	
Beneficial Use		- Agricultural Supply	
Data Used to Assess Water Quality:		MDL and implementation plan has been approved for this water gment-pollutant combination. The San Joaquin Diazinon and lorpyrifos TMDL was approved by RWQCB in 2005 and subsequently proved by USEPA.	

Water Segment:	San Joaquin River (Mendota Pool to Bear Creek)		
Pollutant:	Diazinon		
Decision:	List in Being Addressed Category		
Weight of Evidence:	This pollutant is being considered for listing under section 2.2 of the Listing Policy. Under this section of the Policy, a minimum of one line of evidence is needed to assess listing status.		
	One line of evidence is available in the administrative record to assess this pollutant. A TMDL has been developed and approved by USEPA and an approved implementation plan is expected to result in attainment of the standard.		
	Based on the readily available information, the weight of evidence indicates that there is sufficient justification in favor of placing this water segment-pollutant combination in the Water Quality Limited Segments Being Addressed portion of the section 303(d) list.		
SWRCB Staff Recommendation:	After review of the available information for this recommendation, SWRCB staff conclude that the water body pollutant combination should be placed in the Water Quality Limited Segments Being Addressed category of the section 303(d) list because a TMDL has been approved.		
Lines of Evidence:			
Line of Evidence	Remedial Program in Place		
Beneficial Use	AG - Agricultural Supply		
Data Used to Assess Wate Quality:	A TMDL and implementation plan has been approved for this water segment-pollutant combination. The San Joaquin River Diazinon and Chlorpyrifos TMDL was approved by RWQCB in 2005 and subsequently approved by USEPA.		

Water Segment:	San Joaquin River (Merced River to Tuolumne River)	
Pollutant:	Chlo	orpyrifos
Decision:	List	in Being Addressed Category
Weight of Evidence:	Poli	pollutant is being considered for listing under section 2.2 of the Listing cy. Under this section of the Policy, a minimum of one line of evidence is ded to assess listing status.
	pollu app	e line of evidence is available in the administrative record to assess this utant. A TMDL has been developed and approved by USEPA and an roved implementation plan is expected to result in attainment of the idard.
	that pollu	ed on the readily available information, the weight of evidence indicates there is sufficient justification in favor of placing this water segment- utant combination in the Water Quality Limited Segments Being ressed portion of the section 303(d) list.
SWRCB Staff Recommendation:	stafi the	r review of the available information for this recommendation, SWRCB f concludes that the water body pollutant combination should be placed in Water Quality Limited Segments Being Addressed category of the section (d) list because a TMDL has been approved.
Lines of Evidence:		
Line of Fridayse		Demedial Dramon in Diace
Line of Evidence		Remedial Program in Place
Beneficial Use		AG - Agricultural Supply
Data Used to Assess Wate Quality:	er	A TMDL and implementation plan has been approved for this water segment-pollutant combination. The San Joaquin River Diazinon and Chlorpyrifos TMDL was approved by RWQCB in 2005 and subsequently approved by USEPA.

Water Segment:	San Joaquin River (Merced River to Tuolumne River)	
Pollutant:	Diazinon	
Decision:	List in Being Addressed Category	
Weight of Evidence:	This pollutant is being considered for listing under section 2.2 of the Listing Policy. Under this section of the Policy, a minimum of one line of evidence is needed to assess listing status.	
	One line of evidence is available in the administrative record to assess this pollutant. A TMDL has been developed and approved by USEPA and an approved implementation plan is expected to result in attainment of the standard.	
	Based on the readily available information, the weight of evidence indicates that there is sufficient justification in favor of placing this water segment-pollutant combination in the Water Quality Limited Segments Being Addressed portion of the section 303(d) list.	
SWRCB Staff Recommendation:	Based on the readily available information, the weight of evidence indicates that there is sufficient justification in favor of placing this water segment-pollutant combination in the Water Quality Limited Segments Being Addressed portion of the section 303(d) list.	
Lines of Evidence:		
Line of Evidence	Demodial Dragram in Place	
	Remedial Program in Place	
Beneficial Use	AG - Agricultural Supply	
Data Used to Assess Wate Quality:	A TMDL and implementation plan has been approved for this water segment-pollutant combination. The San Joaquin Diazinon and Chlorpyrifos TMDL was approved by the RWQCB in 2005 and subsequently approved by USEPA.	

Water Segment:	San Joaquin River (Merced River to Tuolumne River)	
Pollutant:	Selenium	
Decision:	List in Being Addressed Category	
Weight of Evidence:	This pollutant is being considered for listing under section 2.2 of the Listing Policy. Under this section of the Policy, a minimum of one line of evidence is needed to assess listing status.	
	One line of evidence is available in the administrative record to assess this pollutant. Based on the applicable factor, a TMDL has been developed and approved by USEPA and an approved implementation plan is expected to result in attainment of the standard. This water segment-pollutant combination was moved off the section 303(d) list during the 2002 listing cycle.	
	Based on the readily available data and information, the weight of evidence indicates that there is sufficient justification in favor of placing this water segment-pollutant combination in the Water Quality Limited Segments Being Addressed portion of the section 303(d) list.	
SWRCB Staff Recommendation:	After review of the available data and information for this recommendation, SWRCB staff conclude that the water body should be placed in the Water Quality Limited Segments Being Addressed category of the section 303(d) list because a TMDL has been approved by USEPA and an implementation plan has been approved.	
Lines of Evidence:		
Line of Evidence	Remedial Program in Place	
Beneficial Use	MU - Municipal & Domestic	
Information Used to Asses Water Quality:	A TMDL for selenium in the San Joaquin River was completed by the Regional Board and approved by US EPA in March 2002. The TMDL is implemented through: 1) prohibitions of discharge of agricultural subsurface drainage water adopted in a Basin Plan Amendment for the Control of Subsurface Drainage Discharges (State Water Board Resolution 96-078), with an effective date of 10 January 1997; and 2) load allocations in waste discharge requirements.	

Water Segment:	San Joaquin River (Mud Slough to Merced River)	
Pollutant:	Chlorpyrifos	
Decision:	List in Being Addressed Category	
Weight of Evidence:	This pollutant is being considered for listing under section 2.2 of the Listing Policy. Under this section of the Policy, a minimum of one line of evidence is needed to assess listing status.	
	One line of evidence is available in the administrative record to assess this pollutant. A TMDL has been developed and approved by USEPA and an approved implementation plan is expected to result in attainment of the standard.	
	Based on the readily available information, the weight of evidence indicates that there is sufficient justification in favor of placing this water segment-pollutant combination in the Water Quality Limited Segments Being Addressed portion of the section 303(d) list.	
SWRCB Staff Recommendation:	Based on the readily available information, the weight of evidence indicates that there is sufficient justification in favor of placing this water segment-pollutant combination in the Water Quality Limited Segments Being Addressed portion of the section 303(d) list.	
Lines of Evidence:		
Line of Evidence	Remedial Program in Place	
Line of Evidence	Remedial Flogram in Flace	
Beneficial Use	AG - Agricultural Supply	
Data Used to Assess Wate Quality:	A TMDL and implementation plan has been approved for this water segment-pollutant combination. The San Joaquin River Diazinon and Chlorpyrifos TMDL was approved by the RWQCB in 2005 and subsequently approved by USEPA.	

Water Segment:	San Joaquin River (Mud Slough to Merced River)	
Pollutant:	Diazinon	
Decision:	List in Being Addressed Category	
Weight of Evidence:	This pollutant is being considered for listing under section 2.2 of the Listing Policy. Under this section of the Policy, a minimum of one line of evidence is needed to assess listing status.	
	One line of evidence is available in the administrative record to assess this pollutant. A TMDL has been developed and approved by USEPA and an approved implementation plan is expected to result in attainment of the standard.	
	Based on the readily available information, the weight of evidence indicates that there is sufficient justification in favor of placing this water segment-pollutant combination in the Water Quality Limited Segments Being Addressed portion of the section 303(d) list.	
SWRCB Staff Recommendation:	After review of the available information for this recommendation, SWRCB staff concludes that the water body pollutant combination should be placed in the Water Quality Limited Segments Being Addressed category of the section 303(d) list because a TMDL has been approved.	
Lines of Evidence:		
Line of Evidence	Remedial Program in Place	
Beneficial Use	AG - Agricultural Supply	
Data Used to Assess Wate Quality:		

Water Segment:	San Joaquin River (Mud Slough to Merced River)	
Pollutant:	Selenium	
Decision:	List in Being Addressed Category	
Weight of Evidence:	This pollutant is being considered for listing under section 2.2 of the Listing Policy. Under this section of the Policy, a minimum of one line of evidence is needed to assess listing status.	
	One line of evidence is available in the administrative record to assess this pollutant. A TMDL has been developed and approved by USEPA and an approved implementation plan is expected to result in attainment of the standard.	
	Based on the readily available information, the weight of evidence indicates that there is sufficient justification in favor of placing this water segment-pollutant combination in the Water Quality Limited Segments Being Addressed portion of the section 303(d) list.	
SWRCB Staff Recommendation:	After review of the available information for this recommendation, SWRCB staff conclude that the water body pollutant combination should be placed in the Water Quality Limited Segments Being Addressed category of the section 303(d) list because a TMDL has been approved.	
Lines of Evidence:		
Line of Evidence	Remedial Program in Place	
Beneficial Use	AG - Agricultural Supply	
Data Used to Assess Wate Quality:	A TMDL and implementation plan has been approved for this water segment-pollutant combination. The San Joaquin River Watershed Selenium TMDL was approved by RWQCB in1996 and subsequently approved by USEPA.	

Water Segment:	San Joaquin River (Stanislaus River to Delta Boundary)	
Pollutant:	Chlorpyrifos	
Decision:	List in Being Addressed Category	
Weight of Evidence:	This pollutant is being considered for listing under section 2.2 of the Listing Policy. Under this section of the Policy, a minimum of one line of evidence is needed to assess listing status.	
	One line of evidence is available in the administrative record to assess this pollutant. A TMDL has been developed and approved by USEPA and an approved implementation plan is expected to result in attainment of the standard.	
	Based on the readily available information, the weight of evidence indicates that there is sufficient justification in favor of placing this water segment-pollutant combination in the Water Quality Limited Segments Being Addressed portion of the section 303(d) list.	
SWRCB Staff Recommendation:	After review of the available information for this recommendation, SWRCB staff concludes that the water body pollutant combination should be placed in the Water Quality Limited Segments Being Addressed category of the section 303(d) list because a TMDL has been approved.	
Lines of Evidence:		
Line of Evidence	Remedial Program in Place	
	Remedial Program in Place	
Beneficial Use	WA - Warm Freshwater Habitat	
Data Used to Assess Wate Quality:	A TMDL and implementation plan has been approved for this water segment-pollutant combination. The San Joaquin River Diazinon and Chlorpyrifos TMDL was approved by RWQCB in 2005 and subsequently approved by USEPA.	

Water Segment:	San Joaquin River (Stanislaus River to Delta Boundary)	
Pollutant:	Diazinon	
Decision:	List in Being Addressed Category	
Weight of Evidence:	This pollutant is being considered for listing under section 2.2 of the Listing Policy. Under this section of the Policy, a minimum of one line of evidence is needed to assess listing status.	
	One line of evidence is available in the administrative record to assess this pollutant. A TMDL has been developed and approved by USEPA and an approved implementation plan is expected to result in attainment of the standard.	
	Based on the readily available information, the weight of evidence indicates that there is sufficient justification in favor of placing this water segment-pollutant combination in the Water Quality Limited Segments Being Addressed portion of the section 303(d) list.	
SWRCB Staff Recommendation:	After review of the available information for this recommendation, SWRCB staff concludes that the water body pollutant combination should be placed in the Water Quality Limited Segments Being Addressed category of the section 303(d) list because a TMDL has been approved.	
Lines of Evidence:		
Line of Evidence	Demodial Program in Place	
	Remedial Program in Place	
Beneficial Use	WA - Warm Freshwater Habitat	
Data Used to Assess Wate Quality:	A TMDL and implementation plan has been approved for this water segment-pollutant combination. The San Joaquin River Diazinon and Chlorpyrifos TMDL was approved by RWQCB in 2005 and subsequently approved by USEPA.	

Water Segment:	San Joaquin River (Stanislaus River to Delta Boundary)	
Pollutant:	Selenium	
Decision:	List in Being Addressed Category	
Weight of Evidence:	This pollutant is being considered for listing under section 2.2 of the Listing Policy. Under this section of the Policy, a minimum of one line of evidence is needed to assess listing status.	
	One line of evidence is available in the administrative record to assess this pollutant. Based on the applicable factor, a TMDL has been developed and approved by USEPA and an approved implementation plan is expected to result in attainment of the standard.	
	Based on the readily available data and information, the weight of evidence indicates that there is sufficient justification in favor of placing this water segment-pollutant combination in the Water Quality Limited Segments Being Addressed portion of the section 303(d) list.	
SWRCB Staff Recommendation:	After review of the available data and information for this recommendation, SWRCB staff conclude that the water body should be placed in the Water Quality Limited Segments Being Addressed category of the section 303(d) list because a TMDL has been approved by USEPA and an implementation plan has been approved.	
Lines of Evidence:		
Line of Evidence	Remedial Program in Place	
Beneficial Use	WA - Warm Freshwater Habitat	
Data Used to Assess Wate Quality:	er The Lower San Joaquin River selenium TMDL was approved by USEPA on Feb-March 2002 (USEPA, 2002c).	

Water Segment:	San Joaquin River (Tuolumne River to Stanislaus River)	
Pollutant:	Chlorpyrifos	
Decision:	List in Being Addressed Category	
Weight of Evidence:	This pollutant is being considered for listing under section 2.2 of the Listing Policy. Under this section of the Policy, a minimum of one line of evidence is needed to assess listing status.	
	One line of evidence is available in the administrative record to assess this pollutant. A TMDL has been developed and approved by USEPA and an approved implementation plan is expected to result in attainment of the standard.	
	Based on the readily available information, the weight of evidence indicates that there is sufficient justification in favor of placing this water segment-pollutant combination in the Water Quality Limited Segments Being Addressed portion of the section 303(d) list.	
SWRCB Staff Recommendation:	After review of the available information for this recommendation, SWRCB staff concludes that the water body pollutant combination should be placed in the Water Quality Limited Segments Being Addressed category of the section 303(d) list because a TMDL has been approved.	
Lines of Evidence:		
Line of Evidence	Remedial Program in Place	
	C C	
Beneficial Use	AG - Agricultural Supply	
Data Used to Assess Wate Quality:	A TMDL and implementation plan has been approved for this water segment-pollutant combination. The San Joaquin River Diazinon and Chlorpyrifos TMDL was approved by RWQCB in 2005 and subsequently approved by USEPA.	

Water Segment:	San Joaquin River (Tuolumne River to Stanislaus River)	
Pollutant:	Diazinon	
Decision:	List	in Being Addressed Category
Weight of Evidence:	Polic	pollutant is being considered for listing under section 2.2 of the Listing cy. Under this section of the Policy, a minimum of one line of evidence is ded to assess listing status.
	pollu appr	line of evidence is available in the administrative record to assess this utant. A TMDL has been developed and approved by USEPA and an roved implementation plan is expected to result in attainment of the dard.
	that pollu	ed on the readily available information, the weight of evidence indicates there is sufficient justification in favor of placing this water segment- itant combination in the Water Quality Limited Segments Being ressed portion of the section 303(d) list.
SWRCB Staff Recommendation:	staff the \	r review of the available information for this recommendation, SWRCB concludes that the water body pollutant combination should be placed in Water Quality Limited Segments Being Addressed category of the section (d) list because a TMDL has been approved.
Lines of Evidence:		
Line of Evidence		Remedial Program in Place
Beneficial Use		AG - Agricultural Supply
Data Used to Assess Wate Quality:	ər	A TMDL and implementation plan has been approved for this water segment-pollutant combination. The San Joaquin River Diazinon and Chlorpyrifos TMDL was approved by RWQCB in 2005 and subsequently approved by USEPA.

Water Segment:	San Joaquin River (Tuolumne River to Stanislaus River)	
Pollutant:	Selenium	
Decision:	List in Being Addressed Category	
Weight of Evidence:	This pollutant is being considered for listing under section 2.2 of the Listing Policy. Under this section of the Policy, a minimum of one line of evidence is needed to assess listing status.	
	One line of evidence is available in the administrative record to assess this pollutant. Based on the applicable factor, a TMDL has been developed and approved by USEPA and an approved implementation plan is expected to result in attainment of the standard.	
	Based on the readily available data and information, the weight of evidence indicates that there is sufficient justification in favor of placing this water segment-pollutant combination in the Water Quality Limited Segments Being Addressed portion of the section 303(d) list.	
SWRCB Staff Recommendation:	After review of the available data and information for this recommendation, SWRCB staff conclude that the water body should be placed in the Water Quality Limited Segments Being Addressed category of the section 303(d) list because a TMDL has been approved by USEPA and an implementation plan has been approved.	
Lines of Evidence:		
Line of Evidence	Remedial Program in Place	
Beneficial Use	WA - Warm Freshwater Habitat	
Data Used to Assess Wate Quality:	The Lower San Joaquin River selenium TMDL was approved by USEPA in Feb-March 2002 (USEPA, 2002c).	


Water Segment:	Smith Canal	
Pollutant:	Organophosphorus Pesticides	
Decision:	List in Being Addressed Category	
Weight of Evidence:	This pollutant is being considered for listing under section 2.2 of the Listing Policy. Under this section of the Policy, a minimum of one line of evidence is needed to assess listing status.	
	One line of evidence is available in the administrative record to assess this pollutant. A TMDL has been developed and approved by USEPA and an approved implementation plan is expected to result in attainment of the standard.	
	Based on the readily available information, the weight of evidence indicates that there is sufficient justification in favor of placing this water segment- pollutant combination in the Water Quality Limited Segments Being Addressed portion of the section 303(d) list.	
SWRCB Staff Recommendation:	After review of the available information for this recommendation, SWRCB staff conclude that the water body pollutant combination should be placed in the Water Quality Limited Segments Being Addressed category of the section 303(d) list because a TMDL has been approved.	
Lines of Evidence:		
Line of Evidence	Remedial Program in Place	
	-	
Beneficial Use	WA - Warm Freshwater Habitat	
Data Used to Assess Wat Quality:	er A TMDL and implementation plan has been approved for this water segment-pollutant combination. The Delta Diazinon and Chlorpyrifos TMDL was approved by the RWQCB on 2006 and subsequently approved by USEPA.	

Water Segment:	Strong Ranch Slough	
Pollutant:	Chlorpyrifos	
Decision:	List in Being Addressed Category	
Weight of Evidence:	This pollutant is being considered for listing under section 2.2 of the Listing Policy. Under this section of the Policy, a minimum of one line of evidence is needed to assess listing status.	
	One line of evidence is available in the administrative record to assess this pollutant. Based on the applicable factor, a TMDL has been developed and approved by USEPA and an approved implementation plan is expected to result in attainment of the standard.	
	Based on the readily available data and information, the weight of evidence indicates that there is sufficient justification in favor of placing this water segment-pollutant combination in the Water Quality Limited Segments Being Addressed portion of the section 303(d) list.	
SWRCB Staff Recommendation:	After review of the available data and information for this recommendation, SWRCB staff conclude that the water body should be placed in the Water Quality Limited Segments Being Addressed category of the section 303(d) list because a TMDL has been approved by USEPA and an implementation plan has been approved.	
Lines of Evidence:		
Line of Evidence	Remedial Program in Place	
Beneficial Use	WA - Warm Freshwater Habitat	
Data Used to Assess Wat Quality:	er The Sacramento Area Urban Creeks TMDLs have been approved by the RWQCB on 2004 and subsequently approved by USEPA.	

Water Segment:	Strong Ranch Slough	
-	Diazinon	
Pollutant:	Diazinon	
Decision:	List in Being Addressed Category	
Weight of Evidence:	This pollutant is being considered for listing under section 2.2 of the Listing Policy. Under this section of the Policy, a minimum of one line of evidence is needed to assess listing status.	
	One line of evidence is available in the administrative record to assess this pollutant. Based on the applicable factor, a TMDL has been developed and approved by USEPA and an approved implementation plan is expected to result in attainment of the standard.	
	Based on the readily available data and information, the weight of evidence indicates that there is sufficient justification in favor of placing this water segment-pollutant combination in the Water Quality Limited Segments Being Addressed portion of the section 303(d) list.	
SWRCB Staff Recommendation:	After review of the available data and information for this recommendation, SWRCB staff conclude that the water body should be placed in the Water Quality Limited Segments Being Addressed category of the section 303(d) list because a TMDL has been approved by USEPA and an implementation plan has been approved.	
Lines of Evidence:		
Line of Evidence	Demodial Dragger in Diago	
Line of Evidence	Remedial Program in Place	
Beneficial Use	WA - Warm Freshwater Habitat	
Data Used to Assess Wat Quality:	The Sacramento Area Urban Creeks TMDLs have been approved by the RWQCB on 2004 and subsequently approved by USEPA.	

Water Segment:	Sulphur Creek (Colusa County)	
Pollutant:	Mercury	
Decision:	List in Being Addressed Category	
Weight of Evidence:	This pollutant is being considered for listing under section 2.2 of the Listing Policy. Under this section of the Policy, a minimum of one line of evidence is needed to assess listing status.	
	One line of evidence is available in the administrative record to assess this pollutant. A TMDL has been developed and approved by USEPA and an approved implementation plan is expected to result in attainment of the standard.	
	Based on the readily available information, the weight of evidence indicates that there is sufficient justification in favor of placing this water segment-pollutant combination in the Water Quality Limited Segments Being Addressed portion of the section 303(d) list.	
SWRCB Staff Recommendation:	After review of the available information for this recommendation, SWRCB staff conclude that the water body pollutant combination should be placed in the Water Quality Limited Segments Being Addressed category of the section 303(d) list because a TMDL has been approved.	
Lines of Evidence:		
Line of Evidence	Remedial Program in Place	
Beneficial Use	WA - Warm Freshwater Habitat	
Data Used to Assess Wat Quality:		

# Central Valley Region (5)



# Recommendations to remove waters and pollutants from the section 303(d) List

Water Segment:	Feather River, Lower (Lake Oroville Dam to Confluence with Sacramento River)
Pollutant:	Diazinon
Decision:	Delist
Weight of Evidence:	This water body pollutant combination is being considered for removal from the section 303(d) list under section 4.1 of the Listing Policy. Three lines of evidence are available in the administrative record to assess this pollutant.
	Based on the readily available data and information, the weight of evidence indicates that there is sufficient justification in favor of removing this water segment-pollutant combination from the section 303(d) list in the Water Quality Limited Segments category.
	<ul> <li>This conclusion is based on the staff findings that:</li> <li>1. The CDFG Hazard Assessment Criteria used complies with the requirements of section 6.1.3 of the Policy.</li> <li>2. The data used satisfies the data quality requirements of section 6.1.4 of the price.</li> </ul>
	<ul> <li>Policy.</li> <li>3. The data used satisfies the data quantity requirements of section 6.1.5 of the Policy.</li> <li>4. Thirteen of 218 samples taken over a period from 1994 through 2003 exceeded the CDFG acute criteria and 3 out of 129 exceeded the chronic criteria. These combined exceedances do not exceed the allowable frequency of table 4.1 of the Listing Policy. Additionally, a remedial program is in place; a TMDL and implementation plan has been approved for this water segment-pollutant combination.</li> <li>5. Pursuant to section 4.11 of the Listing Policy, no additional data and information are available indicating that standards are met.</li> </ul>
SWRCB Staff Recommendation:	After review of the available data and information, SWRCB staff concludes that the water body-pollutant combination should be removed from the section 303(d) list because applicable water quality standards for the pollutant are not exceeded.
Lines of Evidence:	
Line of Evidence	Pollutant-Water
Beneficial Use	AG - Agricultural Supply, CO - Cold Freshwater Habitat, IN - Industrial Service Supply, MI - Fish Migration, NA - Navigation, R1 - Water Contact Recreation, R2 - Non-Contact Recreation, SP - Fish Spawning, WA - Warm Freshwater Habitat, WI - Wildlife Habitat
Non-Numeric Objective:	No individual pesticide or combination of pesticides shall be present in

	concentrations that adversely affect beneficial uses. Discharges shall not result in pesticide concentrations in bottom sediments or aquatic life that adversely affect beneficial uses. Total identifiable persistent chlorinated hydrocarbon pesticides shall not be present in the water column at concentrations detectable within the accuracy of analytical methods approved by the Environmental Protection Agency or the executive Officer. Waters designated for use as domestic or municipal supply (MUN) shall not contain concentrations of pesticides in excess of the Maximum Contaminant Levels set forth in California Code of Regulations, Title 22, Division 4, Chapter 15. Pesticide concentrations shall not exceed those allowable by applicable antidegradation policies (see State Water Board Resolution No. 68-16
	and 40 CFR section 131.12). Pesticide concentrations shall not exceed the lowest levels technically and economically achievable. A trend in declining water quality has not been established per the Policy in section 3.1.10.
Evaluation Guideline:	CDFG Hazard Assessment Criteria 0.16 ug/L 1-hour average (Siepman & Finlayson, 2000; Finlayson, 2004).
Data Used to Assess Water Quality:	There were 30 samples, which were considered to be of questionable quality and therefore were not used in the assessment of this water body for this pollutant. Of the remaining 218 samples, 13 were in exceedance of the acute criteria and 3 out of 120 samples exceeded the chronic criteria (Dileanis et al., 2002; Dileanis, 2003a; Dileanis, 2003b; Dileanis, 2003c; Larsen et al., 1998; Holmes et al., 2000; Foe & Sheipline, 1993; Larry Walker Associates, 2002).
Spatial Representation:	In 1994, 2000-01, samples were collected along the Feather River at Yuba City and Nicolaus. In 2001 Star Bend was also sampled. Samples were collected on the Feather River near Gridley and Verona in 2003.
Temporal Representation:	Two thousand samples were collected in late January/early February. Samples were collected in late January, February and early March 2002. Samples were also collected near Verona in 2003.
Line of Evidence	Pollutant-Water
Beneficial Use	AG - Agricultural Supply, CO - Cold Freshwater Habitat, IN - Industrial Service Supply, MI - Fish Migration, NA - Navigation, R1 - Water Contact Recreation, R2 - Non-Contact Recreation, SP - Fish Spawning, WA - Warm Freshwater Habitat, WI - Wildlife Habitat
Information Used to Assess Water Quality:	Immediately after collection, sample bottles were placed on ice and delivered to CDFA Center for Analytical Chemistry in Sacramento. Samples were usually delivered on the same day and no later than 48 hours after collection.
Non-Numeric Objective:	No individual pesticide or combination of pesticides shall be present in concentrations that adversely affect beneficial uses. Discharges shall not result in pesticide concentrations in bottom sediments or aquatic life that adversely affect beneficial uses. Total identifiable persistent chlorinated hydrocarbon pesticides shall not be present in the water column at concentrations detectable within the accuracy of analytical methods approved by the Environmental Protection Agency or the executive Officer. Pesticide concentrations shall not exceed the lowest levels

	technically and economically achievable. Waters designated for use as domestic or municipal supply (MUN) shall not contain concentrations of pesticides in excess of the Maximum Contaminant Levels set forth in California Code of Regulations, Title 22, Division 4, Chapter 15.
	Pesticide concentrations shall not exceed those allowable by applicable antidegradation policies (see State Water Board Resolution No. 68-16 and 40 CFR section 131.12). Pesticide concentrations shall not exceed the lowest levels technically and economically achievable. A trend in declining water quality has not been established per the Policy in section 3.1.10.
Evaluation Guideline:	CDFG Hazard Assessment Criteria: 0.16 ug/L 1-hour average, 0.10 ug/L 4-day chronic average (Siepman & Finlayson, 2000; Finlayson, 2004).
Data Used to Assess Water Quality:	Fifteen samples were taken; none exceeded the acute CDFG criteria. None of nine samples exceeded the chronic criteria.
Spatial Representation:	Seven sites were monitored in the Sacramento River Basin (Feather River near Nicolaus/Verona). Isokinetic, depth integrated water samples were collected at 6-10 equally spaced points across the channel width with a USGS D-77 sampler using the equal-width-increment method (EWI). Samples were collected from a boat. The PTFE bottles were used to minimize loss of pesticide due to sorption to container walls.
Temporal Representation:	Sampling frequency for each storm event was one sample/day was taken for 7 days. Two storm events were sampled for the 2004 TMDL project in the Sacramento River Basin. The first storm event (Storm 1) was the period 28 January to 6 February 2004. The second storm event (Storm 2) was the period 15-23 February, 2004. For storm 1 sampling was conducted from 28 January to 3 February. For storm 2 the sampling period began on 16 February and extended until 22 February. On 2 and 3 February, a single grab sample was collected from the bank. The Feather River was sampled on 22 February; these samples were collected with a D77 using the EWI method (Calanchini, 2004).
Line of Evidence	Remedial Program in Place
Beneficial Use	AG - Agricultural Supply, CO - Cold Freshwater Habitat, IN - Industrial Service Supply, MI - Fish Migration, NA - Navigation, R1 - Water Contact Recreation, R2 - Non-Contact Recreation, SP - Fish Spawning, WA - Warm Freshwater Habitat, WI - Wildlife Habitat
Information Used to Assess Water Quality:	A TMDL and implementation plan has been approved for this water segment-pollutant combination. The Sacramento and Feather River Diazinon TMDL was approved by RWQCB on October 16, 2003 and subsequently approved by USEPA on August 11, 2004.

Water Segment:	Harding Drain (Turlock Irrigation District Lateral #5)
Pollutant:	Ammonia
Decision:	Delist
Weight of Evidence:	This pollutant is being considered for removal from the section 303(d) list under section 4.1 of the Listing Policy. Under section 4.1 a single line of evidence is necessary to assess listing status.
	Two lines of evidence are available in the administrative record to assess this pollutant. Not enough samples exceeded the water quality objectives.
	Based on the readily available data and information, the weight of evidence indicates that there is sufficient justification in favor of removing this water segment-pollutant combination from the section 303(d) list.
	<ul><li>This conclusion is based on the staff findings that:</li><li>1. The data used satisfies the data quality requirements of section 6.1.4 of the Policy.</li><li>2. The data used satisfies the data quantity requirements of section 6.1.5 of</li></ul>
	<ul> <li>the Policy.</li> <li>4. Two of 115 samples exceeded the 30-day CCC, 3 of 327 samples exceeded the 4-day average CCC and none of 327 samples exceeded the 1-hour average CMC and this does not exceed the allowable frequency listed in Table 4.1 of the Listing Policy.</li> <li>5. Pursuant to section 4.11 of the Listing Policy, no additional data and information are available indicating that standards are met.</li> </ul>
SWRCB Staff Recommendation:	After review of the available data and information, SWRCB staff concludes that the water body-pollutant combination should be removed from the section 303(d) list because applicable water quality standards for the pollutant are not exceeded.

#### Lines of Evidence:

Numeric Line of Evidence	Pollutant-Water
Beneficial Use:	AG - Agricultural Supply, CO - Cold Freshwater Habitat, MI - Fish Migration, PR - Industrial Process Supply, R1 - Water Contact Recreation, R2 - Non-Contact Recreation, SP - Fish Spawning, WA - Warm Freshwater Habitat, WI - Wildlife Habitat
Matrix:	Water
Water Quality Objective/ Water Quality Criterion:	The Basin Plan narrative water quality objective for toxicity states that all waters shall be maintained free of toxic substances in concentrations that produce detrimental physiological responses in human, plant, animal, or aquatic life.
Evaluation Guideline:	USEPA 1999 Update of Ambient Water Quality Criteria for Ammonia.
Data Used to Assess Water Quality:	Two of 115 samples exceeded the thirty-day CCC (chronic criterion). Three of 327 samples exceed the four-day CCC. None of 327 samples exceed the one-hour average CMC (acute criterion) (Turlock Irrigation District, 2006).
Spatial Representation:	Samples were collected at 3 sites: CMD32Hodges, HD1, and HD2.
Temporal Representation:	Samples were collected from September 2001 to August 2004.
Data Quality Assessment:	Turlock Irrigation District Sampling and Analysis Plan.
Line of Evidence	Testimonial Evidence
Beneficial Use	AG - Agricultural Supply, CO - Cold Freshwater Habitat, MI - Fish Migration, PR - Industrial Process Supply, R1 - Water Contact Recreation, R2 - Non-Contact Recreation, SP - Fish Spawning, WA - Warm Freshwater Habitat, WI - Wildlife Habitat
Data Used to Assess Water Quality:	Letter submitted on behalf of Turlock Irrigation District requesting Harding Drain to be delisted for ammonia due to a UAA that was completed.

Water Segment:	Harding Drain (Turlock Irrigation District Lateral #5)
Pollutant:	Diazinon
Decision:	Delist
Weight of Evidence:	This pollutant is being considered for delisting under sections 4.6 and 4.9 of the Listing Policy. Under section 4.6, a single line of evidence is necessary to assess listing status while under section 4.9, a minimum of two lines of evidence are needed to assess listing status.
	Two lines of evidence are available in the administrative record to assess this pollutant. Based on the readily available data, the weight of evidence indicates that there is sufficient justification in favor of removing this water segment-pollutant combination from the section 303(d) list.
	This conclusion is based on the staff findings that: . 1.The data used satisfies the data quality requirements of section 6.1.4 of the Policy. 2.The data used satisfies the data quantity requirements of section 6.1.5 of
	<ul><li>the Policy.</li><li>4. Sixteen out of 405 samples exceeded the Water Quality Criteria for diazinon, and these do not exceed the allowable frequency listed in Table 4.1 of the Listing Policy.</li></ul>
	5. Pursuant to section 4.11 of the Listing Policy, no additional data and information are available indicating that standards are not met.
	After review of the available data and information, SWRCB staff concludes that the water body-pollutant combination should be removed from the section 303(d) list.
SWRCB Staff Recommendation:	After review of the available data and information, SWRCB staff concludes that the water body-pollutant combination should be removed from on the section 303(d) list because applicable water quality standards are not exceeded and a pollutant does not contribute to or cause the problem.

#### Lines of Evidence:

Numeric Line of Evidence	Pollutant-Water
Beneficial Use:	AG - Agricultural Supply, CO - Cold Freshwater Habitat, MI - Fish Migration, PR - Industrial Process Supply, R1 - Water Contact Recreation, R2 - Non-Contact Recreation, SP - Fish Spawning, WA - Warm Freshwater Habitat, WI - Wildlife Habitat
Matrix:	Water
Water Quality Objective/ Water Quality Criterion:	The narrative pesticide objectives state, in part: -No individual pesticides or combination of pesticides shall be present in concentrations that adversely affect beneficial uses, -Discharges shall not result in pesticide concentrations in bottom sediments or aquatic life that adversely affect beneficial uses, -Pesticide concentrations shall not exceed those allowable by applicable antidegredation policies, and waters shall be maintained free of toxic substances in concentrations that produce detrimental physiological responses in human, plant, animal, or aquatic life.
Evaluation Guideline:	CDFG Water Quality Criteria for Diazinon and Chlorpyrifos, CCC 0.10ug/L.
Data Used to Assess Water Quality:	Sixteen out of 405 samples exceeded guidelines.
Spatial Representation:	Samples were collected at 3 sites: CMD32 Hodges, HD1, and HD2.
Temporal Representation:	Samples were collected from 9/12/2001-8/24/2004.
Data Quality Assessment:	Turlock Irrigation District Sampling and Analysis Plan.
Line of Evidence	Testimonial Evidence
Beneficial Use	AG - Agricultural Supply, CO - Cold Freshwater Habitat, MI - Fish Migration, PR - Industrial Process Supply, R1 - Water Contact Recreation, R2 - Non-Contact Recreation, SP - Fish Spawning, WA - Warm Freshwater Habitat, WI - Wildlife Habitat
Data Used to Assess Water Quality:	Letter submitted on behalf of Turlock Irrigation District requesting Harding Drain to be delisted for diazinon due to a UAA that was completed.

3(d) list line of ace are evidence is water Vater 6.1.4 of the
line of ice are evidence is water Vater
line of ice are evidence is water Vater
line of ice are evidence is water Vater
is water Vater
614 of the
on 6.1.5 of
d this does Ig Policy. I and
oncludes In the section Itant are not
at
at
present in ttom , y applicable technically

Evaluation Guideline:	The Basin Plan narrative water quality objective for toxicity states that all waters shall be maintained free of toxic substances in concentrations that produce detrimental physiological responses in human, plant, animal, or aquatic life. CDFG Hazard Assessment Criteria 0.16 ug/L 1-hour average (Siepman & Finlayson, 2000; Finlayson, 2004).
Data Used to Assess Water Quality:	Out of 28 samples, none were in exceedance (Spector et al., 2004).
Spatial Representation:	The two monitoring sites that were monitored in 2003 are Morrison Creek near Sunrise Boulevard and Morrison Creek at Franklin Boulevard. In 2001, Morrison Creek was monitored by Regional Board staff at three sites - at Sunrise Boulevard, at Hedge Road, and at Franklin Boulevard. Samples were collected beneath the water surface as near as possible to the center of the stream when water levels were low or when access was only possible from the bank. Otherwise, three to four grab samples were collected as one integrated grab sample.
Temporal Representation:	Storm events were sampled during the orchard dormant spray season months of January and February 2001 and 2002, and January through April 2003, to determine pesticide concentrations in rain and creeks during and after the orchard dormant spray season.
Data Quality Assessment:	During each monitoring season, additional samples were collected for quality assurance/quality control (QA/QC) purposes. Four types of quality assurance samples were collected to confirm the integrity of analytical results reported in this three-year monitoring study. The QA/QC samples included sample duplicates, equipment blanks, matrix spikes, and matrix spike duplicates. The procedures used for collecting the QA/QC samples are based on the San Joaquin River TMDL Quality Assurance Project Plan. During this 2001-2003 study, approximately 15-25 percent of the samples collected were either equipment blanks, sample duplicates, or matrix spikes and matrix spike duplicates.
Line of Evidence	Remedial Program in Place
Beneficial Use	CO - Cold Freshwater Habitat, WA - Warm Freshwater Habitat
Data Used to Assess Water Quality:	The diazinon and chlorpyrifos TMDL has been approved by USEPA on Oct-Nov 2004 (USEPA, 2004d).

Water Segment:	Sacramento River (Knights Landing to the Delta)
Pollutant:	Diazinon
Decision:	Delist
Weight of Evidence:	This pollutant is being considered for removal from the section 303(d) list under section 4.1 of the Listing Policy. Under section 4.1 a single line of evidence is necessary to assess listing status. Three lines of evidence are available in the administrative record to assess this pollutant.
	Based on the readily available data and information, the weight of evidence indicates that there is sufficient justification in favor of removing this water segment-pollutant combination from the Water Quality Limited Segments portion of the section 303(d) list.
	This conclusion is based on the staff findings that: 1. The data used satisfies the data quality requirements of section 6.1.4 of the Policy.
	<ol> <li>The data used satisfies the data quantity requirements of section 6.1.5 of the Policy.</li> </ol>
	<ol> <li>Out of 1,075 samples, 12 samples exceeded the acute criteria and additional 14 samples exceeded the chronic criteria. This does not exceed the allowable frequency of table 4.1 of the Listing Policy.</li> <li>Pursuant to section 4.11 of the Listing Policy, no additional data and information are available indicating that standards are not met.</li> </ol>
SWRCB Staff Recommendation:	After review of the available data and information, SWRCB staff concludes that the water body-pollutant combination should be removed from the section 303(d) list because applicable water quality standards for the pollutant are not exceeded.
Lines of Evidence:	
Numeric Line of Evidence	e Pollutant-Water
Beneficial Use:	CO - Cold Freshwater Habitat, WA - Warm Freshwater Habitat
Matrix:	Water
Water Quality Objective/ Water Quality Criterion:	Pesticide concentrations shall not exceed those allowable by applicable antidegradation policies (see State Water Resources Control Board Resolution No. 68-16 and 40 C.F.R. Section 131.12).
	No individual pesticide or combination of pesticides shall be present in concentrations that adversely affect beneficial uses. Discharges shall not result in pesticide concentrations in bottom sediments or aquatic life that adversely affect beneficial uses.
Evaluation Guideline:	CDFG Hazard Assessment Criteria 0.16 ug/L 1-hour average (acute),

	0.10 ug/L 4-day (chronic) average (Siepman & Finlayson, 2000; Finlayson, 2004).
Data Used to Assess Water Quality:	Thirty-four samples were taken; 1 sample exceeded both the acute and chronic CDFG criteria.
Spatial Representation:	Monitoring sites included the Sacramento River at Tower Bridge and Sacramento River at Veterans Bridge. Sampling frequency for each storm event was one sample/day was taken for 7 days. At the Tower Bridge site two additional days of sampling were performed during the first storm event because ELISA (Enzyme-Linked Immunosorbent Assay) tests indicated a continuing presence of diazinon in the water. These two samples (5 and 6 February) were collected using a 3L PTFE bottle lowered by line from three equally spaced points across the channel width. On 2 and 3 February, for sampling at Veterans Bridge a single grab sample was collected from the bank at each site. Isokinetic, depth integrated water samples were collected at 6-10 equally spaced points across the channel width with a USGS D-77 sampler using the equal- width-increment method (EWI). Samples were collected from a boat at three sites (Sacramento River at Veterans Bridge, Feather River near Nicolaus/Verona and Sacramento Slough) and from a bridge at one site (Sacramento River at Tower Bridge).
Temporal Representation:	Two storm events were sampled for the 2004 TMDL project in the Sacramento River Basin. The first storm event (Storm 1) was the period, 28 January to 6 February, 2004. The second storm event (Storm 2) was the period 15-23 February, 2004. For storm 1 sampling was conducted from 28 January to 3 February at most sites, and as late as 6 February at the Tower Bridge at Sacramento site. For storm 2 the sampling period began on 16 February and extended until 22 February at most sites, and through 23 February at the Sacramento River at Veterans Bridge and Sacramento River at Tower Bridge sites.
Data Quality Assessment:	Sample quality control was measured through collection of sequential duplicates (n=8), blanks (n=5) and matrix spikes (n=5). The relative percent difference (RPD) between environmental and duplicate sample concentrations of chlorpyrifos ranged from 0-104%. The RPDs between environmental and duplicate sample concentrations of diazinon ranged from 0-40%.
Numeric Line of Evidence	Pollutant-Water
Beneficial Use:	CO - Cold Freshwater Habitat, WA - Warm Freshwater Habitat
Matrix:	Water
Water Quality Objective/ Water Quality Criterion:	No individual pesticide or combination of pesticides shall be present in concentrations that adversely affect beneficial uses. Discharges shall not result in pesticide concentrations in bottom sediments or aquatic life that adversely affect beneficial uses.
Evaluation Guideline:	CDFG Hazard Assessment Criteria 0.16 ug/L 1-hour average (acute), 0.10 ug/L 4-day average (chronic) (Siepman & Finlayson, 2000; Finlayson, 2004).
Data Used to Assess Water Quality:	Out of 1,089 samples, 15 were considered to be of questionable quality and therefore were not used as part of this assessment. Of the remaining


	1,075 samples, there were 11 that exceeded the acute criteria and 14 additional samples exceeded the chronic criteria (Dileanis et al., 2002; Dileanis, 2003a; Dileanis 2003b; Dileanis 2003c; Domagalski, 2000; Gill, 2002; LWA, 1996; LWA, 2002a; LWA, 2002b; MacCoy et al., 1995; Nordmark et al., 1998a; Nordmark, 1998; Nordmark, 1999; Nordmark, 2000).
Spatial Representation:	Samples were collected at Alamar, Bryte, Freeport, Sacramento, River Mile 44, and Verona.
Temporal Representation:	Samples were taken from 1995 through 2001; samples at Sacramento began in 1992.
Line of Evidence	Remedial Program in Place
Beneficial Use	CO - Cold Freshwater Habitat, WA - Warm Freshwater Habitat
Information Used to Assess Water Quality:	A TMDL and implementation plan has been approved for this water segment-pollutant combination. The Sacramento and Feather River Diazinon TMDL was approved by RWQCB on October 16, 2003 and subsequently approved by USEPA on August 11, 2004.

Water Segment:	Sacramento Slough
Pollutant:	Diazinon
Decision:	Delist
Weight of Evidence:	This pollutant is being considered for removal from the section 303(d) list under section 4.1.of the Listing Policy. Under section 4.1 a single line of evidence is necessary to assess delisting status.
	One line of evidence is available in the administrative record to assess this pollutant.
	Based on the readily available data and information, the weight of evidence indicates that there is sufficient justification in favor of removing this water segment-pollutant combination from the section 303(d) list in the Water Quality Limited Segments category.
	<ul> <li>This conclusion is based on the staff findings that:</li> <li>1. The CDFG criteria used complies with the requirements of section 6.1.3 of the Policy.</li> <li>2. The data used satisfies the data quality requirements of section 6.1.4 of the Policy.</li> <li>3. The data used satisfies the data quantity requirements of section 6.1.5 of the Policy.</li> <li>4. None of the 109 samples exceeded the CDFG acute criteria and this does not exceed the allowable frequency listed in Table 4.1 of the Listing Policy.</li> <li>5. Pursuant to section 4.11 of the Listing Policy, no additional data and information are available indicating that standards are not met.</li> </ul>
SWRCB Staff Recommendation:	After review of the available data and information, SWRCB staff concludes that the water body-pollutant combination should be removed from the section 303(d) list because applicable water quality standards for the pollutant are not exceeded.
Lines of Evidence:	
Numeric Line of Eviden	ce Pollutant-Water
Beneficial Use:	CO - Cold Freshwater Habitat
Matrix:	Water
Water Quality Objective/ Water Quality Criterion:	No individual pesticide or combination of pesticides shall be present in concentrations that adversely affect beneficial uses. Discharges shall not result in pesticide concentrations in bottom sediments or aquatic life that adversely affect beneficial uses. Total identifiable persistent chlorinated hydrocarbon pesticides shall not be present in the water column at concentrations detectable within the accuracy of analytical methods.

concentrations detectable within the accuracy of analytical methods

	approved by the Environmental Protection Agency or the executive Officer.
Evaluation Guideline:	CDFG Hazard Assessment Criteria 0.16 ug/L 1-hour average, 0.10 ug/L 4-day average (chronic) (Siepman & Finlayson, 2000; Finlayson, 2004).
Data Used to Assess Water Quality:	None of the 109 samples exceeded the criteria for diazinon (Central Valley RWQCB, 2006).
Spatial Representation:	Samples were taken near Knights Landing, at Hwy 113, near Verona, at Karnak, and at sites identified as "Sac Slough".
Temporal Representation:	Samples were collected from 2000 thru 2005.

# Central Valley Region (5)



# Recommendations to change the area affected by pollutants on the section 303(d) List

Water Segment:	Delta Waterways (Stockton Ship Channel)
-	
Pollutant:	
Decision:	Accept Area Change
Weight of Evidence:	The data and information in the administrative record supports this change in estimated size affected.
SWRCB Staff Recommendation:	After review of the available data and information, SWRCB staff concludes that the estimated size affected should be changed as presented. There was an apparent overlap of affected area between the Stockton Ship Channel and the Stockton Port Turning Basin. The areas of the Shipping Channel impacted by Dioxin, Furan Compounds, Pathogens, and PCBs, included the Port Turning Basin; however, the USEPA identified these listings in 1998 under the Stockton Turning Basin. In order to consolidate listings for the same areas, all listings for Stockton Turning Basin are now under the Delta Waterways (Stockton Ship Channel).
Lines of Evidence:	
Line of Evidence	-N/A
Beneficial Use	MU - Municipal & Domestic
Information Used to Asse Water Quality:	Map changes are recommended to more accurately identify the water quality limited segment. There was an apparent overlap of affected area between the Stockton Ship Channel and the Stockton Port Turning Basin. The areas of the Shipping Channel impacted by Dioxin, Furan Compounds, Pathogens, and PCBs, included the Port Turning Basin; however, the USEPA identified these listings in 1998 under the Stockton Turning Basin. In order to consolidate listings for the same areas, all listings for Stockton Turning Basin are now under the Delta Waterways

Water Segment:	Delta Waterways (eastern portion)
Pollutant:	
Decision:	Accept Area Change
Weight of Evidence:	The data and information in the administrative record supports this change in estimated size affected.
SWRCB Staff Recommendation: Lines of Evidence:	After review of the available data and information, SWRCB staff concludes that the estimated size affected should be changed as presented. The Delta Waterways Western, and Eastern water body segments (portions) that are found on the Section 303(d) 2002 List were modified so as to produce five additional water body segments, which have resulted in a total of seven water body segments. The five additional Delta Waterways water body segments are identified as: Northern Portion, Northwestern Portion, Central Portion, Export and, Southern Portion. These segments are in addition to the Western, Stockton Ship Channel, and Eastern water body segments that still exist but have seen a change in their respective size as a result of the modification. Accordingly, the pollutant/stressors have been appropriately distributed throughout the respective water body segments.
Line of Evidence	-N/A
Beneficial Use	MU - Municipal & Domestic
Information Used to Asses Water Quality:	Map changes are recommended to more accurately identify the water quality limited segment. The Delta Waterways Western, and Eastern water body segments (portions) that are found on the Section 303(d) 2002 List were modified so as to produce five additional water body segments, which have resulted in a total of seven water body segments. The five additional Delta Waterways water body segments are identified as: Northern Portion, Northwestern Portion, Central Portion, Export and, Southern Portion. These segments are in addition to the Western, Stockton Ship Channel, and Eastern water body segments that still exist but have seen a change in their respective size as a result of the modification. Accordingly, the pollutant/stressors have been appropriately

Water Segment:	Delta Waterways (western portion)
Pollutant:	
Decision:	Accept Area Change
Weight of Evidence:	The data and information in the administrative record supports this change in estimated size affected.
SWRCB Staff Recommendation:	After review of the available data and information, SWRCB staff concludes that the estimated size affected should be changed as presented. The Delta Waterways Western, and Eastern water body segments (portions) that are found on the Section 303(d) 2002 List were modified so as to produce five additional water body segments, which have resulted in a total of seven water body segments. The five additional Delta Waterways water body segments are identified as: Northern Portion, Northwestern Portion, Central Portion, Export and, Southern Portion. These segments are in addition to the Western, Stockton Ship Channel, and Eastern water body segments that still exist but have seen a change in their respective size as a result of the modification. Accordingly, the pollutant/stressors have been appropriately distributed throughout the respective water body segments.
Lines of Evidence:	
Lines of Evidence:	-N/A
	-N/A MU - Municipal & Domestic

Water Segment:	Ingram Creek (from confluence with Hospital Creek to Hwy 33 crossing)
Pollutant:	
Decision:	Accept Area Change
Weight of Evidence:	Map changes are recommended to more accurately identify the water quality limited segment. The 2002 Listing of Ingram Creek/Hospital Creek (1 mile) was increased in size and to two listings with the first section from the San Joaquin River to Hospital Creek (2.1 miles) and the second section from Hospital Creek to Highway 33 crossing (2.8 miles).
SWRCB Staff Recommendation:	Map changes are recommended to more accurately identify the water quality limited segment.
Lines of Evidence:	
Line of Evidence	Narrative Description Data
Beneficial Use	AG - Agricultural Supply
Information Used to Asses Water Quality:	Map changes are recommended to more accurately identify the water quality limited segment. The 2002 Listing of Ingram Creek/Hospital Creek (1 mile) was increased in size and to two listings with the first section from the San Joaquin River to Hospital Creek (2.1 miles) and the second section from Hospital Creek to Highway 33 crossing (2.8 miles).

Water Segment:	Ingram Creek (from confluence with San Joaquin River to confluence with Hospital Creek)
Pollutant:	
Decision:	Accept Area Change
Weight of Evidence:	Map changes are recommended to more accurately identify the water quality limited segment. The 2002 Listing of Ingram Creek/Hospital Creek (1 mile) was increased in size and to two listings with the first section from the San Joaquin River to Hospital Creek (2.1 miles) and the second section from Hospital Creek to Highway 33 crossing (2.8 miles).
SWRCB Staff Recommendation:	Map changes are recommended to more accurately identify the water quality limited segment.
Lines of Evidence:	
Line of Evidence	Narrative Description Data
Beneficial Use	WA - Warm Freshwater Habitat
Information Used to Asses Water Quality:	Map changes are recommended to more accurately identify the water quality limited segment. The 2002 Listing of Ingram Creek/Hospital Creek (1 mile) was increased in size and to two listings with the first section from the San Joaquin River to Hospital Creek (2.1 miles) and the second section from Hospital Creek to Highway 33 crossing (2.8 miles).

Water Segment:	Marsh Creek (Dunn Creek to Marsh Creek Reservoir)
Pollutant:	Mercury
Decision:	Accept Area Change
Weight of Evidence:	The data and information in the administrative record supports this change in estimated size affected.
SWRCB Staff Recommendation:	After review of the available data and information, SWRCB staff concludes that the estimated size affected should be changed as presented.
Lines of Evidence:	
Line of Evidence	-N/A
Beneficial Use	CM - Commercial and Sport Fishing (CA)
Data Used to Assess Wate Quality:	er Mercury had been mistakenly listed under the segment of Marsh Creek (Marsh Creek Reservoir to San Joaquin River). It should have been listed originally under this water body segment.

Water Segment:	Marsh Creek (Marsh Creek Reservoir to San Joaquin River)
Pollutant:	Metals
Decision:	Accept Area Change
Weight of Evidence:	The data and information in the administrative record supports this change in estimated size affected.
SWRCB Staff Recommendation:	After review of the available data and information, SWRCB staff concludes that the estimated size affected should be changed as presented.
Lines of Evidence:	
Line of Evidence	-N/A
Beneficial Use	CM - Commercial and Sport Fishing (CA)
Information Used to Asses Water Quality:	Metals was mistakenly listed for this water body segment and has been moved to where it was originally intended to be listed, Marsh Creek (Dunn Creek to Marsh Creek Reservoir).

Water Segment:	Putah Creek (Solano Lake to Putah Creek Sinks)
Pollutant:	
Decision:	Accept Area Change
Weight of Evidence:	The data and information in the administrative record supports this change in identifying the water-body segment as well as the estimated size affected.
SWRCB Staff Recommendation:	Map changes are recommended to more accurately identify the water quality limited segment. The CVRWQCB 5 requested that the 2002 Listing of Putah Creek - Lower, be identified as Putah Creek - Solano Lake to Putah Creek Sinks. The estimated affected size was increased to 28 miles from 27 miles and the listing for Mercury is maintained.
Lines of Evidence:	
Line of Evidence	Narrative Description Data
Beneficial Use	AG - Agricultural Supply
Information Used to Asses Water Quality:	Map changes are recommended to more accurately identify the water quality limited segment. The CVRWQCB 5 requested that the 2002 Listing of Putah Creek - Lower, be identified as Putah Creek - Solano Lake to Putah Creek Sinks. The estimated affected size was increased to 28 miles from 27 miles and the listing for Mercury is maintained.


Water Segment:	San Joaquin River (Merced River to Tuolumne River)
Pollutant:	
Decision:	Accept Area Change
Weight of Evidence:	The data and information in the administrative record supports this change in estimated size affected.
SWRCB Staff Recommendation:	After review of the available data and information, SWRCB staff concludes that the estimated size affected should be changed as presented.
Lines of Evidence:	
Line of Evidence	-N/A
Beneficial Use	MU - Municipal & Domestic
Data Used to Assess Wat Quality:	The CVRWQCB 5 requested that the affected size and segmentation of the San Joaquin River be updated to more accurately identify the water quality limited segment. As a result the entire water body segment from: Mendota Pool to Bear Creek is now 88 miles (vs. 67 miles); Merced River to Delta boundary has gone from 43 miles to 40.4 miles and divided into the three segments of Merced River to Tuolumne River (29 miles), Tuolumne River to Stanislaus River (8.4 miles) and, Stanislaus River to the Delta Boundary (3 miles).

Water Segment:	San Joaquin River (Stanislaus River to Delta Boundary)
Pollutant:	
Decision:	Accept Area Change
Weight of Evidence:	The data and information in the administrative record supports this change in estimated size affected.
SWRCB Staff Recommendation:	After review of the available data and information, SWRCB staff concludes that the estimated size affected should be changed as presented.
Lines of Evidence:	
Line of Evidence	-N/A
Beneficial Use	WA - Warm Freshwater Habitat
Data Used to Assess Wat Quality:	er The CVRWQCB 5 requested that the affected size and segmentation of the San Joaquin River be updated to more accurately identify the water quality limited segment. As a result the entire water body segment from: Mendota Pool to Bear Creek is now 88 miles (vs. 67 miles); Merced River to Delta boundary has gone from 43 miles to 40.4 miles and divided into the three segments of Merced River to Tuolumne River (29 miles), Tuolomne River to Stanislaus River (8.4 miles) and, Stanislaus River to Delta Boundary (3 miles).

Water Segment:	San Joaquin River (Tuolumne River to Stanislaus River)
Pollutant:	
Decision:	Accept Area Change
Weight of Evidence:	The data and information in the administrative record supports this change in estimated size affected.
SWRCB Staff Recommendation:	After review of the available data and information, SWRCB staff concludes that the estimated size affected should be changed as presented.
Lines of Evidence:	
Line of Evidence	-N/A
Beneficial Use	WA - Warm Freshwater Habitat
Data Used to Assess Wat Quality:	er The CVRWQCB 5 requested that the affected size and segmentation of the San Joaquin River be updated to more accurately identify the water quality limited segment. As a result the entire water body segment from: Mendota Pool to Bear Creek is now 88 miles (vs. 67 miles); Merced River to Delta boundary has gone from 43 miles to 40.4 miles and divided into the three segments of Merced River to Tuolumne River (29 miles), Tuolumne River to Stanislaus River (8.4 miles) and, Stanislaus River to Delta Boundary (3 miles).

Water Segment:	Stockton Deep Water Channel, Upper (Port Turning Basin)
Pollutant:	
Decision:	Accept Area Change
Weight of Evidence:	The data and information in the administrative record supports this change in estimated size affected.
SWRCB Staff Recommendation: Lines of Evidence:	After review of the available data and information, SWRCB staff concludes that the estimated size affected should be changed as presented. There was an apparent overlap of affected area between the Stockton Ship Channel and the Stockton Port Turning Basin. In order to consolidate listings for the same areas, all listings for Stockton Turning Basin are now under the Delta Waterways (Stockton Ship Channel).
Line of Evidence	Narrative Description Data
Beneficial Use	CM - Commercial and Sport Fishing (CA)
Information Used to Asses Water Quality:	After review of the available data and information, SWRCB staff concludes that the estimated size affected should be changed as presented. There was an apparent overlap of affected area between the Stockton Ship Channel and the Stockton Port Turning Basin. In order to consolidate listings for the same areas, all listings for Stockton Turning Basin are now under the Delta Waterways (Stockton Ship Channel).

# Central Valley Region (5)





# Fact Sheets Not Changed from September 2005 Version

# Central Valley Region (5)



# Recommendations to place waters and pollutants on the section 303(d) List

Water Segment:	Bear River (Amador Co, Lower Bear River Reservoir to Mokelumne River, N
Water Segment.	Fork)
Pollutant:	Copper
Decision:	List
Weight of Evidence:	This pollutant is being considered for placement on the section 303(d) list under sections 3.1 of the Listing Policy. Under section 3.1 a single line of evidence is necessary to assess listing status.
	Two lines of evidence are available in the administrative record to assess this pollutant. Based on section 3.1, nearly all of the measurements exceed the water quality criterion and the pollutant is likely to cause or contribute to the toxic effect.
	Based on the readily available data and information, the weight of evidence indicates that there is sufficient justification in favor of placing this water segment-pollutant combination on the section 303(d) list in the Water Quality Limited Segments category.
	<ul> <li>This conclusion is based on the staff findings that:</li> <li>1. The data used satisfies the data quality requirements of section 6.1.4 of the Policy.</li> <li>2. The data used satisfies the data quantity requirements of section 6.1.5 of the Policy.</li> <li>3. Sixty-seven of 69 samples exceeded the hardness based criteria from USEPA (CTR) for freshwater acute (CMC), and these exceed the allowable frequency listed in Table 3.1 of the Listing Policy.</li> <li>4. Pursuant to section 3.11 of the Listing Policy, no additional data and information are available indicating that standards are not met.</li> </ul>
SWRCB Staff Recommendation:	After review of the available data and information, SWRCB staff concludes that the water body-pollutant combination should be placed on the section 303(d) list because applicable water quality standards are exceeded and a pollutant contributes to or causes the problem.

#### Lines of Evidence:

Numeric Line of Evidence	Pollutant-Water
Beneficial Use:	CO - Cold Freshwater Habitat, WA - Warm Freshwater Habitat
Matrix:	Water
Water Quality Objective/ Water Quality Criterion:	Hardness-based criteria from USEPA (CTR) for freshwater acute (CMC).
Data Used to Assess Water Quality:	Sixty-seven of 69 samples exceeded the hardness-based CTR criterion for dissolved copper [Historical Water Quality Results for Analytical Laboratory Measurements PG&E Company Mokelumne River Project (FERC 137)] (PG&E, 2003b).
Spatial Representation:	Bear River below Lower Bear River Reservoir.
Temporal Representation:	Samples taken between 2000 and 2003.
Data Quality Assessment:	Well documented QA/QC including report on Certified Analytical Reports and chain of custody documentation.

Water Segment:	Carson Creek (from WWTP to Deer Creek)
Pollutant:	Manganese
Decision:	List
Weight of Evidence:	This pollutant is being considered for placement on the section 303(d) list under section 3.1 of the Listing Policy. Under section 3.1 a single line of evidence is necessary to assess listing status.
	One line of evidence is available in the administrative record to assess this pollutant. A majority of the samples exceed the chemical constituent water quality objective.
	Based on the readily available data and information, the weight of evidence indicates that there is sufficient justification in favor of placing this water segment-pollutant combination on the section 303(d) list in the Water Quality Limited Segments category.
	<ul> <li>This conclusion is based on the staff findings that:</li> <li>1. The data used satisfies the data quality requirements of section 6.1.4 of the Policy.</li> <li>2. The data used satisfies the data quantity requirements of section 6.1.5 of the Policy.</li> <li>3. Three of 4 samples exceeded the DHS Title 22 Secondary MCL criteria (0.05 mg/L) and this exceeds the allowable frequency listed in Table 3.1 of the Listing Policy.</li> <li>4. Pursuant to section 3.11 of the Listing Policy, no additional data and</li> </ul>
SWRCB Staff Recommendation:	information are available indicating that standards are not met. After review of the available data and information, SWRCB staff concludes that the water body-pollutant combination should be placed on the section 303(d) list because applicable water quality standards are exceeded and a pollutant contributes to or causes the problem.

Numeric Line of Evidence	Pollutant-Water
Beneficial Use:	MU - Municipal & Domestic
Matrix:	Water
Water Quality Objective/ Water Quality Criterion:	At a minimum, water designated for use as domestic or municipal supply (MUN) shall not contain concentrations of chemical constituents in excess of the maximum contaminant levels (MCLs) specified in the following provisions of Title 22 of the California Code of Regulations, which are incorporated by reference into this plan.
Evaluation Guideline:	DHS Title 22 Secondary MCL Human Health criterion.
Data Used to Assess Water Quality:	Three out of 4 samples exceed the manganese MCL based on an assumed hardness of 100 mg/L as CaCO3 (Central Valley RWQCB, 2003a).
Spatial Representation:	One station was sampled.
Temporal Representation:	Samples were collected from March 2001 through Feb. 2002.
Data Quality Assessment:	The effluent and receiving water monitoring study was initiated in March 2001, consistent with the QAPP prepared by RBI (RBI 2001) and submitted to and reviewed by the RWQCB permitting staff.

Water Segment:	Delta Waterways (northern portion)
Pollutant:	DDT
Decision:	List
Weight of Evidence:	This pollutant is being considered for placement on the section 303(d) list under section 3.5 of the Listing Policy. One line of evidence is available in the administrative record to assess this pollutant.
	Based on the readily available data and information, the weight of evidence indicates that there is sufficient justification in favor of placing this water segment-pollutant combination on the section 303(d) list in the Water Quality Limited Segments category.
	<ul> <li>This conclusion is based on the staff findings that:</li> <li>1. The data used satisfies the data quality requirements of section 6.1.4 of the Policy.</li> <li>2. The data used satisfies the data quantity requirements of section 6.1.5 of the Policy.</li> <li>3. Four of the 6 samples exceeded the OEHHA Screening Value and this exceeds the allowable frequency listed in Table 3.1 of the Listing Policy.</li> <li>4. Pursuant to section 3.11 of the Listing Policy, no additional data and information are available indicating that standards are not met.</li> </ul>
SWRCB Staff Recommendation:	After review of the available data and information, SWRCB staff concludes that the water body-pollutant combination should be placed on the section 303(d) list because applicable water quality standards are exceeded and a pollutant contributes to or causes the problem.

#### Lines of Evidence:

Numeric Line of Evidence	Pollutant-Tissue
Beneficial Use:	CM - Commercial and Sport Fishing (CA)
Matrix:	Tissue
Water Quality Objective/ Water Quality Criterion:	Central Valley RWQCB Basin Plan: All waters shall be maintained free of toxic substances in concentrations that are toxic to, or produce detrimental physiological responses in human, plant, animal, or aquatic life.
Evaluation Guideline:	OEHHA Screening Value of 100 ng/g for DDT (Brodberg & Pollock, 1999).
Data Used to Assess Water Quality:	Four out of 6 samples exceeded. A total of 3 filet composite samples of white catfish, one filet composite of smallmouth bass, and individual filet samples of channel catfish and largemouth bass were collected. White catfish were collected in 1992-93 and 1998. Channel catfish were collected in 1993. Largemouth bass were collected in 1998 and smallmouth bass in 2001. The guideline was exceeded in all catfish samples. Bass did not exceed the guideline (TSMP, 2002).
Spatial Representation:	One station near Hood located in the river stretch from Clarksburg to Courtland along the Sacramento/Yolo County line.
Temporal Representation:	Samples were collected annually 1992-93, 1998, 2001.
Data Quality Assessment:	Toxic Substances Monitoring Program 1992-93 Data Report.
	Environmental Chemistry Quality Assurance and Data Report for the Toxic Substances Monitoring Program, 1996-2000. Department of Fish and Game.
	Environmental Chemistry Quality Assurance and Data Report for the Toxic Substances Monitoring Program, 2001-2002. Department of Fish and Game.

Water Segment:	Delta Waterways (northern portion)
Pollutant:	Mercury
Decision:	List
Weight of Evidence:	This pollutant is being considered for placement on the section 303(d) list under section 3.5 of the Listing Policy. One line of evidence is available in the administrative record to assess this pollutant.
	Based on the readily available data and information, the weight of evidence indicates that there is sufficient justification in favor of placing this water segment-pollutant combination on the section 303(d) list in the Water Quality Limited Segments category.
	<ul> <li>This conclusion is based on the staff findings that:</li> <li>1. The data used satisfies the data quality requirements of section 6.1.4 of the Policy.</li> <li>2. The data used satisfies the data quantity requirements of section 6.1.5 of the Policy.</li> <li>3. Nine of the 16 samples exceeded the OEHHA Screening Value and this exceeds the allowable frequency listed in Table 3.1 of the Listing Policy.</li> <li>4. Pursuant to section 3.11 of the Listing Policy, no additional data and information are available indicating that standards are not met.</li> </ul>
SWRCB Staff Recommendation:	After review of the available data and information, SWRCB staff concludes that the water body-pollutant combination should be placed on the section 303(d) list because applicable water quality standards are exceeded and a pollutant contributes to or causes the problem.

#### Lines of Evidence:

Numeric Line of Evidence	Pollutant-Tissue
Beneficial Use:	CM - Commercial and Sport Fishing (CA)
Matrix:	Tissue
Water Quality Objective/ Water Quality Criterion:	Central Valley RWQCB Basin Plan: All waters shall be maintained free of toxic substances in concentrations that are toxic to, or produce detrimental physiological responses in human, plant, animal, or aquatic life.
Evaluation Guideline:	0.3 ug/g - OEHHA Screening Value (Brodberg & Pollock, 1999).
Data Used to Assess Water Quality:	Nine out of 16 samples exceeded. A total of 4 filet composite and 12 individual samples of the following fish were collected: 12 white catfish, and one each largemouth bass, smallmouth bass, channel catfish, chinook salmon. White catfish were collected in 1992-93 and 1998. Channel catfish were collected in 1993. Largemouth bass were collected in 1998 and smallmouth bass in 2001. Chinook salmon were collected in 2002. Seven white catfish samples collected in 1992 and 1998 exceeded the guideline. The largemouth bass and smallmouth bass also exceed the guideline (TSMP, 2002).
Spatial Representation:	Two stations were sampled: in the river stretch from Clarksburg to Courtland along the Sacramento/Yolo County line (Hood), about 3 miles downstream of Garcia Bend launch ramp (RM44).
Temporal Representation:	Samples were collected annually 1992-93, 1996-99, 2001-02.
Data Quality Assessment:	Toxic Substances Monitoring Program 1992-93 Data Report.
	Environmental Chemistry Quality Assurance and Data Report for the Toxic Substances Monitoring Program, 1996-2000. Department of Fish and Game.
	Environmental Chemistry Quality Assurance and Data Report for the Toxic Substances Monitoring Program, 2001-2002. Department of Fish and Game.

Water Segments	Dolta Waterways (couthern portion)
Water Segment:	Delta Waterways (southern portion)
Pollutant:	DDT
Decision:	List
Weight of Evidence:	This pollutant is being considered for placement on the section 303(d) list under section 3.5 of the Listing Policy. One line of evidence is available in the administrative record to assess this pollutant.
	Based on the readily available data and information, the weight of evidence indicates that there is sufficient justification in favor of placing this water segment-pollutant combination on the section 303(d) list in the Water Quality Limited Segments category.
	<ul> <li>This conclusion is based on the staff findings that:</li> <li>1. The data used satisfies the data quality requirements of section 6.1.4 of the Policy.</li> <li>2. The data used satisfies the data quantity requirements of section 6.1.5 of the Policy.</li> <li>3. Two of the 2 samples exceeded the OEHHA Screening Value and this exceeds the allowable frequency listed in Table 3.1 of the Listing Policy.</li> <li>4. Pursuant to section 3.11 of the Listing Policy, no additional data and information are available indicating that standards are not met.</li> </ul>
SWRCB Staff Recommendation:	After review of the available data and information, SWRCB staff concludes that the water body-pollutant combination should be placed on the section 303(d) list because applicable water quality standards are exceeded and a pollutant contributes to or causes the problem.

#### Lines of Evidence:

Numeric Line of Evidence	Pollutant-Tissue
Beneficial Use:	CM - Commercial and Sport Fishing (CA)
Matrix:	Tissue
Water Quality Objective/ Water Quality Criterion:	Central Valley RWQCB Basin Plan: All waters shall be maintained free of toxic substances in concentrations that are toxic to, or produce detrimental physiological responses in human, plant, animal, or aquatic life.
Evaluation Guideline:	100 ng/g - OEHHA Screening Value (Brodberg & Pollock, 1999).
Data Used to Assess Water Quality:	Two out of 2 samples exceeded. A total of 2 filet composite samples of largemouth bass were collected. Largemouth bass were collected in 1992-93. The guideline was exceeded in both samples of largemouth bass (TSMP, 2002).
Spatial Representation:	One station along the San Joaquin River 1 1/2 miles upstream from the Mossdale launch ramp (Mossdale) was sampled.
Temporal Representation:	Samples were collected annually 1992-93.
Data Quality Assessment:	Toxic Substances Monitoring Program 1992-93 Data Report.

Water Segment:	Feather River, Lower (Lake Oroville Dam to Confluence with Sacramento River)
Pollutant:	Chlorpyrifos
Decision:	List
Weight of Evidence:	This pollutant is being considered for placement on the section 303(d) list under section 3.1 of the Listing Policy. Under section 3.1 a single line of evidence is necessary to assess listing status.
	Two lines of evidence are available in the administrative record to assess this pollutant. Two samples exceed the water quality objective.
	Based on the readily available data and information, the weight of evidence indicates that there is sufficient justification in favor of placing this water segment-pollutant combination on the section 303(d) list in the Water Quality Limited Segments category.
	<ul> <li>This conclusion is based on the staff findings that:</li> <li>1. The data used satisfies the data quality requirements of section 6.1.4 of the Policy.</li> <li>2. The data used satisfies the data quantity requirements of section 6.1.5 of the Policy.</li> <li>3. Two of 14 samples exceeded the CDFG 1 hour criteria and this exceeds the allowable frequency listed in Table 3.1 of the Listing Policy.</li> <li>4. Pursuant to section 3.11 of the Listing Policy, no additional data and information are available indicating that standards are not met.</li> </ul>
SWRCB Staff Recommendation:	After review of the available data and information, SWRCB staff concludes that the water body-pollutant combination should be placed on the section 303(d) list because applicable water quality standards are exceeded and a pollutant contributes to or causes the problem.

Numeric Line of Evidence	Pollutant-Water
Beneficial Use:	CO - Cold Freshwater Habitat
Matrix:	Water
Water Quality Objective/ Water Quality Criterion:	Pesticide concentrations shall not exceed those allowable by applicable antidegradation policies (see State Water Resources Control Board Resolution No. 68-16 and 40 CFR section 131.12).
	No individual pesticide or combination of pesticides shall be present in concentrations that adversely affect beneficial uses. Discharges shall not result in pesticide concentrations in bottom sediments or aquatic life that adversely affect beneficial uses.
Evaluation Guideline:	CDFG Hazard Assessment Criteria 25 ng/L 1-hour average.
Data Used to Assess Water Quality:	Seven sites were monitored in the Sacramento River Basin (this data represents the Feather River near Nicolaus/Verona). Sampling frequency for each storm event was one sample/day was taken for 7 days. Two storm events were sampled for the 2004 TMDL project in the Sacramento River Basin. The first storm event (Storm 1) was the period 28 January to 6 February 2004. The second storm event (Storm 2) was the period 15-23 February, 2004. For storm 1 sampling was conducted from 28 January to 3 February. For storm 2 the sampling period began on 16 February and extended until 22 February. Isokinetic, depth integrated water samples were collected at 6-10 equally spaced points across the channel width with a USGS D-77 sampler using the equal-width-increment method (EWI). Samples were collected from a boat at Feather River near Nicolaus/Verona. Fourteen samples were taken; 2 exceeded the CDFG criteria (Calanchini et al., 2004a).
Spatial Representation:	On 2 and 3 February, for sampling at Feather River, a single grab sample was collected from the bank at each site.
Temporal Representation:	The Feather River was sampled on 22 February; these samples were collected with a D77 using the EWI method.
Data Quality Assessment:	Sample quality control was measured through collection of sequential duplicates (n=8), blanks (n=5) and matrix spikes (n=5) (Table 3). The relative percent difference (RPD) between environmental and duplicate sample concentrations of chlorpyrifos ranged from 0-104%. The RPDs between environmental and duplicate sample concentrations of diazinon ranged from 0-40%.
Line of Evidence	Pollutant-Water
Beneficial Use	CO - Cold Freshwater Habitat
Non-Numeric Objective:	No individual pesticide or combination of pesticides shall be present in concentrations that adversely affect beneficial uses. Discharges shall not result in pesticide concentrations in bottom sediments or aquatic life that adversely affect beneficial uses. Total identifiable persistent chlorinated

	hydrocarbon pesticides shall not be present in the water column at concentrations detectable within the accuracy of analytical methods approved by the Environmental Protection Agency or the executive Officer. Waters designated for use as domestic or municipal supply (MUN) shall not contain concentrations of pesticides in excess of the Maximum Contaminant Levels set forth in California Code of Regulations, Title 22, Division 4, Chapter 15.
Evaluation Guideline:	CDFG Hazard Assessment Criteria - 14 ng/L 4-day average and 25 ng/L 1-hour average
Data Used to Assess Water Quality:	Data was obtained from the USGS Water-Resources Investigations Report 02-410. None of the concentrations from the samples from this site exceeded the CDFG criteria. Some of the concentrations were cited as less than values and as such could not be used in this assessment.
Spatial Representation:	Samples were collected on the Feather River near Nicolaus.
Temporal Representation:	Samples were collected over a 3 year period from 2/2000 to 2/2003. All samples were taken in late January or February.

Water Segments	Croveon Drain (et outfall)
Water Segment:	Grayson Drain (at outfall)
Pollutant:	Sediment Toxicity
Decision:	List
Weight of Evidence:	This pollutant is being considered for placement on the section 303(d) list under section 3.6 of the Listing Policy. Under section 3.6 a single line of evidence is necessary to assess listing status.
	One line of evidence is available in the administrative record to assess this pollutant. All of the measurements exhibited toxicity.
	Based on the readily available data and information, the weight of evidence indicates that there is sufficient justification in favor of placing this water segment-pollutant combination on the section 303(d) list in the Water Quality Limited Segments category.
	<ul><li>This conclusion is based on the staff findings that:</li><li>1. The data used satisfies the data quality requirements of section 6.1.4 of the Policy.</li><li>2. The data used satisfies the data quantity requirements of section 6.1.5 of the Policy.</li></ul>
	<ol> <li>Three of 3 samples exceeded the narrative water quality objective and this exceeds the allowable frequency listed in Table 3.1 of the Listing Policy.</li> <li>Pursuant to section 3.11 of the Listing Policy, no additional data and information are available indicating that standards are not met.</li> </ol>
SWRCB Staff Recommendation:	After review of the available data and information, SWRCB staff concludes that the water body-pollutant combination should be placed on the section 303(d) list because applicable water quality standards are exceeded and a pollutant contributes to or causes the problem.

Numeric Line of Evidence	Toxicity
Beneficial Use:	CM - Commercial and Sport Fishing (CA), WA - Warm Freshwater Habitat
Matrix:	Sediment
Water Quality Objective/ Water Quality Criterion:	Waters are to remain free of toxic substances in concentrations that produce detrimental physiological responses in human, plant, animal or aquatic life. Toxicity may be caused by a single substance or the interactive effect of multiple substances (Region 5 Basin Plan, September, 1998)
Data Used to Assess Water Quality:	Three out of three samples displayed statistically significant toxicity in the survival endpoint when compared to the negative control based on a statistical test with alpha of less than 5%. All samples were tested using the test organism Hyalella azteca, either as 10 or 4 day tests (SWAMP, 2004).
Spatial Representation:	Samples were collected at one site, Grayson Drain at Grayson Road.
Temporal Representation:	Samples were collected between September 2002 through July 2003. Sampling dates: September 19, 2002; April 11, 2003; July 15, 2003.
Environmental Conditions:	San Joaquin River Sub-Basin; located in Stanislaus County
Data Quality Assessment:	SWAMP QAPP.

Water Segment:	Lower Bear River Reservoir
Pollutant:	Copper
Decision:	List
Weight of Evidence:	This pollutant is being considered for placement on the section 303(d) list under section 3.1 of the Listing Policy. Under section 3.1 a single line of evidence is necessary to assess listing status.
	One lines of evidence are available in the administrative record to assess this pollutant. Based on section 3.1 the site exceeds the water quality criterion on 3 occasions.
	Based on the readily available data and information, the weight of evidence indicates that there is sufficient justification in favor of placing this water segment-pollutant combination on the section 303(d) list in the Water Quality Limited Segments category.
	<ul> <li>This conclusion is based on the staff findings that:</li> <li>1. The data used satisfies the data quality requirements of section 6.1.4 of the Policy.</li> <li>2. The data used satisfies the data quantity requirements of section 6.1.5 of the Policy.</li> <li>3. Three of 7 samples exceeded the CTR criterion and this exceed the allowable frequency listed in Table 3.1 of the Listing Policy.</li> <li>4. Pursuant to section 3.11 of the Listing Policy, no additional data and information are available indicating that standards are not met.</li> </ul>
SWRCB Staff Recommendation:	After review of the available data and information, SWRCB staff concludes that the water body-pollutant combination should be placed on the section 303(d) list because applicable water quality standards are exceeded and a pollutant contributes to or causes the problem.

Numeric Line of Evidence	Pollutant-Water
Beneficial Use:	CO - Cold Freshwater Habitat, WA - Warm Freshwater Habitat
Matrix:	Water
Water Quality Objective/ Water Quality Criterion:	Hardness based criteria from USEPA (CTR) for freshwater (USEPA, 2000).
Data Used to Assess Water Quality:	Dissolved copper and hardness values were measured at the top, middle and bottom of the Lower Bear River Reservoir on each of 7 dates. The hardness and dissolved copper values were averaged for each date and compared the daily average hardness-corrected copper criteria to the daily average copper concentrations (excluding one anomalously high copper concentration flagged as possibly contaminated). Based on this analysis, 3 of 7 average dissolved copper concentrations exceeded their respective average hardness-corrected copper criterion [Preliminary Supplemental Copper Monitoring Results March - December 2002] (PG&E, 2003b).
Spatial Representation:	Lower Bear River Reservoir sample collected near the dam from the epilimnion (Middle). Latitude (38° 32.365 N); Longitude (120° 15.162 W).
Temporal Representation:	Samples taken monthly from 5/16/2002 to 10/23/2002.
Data Quality Assessment:	Well documented QA/QC including report on certified analytical reports and chain-of-custody documentation.

Water Segment:	Main Drainage Canal
Pollutant:	Diazinon
Decision:	List
Weight of Evidence:	This pollutant is being considered for placement on the section 303(d) list under section 3.1 of the Listing Policy. Under section 3.1 a single line of evidence is necessary to assess listing status.
	One line of evidence is available in the administrative record to assess this pollutant. A large number of samples exceed the water quality objective even though forty of the ELISA samples could not be used because the quality of the data was questionable.
	Based on the readily available data and information, the weight of evidence indicates that there is sufficient justification in favor of placing this water segment-pollutant combination on the section 303(d) list in the Water Quality Limited Segments category.
	This conclusion is based on the staff findings that: 1. The data used satisfies the data quality requirements of section 6.1.4 of the Policy. 2. The data used satisfies the data quantity requirements of section 6.1.5 of the Policy.
	<ol> <li>Fifty of 98 samples exceeded the CDFG Hazard Assessment Criteria and this exceeds the allowable frequency listed in Table 3.1 of the Listing Policy.</li> <li>Pursuant to section 3.11 of the Listing Policy, no additional data and information are available indicating that standards are not met.</li> </ol>
SWRCB Staff Recommendation:	After review of the available data and information, SWRCB staff concludes that the water body-pollutant combination should be placed on the section 303(d) list because applicable water quality standards are exceeded and a pollutant contributes to or causes the problem.

#### Lines of Evidence:

Numeric Line of Evidence	Pollutant-Water
Beneficial Use:	CO - Cold Freshwater Habitat
Matrix:	Water
Water Quality Objective/ Water Quality Criterion:	No individual pesticide or combination of pesticides shall be present in concentrations that adversely affect beneficial uses. Discharges shall not result in pesticide concentrations in bottom sediments or aquatic life that adversely affect beneficial uses. Total identifiable persistent chlorinated hydrocarbon pesticides shall not be present in the water column at concentrations detectable within the accuracy of analytical methods approved by the Environmental Protection Agency or the executive Officer. Waters designated for use as domestic or municipal supply (MUN) shall not contain concentrations of pesticides in excess of the Maximum Contaminant Levels set forth in California Code of Regulations, Title 22, Division 4, Chapter 15. Pesticide concentrations shall not exceed those allowable by applicable antidegradation policies (see State Water Resources Control Board Resolution No. 68-16 and 40 C.F.R. Section 131.12). Pesticide concentrations shall not exceed the lowest levels technically and economically achievable. A trend in declining water quality has not been established per the Policy in section 3.1.10.
Evaluation Guideline:	CDFG Hazard Assessment Criteria - acute value: 0.10 ug/L, chronic value: 0.16 ug/L (Siepman & Finlayson, 2000; Finlayson, 2004).
Data Used to Assess Water Quality:	Samples were analyzed using ELISA, GC/MS Arvada, CO. One hundred fifty-six total samples were collected. Forty-six of the ELISA samples could not be used because the quality of the data was questionable. Fifty of 98 samples exceeded the guideline (Dileanis et al., 2002; Dileanis, 2003a; Dileanis, 2003b; Holmes et al., 2000).
Spatial Representation:	Samples were collected at the Main Drainage Canal at Gridley Road.
Temporal Representation:	Samples were collected as follows: 1/2000 - 10 on 1/30 and 1/31; 2/2000 - 34 samples with as many as 6/day; 1/2001 - 18 averaging 5/day; 2/2001 - 20 averaging 6/day; 1/2002 - 16 averaging 3/day; 2/2002 - 15 2-4/day; 3/2002 for 6 consecutive days. Eighteen samples were also collected in 1/1994 and 2/1994.
Data Quality Assessment:	Data from USGS reports are considered of adequate quality per section 6.1.4 of the Policy.

Water Segment:	Morrison Creek
Pollutant:	Chlorpyrifos
Decision:	List
Weight of Evidence:	This pollutant is being considered for placement on the section 303(d) list under section 3.1 of the Listing Policy. Under section 3.1 a single line of evidence is necessary to assess listing status. One line of evidence is available in the administrative record to assess this pollutant. Three samples exceed the water quality objective.
	Based on the readily available data and information, the weight of evidence indicates that there is sufficient justification for placing this water segment-pollutant
	combination on the section 303(d) list in the Water Quality Limited Segments category.
	<ul> <li>This conclusion is based on the staff findings that:</li> <li>1. The data used satisfies the data quality requirements of section 6.1.4 of the Policy.</li> <li>2. The data used satisfies the data quantity requirements of section 6.1.5 of the Policy.</li> <li>3. Three of 19 samples exceeded the CDFG criteria (25 ng/L 1-hour average) and this exceeds the allowable frequency listed in Table 3.1 of the Listing Policy.</li> <li>4. Pursuant to section 3.11 of the Listing Policy, no additional data and information are available indicating that standards are not met.</li> </ul>
SWRCB Staff Recommendation:	After review of the available data and information, SWRCB staff concludes that the water body-pollutant combination should be placed on the section 303(d) list because applicable water quality standards are exceeded and a pollutant contributes to or causes the problem. This chlorpyrifos listing only applies to the area of Morrison Creek from Elk Grove to Beach Lake (original request was Stone Lake).
Lines of Evidence:	
Numeric Line of Evidenc	e Pollutant-Water
Beneficial Use:	CO - Cold Freshwater Habitat, WA - Warm Freshwater Habitat
Matrix:	Water
Water Quality Objective/ Water Quality Criterion:	The narrative pesticide objectives state, in part: - No individual pesticide or combination of pesticides shall be present in concentrations that adversely affect beneficial uses

- No individual pesticide or combination of pesticides shall be present in concentrations that adversely affect beneficial uses,

	<ul> <li>Discharges shall not result in pesticide concentrations in bottom sediments or aquatic life that adversely affect beneficial uses,</li> <li>Pesticide concentrations shall not exceed those allowable by applicable antidegradation policies, and</li> <li>Pesticide concentrations shall not exceed the lowest levels technically and economically achievable.</li> </ul>
	The Basin Plan narrative water quality objective for toxicity states that all waters shall be maintained free of toxic substances in concentrations that produce detrimental physiological responses in human, plant, animal, or aquatic life.
Evaluation Guideline:	CDFG Hazard Assessment Criteria 25 ng/L 1-hour average.
Data Used to Assess Water Quality:	Chlorpyrifos was detected 30 percent of the time at the Franklin Blvd. monitoring site, but was never detected at the upstream, rural Morrison Creek monitoring site near Sunrise Blvd. Eight samples were collected in 2001; all were non-detects. In 2003, 19 samples were taken; 3 samples at the Franklin Blvd site exceeded the CDFG criteria (Spector et al., 2004).
Spatial Representation:	The two monitoring sites that were monitored in 2003 are Morrison Creek near Sunrise Boulevard and Morrison Creek at Franklin Boulevard. In 2001, Morrison Creek was monitored by Regional Board staff at three sites - at Sunrise Boulevard, at Hedge Road, and at Franklin Boulevard. Samples were collected beneath the water surface as near as possible to the center of the stream when water levels were low or when access was only possible from the bank. Otherwise, three to four grab samples were collected as one integrated grab sample.
	Based on comments received from the Regional Board the extent of impairment will be changed to Elk Grove-Florin Road to Beach Lake, not Stone Lake as requested in the comments received. Morrison Creek does not go to Stone Lake.
Temporal Representation:	Storm events were sampled during the orchard dormant spray season months of January and February 2001 and 2002, and January through April 2003, to determine pesticide concentrations in rain and creeks during and after the orchard dormant spray season.
Data Quality Assessment:	During each monitoring season, additional samples were collected for quality assurance/quality control (QA/QC) purposes. Four types of quality assurance samples were collected to confirm the integrity of analytical results reported in this three-year monitoring study. The QA/QC samples included sample duplicates, equipment blanks, matrix spikes, and matrix spike duplicates. The procedures used for collecting the QA/QC samples are based on the San Joaquin River TMDL Quality Assurance Project Plan. During this 2001-2003 study, approximately 15-25 percent of the samples collected were either equipment blanks, sample duplicates, or matrix spikes and matrix spike duplicates.

Water Segment:	Orestimba Creek (below Kilburn Road)
Pollutant:	Sediment Toxicity
Decision:	List
Weight of Evidence:	This pollutant is being considered for placement on the section 303(d) list under section 3.6 of the Listing Policy. Under section 3.6 a single line of evidence is necessary to assess listing status.
	One line of evidence is available in the administrative record to assess this pollutant. Most of the samples exceed the water quality objective.
	Based on the readily available data and information, the weight of evidence indicates that there is sufficient justification in favor of placing this water segment-pollutant combination on the section 303(d) list in the Water Quality Limited Segments category.
	This conclusion is based on the staff findings that: 1. The data used satisfies the data quality requirements of section 6.1.4 of the Policy. 2. The data used satisfies the data quantity requirements of section 6.1.5 of
	2. The data used satisfies the data quantity requirements of section 6.1.5 of the Policy.
	<ol> <li>Three of 4 samples exceeded the water quality objective and this exceeds the allowable frequency listed in Table 3.1 of the Listing Policy.</li> <li>Pursuant to section 3.11 of the Listing Policy, no additional data and information are available indicating that standards are not met.</li> </ol>
SWRCB Staff Recommendation:	After review of the available data and information, SWRCB staff concludes that the water body-pollutant combination should be placed on the section 303(d) list because applicable water quality standards are exceeded.
Lines of Evidence:	
Numeric Line of Evidenc	e Toxicity
Beneficial Use:	MI - Fish Migration, WA - Warm Freshwater Habitat, WI - Wildlife Habitat
Matrix:	Sediment
Water Quality Objective/ Water Quality Criterion:	Waters are to remain free of toxic substances in concentrations that produce detrimental physiological responses in human, plant, animal or aquatic life. Toxicity may be caused by a single substance or the interactive effect of multiple substances. From the Region 5 Basin Plan, September, 1998.
Data Used to Assess Wate Quality:	Three out of four samples displayed statistically significant toxicity in the survival endpoint when compared to the negative control based on a statistical test with alpha of less than 5%. All samples were tested using the Hyalella azteca test. Please note QA qualifier under Data Quality

	Assessment section below (SWAMP, 2004).
Spatial Representation:	All three samples were collected from the same station; Orestimba Creek at River Road.
Temporal Representation:	Samples were collected on Oct. 9, 2001, and Sept. 19, 2002, May 29, 2002 and April 11, 2003. Toxicity in the survival endpoint was detected in samples collected in October 2001, September 2002 and April 2003.
Environmental Conditions:	The water body is located in the San Joaquin River Sub-Basin, on the west side, in the Stanislaus County valley floor. The site is just upstream of Highway 140/Crows Landing Road.
Data Quality Assessment:	SWAMP QAPP. The sample collected October 9, 2001 from Orestimba Creek at River Road was received at an improper temperature.

Water Segment:	San Joaquin River (Friant Dam to Mendota Pool)
Pollutant:	Exotic Species
Decision:	List
Weight of Evidence:	This pollutant is being considered for placement on the section 303(d) list under section 3.10 of the Listing Policy. Under section 3.10 a single line of evidence is necessary to assess listing status.
	One line of evidence is available in the administrative record to assess this pollutant. Comparative analysis between four studies, from 1898 to 1971 was used to show an increase of non-native species and a decrease in native species over time.
	Based on the readily available data and information, the weight of evidence indicates that there is sufficient justification in favor of placing this water segment-pollutant combination on the section 303(d) list in the Water Quality Limited Segments category.
	<ul> <li>This conclusion is based on the staff findings that:</li> <li>1. Four studies were used spanning from 1898 to 1971.</li> <li>2. Baseline data was taken from the 1898, 1934, and 1940-41 studies.</li> <li>3. In a 1898 survey: 9 native species collected, 0 non-native species collected; in a 1934 survey: 10 native species were collected and 4 non-native species were collected; in a 1940-1941 survey: 13 native species were collected and 8 non-native species were collected; and in a 1969-71 survey: 6 native species were collected and 7 non-native species were collected. As the number of non-native fish species increased, the number of native fish species decreased over time.</li> <li>4. It cannot be determined if the trend in water quality is expected to meet water standards by the next listing cycle.</li> <li>5. Pursuant to section 3.11 of the Listing Policy, no additional data and information are available indicating that standards are not met.</li> </ul>
SWRCB Staff Recommendation:	After review of the available data and information, SWRCB staff concludes that the water body-pollutant combination should be placed on the section 303(d) list because applicable water quality standards are exceeded and a pollutant contributes to or causes the problem.


#### Lines of Evidence:

Numeric Line of Evidence	Population/Community Degradation
Beneficial Use:	WA - Warm Freshwater Habitat
Matrix:	Water
Water Quality Objective/ Water Quality Criterion:	All waters shall be maintained free of toxic substances in concentrations that produce detrimental physiological responses in human, plant, animal, or aquatic life. This objective applies regardless of whether the toxicity is caused by a single substance or the interactive effect of multiple substances. Compliance with this objective will be determined by analyses of indicator organisms, species diversity, population density, growth anomalies, and biotoxicity tests of appropriate duration or other methods as specified by the Regional Water Board. Taken from Region 5 Basin Plan, Page III-8.00, Water Quality Objectives.
Data Used to Assess Water Quality:	The species assessed in support of this listing are: brown trout, carp, brown bullhead, green sunfish, and bluegill. A fish survey was completed between 1969-1971 (Moyle and Nichols, 1974). Data was compared to previous collections, as follows: (1) in a 1898 survey: 9 native species collected, 0 non-native species collected; (2) in a 1934 survey: 10 native species collected and 4 non-native species collected (brown trout, carp, bluegill and smallmouth bass); (3) in a 1940-1941 survey: 13 native species collected and 8 non-native species collected (brown trout, carp, brown bullfish, mosquitofish, green sunfish, bluegill, smallmouth and largemouth bass); and (4) in a 1969-71 survey (this study): 6 native species collected and 7 non-native species collected (brown trout, carp, mosquitofish, brown bullhead, green sunfish, bluegill, and largemouth bass). As the number of non-native fish species increased, the number of native fish species decreased over time.
Spatial Representation:	Samples were collected at 167 locations during the summer and autumns of 1969, 1970, and 1971 for this study at Friant Dam on the San Joaquin River.
Temporal Representation:	Time range from 1898 to 1971. Samples from the study were compared to measurements collected in 1898, 1934, and 1940-1941. This study: summer and autumns of 1969, 1970 and 1971.
Environmental Conditions:	Changes in relative diversity and abundance of native species may also be driven by habitat alteration, flow changes, or hydromodification.
Data Quality Assessment:	Peer Reviewed Journal Article.

Water Segment:	Sugar Pine Creek (tributary to Lower Bear River Reservoir)
Water Segment:	Sugar Time Creek (indulary to Lower Dear Niver Neservoir)
Pollutant:	Copper
Decision:	List
Weight of Evidence:	This pollutant is being considered for placement on the section 303(d) list under section 3.1 of the Listing Policy. Under section 3.1 a single line of evidence is necessary to assess listing status.
	One line of evidence is available in the administrative record to assess this pollutant. Two samples exceeded the water quality objective. A sample from snowmelt also exceeded the standard.
	Based on the readily available data and information, the weight of evidence indicates that there is sufficient justification in favor of placing this water segment-pollutant combination on the section 303(d) list in the Water Quality Limited Segments category.
	<ul> <li>This conclusion is based on the staff findings that:</li> <li>1. The data used satisfies the data quality requirements of section 6.1.4 of the Policy.</li> <li>2. The data used satisfies the data quantity requirements of section 6.1.5 of the Policy.</li> <li>3. Two of 3 samples exceeded the hardness-based criteria (CTR) for freshwater acute (CMC) and this exceeds the allowable frequency listed in Table 3.1 of the Listing Policy.</li> <li>4. Pursuant to section 3.11 of the Listing Policy, no additional data and information are available indicating that standards are not met.</li> </ul>
SWRCB Staff Recommendation:	After review of the available data and information, SWRCB staff concludes that the water body-pollutant combination should be placed on the section 303(d) list because applicable water quality standards are exceeded and a pollutant contributes to or causes the problem.

Numeric Line of Evidence	Pollutant-Water
Beneficial Use:	CO - Cold Freshwater Habitat, WA - Warm Freshwater Habitat
Matrix:	Water
Water Quality Objective/ Water Quality Criterion:	Hardness based criteria from USEPA (CTR) for freshwater acute (CMC).
Data Used to Assess Water Quality:	Two out of 3 samples at this location exceeded the CTR 1-hour criterion. In addition, one sample of snowmelt collected near Sugar Pine Creek exceeded the criterion (PG&E, 2003b).
Spatial Representation:	Small tributary flow from snowmelt near Sugar Pine creek, northwest shore of Lower Bear River Reservoir. Latitude (38° 33.21 N); Longitude (120° 14.36 W).
Temporal Representation:	Samples taken from 4/23/2002 to 6/11/2002.
Data Quality Assessment:	Well documented QA/QC including report on certified analytical reports and chain-of-custody documentation.

# Central Valley Region (5)



Recommendations to remove waters and pollutants from the section 303(d) List

Water Segment:	Sutter Bypass
Pollutant:	Diazinon
Decision:	Delist
Weight of Evidence:	This pollutant is being considered for removal from the section 303(d) list under section 4.1 of the Listing Policy. Under section 4.1 a single line of evidence is necessary to assess delisting status.
	One line of evidence is available in the administrative record to assess this pollutant.
	Based on the readily available data and information, the weight of evidence indicates that there is sufficient justification in favor of removing this water segment-pollutant combination from the section 303(d) list.
	<ul> <li>This conclusion is based on the staff findings that:</li> <li>1. The data used satisfies the data quality requirements of section 6.1.4 of the Policy.</li> <li>2. The data used satisfies the data quantity requirements of section 6.1.5 of the Policy.</li> <li>3. None of 88 samples exceeded the CDFG criteria and this does not exceed</li> </ul>
	<ul> <li>the allowable frequency listed in Table 4.1 of the Listing Policy.</li> <li>Pursuant to section 4.11 of the Listing Policy, no additional data and information are available indicating that standards are met.</li> </ul>
SWRCB Staff Recommendation:	After review of the available data and information, SWRCB staff concludes that the water body-pollutant combination should be removed from the section 303(d) list because applicable water quality standards for the pollutant are not exceeded.

#### Lines of Evidence:

Numeric Line of Evidence	Pollutant-Water
Beneficial Use:	AG - Agricultural Supply, WI - Wildlife Habitat
Matrix:	Water
Water Quality Objective/ Water Quality Criterion:	No individual pesticide or combination of pesticides shall be present in concentrations that adversely affect beneficial uses. Discharges shall not result in pesticide concentrations in bottom sediments or aquatic life that adversely affect beneficial uses. Total identifiable persistent chlorinated hydrocarbon pesticides shall not be present in the water column at concentrations detectable within the accuracy of analytical methods approved by the Environmental Protection Agency or the executive Officer. Waters designated for use as domestic or municipal supply (MUN) shall not contain concentrations of pesticides in excess of the Maximum Contaminant Levels set forth in California Code of Regulations, Title 22, Division 4, Chapter 15. Pesticide concentrations shall not exceed those allowable by applicable antidegradation policies (see State Water Resources Control Board Resolution No. 68-16 and 40 C.F.R. Section 131.12). Pesticide concentrations shall not exceed the lowest levels technically and economically achievable. A trend in declining water quality has not been established per the Policy in section 3.1.10.
Evaluation Guideline:	CDFG Hazard Assessment Criteria -0.16 ug/L (acute) (Siepman & Finlayson, 2000; Finlayson, 2004).
Data Used to Assess Water Quality:	None of the 88 samples exceeded the criteria (Gill, 2002; Nordmark et al., 1998a; Nordmark, 1998; Nordmark, 1999; Nordmark, 2000).
Spatial Representation:	Samples collected at Karnak and Kirkville Road.
Temporal Representation:	Samples taken from 1996 to 2001.