Cruise Report for the Surface Waters Ambient Monitoring Program (SWAMP) Bioaccumulation Screening Study on Fish from the Rivers and Streams of California (FY 10-11)

Sampling Dates: April 2011- November 2011

Written by: Dylan Service CDFG/Marine Pollution Studies at Moss Landing Marine Laboratories Updated: 01/20/2011

1.0 Introduction

This report describes the sampling activities for a screening study of popular fish species caught in California's rivers and streams for bioaccumulation of contaminants in fish tissue. Fish were collected from popular fishing areas with guidance from SWAMP Bioaccumulation Oversight Group (BOG) and a scientific review board. The State Water Quality Control Board (SWQCB) work was authorized via FY 10-11 in support of Work Order 10SWBG01. The work for the FY 10-11 SWAMP BOG collection effort is a screening study that focuses on the fishing beneficial use of sport fish in the rivers and streams of California.

1.1 Cruise Report

1.1 Objectives

The objective was to collect fish tissue samples at popular fishing spots in California's rivers and steams focusing on the status of fishing beneficial use. Popular fishing spots were determined from the book "California Fishing" by Tom Stienstra (2004) and from discussions with stakeholders. At these locations commonly caught and consumed fish were targeted. Also targeted, were fish that are found throughout California's rivers and that are indicators of contaminants of concern. A list of these target species are in Table 3 of the BOG Rivers and Streams QAPP 2011, page 80. A minimum of one sample containing five fish of one species were collected at each location. If multiple primary species were found at one location, two species were collected, five individuals per species. Based on the species collected, samples were either composited or analyzed as individuals for methyl mercury and synthetic organics. Composited samples were created based on the 75% rule recommended by USEPA (2000). The fish tissue was analyzed as directed by BOG in Work Order No. 10SWBG01 (see Section 1.3 below). Sample sites were reached by boating or hiking to a "species-specific" habitat. Fish samples were collected with electrosfishing boats, hook and line, gill nets, beach seine and backpack shocker.

1.2 Sampling personnel

| Dylan Service | MPSL/CDFG | Crew Lead |
|-------------------|-----------|----------------------|
| Gary Ichikawa | MPSL/CDFG | Crew Lead |
| Billy Jakl | MPSL/CDFG | Research Tech |
| Dustin Service | MPSL/CDFG | Research Tech |
| John Negrey | MPSL/CDFG | Research Tech |
| Sean Mundell | MPSL/CDFG | Research Tech |
| Chandler Ichikawa | MPSL/CDFG | Research Tech |

1.3 Authorization to collect samples

All sampling personnel are MPSL staff (through the California Department of Fish and Game or San Jose State University Foundation) contracted through State Water Resources Control Board (SWRCB) to conduct the sample collection activities listed herein. The funding and authorization to collect the samples described herein is contained in the State Water Resources Control Board (SWRCB) Work Order 10SWBG01, including the description of the number samples and species targeted to be collected at each site. 56 river and streams locations were authorized for sample collection.

1.4 Station reconnaissance and selection

CDFG /MPSL conducted the pre-sample collection reconnaissance activities by locating popular fishing areas. Popular fishing areas were determined from local knowledge and desktop reconnaissance and from the book "California Fishing" by Tom Stienstra (2004). Stienstra (2004) rated fishing spot on a scale of 1-10 using three elements: fish abundance, individual fish size and scenic beauty. With the budget available, the BOG picked all streams that rated a 6 or higher, a total of 56 sites. All sites were authorized by BOG, SWRCB and the scientific review panel for fish collection and for specific types of tissue analyses as set forth in the Work Order 10SWBG01.

1.5 Summary of types of samples authorized to be collected

After reconnaissance, a total of 56 locations were authorized for fish tissue collection effort. Three of the 56 locations were hatchery locations sampling anadromous species (salmon and steelhead). At each hatchery salmon and steelhead were collected, five individuals per specie. The remaining 53 locations were sampled in a 0.5 to 1 mile stream/river segment. One to two (if multiple target species present) target species of fish were collected for all locations. The target species were determined by: distribution in California, different pathways of exposure to contaminants (trophic level), commonly caught and consumed by anglers and that are good indicators of mercury, synthetic organics or selenium bioaccumulation. Two types of species were chosen based on their ability to best indicate the above parameters. Top predatory species (ex. largemouth bass or trout) were targeted because mercury tends to bioaccumulate in tissue. Bottom-feeders (ex. carp or catfish) were collected as a second species due to their high lipid content which tend to bioaccumulate synthetic organics. A list of primary and secondary target species was developed based on their ability to fulfill the above requirements (Table 3 of the BOG Rivers and Streams QAPP 2011 page 80). Each sample was made up of five individuals of one fish species that were all within 75% total length of the largest individual as per USEPA (2000) guidance. Sites where largemouth bass were sampled had five additional fish were collected. The largemouth bass samples were analyzed as individuals for methyl mercury and used in a length to mercury tissue concentration regression. For more detailed information reference the BOG Coastal QAPP 2011 pages 15-19.

Physical parameters were collected for each fish, which included: weight, total length, fork length, sex and presence of any abnormalities. The fish were tagged with a unique number, wrapped in aluminum foil, placed in a zipper-closure bag and stored on dry ice for the duration of the trip. Samples were stored at the MPSL/DFG lab freezer until they were processed for authorized analysis, per appropriate SOP's. Analysis authorization

dictates tissue compositing and analysis (QA/QC requirements-preservatives, aliquoting, etc.).

1.6 Discussion

The absence of fish and access to the rivers were the major problems encountered during sampling. A great deal of effort was given to collect complete composites of primary target species. Multiple efforts were made to locate target species by talking to local fisherman and researching habitat favored by target species.

1.7 Results

Fifty-six river and stream locations were sampled, which included three hatcheries. All samples were processed and handed off to the lab for analysis.

1.8 Table of Contents for effort in Rivers

| Van Duzen River Near Dinsmore | 5 |
|--|----|
| South Fork Smith River near Goose Creek | 6 |
| Mad River (Mad River FH) | 7 |
| Eel River (Van Arsdale Fish Counting Station) | 8 |
| Cold Creek at Potter Valley | 9 |
| Russian River (Coyote Valley Dam Egg Collection) | 10 |
| Laguna de Santa Rosa at Occidental RD | 11 |
| Klamath River (Iron Gate FH) | 12 |
| Klamath River at Orleans | 13 |
| Trinity River above Junction City | 14 |
| San Joaquin River at Lander Avenue | 15 |
| Pit River at Big Bend | 16 |
| Fall River at Island Road near McArthur | 17 |
| Hat Creek downstream Old Station | 18 |
| McCloud River at Lower Falls Below Fowlers | 19 |
| Sacramento River near Castle Crags State Park | 20 |
| Sacramento River at Bend Bridge Near Red Buff | 21 |
| Sacramento River at Colusa near Bridge Street | 22 |
| Feather River upstream Yuba City | 23 |
| Sacramento River at RM44 | 24 |
| San Joaquin River off Pt Antioch near Fishing | 25 |
| American River near Discovery Park | 26 |
| Spanish Creek at Oakland Camp Road Crossing | 27 |
| Feather River Middle Fork at Sloat | 28 |
| Warner Creek 30 | 29 |
| Jamison Creek 82 | 30 |
| Feather River, Middle Fork upstream Clio | 31 |
| Feather River, North Fork above Beldon Bridge | 32 |
| Yuba River, South Fork above Canyon Creek | 33 |
| Yuba River, South Fork upstream Lake Spaulding | 34 |

| Rubicon River downstream Rubicon Springs | 35 |
|--|----|
| American River, South Fork at Coloma | 36 |
| San Joaquin River at Vernalis (FMP) | 37 |
| Mokelumne River near I-5 | 38 |
| San Joaquin R at Louis Park | 39 |
| Middle River near Empire Cut | 40 |
| Mokelumne River (Mokelumne River FH) | 41 |
| San Joaquin River, Middle Fork near Agnew Meadows | 42 |
| Merced River at El Portal Foresta Road | 43 |
| Merced River at Briceberg | 44 |
| Tuolumne River below Forest Route 1N07 Bridge | 45 |
| Cosumnes River, Middle Fork at Pi Pi | 46 |
| Kern River Below Fairview Campground | 47 |
| West Fork Carson River, at HWY 89 (Hope Valley) | 48 |
| Middle Truckee River, Below Canyon 24 | 49 |
| Carson River, East Fork upstream of Hangman's Bridge | 50 |
| East Walker River below Bridgeport Reservoir | 51 |
| Virginia Cr, below Willow Springs (at USGS gage) | 52 |
| West Walker River, near Chris Flat Campground | 53 |
| Susan River ~0.6mi above Jensen Slough | 54 |
| Buckeye Cr, above Eagle Cr (above campground) | 55 |
| Lee Vining Cr, at Moraine Camp | 56 |
| Owens River at Hwy 6 | 57 |
| Bishop Creek below Bishop Park Campground | 58 |
| Big Pine Creek above Big Pine Campground | 59 |
| Independence Creek at Grays Meadow Campground | 60 |
| Lone Pine Creek at Whitney Portal Campground | 61 |
| Colorado River at Blythe | 62 |
| Santa Ana River Northwest of South Fork Campgrounds | 63 |
| Mokelumne River, NF below Grouse Cr. | 64 |
| American River, Silver Fork | 65 |
| Butte Creek near Butte Meadows | 66 |
| Mokelumne River u/s Pardee Reservoir | 67 |

References

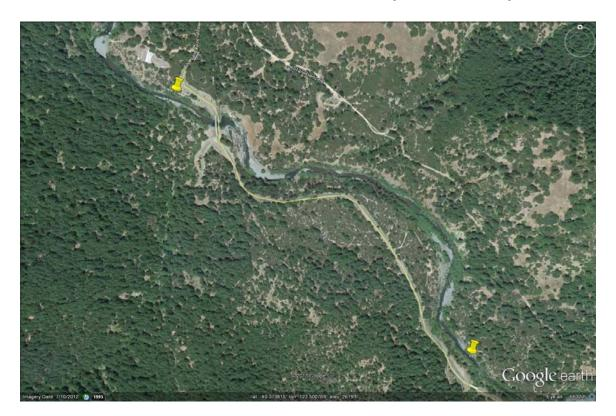
Bonnema, A. 2011. Quality Assurance Project Plan: Screening Study of Bioaccumulation in California Rivers. Moss Landing Marine Labs. Prepared for SWAMP BOG, 51 pages plus

appendices and attachments.

Steinstra, T. 2004. CALIFORNIA FISHING The Complete Guide to Fishing on Lakes, Streams, Rivers, and Coasts, 7th Edition. Emeryville (CA): Avalon Travel Publishing.697p.

U.S. EPA. 2000. Guidance for Assessing Chemical Contaminant Data for Use in Fish Advisories: Volume 1, Fish Sampling and Analysis, Third Edition. EPA 823-R-93-002B-00-007. U.S. Environmental Protection Agency, Office of Water, Washington, D.C.

Van Duzen River near Dinsmore (111VDC6485)



Latitude: 40.37064 Longitude: -123.49618

Collection Method: Hook and line

Date (s) of Collection: June 28 and August 2, 2011

Samplers: Dylan Service, Dustin Service, Billy Jakl, and Sean Mundell

| | Rainbow Trout | | | | | | | | | | | | | |
|---------|---------------|-----|-----|-----|-----|-----|-----|--|--|--|--|--|--|--|
| TL (mm) | 164 | 171 | 216 | 204 | 199 | 238 | 224 | | | | | | | |

South Fork Smith River near Goose Creek (103FSRGC)



Latitude: 41.68393 Longitude: -123.91666 Collection Method: Hook and line Date (s) of Collection: August 3, 2011 Samplers: Dylan Service, Dustin Service, and Billy Jakl

| | Rainbow Trout | | | | | | | | | | | | | |
|---------|---------------|-----|-----|-----|-----|-----|-----|-----|-----|-----|--|--|--|--|
| TL (mm) | 124 | 124 | 137 | 132 | 134 | 140 | 150 | 153 | 162 | 169 | | | | |
| TL (mm) | 169 | 163 | 178 | 185 | | | | | | | | | | |

Comments: The fish were native trout.

Mad River (Mad River Fish Hatchery) (109MADHAT)



Latitude: 40.85413 Longitude: -123.99074

Collection Method: Dip net

Date (s) of Collection: February 2, 2011

Samplers: Hatchery staff

| Steelhead Trout | | | | | | | | | | | | | |
|-----------------|-----|-----|-----|-----|-----|--|--|--|--|--|--|--|--|
| TL (mm) | 682 | 689 | 706 | 699 | 644 | | | | | | | | |

Eel River (Van Arsdale Fishing Counting Station) (111EELFCS)



Latitude: 39.38569 Longitude: -123.11677

Collection Method: Dip net

Date (s) of Collection: December 23, 2011

Samplers: Hatchery staff

| Chinook Salmon | | | | | | | | | | | |
|----------------|-----|-----|-----|-----|-----|--|--|--|--|--|--|
| TL (mm) | 520 | 530 | 510 | 550 | -88 | | | | | | |

Comments: One fish was damaged, no TL measured

Cold Creek at Potter Valley (114CCPOTV)



Latitude: 39.242091 Longitude: -123.117494

Collection Method: Backpack shocker and gill net

Date (s) of Collection: May 25, 2011

Samplers: Dylan Service and Dustin Service

| | Rainbow Trout | | | | | | | | | | | | | |
|---------|---------------|-----|-----|-----|-----|-----|-----|--|--|--|--|--|--|--|
| TL (mm) | 192 | 205 | 207 | 184 | 195 | 280 | 284 | | | | | | | |

Comments: All the trout were collected by backpack shocker

Russian River (Coyote Valley Dam Egg Collection) (114RURHAT)



Latitude: 39.19679 Longitude: -123.18668

Collection Method: Dip net

Date (s) of Collection: February 1, 2011

Samplers: Hatchery staff

| Steelhead Trout | | | | | | | | | | | | | |
|-----------------|-----|-----|-----|-----|-----|--|--|--|--|--|--|--|--|
| TL (mm) | 694 | 700 | 779 | 761 | 772 | | | | | | | | |

Laguna de Santa Rosa at Occidental Rd (114LDSROR)



Latitude: 38.428843 Longitude: -122.829693

Collection Method: Electro shocking boat

Date (s) of Collection: May 24, 2011

Samplers: Dylan Service and Dustin Service

| Largemouth bass | | | | | | | | | | | | | |
|-----------------|-----|-----|-----|-----|-----|-----|-----|-----|-----|-----|-----|--|--|
| TL (mm) | 210 | 245 | 283 | 262 | 309 | 325 | 316 | 308 | 308 | 409 | 410 | | |

| Carp | | | | | | | | | | | |
|---------|-----|-----|-----|-----|-----|--|--|--|--|--|--|
| TL (mm) | 495 | 455 | 444 | 525 | 515 | | | | | | |





Latitude: 41.92956 Longitude: -122.44210

Collection Method: Dip net

Date (s) of Collection: October 19, 2011

Samplers: Keith Pomeroy

| Chinook Salmon | | | | | | | | | | | | | |
|----------------|-----|-----|-----|-----|-----|--|--|--|--|--|--|--|--|
| TL (mm) | 672 | 606 | 711 | 632 | 626 | | | | | | | | |

Klamath River at Orlean (105KLAMOR)



Latitude: 41.28780 Longitude: -123.57038

Collection Method: Hook and line


Date (s) of Collection: August 1 & 3, 2011

Samplers: Dylan Service, Dustin Service, Billy Jakl, and Sean Mundell

| | | | | R | ainbow | v Trout | | | |
|---------|-----|-----|-----|-----|--------|---------|--|--|--|
| TL (mm) | 155 | 175 | 182 | 170 | 191 | 196 | | | |

Comments: The fish were native trout. We moved the site due to no fish at original site.

Trinity River at Willow Creek (106TRWILC)



Latitude: 40.68756 Longitude: -123.02768

Collection Method: Backpack electroshocker, Trap

Date (s) of Collection: June 27 & 29 and Various dates in August, 2011

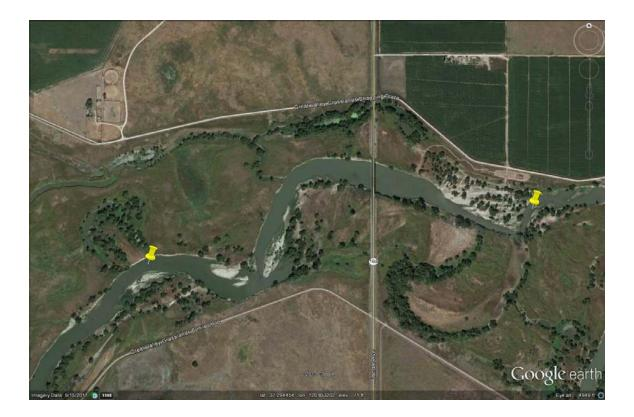
Samplers: Dylan Service and Dustin Service (June) ,DFG Trinity River Project staff (August)

| Brown Trout | | | | | | | | | | | |
|-------------|-----|-----|-----|-----|-----|--|--|--|--|--|--|
| TL (mm) | 350 | 400 | 390 | 400 | 390 | | | | | | |

| | | | Ra | ainbow Tr | out | | | |
|---------|-----|--|----|-----------|-----|--|--|--|
| TL (mm) | 175 | | | | | | | |

Comments: The brown trout were collected in August and the rainbow trout in June.

San Joaquin River at Lander Avenue (541MER522)



Latitude: 37.29300 Longitude: -120.85891

Collection Method: Electroshocking boat

Date (s) of Collection: May 16 and July 20, 2011

Samplers: Gary Ichikawa and Billy Jakl

| | | | | | Largemou | uth bass | | | | | |
|---------|-----|-----|-----|-----|----------|----------|-----|-----|-----|-----|--|
| TL (mm) | 232 | 235 | 256 | 276 | 295 | 324 | 360 | 364 | 456 | 480 | |
| TL (mm) | 494 | 319 | 314 | 370 | | | | | | | |

| | | | | | Car | р | | | |
|---------|-----|-----|-----|-----|-----|---|--|--|--|
| TL (mm) | 431 | 445 | 432 | 492 | | | | | |

Pit River at Big Bend (506SHA950)



Latitude: 41.02168 Longitude: -121.90407

Collection Method: Hook and line

Date (s) of Collection: August 22 & 23, 2011

Samplers: Dylan Service, Dustin Service and Billy Jakl

| Rainbow trout | | | | | | | | | | | |
|---------------|-----|-----|-----|-----|-----|--|--|--|--|--|--|
| TL (mm) | 253 | 241 | 241 | 236 | 221 | | | | | | |

| Sacramento pike minnow | | | | | | | | | | | | |
|------------------------|-----|-----|-----|-----|-----|-----|-----|--|--|--|--|--|
| TL (mm) | 259 | 205 | 174 | 136 | 140 | 286 | 191 | | | | | |

Comments: Rainbow trout were native fish

Fall River at Island Road near McArthur (526FRIRMA)



Latitude: 41.08862 Longitude: -121.49303

Collection Method: Electroshocking boat, hook and line

Date (s) of Collection: June 6 & July 11, 2011

Samplers: Dylan Service, Dustin Service, Darin Deel, Gary Ichikawa, and John Negrey

| Rainbow trout | | | | | | | | | | | |
|---------------|-----|-----|-----|-----|-----|-----|-----|--|--|--|--|
| TL (mm) | 309 | 345 | 361 | 353 | 345 | 387 | 462 | | | | |

| Sacramento sucker | | | | | | | | | | | |
|-------------------|-----|-----|-----|-----|-----|--|--|--|--|--|--|
| TL (mm) | 544 | 542 | 536 | 533 | 626 | | | | | | |

Comments: All fish were collected with the electroshocking boat in July

Hat Creek downstream Old Station (526HCRDOS)



Latitude: 40.73357 Longitude: -121.44147

Collection Method: Hook and line

Date (s) of Collection: June 7, 2011

Samplers: Dylan Service and Dustin Service

| Rainbow trout | | | | | | | | | | | | | |
|---------------|-----|-----|-----|-----|-----|--|--|--|--|--|--|--|--|
| TL (mm) | 301 | 257 | 272 | 249 | 256 | | | | | | | | |

McCloud River at Lower Falls below Fowlers Camp (505MRLFFC)



Latitude: 41.24427 Longitude: -122.02357

Collection Method: Hook and line

Date (s) of Collection: June 7 & July 12, 2011

Samplers: Dylan Service, Dustin Service, Gary Ichikawa, and John Negrey

| Rainbow trout | | | | | | | | | | | | |
|---------------|-----|-----|-----|-----|-----|-----|-----|--|--|--|--|--|
| TL (mm) | 255 | 319 | 282 | 305 | 311 | 176 | 232 | | | | | |

| | Brook trout | | | | | | | | | | | | |
|---------|-------------|-----|--|--|--|--|--|--|--|--|--|--|--|
| TL (mm) | 196 | 204 | | | | | | | | | | | |

Comments: The two brook trout and two small rainbow trout were collected at 41.24126,-122.02489.

Sacramento River near Castle Crags State Park (525SRCCSP)



Latitude: 41.14997 Longitude: -122.30735

Collection Method: Hook and line

Date (s) of Collection: July 12, 2011

Samplers: Gary Ichikawa, and John Negrey

| Rainbow trout | | | | | | | | | | | | | |
|---------------|-----|-----|-----|-----|-----|--|--|--|--|--|--|--|--|
| TL (mm) | 295 | 280 | 288 | 309 | 340 | | | | | | | | |

Sacramento River at Bend Bridge Near Red Bluff (508ADVSBB)



Latitude: 40.26002 Longitude: -122.22565

Collection Method: Electroshocking boat

Date (s) of Collection: May 16, 2011

Samplers: Dylan Service and Dustin Service

| Rainbow trout | | | | | | | | | | | | |
|---------------|-----|-----|-----|-----|-----|--|--|--|--|--|--|--|
| TL (mm) | 335 | 333 | 341 | 309 | 347 | | | | | | | |

| | Sacramento sucker | | | | | | | | | | | | | |
|---------|-------------------|-----|-----|-----|-----|--|--|--|--|--|--|--|--|--|
| TL (mm) | 445 | 479 | 495 | 465 | 421 | | | | | | | | | |

Sacramento River at Colusa near Bridge Street (520SACLSA)



Latitude: 39.21612 Longitude: -121.00967

Collection Method: Electroshocking boat

Date (s) of Collection: May 31, 2011

Samplers: Dylan Service and Dustin Service

| Striped bass | | | | | | | | | | | | | |
|--------------|-----|-----|-----|-----|-----|-----|-----|-----|-----|-----|--|--|--|
| TL (mm) | 244 | 248 | 351 | 366 | 571 | 516 | 529 | 554 | 560 | 573 | | | |

| | Carp | | | | | | | | | | | | |
|---------|------|-----|-----|-----|-----|--|--|--|--|--|--|--|--|
| TL (mm) | 389 | 376 | 384 | 411 | 402 | | | | | | | | |

Feather River upstream Yuba City (515FRUPYC)



Latitude: 39.33281 Longitude: -121.63268

Collection Method: Electroshocking boat

Date (s) of Collection: July 18, 2011

Samplers: Dylan Service and Dustin Service

| | Largemouth bass | | | | | | | | | | | | | |
|---------|-----------------|-----|-----|-----|-----|-----|-----|-----|-----|-----|-----|--|--|--|
| TL (mm) | 462 | 447 | 355 | 346 | 352 | 340 | 340 | 290 | 266 | 227 | 215 | | | |

| Sacramento sucker | | | | | | | | | | | | |
|-------------------|-----|-----|-----|-----|-----|--|--|--|--|--|--|--|
| TL (mm) | 439 | 462 | 459 | 470 | 466 | | | | | | | |

Sacramento River at RM44 (510INDM44)



Latitude: 38.43114 Longitude: -121.53341

Collection Method: Electroshocking boat

Date (s) of Collection: July 1, 2011

Samplers: Dylan Service and Dustin Service

| | Smallmouth bass | | | | | | | | | | | | | |
|---------|-----------------|-----|-----|-----|-----|-----|-----|-----|-----|-----|-----|--|--|--|
| TL (mm) | 202 | 249 | 263 | 271 | 317 | 312 | 359 | 361 | 376 | 411 | 420 | | | |

| | Sacramento sucker | | | | | | | | | | | | | |
|---------|-------------------|-----|-----|-----|-----|--|--|--|--|--|--|--|--|--|
| TL (mm) | 441 | 453 | 499 | 477 | 448 | | | | | | | | | |

San Joaquin River off Pt Antioch near fishing pier (510ST1492)



Latitude: 38.02830 Longitude: -121.77290

Collection Method: Electroshocking boat

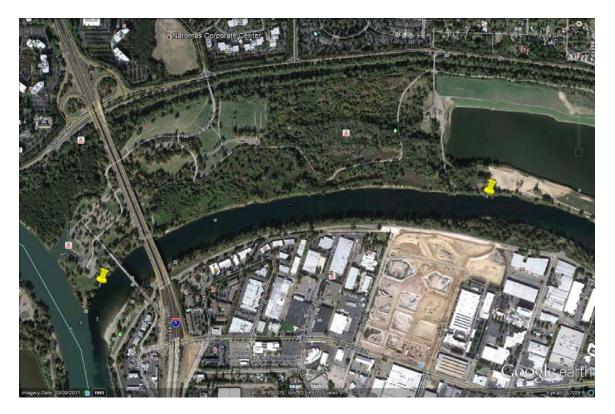
Date (s) of Collection: April 18 & 21, 2011

Samplers: Dylan Service and Dustin Service

| | | | | | Stri | ped bass | | | | | |
|---------|-----|-----|-----|-----|------|----------|-----|-----|-----|------|--|
| TL (mm) | 541 | 527 | 496 | 441 | 407 | 237 | 238 | 850 | 956 | 1074 | |
| TL (mm) | 794 | 803 | | | | | | | | | |

| Sacramento sucker | | | | | | | | | | | | | |
|-------------------|-----|-----|-----|-----|-----|--|--|--|--|--|--|--|--|
| TL (mm) | 410 | 450 | 410 | 445 | 466 | | | | | | | | |

American River @ Discovery Park (519AMNDVY)



Latitude: 38.59926 Longitude: -121.50773

Collection Method: Electroshocking boat

Date (s) of Collection: April 25 & September 19, 2011

Samplers: Dylan Service, Dustin Service, and John Negrey

| | | | |] | Largem | outh ba | ass | | | | |
|---------|-----|-----|-----|-----|--------|---------|-----|-----|-----|-----|--|
| TL (mm) | 190 | 189 | 272 | 289 | 317 | 341 | 318 | 315 | 403 | 463 | |
| TL (mm) | 438 | | | | | | | | | | |

| Sacramento sucker | | | | | | | | | | | | |
|-------------------|-----|-----|-----|-----|-----|--|--|--|--|--|--|--|
| TL (mm) | 475 | 446 | 376 | 397 | 451 | | | | | | | |

| Redear sunfish | | | | | | | | | | | | |
|----------------|-----|-----|-----|-----|-----|-----|--|--|--|--|--|--|
| TL (mm) | 214 | 190 | 186 | 168 | 171 | 166 | | | | | | |

Comments: All the fish were collected in September.

Spanish Creek at Oakland Camp Road crossing (518SPCOCR)



Latitude: 39.97456 Longitude: -120.90824

Collection Method: Hook and line

Date (s) of Collection: May 24 & July 27, 2011

Samplers: Gary Ichikawa, Billy Jakl, and Dustin Service

| Rainbow trout | | | | | | | | | | | | | |
|---------------|-----|-----|-----|-----|-----|-----|-----|--|--|--|--|--|--|
| TL (mm) | 185 | 178 | 177 | 185 | 222 | 222 | 235 | | | | | | |

Comments: Water levels were too high in May. All the fish were collected in July.

Feather River Middle Fork @ Sloat (518PLU901)



Latitude: 39.86041 Longitude: -120.72463

Collection Method: Hook and line


Date (s) of Collection: July 26 & 27, 2011

Samplers: Gary Ichikawa and Dustin Service

| Rainbow trout | | | | | | | | | | | | |
|---------------|-----|-----|-----|-----|-----|-----|-----|-----|--|--|--|--|
| TL (mm) | 284 | 292 | 251 | 181 | 160 | 258 | 242 | 196 | | | | |

| | Brown trout | | | | | | | | | | | | | |
|---------|-------------|-----|--|--|--|--|--|--|--|--|--|--|--|--|
| TL (mm) | 259 | 264 | | | | | | | | | | | | |

Warner Creek 30 (518SED030)



Latitude: 40.36666 Longitude: -121.30716

Collection Method: Hook and line

Date (s) of Collection: July 26 & August 23 & 24, 2011

Samplers: Billy Jakl, Sean Mundell, Dylan Service and Dustin Service

| Rainbow trout | | | | | | | | | | | | | |
|---------------|-----|-----|-----|-----|-----|-----|-----|--|--|--|--|--|--|
| TL (mm) | 350 | 229 | 207 | 198 | 210 | 183 | 144 | | | | | | |

| | Brown trout | | | | | | | | | | | | |
|---------|-------------|-----|-----|--|--|--|--|--|--|--|--|--|--|
| TL (mm) | 132 | 131 | 114 | | | | | | | | | | |

Jamison Creek 82 (518SED082)



Latitude: 40.36666 Longitude: -121.30716

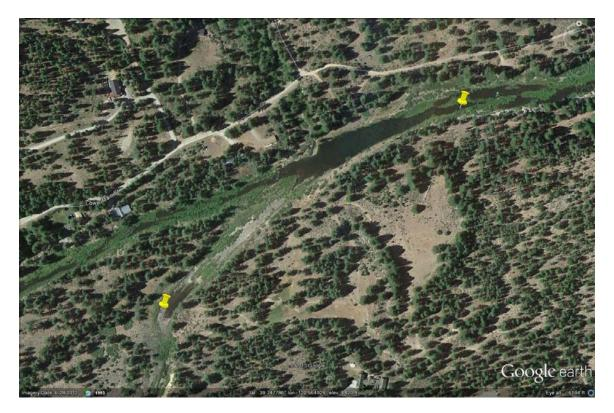
Collection Method: Hook and line, backpack electroshocker

Date (s) of Collection: May 23 & July 26 & 27, 2011

Samplers: Gary Ichikawa, Billy Jakl, and Dustin Service

| | Rainbow trout | | | | | | | | | | | | | |
|---------|---------------|--|--|--|--|--|--|--|--|--|--|--|--|--|
| TL (mm) | 168 | | | | | | | | | | | | | |

Feather River, Middle Fork upstream Clio (518MFFRUC)



Latitude: 39.74654 Longitude: -120.56721

Collection Method: Hook and line

Date (s) of Collection: May 23, 2011

Samplers: Gary Ichikawa and Billy Jakl

| Rainbow trout | | | | | | | | | | | | | |
|---------------|-----|-----|-----|-----|-----|--|--|--|--|--|--|--|--|
| TL (mm) | 314 | 289 | 241 | 236 | 284 | | | | | | | | |

| | Largemouth bass | | | | | | | | | | | | |
|---------|-----------------|-----|--|--|--|--|--|--|--|--|--|--|--|
| TL (mm) | 302 | 251 | | | | | | | | | | | |

| | | | Sı | nallmout | h bass | | | |
|---------|-----|--|----|----------|--------|--|--|--|
| TL (mm) | 205 | | | | | | | |

| Brook trout | | | | | | | | | | | | |
|-------------|-----|-----|--|--|--|--|--|--|--|--|--|--|
| TL (mm) | 177 | 168 | | | | | | | | | | |

Feather River, North Fork above Beldon Bridge (518NFFRBB)



Latitude: 40.01388 Longitude: -121.22560


Collection Method: Hook and line, backpack shocker, gill net

Date (s) of Collection: July 25, 27, 28, August 24, and September 20, 2011

Samplers: Dylan Service, Dustin Service, John Negrey, Sean Mundell, and Billy Jakl

| | Rainbow trout | | | | | | | | | | | | | |
|---------|---------------|-----|-----|-----|-----|-----|-----|-----|-----|-----|--|--|--|--|
| TL (mm) | 234 | 234 | 265 | 300 | 337 | 389 | 380 | 302 | 220 | 218 | | | | |

Yuba River, South Fork above Canyon Creek (517YRSFNW)



Latitude: 39.36039 Longitude: -120.74963

Collection Method: Hook and line, gill net

Date (s) of Collection: July 19, 2011

Samplers: Dylan Service and Dustin Service

| | Rainbow trout | | | | | | | | | | | | | | |
|---------|---------------|-----|-----|-----|-----|-----|-----|--|--|--|--|--|--|--|--|
| TL (mm) | 205 | 215 | 215 | 210 | 272 | 275 | 286 | | | | | | | | |
| | | | | | | | | | | | | | | | |

Yuba River South Fork upstream Lake Spaulding (517YRSFLS)



Latitude: 39.32098 Longitude: -120.37768

Collection Method: Hook and line, backpack shocker

Date (s) of Collection: July 20, 27 & August 22, 2011

Samplers: Dylan Service, Gary Ichikawa, John Negrey, Sean Mundell and Dustin Service

| Brook trout | | | | | | | | | | | | | |
|-------------|-----|-----|-----|-----|-----|-----|-----|-----|-----|-----|--|--|--|
| TL (mm) | 154 | 155 | 172 | 161 | 154 | 145 | 141 | 231 | 198 | 200 | | | |

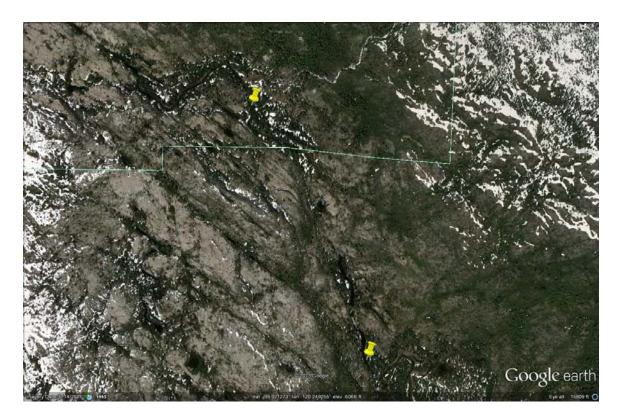
| California roach | | | | | | | | | | | | | |
|------------------|-----|-----|-----|-----|--|--|--|--|--|--|--|--|--|
| TL (mm) | 130 | 126 | 125 | 152 | | | | | | | | | |

| | | | J | Yellow pe | rch | | | |
|---------|-----|--|---|------------------|-----|--|--|--|
| TL (mm) | 165 | | | | | | | |

| | Brown trout | | | | | | | | | | | | | |
|---------|-------------|--|--|--|--|--|--|--|--|--|--|--|--|--|
| TL (mm) | 200 | | | | | | | | | | | | | |

| Channel catfish | | | | | | | | | | | | | |
|-----------------|-----|--|--|--|--|--|--|--|--|--|--|--|--|
| TL (mm) | 125 | | | | | | | | | | | | |

Rubicon River downstream Rubicon Springs (514RRRUBS)



Latitude: 39.02698 Longitude: -120.25342

Collection Method: Hook and line

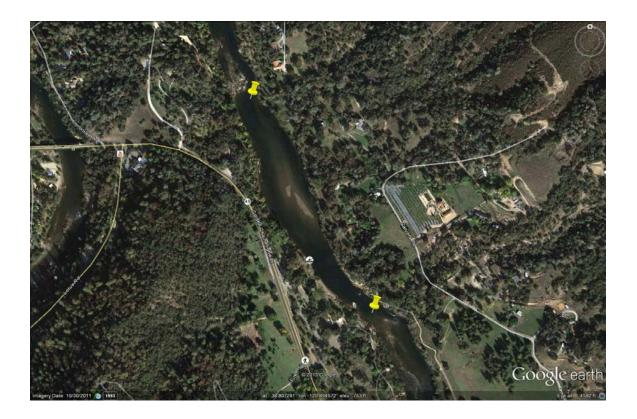
Date (s) of Collection: July 20, 27 & August 22, 2011

Samplers: Dylan Service, Gary Ichikawa, John Negrey, and Dustin Service

| | Brook trout | | | | | | | | | | | | | |
|---------|-------------|--|--|--|--|--|--|--|--|--|--|--|--|--|
| TL (mm) | 217 | | | | | | | | | | | | | |

| | Rainbow trout | | | | | | | | | | | | | |
|---------|---------------|--|--|--|--|--|--|--|--|--|--|--|--|--|
| TL (mm) | 152 | | | | | | | | | | | | | |

American River, South Fork at Coloma (514ARSFCL)



Latitude: 38.80513 Longitude: -120.89314

Collection Method: Hook and line, electroshocking boat

Date (s) of Collection: June 14, 15, & 30, 2011

Samplers: Gary Ichikawa, John Negrey, and Dylan Service

| | Rainbow trout | | | | | | | | | | | | | |
|---------|---------------|-----|-----|-----|-----|--|--|--|--|--|--|--|--|--|
| TL (mm) | 342 | 336 | 258 | 260 | 267 | | | | | | | | | |

| | Brown trout | | | | | | | | | | | | | |
|---------|-------------|-----|-----|--|--|--|--|--|--|--|--|--|--|--|
| TL (mm) | 212 | 198 | 196 | | | | | | | | | | | |

| | Sacramento pike minnow | | | | | | | | | | | | | |
|---------|------------------------|-----|-----|-----|-----|--|--|--|--|--|--|--|--|--|
| TL (mm) | 395 | 381 | 435 | 400 | 392 | | | | | | | | | |

| Sacramento sucker | | | | | | | | | | | |
|-------------------|-----|-----|-----|-----|-----|--|--|--|--|--|--|
| TL (mm) | 491 | 505 | 441 | 442 | 425 | | | | | | |

Comments: All the fish were collected on June 30^{th} by electroshocking. **Back to Table**

San Joaquin River at Vernalis (541INDVRN)



Latitude: 37.66691 Longitude: -121.25314

Collection Method: Electroshocking boat

Date (s) of Collection: May 16, 2011

Samplers: Gary Ichikawa, and Billy Jakl

| | | | | | Largem | outh bass | 5 | | | | |
|---------|-----|-----|-----|-----|--------|-----------|-----|-----|-----|-----|-----|
| TL (mm) | 234 | 215 | 234 | 257 | 341 | 315 | 328 | 384 | 390 | 445 | 461 |

| | | | | | (| Carp | | | |
|---------|-----|-----|-----|------|-----|------|--|--|--|
| TL (mm) | 684 | 580 | 640 | 6464 | 609 | | | | |

Mokelumne River near I-5 (544MOKNH5)



Latitude: 38.25494 Longitude: -121.43745

Collection Method: Electroshocking boat

Date (s) of Collection: April 26, May 17, & July 21,2011

Samplers: Gary Ichikawa, Dylan Service, Dustin Service, Jennifer Salisbury, and Billy Jakl

| | | | | | Larger | nouth bas | S | | | | |
|---------|-----|-----|-----|-----|--------|-----------|-----|-----|-----|-----|-----|
| TL (mm) | 506 | 450 | 395 | 391 | 332 | 326 | 205 | 203 | 399 | 385 | 260 |

| | | | | | Rain | bow trout | | | |
|---------|-----|-----|-----|-----|------|-----------|--|--|--|
| TL (mm) | 370 | 352 | 366 | 313 | 316 | | | | |

| | | | | Striped b | Dass | | | |
|---------|-----|-----|--|-----------|------|--|--|--|
| TL (mm) | 505 | 625 | | | | | | |

| | Sacramento sucker | | | | | | | | | | | | | |
|---------|-------------------|-----|-----|-----|-----|--|--|--|--|--|--|--|--|--|
| TL (mm) | 488 | 436 | 472 | 485 | 488 | | | | | | | | | |

| | Channel catfish | | | | | White catfish | | | | | | | |
|---------|-----------------|--|--|--|---------|---------------|-----|-----|-----|-----|--|--|--|
| TL (mm) | 498 | | | | TL (mm) | 331 | 580 | 640 | 646 | 609 | | | |

San Joaquin R at Louis Park (544LSAC12)



Latitude: 37.95601 Longitude: -121.34730

Collection Method: Electroshocking boat

Date (s) of Collection: April 20,2011

Samplers: Dylan Service and Dustin Service

| | | | | | Larger | nouth bas | SS | | | | |
|---------|-----|-----|-----|-----|--------|-----------|-----|-----|-----|-----|-----|
| TL (mm) | 580 | 572 | 322 | 360 | 354 | 359 | 331 | 209 | 235 | 296 | 295 |

| | White catfish | | | | | | | | | | | | | | |
|---------|---------------|-----|-----|-----|-----|--|--|--|--|--|--|--|--|--|--|
| TL (mm) | 403 | 337 | 315 | 309 | 317 | | | | | | | | | | |

Middle River near Empire Cut (544MREMPC)



Latitude: 37.96278 Longitude: -121.53193

Collection Method: Electroshocking boat

Date (s) of Collection: April 19,2011

Samplers: Dylan Service and Dustin Service

| | | | | | Larger | nouth bas | SS | | | | |
|---------|-----|-----|-----|-----|--------|-----------|-----|-----|-----|-----|-----|
| TL (mm) | 295 | 305 | 219 | 205 | 505 | 537 | 382 | 347 | 330 | 349 | 394 |

| | | | | | (| Carp | | | |
|---------|-----|-----|-----|-----|-----|------|--|--|--|
| TL (mm) | 680 | 776 | 735 | 879 | 856 | | | | |

Mokelumne River Fish Hatchery (531ADVMOK)



Latitude: 38.22540 Longitude: -121.02562

Collection Method: Dip net

Date (s) of Collection: February 10, 2011 & January 5, 2012

Samplers: Hatchery staff

| | | | Chinook salmon | | | | | | | | | | | | | | |
|---------|-----|-----|----------------|-----|-----|--|--|--|--|--|--|--|--|--|--|--|--|
| TL (mm) | 795 | 855 | 815 | 714 | 842 | | | | | | | | | | | | |

| Steelhead trout | | | | | | | | | | | | |
|-----------------|-----|-----|-----|-----|-----|--|--|--|--|--|--|--|
| TL (mm) | 522 | 499 | 485 | 531 | 500 | | | | | | | |

San Joaquin River, Middle Fork near Agnew Meadows (540SJRMFA)



Latitude: 37.65025 Longitude: -119.075156

Collection Method: Hook and line


Date (s) of Collection: August 10, 2011

Samplers: Dylan Service and Dustin Service

| Rainbow trout | | | | | | | | | | | | | |
|---------------|-----|-----|-----|-----|-----|-----|-----|-----|-----|--|--|--|--|
| TL (mm) | 259 | 260 | 278 | 282 | 260 | 243 | 199 | 204 | 192 | | | | |

| Brown trout | | | | | | | | | | | | | |
|-------------|-----|-----|-----|-----|--|--|--|--|--|--|--|--|--|
| TL (mm) | 180 | 202 | 191 | 172 | | | | | | | | | |

Merced River at El Portal Foresta Road (537MCRAEP)



Latitude: 37.66938 Longitude: -119.81729

Collection Method: Hook and line

Date (s) of Collection: September 6, 2011

Samplers: Gary Ichikawa and Billy Jakl

| Rainbow trout | | | | | | | | | | | | | |
|---------------|-----|-----|-----|-----|-----|--|--|--|--|--|--|--|--|
| TL (mm) | 213 | 260 | 262 | 406 | 392 | | | | | | | | |

Merced River below Briceburg Bridge (537MCRBBB)



Latitude: 37.600211 Longitude: -119.97961

Collection Method: Hook and line

Date (s) of Collection: August 8, September 6, & October 4, 2011

Samplers: Dylan Service and Dustin Service

| | Rainbow trout | | | | | | | | | | | | | |
|---------|---------------|-----|-----|-----|-----|-----|-----|-----|-----|-----|--|--|--|--|
| TL (mm) | 324 | 377 | 348 | 396 | 388 | 250 | 240 | 275 | 263 | 292 | | | | |
| TL (mm) | 217 | 237 | | | | | | | | | | | | |

| Smallmouth bass | | | | | | | | | | | | | |
|-----------------|-----|-----|-----|-----|-----|-----|-----|-----|-----|--|--|--|--|
| TL (mm) | 187 | 219 | 222 | 234 | 243 | 231 | 224 | 235 | 215 | | | | |

Comments: Most of the trout were collected in October and all of the bass were collected in September.

Tuolumne River below Forest Route 1N07 Bridge (536TRCHEC)



Latitude: 37.87545 Longitude: -119.96284

Collection Method: Hook and line

Date (s) of Collection: August 15 & 17, 2011

Samplers: Dylan Service, Gary Ichikawa, Chandler Ichikawa, and Dustin Service

| | Rainbow trout | | | | | | | | | | | | | |
|---------|---------------|-----|-----|-----|-----|-----|-----|-----|-----|-----|--|--|--|--|
| TL (mm) | 285 | 208 | 227 | 170 | 174 | 156 | 316 | 272 | 267 | 237 | | | | |
| TL (mm) | 215 | 162 | 155 | 141 | | | | | | | | | | |

| | Brown trout | | | | | | | | | | | | | |
|---------|-------------|-----|--|--|--|--|--|--|--|--|--|--|--|--|
| TL (mm) | 173 | 246 | | | | | | | | | | | | |

Cosumnes River, Middle Fork at Pi Pi (532MFCRPP)



Latitude: 38.56789 Longitude: -120.44676

Collection Method: Hook and line and backpack shocker

Date (s) of Collection: August 16 & 23, 2011

Samplers: Gary Ichikawa, Chandler Ichikawa, Sean Mundell, and John Negrey

| Rainbow trout | | | | | | | | | | | | |
|---------------|-----|-----|-----|-----|-----|-----|-----|--|--|--|--|--|
| TL (mm) | 130 | 131 | 131 | 160 | 168 | 171 | 212 | | | | | |

Comments: Rainbow trout were native fish.

Kern River Below Fairview Campground (554KRBFVC)



Latitude: 35.89747 Longitude: -118.46742

Collection Method: Hook and line and backpack shocker

Date (s) of Collection: April 19 & July 12, 2011

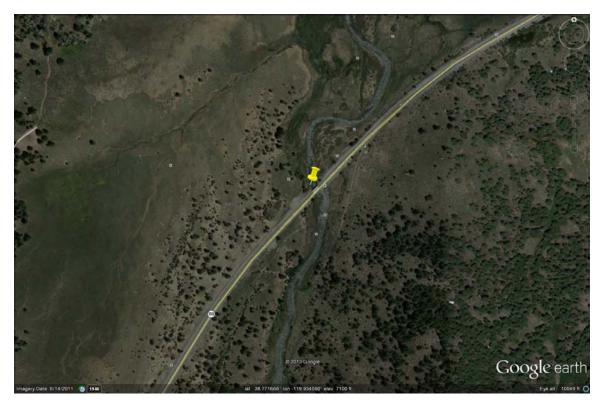
Samplers: Dylan Service, Dustin Service, and Guy Jeans

| | | | | | Rainb | ow trout | | | |
|---------|-----|-----|-----|-----|-------|----------|--|--|--|
| TL (mm) | 251 | 263 | 267 | 269 | 267 | | | | |

| | Sacramento sucker | | | | | | | | | | | | | |
|---------|-------------------|-----|--|--|--|--|--|--|--|--|--|--|--|--|
| TL (mm) | 332 | 351 | | | | | | | | | | | | |

Comments: All fished collected in July with hook and line.

West Fork Carson River, at HWY 89 (Hope Valley) (633WCR004)



Latitude: 38.77196 Longitude: -119.93439

Collection Method: Hook and line

Date (s) of Collection: August 15, 2011

Samplers: Gary Ichikawa and Chandler Ichikawa

| | | | | | Rainb | ow trout | | | |
|---------|-----|-----|-----|-----|-------|----------|--|--|--|
| TL (mm) | 267 | 268 | 281 | 328 | 298 | | | | |

Middle Truckee River, Below Canyon 24 (635MTR001)



Latitude: 39.42215 Longitude: -120.03343

Collection Method: Hook and line

Date (s) of Collection: August 3, 4, 23, September 20 & 21, 2011


Samplers: Dylan Service, Dustin Service, Gary Ichikawa, Sean Mundell, and John Negrey

| | Rainbow trout | | | | | | | | | | | | |
|---------|---------------|-----|-----|-----|-----|--|--|--|--|--|--|--|--|
| TL (mm) | 233 | 225 | 220 | 271 | 325 | | | | | | | | |

| Brown trout | | | | | | | | | | | | | |
|-------------|-----|-----|-----|-----|-----|-----|-----|-----|-----|-----|--|--|--|
| TL (mm) | 292 | 254 | 224 | 195 | 204 | 210 | 192 | 174 | 181 | 196 | | | |

Comments: All fished collected were native trout

Carson River, East Fork upstream of Hangman's Bridge (632ECR009)



Latitude: 38.65075 Longitude: -119.72537

Collection Method: Hook and line

Date (s) of Collection: August 15, 2011

Samplers: Gary Ichikawa and Chandler Ichikawa

| | Rainbow trout | | | | | | | | | | | | | |
|---------|---------------|-----|-----|-----|-----|--|--|--|--|--|--|--|--|--|
| TL (mm) | 240 | 248 | 261 | 270 | 288 | | | | | | | | | |

East Walker River below Bridgeport Reservoir (630EWK002)



Latitude: 38.32684 Longitude: -119.21276

Collection Method: Hook and line and backpack shocker

Date (s) of Collection: August 8, 30, September 6, 7 & 8, 2011

Samplers: Dylan Service, Dustin Service, Gary Ichikawa, and Billy Jakl

| | Rainbow trout | | | | | | | | | | | | | |
|---------|---------------|--|--|--|--|--|--|--|--|--|--|--|--|--|
| TL (mm) | 461 | | | | | | | | | | | | | |

| | Sacramento blackfish | | | | | | | | | | | | | | |
|---------|----------------------|-----|-----|-----|-----|-----|--|--|--|--|--|--|--|--|--|
| TL (mm) | 310 | 284 | 307 | 272 | 310 | 343 | | | | | | | | | |

Comments: A lot of sub-legal (18 inches) trout caught.

Virginia Cr, below Willow Springs (at USGS gage) (630VIR004)



Latitude: 38.191366 Longitude: -119.208849

Collection Method: Hook and line and backpack shocker

Date (s) of Collection: August 9, 2011

Samplers: Dylan Service and Dustin Service

| | Rainbow trout | | | | | | | | | | | |
|---------|---------------|-----|-----|-----|-----|-----|--|--|--|--|--|--|
| TL (mm) | 229 | 246 | 285 | 270 | 255 | 271 | | | | | | |

| Sacramento sucker | | | | | | | | | | | | | |
|-------------------|-----|-----|-----|-----|-----|-----|-----|-----|-----|-----|-----|--|--|
| TL (mm) | 140 | 117 | 145 | 132 | 130 | 117 | 107 | 127 | 122 | 133 | 114 | | |

| Brown trout | | | | | | | | | | | | |
|-------------|-----|-----|--|--|--|--|--|--|--|--|--|--|
| TL (mm) | 140 | 136 | | | | | | | | | | |

Comments: The trout were caught by hook and line and suckers caught by backpack shocker.

West Walker River, near Chris Flat Campground (631WWK011)



Latitude: 38.38087 Longitude: -119.44959

Collection Method: Hook and line

Date (s) of Collection: August 16, 2011

Samplers: Dylan Service, Dustin Service, Gary Ichikawa, and Chandler Ichikawa

| Rainbow trout | | | | | | | | | | | | |
|---------------|-----|-----|-----|-----|-----|-----|--|--|--|--|--|--|
| TL (mm) | 309 | 271 | 265 | 232 | 266 | 259 | | | | | | |

Susan River above Jensen Slough (637CE0143)



Latitude: 40.41350 Longitude: -120.65224

Collection Method: Hook and line and backpack shocker

Date (s) of Collection: July 26 and 27, 2011

Samplers: Billy Jakl and Sean Mundell

| | | | | | Brow | n trout | | | | |
|---------|-----|-----|-----|-----|------|---------|-----|-----|--|--|
| TL (mm) | 330 | 173 | 185 | 190 | 172 | 160 | 248 | 270 | | |

Buckeye Cr, above Eagle Cr (above campground) (630BUC003)



Latitude: 38.23715 Longitude: -119.35800

Collection Method: Hook and line

Date (s) of Collection: August 16, 2011

Samplers: Dylan Service and Dustin Service

| Rainbow trout | | | | | | | | | | | | | |
|---------------|-----|-----|-----|-----|-----|-----|-----|--|--|--|--|--|--|
| TL (mm) | 283 | 263 | 285 | 251 | 281 | 280 | 192 | | | | | | |

Lee Vining Cr, at Moraine Camp (601LVC001)



Latitude: 37.93292 Longitude: -119.178400


Collection Method: Hook and line

Date (s) of Collection: August 8 & 9, 2011

Samplers: Dylan Service and Dustin Service

| Rainbow trout | | | | | | | | | | | | |
|---------------|-----|-----|-----|-----|-----|-----|-----|-----|-----|--|--|--|
| TL (mm) | 320 | 282 | 290 | 275 | 229 | 196 | 292 | 212 | 205 | | | |

| | Brown trout | | | | | | | | | | | | |
|---------|-------------|--|--|--|--|--|--|--|--|--|--|--|--|
| TL (mm) | 263 | | | | | | | | | | | | |



Latitude: 37.397326 Longitude: -118.355167

Collection Method: Hook and line

Date (s) of Collection: August 8 & 9, 2011

Samplers: Dylan Service and Dustin Service

| Rainbow trout | | | | | | | | | | | | |
|---------------|-----|-----|-----|-----|-----|--|--|--|--|--|--|--|
| TL (mm) | 240 | 259 | 273 | 274 | 276 | | | | | | | |

Bishop Creek below Bishop Park Campground (603BSP009)



Latitude: 37.245602 Longitude: -118.587104

Collection Method: Hook and line

Date (s) of Collection: July 13, 2011

Samplers: Dylan Service and Dustin Service

| | Rainbow trout | | | | | | | | | | | | |
|---------|---------------|-----|-----|-----|-----|-----|--|--|--|--|--|--|--|
| TL (mm) | 272 | 282 | 293 | 314 | 316 | 315 | | | | | | | |

| | Brown trout | | | | | | | | | | | | |
|---------|-------------|-----|-----|-----|-----|-----|--|--|--|--|--|--|--|
| TL (mm) | 199 | 202 | 207 | 227 | 227 | 259 | | | | | | | |

Big Pine Creek above Big Pine Campground (603BIG005)



Latitude: 37.2125004 Longitude: -118.437480


Collection Method: Hook and line

Date (s) of Collection: July 12, 2011

Samplers: Dylan Service and Dustin Service

| | Rainbow trout | | | | | | | | | | | | | |
|---------|---------------|-----|-----|-----|-----|--|--|--|--|--|--|--|--|--|
| TL (mm) | 261 | 264 | 297 | 304 | 319 | | | | | | | | | |

Independence Creek at Grays Meadow Campground (603IND005)



Latitude: 36.78393 Longitude: -118.292293

Collection Method: Hook and line and backpack shocker

Date (s) of Collection: June 14, 2011

Samplers: Dylan Service and Dustin Service

| Rainbow trout | | | | | | | | | | | | |
|---------------|-----|-----|-----|-----|--|--|--|--|--|--|--|--|
| TL (mm) | 357 | 324 | 306 | 297 | | | | | | | | |

| | Brown trout | | | | | | | | | | | | |
|---------|-------------|-----|-----|--|--|--|--|--|--|--|--|--|--|
| TL (mm) | 231 | 167 | 162 | | | | | | | | | | |

Comments: All fish collected with backpack shocker.

Lone Pine Creek at Whitney Portal Campground (603LPC005)



Latitude: 36.58839 Longitude: -118.23171

Collection Method: Hook and line and backpack shocker

Date (s) of Collection: June 13 & 14, 2011

Samplers: Dylan Service and Dustin Service

| | Rainbow trout | | | | | | | | | | | | |
|---------|---------------|-----|-----|-----|-----|--|--|--|--|--|--|--|--|
| TL (mm) | 245 | 261 | 264 | 301 | 334 | | | | | | | | |

| | Brown trout | | | | | | | | | | | | |
|---------|-------------|-----|-----|-----|-----|-----|--|--|--|--|--|--|--|
| TL (mm) | 156 | 179 | 178 | 200 | 212 | 245 | | | | | | | |

Comments: All fish collected with backpack shocker.

Colorado River at Blythe (715CRBLYT)



Latitude: 33.77359 Longitude: -114.50886

Collection Method: Electroshocking boat

Date (s) of Collection: May 10, 2011

Samplers: Dylan Service and Dustin Service

| | Largemouth bass | | | | | | | | | | | | | |
|---------|-----------------|-----|-----|-----|-----|-----|-----|-----|-----|-----|-----|--|--|--|
| TL (mm) | 380 | 410 | 370 | 335 | 402 | 492 | 465 | 280 | 295 | 230 | 242 | | | |

| Carp | | | | | | | | | | | |
|---------|-----|-----|-----|-----|-----|--|--|--|--|--|--|
| TL (mm) | 575 | 665 | 565 | 583 | 650 | | | | | | |

Santa Ana River Northwest of South Fork Campgrounds (801SARERL)



Latitude: 34.17514 Longitude: -116.83923

Collection Method: Backpack shocker

Date (s) of Collection: April 4 & 5, 2011

Samplers: Billy Jakl and Sean Mundell

| Brook trout | | | | | | | | | | | | |
|-------------|-----|-----|-----|-----|-----|-----|-----|-----|-----|-----|-----|--|
| TL (mm) | 157 | 165 | 165 | 178 | 175 | 180 | 186 | 192 | 228 | 233 | 240 | |

| Rainbow trout | | | | | | | | | | | | | |
|---------------|-----|-----|-----|--|--|--|--|--|--|--|--|--|--|
| TL (mm) | 262 | 272 | 245 | | | | | | | | | | |

Mokelumne River, NF below Grouse Cr (532PS0050)



Latitude: 38.53712 Longitude: -119.89982

Collection Method: Backpack shocker

Date (s) of Collection: September 14, 2011

Samplers: Dylan Service and Dustin Service

| Rainbow trout | | | | | | | | | | | | |
|---------------|-----|--|--|--|--|--|--|--|--|--|--|--|
| TL (mm) | 168 | | | | | | | | | | | |

| Brook trout | | | | | | | | | | | | | |
|-------------|-----|-----|-----|-----|-----|-----|-----|-----|-----|-----|-----|--|--|
| TL (mm) | 195 | 200 | 192 | 170 | 182 | 191 | 166 | 185 | 179 | 176 | 169 | | |

American River, Silver Fork (514SFARKB)



Latitude: 38.75409 Longitude: -120.26976

Collection Method: Hook and line and backpack shocker

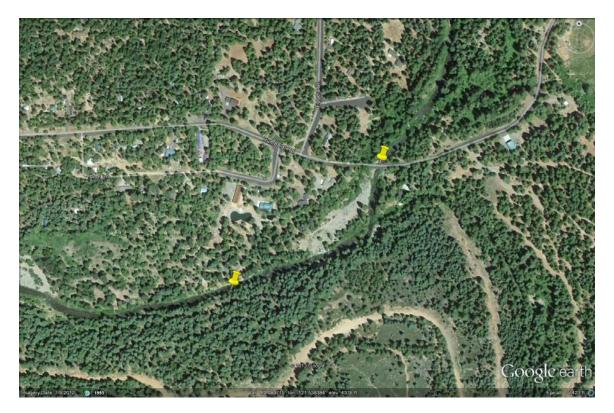
Date (s) of Collection: September 12 & 13, 2011

Samplers: Dylan Service and Dustin Service

| Rainbow trout | | | | | | | | | | | | | |
|---------------|-----|-----|-----|-----|-----|-----|-----|-----|-----|--|--|--|--|
| TL (mm) | 206 | 192 | 172 | 173 | 130 | 192 | 185 | 153 | 181 | | | | |

Comments: All fish were native and collected by hook and line. **Back to Table**

Butte Creek near Butte Meadows (521BUTCRK)



Latitude: 40.08147 Longitude: -121.53684

Collection Method: Hook and line

Date (s) of Collection: October 10 & 11, 2011

Samplers: Dylan Service and Dustin Service

| Rainbow trout | | | | | | | | | | | | | |
|---------------|-----|-----|-----|-----|-----|-----|-----|-----|-----|-----|--|--|--|
| TL (mm) | 240 | 218 | 172 | 173 | 171 | 162 | 160 | 243 | 196 | 183 | | | |

Comments: All fished collected were native trout

Mokelumne River u/s Pardee Reservoir (532MRUPRE)



Latitude: 38.340941 Longitude: -120.636857

Collection Method: Hook and line

Date (s) of Collection: October 17, 2011

Samplers: Dylan Service, Dustin Service, Gary Ichikawa, and John Negrey

| Rainbow trout | | | | | | | | | | | | | |
|---------------|-----|-----|-----|-----|-----|--|--|--|--|--|--|--|--|
| TL (mm) | 271 | 298 | 302 | 305 | 320 | | | | | | | | |