Cruise Report for the Surface Waters Ambient Monitoring Program (SWAMP) Bioaccumulation of Mercury in Sport Fish and Small Prey Fish in California Lakes and Reservoirs with Low Concentrations of Contaminants in Sport Fish.

Sampling Dates: May 5- December 9, 2014

Written by: Gary Ichikawa CDFW/Marine Pollution Studies Laboratory at Moss Landing Marine Laboratories

1.0 Introduction

This work was performed as part of the State Water Resources Control Board's Surface Water Ambient Monitoring Program (SWAMP).

Oversight for this Project was provided by the SWAMP Roundtable. The Roundtable is composed of State and Regional Water Board staff and representatives from other agencies and organizations including USEPA, the California Department of Fish and Wildlife, the California Office of Environmental Health Hazard Assessment, and the University of California. Interested parties, including members of other agencies, consultants, and other stakeholders are also welcome to participate.

The Roundtable has formed a subcommittee, the Bioaccumulation Oversight Group (BOG), which focuses on bioaccumulation monitoring. The BOG is composed of State and Regional Water Board staff and representatives from other agencies and organizations including USEPA, the Department of Fish and Wildlife, the Office of Environmental Health Hazard Assessment, and the San Francisco Estuary Institute. The members of the BOG individually and collectively possess extensive experience with bioaccumulation monitoring.

The BOG has also convened a Bioaccumulation Peer Review Panel that is providing programmatic evaluation and review of specific deliverables emanating from this Project, including this Sampling Plan. The members of the Panel are internationally recognized authorities on bioaccumulation monitoring.

Twenty-four lakes and reservoirs were selected from the BOG two-year screening survey of bioaccumulation in sport fish of California lakes and reservoirs (2007 and 2008). The selected subset of lakes was identified as having relatively low concentrations of contaminants in the 2007-8 survey. The same basic design used in the 2007-8 survey will be repeated, as the goal is to obtain confirmation of the earlier results.

The goal of this study is to identify lakes and reservoirs with relatively low concentrations of contaminants. Given this goal, the study is focusing on indicator species that tend to accumulate the highest concentrations of the contaminants of concern - if these species have low concentrations, then, it is likely that the food web in general has a low degree of contamination. Different contaminants tend to reach their highest concentrations in different species. Methylmercury

biomagnifies primarily through its accumulation in muscle tissue, so top predators such as largemouth bass tend to have the highest concentrations. In contrast, although the organic contaminants of concern biomagnify, they do so primarily through accumulation in lipids. Concentrations of organics are therefore influenced by the lipid content of the species, with species that are higher in lipid having higher concentrations. Bottom-feeding species such as channel catfish and common carp tend to have the highest lipid concentrations in their muscle tissue, and therefore usually have the highest concentrations of organics.

Consequently, this study will target, where possible, two indicator species at each location: 1) a top predator (e.g., largemouth bass) as a mercury indicator, and 2) a high-lipid, bottom-feeding species (e.g., channel catfish, common carp) as an organics indicator.

Some lakes, particularly high elevation lakes, may have only one abundant top trophic level species (e.g., rainbow trout). In these cases in the 2007-2008 survey, the one species present was often sampled as an indicator of all the target analytes. In contrast, in this study a greater effort (more hours spent fishing per lake) will be made to collect both mercury and organics indicator species.

Prey fish (25-100 mm, total length) will be sampled using traps, seines, electro shocking and dip nets from shoreline areas adjacent to the locations where sport fish are collected. Ten individuals each from three different prey fish species will be sampled from each lake. We will target the following primary prey fish target species at all lakes: inland silversides, young-of-the-year largemouth bass, young-of-the-year bluegill, and threadfin shad. Other species that are within the target size range may be collected if the primary targets are not available. Efforts will be made to sample the same species across all lakes, and when not possible fish that overlap in trophic guilds will be sampled. Extra species of fish in the correct size ranges will be retained, and decisions from the BOG will be made on species to analyze for mercury after all fish are collected each year.

Additionally, water samples will be taken with the aim of obtaining information that is representative of the lake and where the sport fish are accumulating their mercury. Three locations will be sampled in each lake. At each location, near-surface (0.1 m depth) and near-bottom (0.5 m off the bottom) grab samples will be collected and analyzed for unfiltered total mercury, unfiltered methylmercury, DOC, sulfate, and chlorophyll a. If the lake has major tributary arms, then each of the arms will be sampled. If the lake has coves where the majority of the fish reside, these will be sampled. Depth profiles will be collected at each location using probes for temperature, conductivity, pH, dissolved oxygen, redox, and chlorophyll.

Sediment grab samples (top 2 cm) will be collected in the three water locations of each lake using a clam shell sediment grab. Sediment samples will be analyzed for total mercury and total organic carbon (TOC).

The State Water Quality Control Board (SWQCB) work was authorized via FY 13-14 in support of Work Order 13SWBG01.

1.0 Cruise Report

1.1 Objectives

The objectives were to collect designated sport fish species as identified by the California Office of Environmental Health Hazard Assessment. Three small (<100mm, total length) prey fish species samples were attempted to be collected.

Additionally, at each water body, three near-surface and three near-bottom water samples were to be collected. At the three water locations, sediment was also to be collected.

The fish tissue, water samples, and sediment samples were analyzed as directed by BOG and SWQCB in Work Order No. 13SWBG01 (see Section 1.3 below). Sample sites were reached by boating and fish were collected by electro-shocking, hook and line, fish traps and by nets.

1.2 MPSL/CDFW Sampling personnel

Dylan Service Crew Lead
Gary Ichikawa Crew Lead
William Jakl Crew Lead
Sean Mundell Crew Lead
Jon Goetzl Research Tech
Keith Skaug Research Tech

1.3 Authorization to collect samples

All sampling personnel are MPSL staff (through San Jose State University Foundation and the California Department of Fish and Wildlife) contracted through CDFW to conduct the sample collection activities listed herein. The funding and authorization to collect the samples described herein is contained in the State Water Resources Control Board (SWRCB) Work Order 13SWBG01, including the description of the locations, number samples and species necessary to be collected at each lake.

1.4 Station selection

Based upon the results of the BOG 2007-2008 Lakes and Reservoir Screening study, 24 lakes/reservoirs were selected to resample. OEHHA designed target species recommendations for up to 6 sport fish species. 2-3 prey species per water body were also requested.

BOG and SWQCB authorized all water bodies for fish, water and sediment collection and for mercury analyses as set forth in the Work Order 13SWBG01.

1.5 Summary of types of samples authorized to be collected

Up to six species of sport fish were collected to better determine health risks at the chosen lakes. For better biomagnification estimates, the 2-3 prey fish species were collected for mercury analysis. Physical parameters were collected for each individual fish, which included: weight, total length, fork length, standard length (for prey species only) and presence of any abnormalities. Each sport fish was individually tagged, wrapped in aluminum foil, placed in labeled zipper-closure bag and stored on dry ice for the duration of the trip.

YSI, water and sediment samples were taken following appropriate SOP's.

At the MPSL/CDFW lab, samples were stored in a freezer until they were processed for authorized analysis, per appropriate SOP's. Analysis authorization dictates tissue analysis (QA/QC requirements-preservatives, dissecting, cooling, etc.).

1.6 Discussion

There was much greater than normal equipment malfunctions this year which led to scheduling difficulties and several re-sampling trips. Drought conditions also made boat launching challenging. One lake, Gene Wash Reservoir, was not sampled, because it is fenced-off and not open to sport fishing. It was replaced by Loch Lomond Reservoir. A total of 23 of the 24 lakes were completed. Another group was to supply us with fish samples from Tahoe Keys, but they were unable to collect samples due to equipment malfunctions.

1.7 Results

Prey and Sport fish samples were collected for 23 of the 24 lakes authorized.

1.8 Description of Sample Collection Stations

Multiple CDFW/MPSL teams sampled the 23 sampled lakes. Descriptions and maps of sample collection for all lakes and species sampled are linked to Table 1.8.1 below.

1.8.1 Table of Contents for Clean Lakes Fish Study

Lake Name	Page Number
Antelope Lake (518PAL175)	6
Bass Lake (540PKS098)	8
Caples Lake (514PCP024)	10
Castaic Lagoon (403CSTLAG)	12
Castaic Lake (403CASTLK)	14
Dixon Lake (904PDL030)	16
Lake Evans (801PEL155)	18
Gold Lake (518PLG065)	20
Lake Gregory (628PGL147)	22
Henshaw Lake (903PLH214)	24
Lake Jennings (907PLJ102)	26
Lake of the Pines (516TP0045)	28
Legg Lake (412LEGGLK)	30
Lewiston Lake (106PCL161)	32
Lincoln Park Lake (412LINPRK)	34
Loch Lomond Reservoir (304PLL184)	36
Lopez Lake (310PLL106)	38
Malibou Lake (404TM0284)	40
Lake Merced (202LKMRCD)	42
Lake Palmdale (626TU0279)	44
Prado Dam Lake (801PPP187)	46
Senator Wash Reservoir (715TS0339)	48
Sunbeam Lake (723SUNBLK)	50
References	52

2014 BOG, Antelope Lake (518PAL175)



Latitude: 40.186237 **Longitude:** -120.590366

Collection Method: Electrofisher boat and gill nets

Date (s) of Collection: July 29, 2014

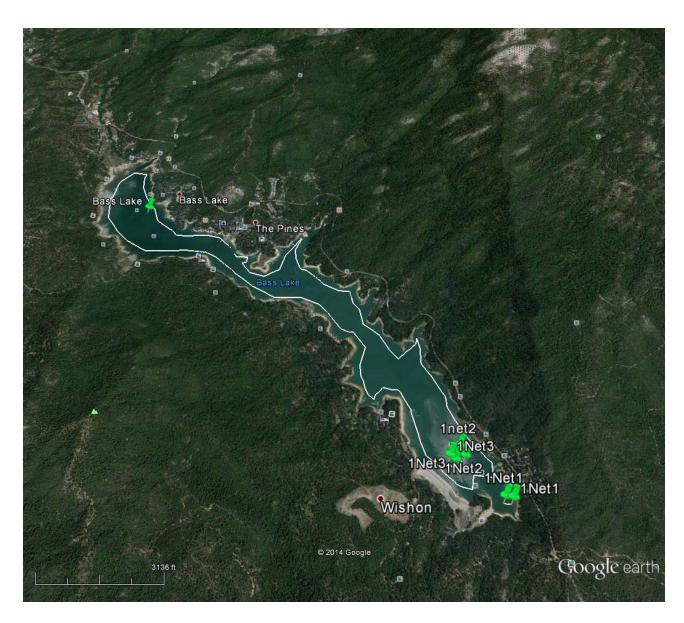
Samplers: Dylan Service, Brian Thompson, Gary Ichikawa, and Keith Skaug

Pr	ey Fisl	n caugl	nt: Loc	ation 1	: Large	emouth	Bass					
Length (mm)	47	48	48	51	54	62	63	63	64	65		
Pre	y Fish	caught	: Shoc	k Loca	tion 1:	Pumpl	kinseed					
Length (mm)	45	46	49	51	52	54	55	55	57	69		
	\$	Sport F	ish ca	ught: L	ocation	1: La	rgemoi	ith Bas	SS			
Length (mm)	202	212	270	293	311	312	324	327	334	349	351	372

Sport Fish caught: I	ocatio	n 1: B	rown T	rout	Spo	rt Fish	caugh	t: Loca	tion 1:	Rainb	ow Trout
Length (mm)	231	291			I	ength	(mm)	209			
Sport Fish caught: Lo	cation	1: Bro	own Bu	ıllhead							
Length (mm)	369	375									
Spo	rt Fish	caugh	t: Sho	ck Loc	ation 1:	Pump	kinseed	d			
Length (mm)	111	112	115	125	126	135	135	140	141	156	

Comments: The sampling vessel was launched from the main boat ramp. Two samples of prey fish were collected in addition to five sport fish species using the electrofisher boat. The entire lake was sampled.

2014 BOG, Bass Lake (540PKS098)



Latitude: 37.29131 **Longitude:** -119.52387

Collection Method: Electrofisher boat and gill nets **Date (s) of Collection:** September 17-18, 2014

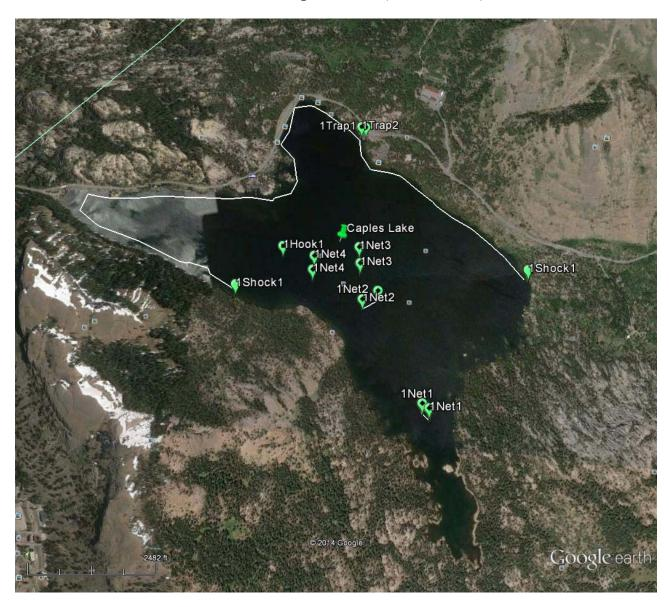
Samplers: Dylan Service, Gary Ichikawa, Jon Goetzl and Keith Skaug

]	Prey Fish caught: Location 1: Black Crappie													
Length (mm)	52	55	58	61	65	65	70	71	82	85				
Pr	Prey Fish caught: Location 1: Largemouth Bass													
Length (mm)	72	72	80	80	80	80	81	81	82	85				

	Pre	y Fish	caugh	t: Loca	tion 1: I	Pumpk	inseed	_					
Length (mm)	75	75	81	82	85	85	89	89	92	95	99		
	Sport Fish caught: Lo												
Length (mm)	280	285	305	312	318	340	340	340	350	388	405	425	570
S	Sport F	ish cau	ught: L	ocatio	n 1: Blac	k Crap	pie						
Length (mm)	155	155	156	160	168	195	195	202	211	218			
Spo	rt Fish	caugh	ıt: Loc	ation 1	: Pumpk	inseed					-		
Length (mm)	102	105	110	111	112	122	138	145	150				
Sport Fish caught	: Locat	tion 1:	Chann	el Cat	fish					_			
Length (mm)	215	225	230	256	315								
Sport Fish caught: L	ocation	1: Br	own B	ullhead	l								
Length (mm)													
Sport Fish caugh	Sport Fish caught: Location 1: Kokanee												
Length (mm)	472	510											

Comments: The sampling vessel was launched from the private launch ramp at the Pines Resort. Three samples of prey fish were collected in addition to seven sport fish species using the electrofisher boat. The entire lake was sampled.

2014 BOG, Caples Lake (514PCP024)



Latitude: 38.70637 **Longitude:** -120.04496

Collection Method: Electrofisher boat, gill nets, fish traps, hook and line

Date (s) of Collection: July 7-8, 2014 **Samplers:** William Jakl and Sean Mundell

	Prey Fish caught: Location 1: Rainbow Trout														
Length (mm)	65	65	65	70	70	71	72	72	72	75	75	80	89	90	92
Prey Fish caught: Location 1: Sacramento Sucker															
Length (mm)	46	55	58	59	59	60	66	66	71	72	73	73	74	80	81
,	Sport F	ish cau	ght: Lo	cation	1: Rain	bow Tr	out								
Length (mm)	290	301	305	306	345	415	420	430	430	450					

Sport Fish caught: 1	Locatio	n 1: Lake Trout
Length (mm)	300	

Comments: The sampling vessel was launched from off the main launch ramp. Two samples of prey fish were collected in addition to one sport fish species using the electrofisher boat, gill nets, fish traps, and hook and line.

2014 BOG, Castaic Lagoon (403CSTLAG)



Latitude: 34.49895

Longitude: -118.60931 **Collection Method:** Electrofisher boat Date (s) of Collection: May 6, 2014

Samplers: Dylan Service and Gary Ichikawa

	Prey Fish caught: Location 1: Sculpin													
Length (mm)	43	49	59	60	61	66	68	72	82	89				
Prey Fish caught: Location 1: Threadfin Shad														
Length (mm)	76	79	79	82	83	84	84	84	87	92				
	Prey Fish caught: Location 1: Bluegill													
Length (mm)	79	82	82	84	86	89	91	96	98	99				

Pr	Prey Fish caught: Location 1: Inland Silverside														
Length (mm)	74	76	77	84	84	87	88	89	89	93					
Sport Fish caught: Location 1: Largemouth Bass															
Length (mm)	203	224	251	253	398	445	463	466	471	481	504				
Sp	ort Fis	sh caug	ght: Lo	cation	1: Co	nmon	Carp								
Length (mm)	550	579	581	584	660	712	740	749	752	790					

Comments: The water levels were at historical low levels. The sampling vessel was launched from the main lagoon ramp. Four samples of prey fish were collected in addition to two sport fish species using the electrofisher boat at one location. The entire lagoon was sampled.

2014 BOG, Castaic Lake (403CASTLK)



Latitude: 34.525539° **Longitude:** -118.600466°

Collection Method: Electrofisher boat, gill nets, trot line

Date (s) of Collection: May 5-7, 2014

Samplers: Dylan Service and Gary Ichikawa

Location 1:

Elocation 1.														
Pr	Prey Fish caught: Location 1: Largemouth Bass													
Length (mm)	76	84	84	84	87	88	89	89	90	98				
	Prey Fish caught: Location 1: Bluegill													
Length (mm)	57	60	64	64	67	75	80	85	86	87				

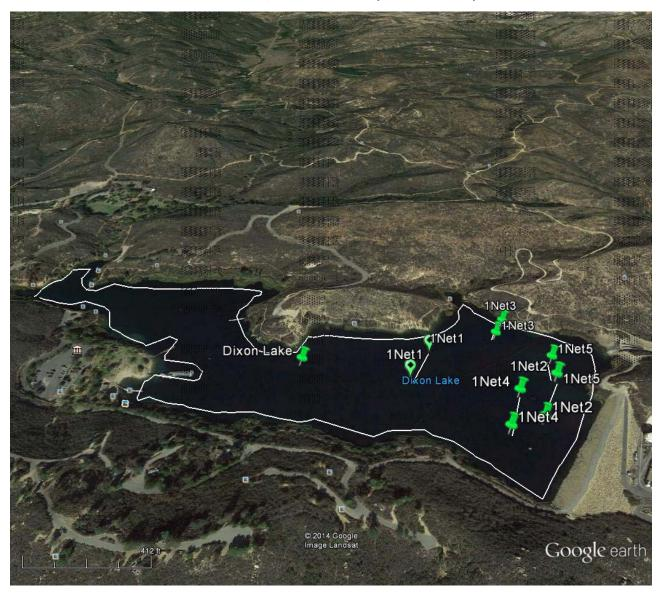
P	rey Fig	sh cauş	ght: Lo	cation	1: Yel	lowfin	Goby						
Length (mm)	49	50	54	62	69	71	72	78	79	82			
Sport Fish caught: Location 1: Striped Bass													
Length (mm)	362	371	376	379	381	384	386	404	404	411	411		
Sport Fish caught:	Sport Fish caught: Location 1: Common Carp												
Length (mm)	549	561	587	594	598								
Sport Fish caught: Location 1: White Catfish Sport Fish caught: Location 1: Channel													
Length (mm)	441			I	Length	(mm)	633						

Location 2:

Pr	ey Fisl	h caug	ht: Loc	cation 2	2: Thr	eadfin	Shad					
Length (mm)	83	85	87	89	92	93	93	96	96	98		
Prey Fish caught: Location 2: Bluegill												
Length (mm)	66	66	67	71	72	76	78	84	84	89		
Pr	ey Fis	h caug	ht: Loc	cation	2: Yell	owfin (Goby					
Length (mm)	54	57	59	59	61	69	71	72	74	78		
	Spo	rt Fish	caugh	t: Loca	ation 2	: Strip	ed Bas	s				
Length (mm)	327	341	351	374	384	386	396	409	409	416	694	
Sport Fish caught:	Locat	ion 2:	Comm	on Cai	rp							
Length (mm)	564	568	650	700	714		_					
Sport Fish o	caught	: Loca	tion 2:	Bluegi	ll							
Length (mm)	120	151	154	162	182	199						

Comments: The sampling vessel was launched from the main reservoir ramp on May 5th & 7th. On May 6th the high winds closed the ramp and we had to launch from the ramp on the west side of the dam. At the two locations, three samples of prey fish were collected in addition to two sport fish species, using the electrofisher boat and gill nets. Our trot line we set was vandalized and no fish were collected from it.

2014 BOG, Dixon Lake (904PDL030)



Latitude: 33.16152 **Longitude:** -117.04235

Collection Method: Electrofisher boat and gill net **Date (s) of Collection:** September 10, 2014

Samplers: William Jakl and Sean Mundell

	Prey	Fish c	aught:	Locat	ion 1:]	Bluegil	1							
Length (mm) 65 65 65 68 70 72 75 77 85 86														
Pre	Prey Fish caught: Location 1: Largemouth Bass													
Length (mm)														

	Sport 1	Fish ca	ught:]	Locatio	on 1: L	argem	outh B	ass			
Length (mm)	245	256	278	292	329	340	350	355	384	450	502
Sport Fish cau	ıght: L										
Length (mm)	385	405	421	445	450	470					

Comments: The sampling vessel was launched from the bank of the lake. Two samples of prey fish were collected in addition to two sport fish species using the electrofisher boat. The entire lake was sampled.

2014 BOG, Lake Evans (801PEL155)



Latitude: 33.99532

Longitude: -117.37134 **Collection Method:** Electrofisher boat Date (s) of Collection: June 2, 2014 Samplers: Dylan Service and Keith Skaug

	Prey	Fish c	aught:	Locat	ion 1:	Bluegil	1					
Length (mm)	64	67	72	75	80	84	85	90	90	98		
Pre												
Length (mm)	45	49	51	54	56	57	61	79	94	95		
	Spo	ort Fisl	h caugl	ht: Loc	ation	l: Larg	gemout	h Bass				
Length (mm)	207	223	262	301	307	320	325	326	348	367	407	421

	Sport	t Fish o	aught	: Loca	tion 1:	Bluegi	11							
Length (mm)	109	112	117	117	130	132	136	137	152	164				
Sport Fish caught: Location 1: Channel Catfish														
Length (mm)														
Sport	Fish c	aught:	Locat	ion 1:	White	Crapp	ie							
Length (mm)	130	137	141	145	145	148	151	152	168					

Comments: The sampling vessel was launched from the dirt boat ramp. Two samples of prey fish were collected in addition to four sport fish species using the electrofisher boat. The entire lake was sampled.

2014 BOG, Gold Lake (518PLG065)



Latitude: 39.68139 **Longitude:** -120.64870

Collection Method: Electrofisher boat, fish traps, hook and line and gill net

Date (s) of Collection: July 21-22, 2014 **Samplers:** William Jakl and Sean Mundell

			Prey	Fish ca	ught: L	ocation	ı 1: Rai	inbow T	Trout						
Length (mm)	57	58	60	68	70	70	70	70	70	72	75	90	90	90	99
	Sport Fish caught: Location 1: Brown Trout														
Length (mm)	245	250	260	260	260	275	278	280	285	290	295				

Sport Fish caught:	Locati	ion 1: R	ainbov	v Trout	
Length (mm)	230	236	240	276	286

Comments: The sampling vessel was launched from the only boat ramp on the lake. One sample of prey fish was collected in addition to two sport fish species using the electrofisher boat.

2014 BOG, Lake Gregory (628PGL147)



Latitude: 34.24352

Longitude: -117.26694
Collection Method: Electrofisher boat and gill net
Date (s) of Collection: June 18, 2014 Samplers: Dylan Service and Keith Skaug

Prey Fish caught	t: Loca	ation 1	: Goby	7						
Length (mm)	44	51	61	69						
Pr	ey Fis	h caug	1: Lar	gemou	th Bass	}				
Length (mm)	33	34	36	37	37	37	38	38	39	40
	Prey	Fish c	aught:	Locat	ion 1: [Tule Pe	erch			
Length (mm)	39	42	43	43	43	44	44	44	47	47

	Sr	ort Fi	sh cau	ght: L	ocation	1: Laı	rgemou	th Bas	S				
Length (mm)	344	347	357	371	372	381	392	394	401	406	414	433	
Sport Fish caught: L	ocatio	n 1: Bı	own T	Crout	Spo	ort Fisl	1 caugh	nt: Loca Trout	ation 1	Rainb	oow		
Length (mm) 240 Length (mm) 224													
Sport Fish caught: Location 1: Brown Bullhead													
Length (mm)	202	202	204	211	231 261 266 272 273 28								
	Sport	Fish c	aught	: Loca	tion 1:	Tule P	erch						
Length (mm)	106	109	114	116	119	119	119	126	130	136			
S	port F	ish cau	ught: I	ocatio	n 1: W	hite C	rappie						
Length (mm)	122	137	143	143	149	151	156	157	157	158			

Comments: The sampling vessel was launched from off the main launch ramp. Three samples of prey fish were collected in addition to six sport fish species using the electrofisher boat. The entire lake was sampled.

2014 BOG, Henshaw Lake (903PLH214)



Latitude: 33.23976 **Longitude:** -116.75907

Collection Method: Electrofisher boat and gill net

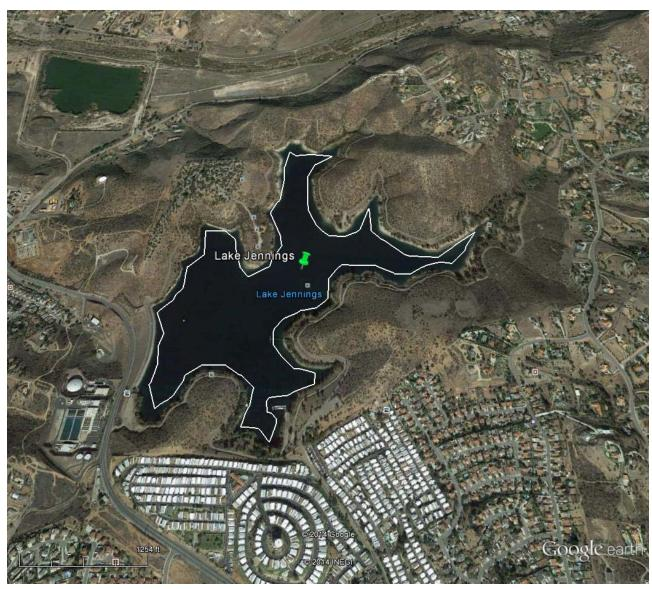
Date (s) of Collection: September 9, 2014 **Samplers:** William Jakl and Sean Mundell

P	rey Fis	Prey Fish caught: Location 1: Black Crappie													
Length (mm) 77 80 80 80 80 82 82 82 84 87															
Pre	Prey Fish caught: Location 1: Largemouth Bass														
Length (mm)	62	63	64	65	73	75	88	89	95	99					

Pr	ey Fis	h caug	ht: Loc	cation	1: Thr	eadfin	Shad							
Length (mm)	66	70	73	75	77	81	82	83	84	85				
	Sport 1	Fish ca	ught:]	Locatio	on 1: L	argem	outh B	ass						
Length (mm)	217	261	275	320	350	360	366	382	408	410	442			
Sport Fish caught: Location 1: Bluegill Length (mm) 149 152 158 161 166 168 175 180 188 190														
Length (mm)														
Sport Fish caught: Location 1: Channel Catfish														
Length (mm)	345	357	370	390	410	424	438	441	445	510				
Sport Fi	sh cau	ght: Lo	cation	1: Bla	ck Cra	appie								
Length (mm)	215	220	230	254	296	300	302	305						
Sport Fish caught: Lo	cation	1: Cor	nmon	Carp										
Length (mm)	400	424	450	468										

Comments: The lake water levels were extremely low. Originally, this lake was to be a 2 location lake, but due to the low water levels, it was agreed to be sampled as a 1 location lake. The sampling vessel was launched from the bank of the lake. Three samples of prey fish were collected in addition to five sport fish species using the electrofisher boat. The entire lake was sampled.

2014 BOG, Lake Jennings (907PLJ102)



Latitude: 32.85316 **Longitude:** -116.88712

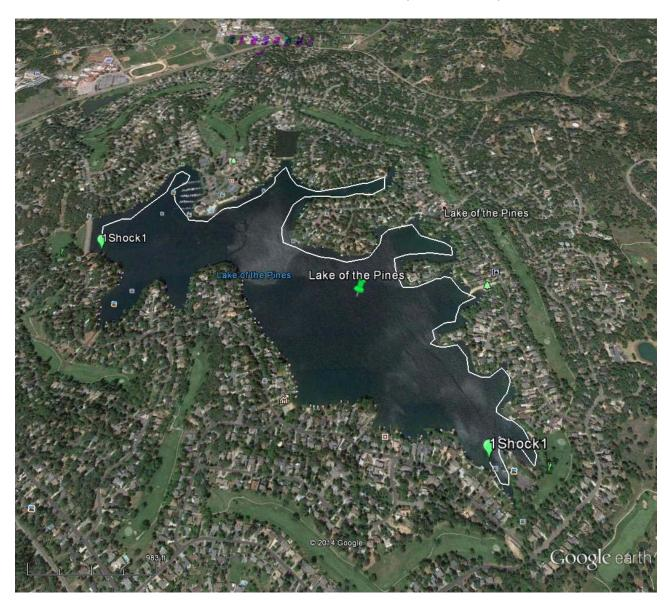
Collection Method: Electrofisher boat
Date (s) of Collection: August 26, 2014
Samplers: Dylan Service and Gary Ichikawa

	Prey Fish caught: Location 1: Bluegill														
Length (mm)	76	76	79	84	84	91	92	94	96	98					
Prey Fish caught: Location 1: Largemouth Bass															
Length (mm)	81	84	86	87	87	88	91	92	94	97					
	Sp	ort Fis	h caug	ht: Lo	cation 1:	Large	mouth	Bass							
Length (mm)	211	221	291	294	324	384	386	421	431	466	511				

Sport Fish caught: Lo	ocation	1: Ch	annel (Catfish	Spo	rt Fish	caught	: Locat	ion 1:	Brown	Bullhe	ad			
Length (mm)	532	641				Length	(mm)	171	210						
	Sport Fish caught: Location 1: Redear Sunfish														
Length (mm)	168	181	205	208	217	251	279	297	298						

Comments: The sampling vessel was launched from the main launch ramp. Two samples of prey fish were collected in addition to four sport fish species using the electrofisher boat. There were extremely windy conditions on the lake. The entire lake was sampled.

2014 BOG, Lake of the Pines (516TP0045)



Latitude: 39.03075

Longitude: -121.05568 **Collection Method:** Electrofisher boat Date (s) of Collection: July 28, 2014

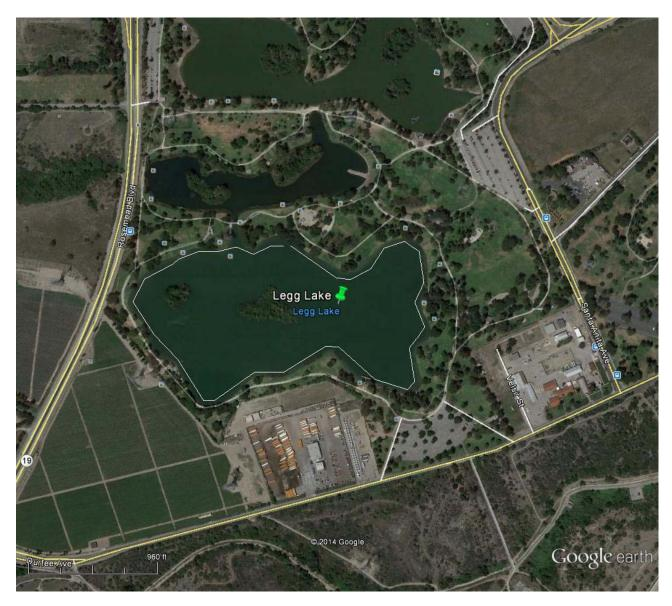
Samplers: Dylan Service and Brian Thompson

P	Prey Fish caught: Location 1: Green Sunfish												
Length (mm)	67	72	78	82	84	84	86	87	91	91			
Prey Fish caught: Location 1: Largemouth Bass													
Length (mm)	36	38	39	44	46	46	47	47	47	52			
Pı	Prey Fish caught: Location 1: Redear Sunfish												
Length (mm)	63	69	72	74	77	82	89	89	91	94			

	Sport Fish caught: Location 1: Largemouth Bass											
Length (mm)	212	233	257	261	436	444	454	455	456	461	502	511
Sport Fish caught: Location 1: Bluegill												
Length (mm)	114	120	121	122	122	131	135	143	144	153		
Sı	ort Fi	sh cau	ght: Lo	ocation	1: Gr	een Su	nfish					
Length (mm)	129	130	131	132	146	158	161	162	169	186		

Comments: The sampling vessel was launched from the main launch ramp. Three samples of prey fish were collected in addition to three sport fish species using the electrofisher boat.

2014 BOG, Legg Lake (412LEGGLK)



Latitude: 34.03402 **Longitude:** -118.05795

Collection Method: Electrofisher boat Date (s) of Collection: May 19, 2014

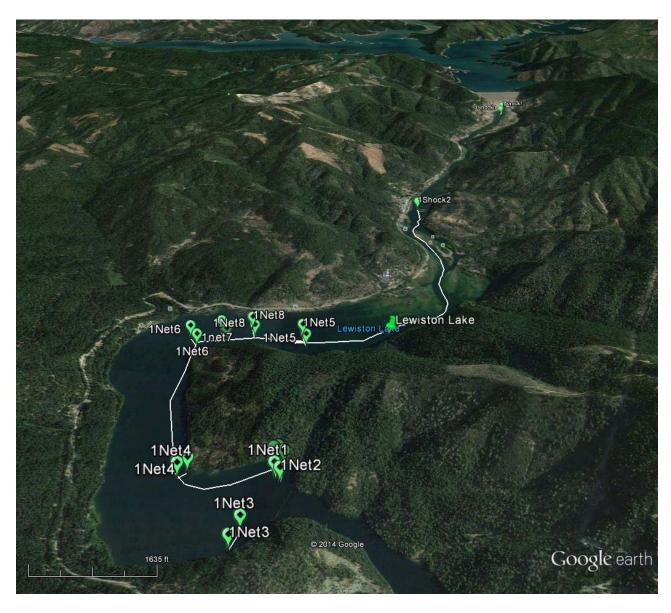
Samplers: Dylan Service and Gary Ichikawa

	Prey Fish caught: Location 1: Largemouth Bass											
TL (mm)	64	59	56	54	49	52	61	58	77	91		
	Prey Fish caught: Location 1: Bluegill											
TL (mm)	47	59	54	55	60	68	54	58	60	60		

		S	port F	ish cau	ight: Lo	cation	1: Rede	ar Sunfisl	h				
TL (mm)	231		217	206	21	.1	242	224	211	219	220	20	6
	Sport Fish caught: Location 1: Bluegill												
TL (mm)	140)	157	160	14	14	154	146	174	147	150	16	6
	Sport Fish caught: Location 1: Largemouth Bass												
TL (mm)	446	439	201	218	256	281	296	346	371	366	404	381	384
				-									

Comments: The sampling vessel was launched from the main lake ramp. Two samples of prey fish were collected in addition to three sport fish species using the electrofisher boat. The entire lake was sampled.

2014 BOG, Lewiston Lake (106PCL161)



Latitude: 40.73311 **Longitude:** -122.80286

Collection Method: Electrofisher boat and gill nets

Date (s) of Collection: August 5-6, 2014 **Samplers:** Dylan Service and Gary Ichikawa

S	Sport Fish caught: Location 1: Rainbow Trout												
Length (mm)	251	284	326	331	342	354	374	376	423	634			
Sport Fish caus	ght: Lo	cation	1: Chi	inook S	almon								
Length (mm)	238	253	274	297	299	308							

Sport Fish caught: Location 1: Steelhead Trout										
Length (mm)	487	511	526	543						

Comments: The sampling vessel was launched from the boat ramp near the Pine Cove Marina. No samples of prey fish were collected. Two sport fish species using the electrofisher boat and 8 gill net sets.

2014 BOG, Lincoln Park Lake (412LINPRK)



Latitude: 34.06599

Longitude: -118.202208 **Collection Method:** Electrofisher boat Date (s) of Collection: May 20, 2014

Samplers: Dylan Service and Gary Ichikawa

Prey Fish caught: Location 1: Bluegill											
Length (mm)	61	75	77	77	77	79	82	82	94	98	
Pro	y Fish	caugh	t: Loca	ation 1	: Larg	emoutl	n Bass				
Length (mm)	65	66	74	82	82	84	84	86	91	91	
Sport Fish caught: Location 1: Largemouth Bass											
Length (mm)	201	214	286	299	312	314	326	333	334	340	43

Sport Fish o	Sport Fish caught: Location 1: Bluegill											
Length (mm)	Length (mm) 124 163 170 171 180											
Sport Fish caught: Location 1: Green Sunfish												
Length (mm)	101	109	109	114	116							
Sport Fish caught:	Locat	ion 1:	Comm	on Cai	rp							
Length (mm)	522	522	544	556	579							

Comments: The sampling vessel was launched from the only ramp. Two samples of prey fish were collected in addition four sport fish species using the electrofisher boat. The entire lake was sampled.

2014 BOG, Loch Lomond Reservoir (304PLL184)



Latitude: 37.11018 **Longitude:** -122.06640

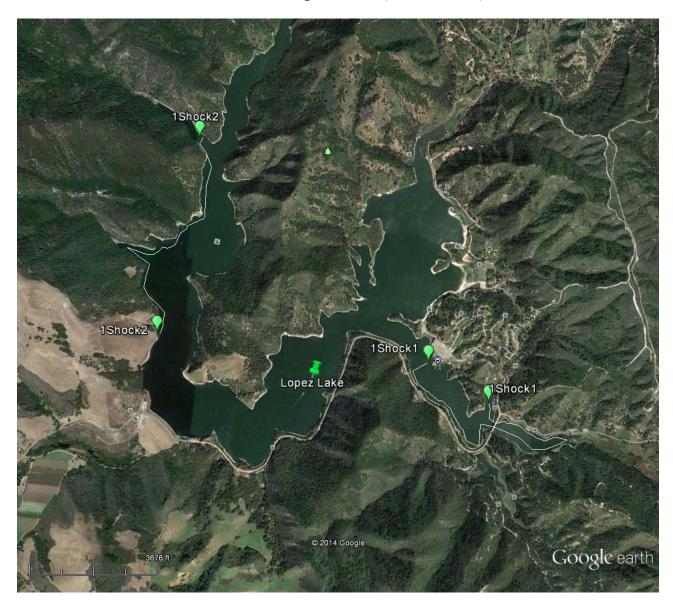
Collection Method: Electrofisher boat Date (s) of Collection: December 9, 2014 Samplers: Jon Goetzl and Gary Ichikawa

	Prey Fish caught: Location 1: Bluegill												
Length (mm)	78	78	79	85	87	89	90	90	91	95			
Pre	Prey Fish caught: Location 1: Largemouth Bass												
Length (mm)	Length (mm) 65 65 68 74 80 85 85 86 90 93												

	Sport 1	Fish ca	ught:	Locatio	on 1: L	argem	outh B	ass						
Length (mm) 224 225 284 384 422 425 460 520 528 530														
Sport Fish caught: Location 1: Bluegill														
Length (mm)														

Comments: The sampling vessel was launched from the main ramp of the lake. The reservoir had been closed to the public all summer due to low water levels. Two samples of prey fish were collected in addition to two sport fish species using the electrofisher boat.

2014 BOG, Lopez Lake (310PLL106)



Latitude: 35.19212

Longitude: -120.46418 **Collection Method:** Electrofisher boat Date (s) of Collection: May 27, 2014

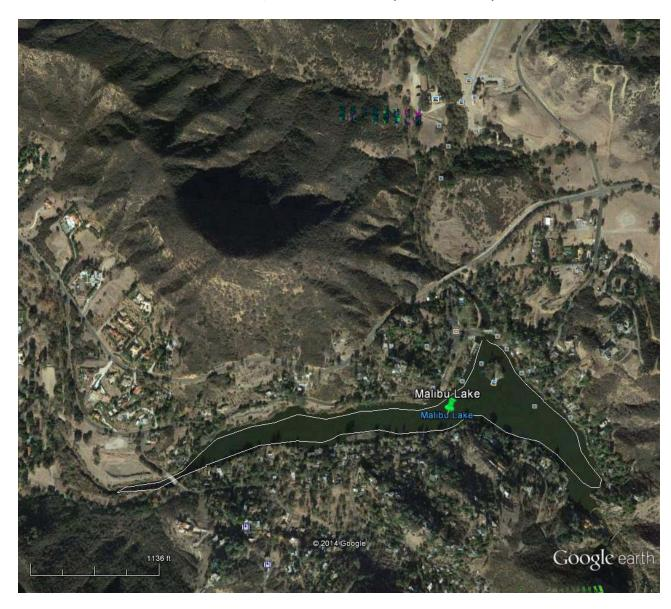
Samplers: Dylan Service and Gary Ichikawa

	Prey	Fish c	aught:	Locat	ion 1: 1	Bluegil	1						
Length (mm)	45	46	47	48	53	61	64	64	67	72			
Prey Fish caught: Location 1: Inland Silverside													
Length (mm)	71	78	82	84	95	98	98	99	99	99			
Pı	Prey Fish caught: Location1: Threadfin Shad												
Length (mm)	81	82	82	83	85	86	89	94	94	98			

Pre	y Fish	caugh	t: Loca	ation 1	: Larg	emoutl	h Bass					
Length (mm)	64	76	78	82	83	84	89	95	96	99		
	Spo	ort Fisl	h caugl	ht: Loc	ation 1	l: Larg	gemout	h Bass	1			
Length (mm)	208	244	262	263	309	319	326	329	386	399	440	454
	Spor	t Fish (caught	: Locat	tion 1:	Bluegi	ll					
Length (mm)	126	129	148	150	162	162	173	178	179	202		
Sp	ort Fis	h caug	ht: Lo	cation	1: Bro	wn Bul	lhead					
Length (mm)	330	338	339	352	366	366	372	385	389	392		
Sı	ort Fi	sh cau	ght: Lo	cation	1: Bla	ck Cra	appie					
Length (mm)	166	169	174	182	184	185	186	187	191	194		
Sp	ort Fis	h caug	ght: Lo	cation	1: Red	lear Su	ınfish					
Length (mm)	216	220	221	223	232	232	237	238	238	246		

Comments: The sampling vessel was launched from the main ramp. Four samples of prey fish were collected in addition to four sport fish species using the electrofisher boat. We had very windy conditions during sample collection.

2014 BOG, Malibou Lake (404TM0284)



Latitude: 34.10933 **Longitude:** -118.75462

Collection Method: Electrofisher boat **Date (s) of Collection:** May 28, 2014

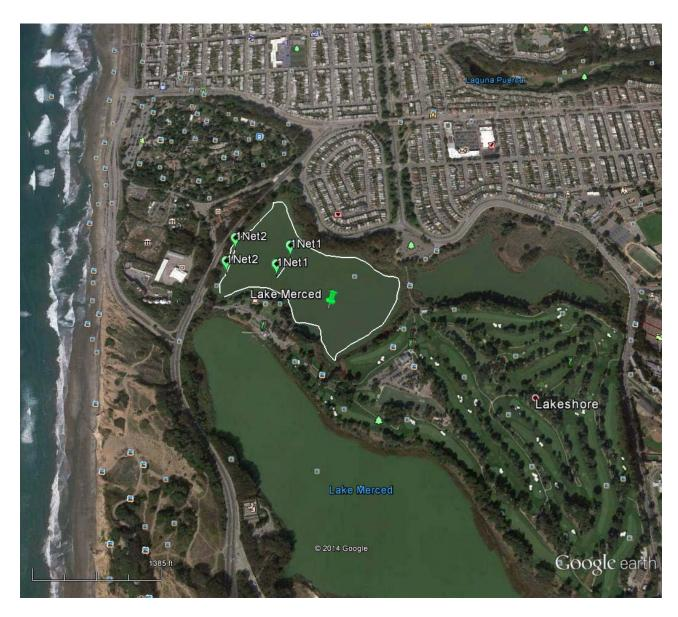
Samplers: Dylan Service and Gary Ichikawa

Prey Fish caught: Lo	cation	1: Blu	ıegill							
Length (mm)	81	82	87							
	Prey I	ish ca	ught:	Locatio	n 1: Inlan	d Silve	rside			
Length (mm)	86	88	89	92	92	92	92	93	96	97

	Prey F	ish ca	ught: l	Locatio	n 1: La	rge	mouth	Bass						
Length (mm)	46	48	52	52	52		55	57	62	63	82			
		Sport	Fish ca	aught:]	Locatio	n 1	: Larg	emoutl	1 Bass					
Length (mm)	234	274	282	307	345		349	352	374	376	379	409	490	
	Sport Fish caught: Location 1: Bluegill													
Length (mm)														
Sport Fish caught: I	Locatio	n 1: B	rown	Bullhea	ıd	Sp	ort Fis	h caug	ht: Loc	cation 1	l: Com	mon C	arp	
Length (mm)	382	396				I	Length	(mm)	444	450	462	468	474	
	Sport Fish caught: Location 1: Black Crappie													
Length (mm)	300	304					333	342	351	361	365			

Comments: The sampling vessel was launched from the private Malibou Lake boat ramp. We sampled the entire lake. The lake water level was low. Three samples of prey fish were collected in addition to five sport fish species collected using the electrofisher boat.

2014 BOG, Lake Merced (202LKMRCD)



Latitude: 37372759 **Longitude:** -122.49910

Collection Method: Electrofisher boat and gill nets

Date (s) of Collection: September 3, 2014 **Samplers:** William Jakl and Sean Mundell

	Pre	y Fish	caught	t: Loca	tion 1:	Hitch		Prey Fish caught: Location 1: Hitch												
Length (mm)	62	63	65	66	67	70	73	75	80	88										
Prey Fish caught: Location 1: Tule Perch																				
Length (mm)	74	81	83	84	85	89	89	89	92	94										

Sport Fish caught: Location 1: Largemouth Bass													
Length (mm)	200	200	266	276	377	378	385	395	405	410	415		
Sport Fish caug	ht: Lo												
Length (mm)	445	496	590	665	675	700					_		
Sp	ort Fis	sh caug	t: Lo	cation	1: Rai	nbow [Frout						
Length (mm)	274	275	276	290	290	304	306	306	324	344			

Comments: The sampling vessel was launched from off the main launch ramp. Two samples of prey fish were collected in addition to one sport fish species using the electrofisher boat, gill nets. The entire lake was sampled. Access to the other water bodies was not possible.

2014 BOG, Lake Palmdale (626TU0279)



Latitude: 34.55301

Longitude: -118.12606 **Collection Method:** Electrofisher boat Date (s) of Collection: June 16-17, 2014 Samplers: Dylan Service and Keith Skaug

Prey Fish caught:	Locat	ion 1:	Bluegi	ill								
Length (mm)	80											
Prey Fish caught: Location 1: Lar				gemou	th Bass	S						
Length (mm)	39	44	44	45	45	46	46	52				
	Sp	ort Fi	sh cau	ght: L	ocation	1: Laı	rgemou	th Bas	s			
Length (mm)	243	248	258	271	312	329	341	380	382	394	431	433

Sport Fish caught	: Loca	tion 1:	Blueg	ill	Spo	ort Fisl	ı caugh	t: Loca Trout	ation 1: Rainbow
Length (mm)	174	219			I	ength	(mm)	340	
Sport Fish cau	Length (mm) 174 219 Sport Fish caught: Location 1: White C								
Length (mm)						686			

Comments: The sampling vessel was launched from off the private launch ramp. Two samples of prey fish were collected in addition to four sport fish species using the electrofisher boat. The entire lake was sampled over the two days.

2014 BOG, Prado Dam Lake (801PPP187)



Latitude: 33.94355 **Longitude:** -117.64801

Collection Method: Electrofisher boat Date (s) of Collection: August 25, 2014 Samplers: Dylan Service and Gary Ichikawa

P	Prey Fish caught: Location 1: Black Crappie												
Length (mm)	Length (mm) 85 90 91 93 95 95 96 96 98												
Prey Fish caught: Location 1: Largemouth Bass													
Length (mm)													
Prey Fish caught: Location 1: Threadfin Shad													

Length (mm)	84	84	89	89	90	92	93	93	93	98					
	Sport 1	Fish ca	ught:	Locatio	on 1: L	argem	outh B	ass							
Length (mm)	Length (mm) 216 231 279 284 341 341 346 352 387 441														
Sport Fish caught: Location 1: Bluegill															
Length (mm)															
Sp	Sport Fish caught: Location 1: Channel Catfish														
Length (mm)	439	454	456	486	503	504	522	531	534	548					

Comments: The sampling vessel was launched from the main launch ramp. Three samples of prey fish were collected in addition to three sport fish species using the electrofisher boat. The entire lake was sampled.

2014 BOG, Senator Wash Reservoir (715TS0339)



Latitude: 32.78284 **Longitude:** -115.68584

Collection Method: Electrofisher boat, gill nets, fyke nets, yo-yo fishers, hook and line

Date (s) of Collection: October 21-22, November 3-4, 2014 **Samplers:** William Jakl, Sean Mundell and Gary Ichikawa

	Prey	Prey Fish caught: Location 1: Bluegill												
Length (mm)	75	76	76	78	80	80	84	85	87	89				
Prey Fish caught: Location 1: Largemouth Bass														
Length (mm)	90	90	90	90	98	99	100	100	100	100				

Sport Fish caught: Location 1: Largemouth Bass															
Length (mm)	218	225	246	267	270	330	350	355	365	382	435	465			
Sport Fish caught: Location 1: Bluegill															
Length (mm)	123	132	136	142	142	143	144	150	150	155	156	160	160	166	180
Sport Fish caught: Location 1: Channel Catfish															
Length (mm)	235	250	270	270	270	310	350	360	365	370	445				
Sport Fish caught: Location 1: Common Carp															
Length (mm)	600	605	610	650	660										
Sport Fish caught: Location 1: Striped Bass															
Length (mm)	315	325	327	335	335	336	340	350	354	354	363	365	365	380	420

Comments: The sampling vessel was launched from the main ramp of the lake. The conditions were extremely windy. Two samples of prey fish were collected in addition to two sport fish species using the electrofisher boat. The entire lake was sampled.

2014 BOG, Sunbeam Lake (723SUNBLK)



Latitude: 32.78284 **Longitude:** -115.68584

Collection Method: Electrofisher boat and gill net Date (s) of Collection: October 20 & October 28, 2014

Samplers: William Jakl, Sean Mundell, Gary Ichikawa and Dylan Service

Prey Fish caught: Location 1: Bluegill													
Length (mm) 68 79 79 80 83 87 87 89 94 95													
Prey Fish caught: Location 1: Largemouth Bass													
Length (mm) 61 62 64 67 68 76 76 79 84 100													

Prey Fish caught: Location 1: Threadfin Shad													
Length (mm)	72	72	79	81	81	84	86	87	89	89			
Sport Fish caught: Location 1: Largemouth Bass													
Length (mm)	235	242	262	290	310	310	335	341	349	361	408	475	
Sport Fish													
Length (mm)	390	410	535	625	637	680	686						
Sport Fish caug	Sport Fish caught: Location 1: Flathead Catfish Sport Fish caught: Location 1: Channe										Channe	l Catfish	
Length (mm)	205	247	270	449	710	930	I	ength	(mm)	435	493	555	580
Sport Fish caught: Location 1: Redear Sunfish													
Length (mm)	110	114	119	126	129	130	145	149	164	175			

Comments: The sampling vessel was launched from the main ramp of the lake. The first sampling trip was cut short due to a problem with the electroshocking generator. Three samples of prey fish were collected in addition to five sport fish species using the electrofisher boat. The entire lake was sampled.

References

Bonnema, A. 2014. Quality Assurance Project Plan: A Study of Lakes and Reservoirs with Low Concentrations of Contaminants in Sport Fish. Moss Landing Marine Labs. Prepared for SWAMP BOG, 64 pages plus appendices and attachments.