Aerial Photos of Harbor Generating Station

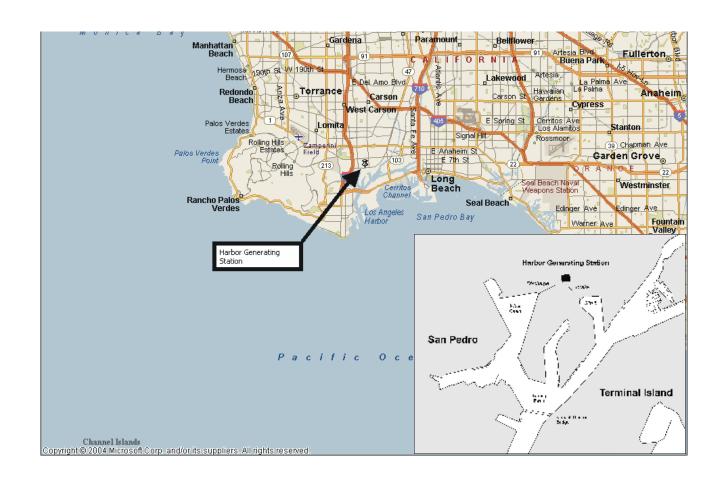


Figure HGS1 - Location of Harbor Generating Station








Figure HGS4 – Aerial View of Harbor Generating Station showing the Proposed Repower Layout

Aerial Photos of Haynes Generating Station

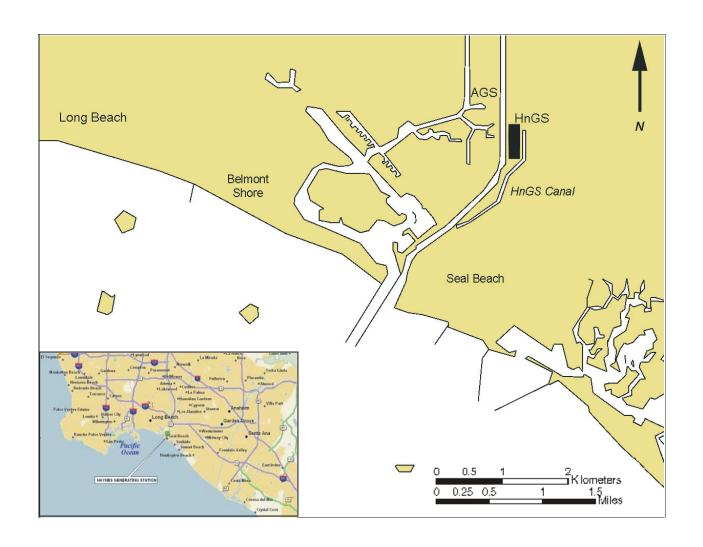




Figure HnGS1 – Location of Haynes Generating Station






Haynes Generating Station – Aerial Overview



Haynes Generating Station – Generating Units and Cooling Water Intake Locations
Figure HnGS3 – Aerial View of Haynes Generating Station



Figure HnGS4 – Aerial View of Haynes Generating Station



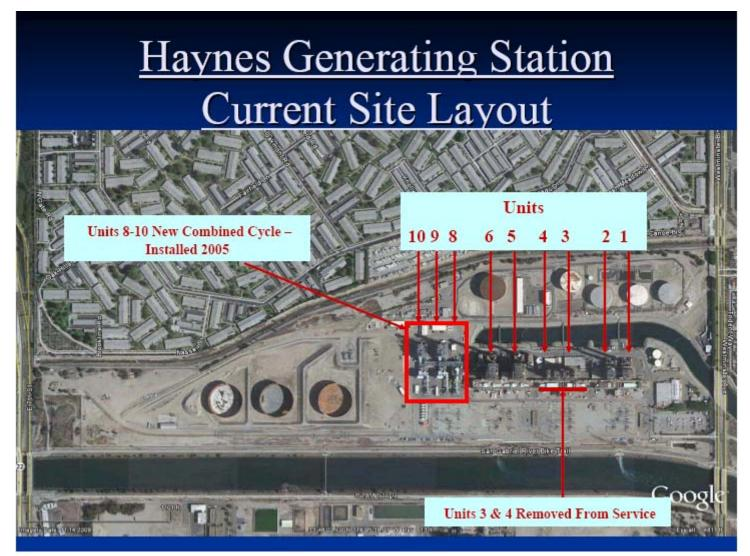


Figure HnGS6 – Aerial View of Haynes Generating Station



Figure HnGS7 – Aerial View of Haynes Generating Station

Aerial Photos of Scattergood Generating Station

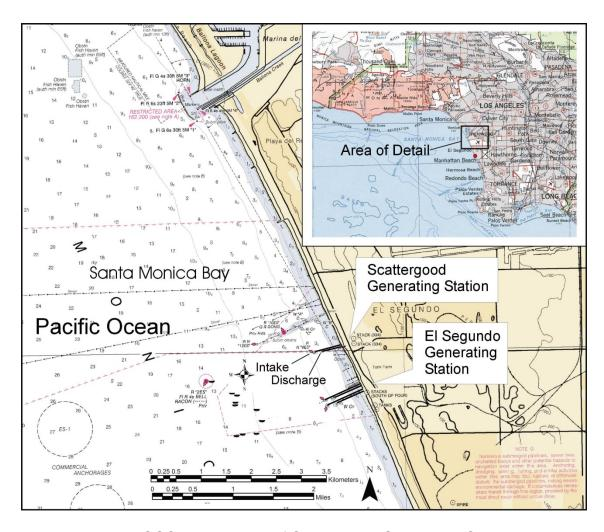


Figure SGS-1 – Location of Scattergood Generating Station








Figure SGS4 – Aerial View of Scattergood Generating Station



Figure SGS5 – Aerial View of Scattergood Generating Station with Phase 1 Overlay

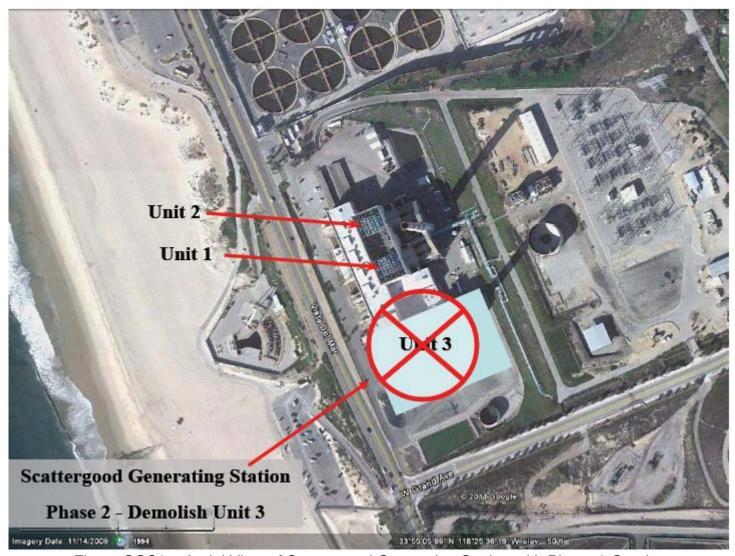


Figure SGS6 – Aerial View of Scattergood Generating Station with Phase 2 Overlay



Figure SGS7 – Aerial View of Scattergood Generating Station with Phase 3 Overlay

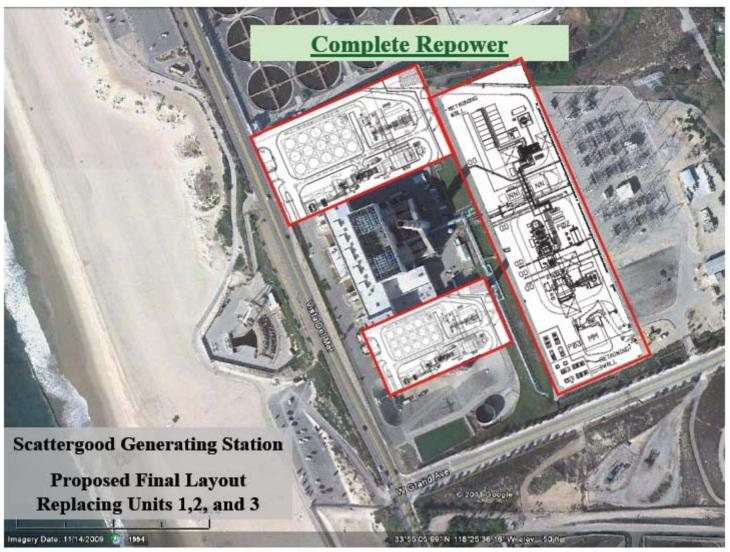


Figure SGS8 – Aerial View of Scattergood Generating Station with Final Layout Overlay

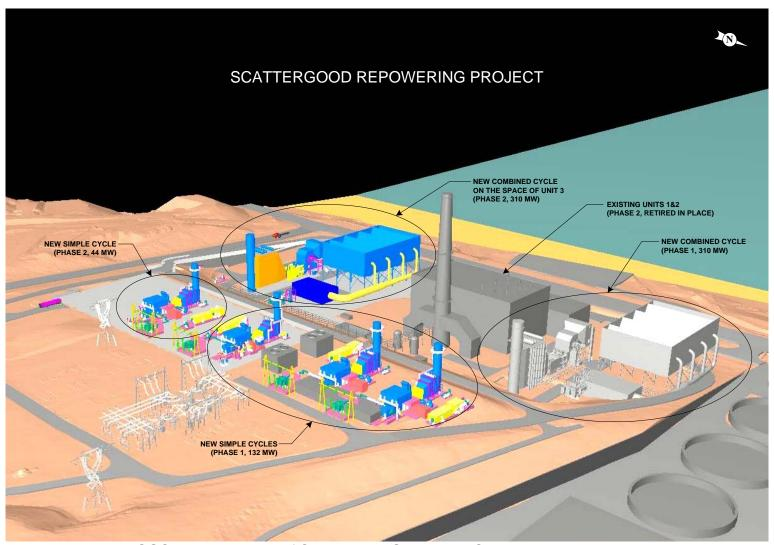


Figure SGS9 – Aerial View of Scattergood Generating Station Animated Final Layout