



California Regional Water Quality Control Board, San Diego Region

June 27, 2012

In reply refer to / attn: smcclain L10006325553

Ms. Michele Stress Department of Public Works - Landfill Management 5500 Overland Avenue, Suite 315 Mail Stop 0383 San Diego, California 92123

SUBJECT: SAN MARCOS II LANDFILL INSPECTION REPORT

Dear Ms. Stress:

On June 20, 2012, a compliance inspection was conducted at the San Marcos II Landfill. I have attached the Landfill Inspection Report (Inspection Report) for your records.

The violation cited in the Inspection Report must be repaired by August 30, 2012. Once the violation has been addressed, please send me documentation of the repair.

In the subject line of any response, please include the information located in the heading of this letter: "in reply refer to." For questions or comments, please contact me at 858-627-3988, or by email <u>smcclain@waterboards.ca.gov</u>.

Respectfully,

Maple

Sean McClain Engineering Geologist Central Land Discharge Unit

Enclosure: San Marcos II Landfill Inspection Report Attachment 1: Site Inspection Photos

JRO:sm

cc: (sent via e-mail)

Mr. Jason Forga, Department of Public Works - Landfill Management.

GRANT DESTACHE, CHAIR | DAVID GIBSON, EXECUTIVE OFFICER

9174 Sky Park Court, Suite 100, San Diego, CA 92123 | (858) 467-2952 | www.waterboards.ca.gov/sandiego

:

.

Tech Staff Info & Use		
GeoTracker Party ID	L10006325553	
WDR No.	R9-2003-0003	

GRANT DESTACHE, CHAIR | DAVID GIBSON, EXECUTIVE OFFICER

9174 Sky Park Court, Suite 100, San Diego, CA 92123 | (858) 467-2952 | www.waterboards.ca.gov/sandiego



Landfill Inspection Report



San Marcoss II Landfill Name of Facility: County of San Diego Owner: Operator: County of San Diego Facility Address: San Elijo Road **RB** Inspector: Sean McClain

Date: 6/20/2012 WDR No.: Inspection Type: Α Mgr./Sup. Of Site:

R9-2003-003 Jason Forga

Checked?		
(Yes/No)	Description	Comments
	WDR/File Review	
Yes	RB File Review	Technical/Correspondence
Yes	WDR Status	Other
	Permitted Waste: Hazardous, Nonhazardous,	
	Designated, Inert, Sewage Sludge, Ash, Auto	
Yes	Shredder, Liquids, Condensate, Other	
Yes	Are Self Monitoring Reports Submitted On Time?	Yes
Yes	Have Past Violations Been Corrected?*	Yes
	*If no, identify violation(s):	
	Field Inspection	
Yes	Site Activity	Inactive
Yes	WDR Reflects Current Discharge?*	Yes
	*If no, identify: WDR Not Current, Type or Rate	
	Changed, Monitoring Reporting Program	
	Changed, Inadequate Load Checking, Other	
	Cover Material, Site Conditions/Maintenance	
Yes	Type of Cover	Final Cover
Yes	Does Cover Provide Adequate Protection?*	Yes
	*If no, identify: Exposed Waste, Litter Off-site,	Comment: cover is heavily vegetated on
	Seeps, Leachate, Ponding, Poor Drainage, Odors,	top deck and side slopes. Minimal rodent
	Other Nuisance Condition	burrows observed.
	Precipitation/Drainage Controls	
Yes	Is Drainage System Adequate?*	Yes
	*If no, identify: Erosion, Downcutting, Flooding,	
	Ponding, Does Not Control Peak Flows	
	Water Quality Monitoring Program	
	Type of Monitoring Program: Surface Water,	Surface water, groundwater, vapor
	Groundwater, Unsaturated Zone, Condensate,	probes, landfill gas.
	Leachate, Other	
Yes	Is Monitoring Program Adequate?*	Yes
	Wells secured, construction Problem, Broken,	Cracked concrete well seal for SMGW-
	Could Not Find, Unknown	36. This well seal is inadequate.
No	Samples Collected? (sample no. & location)	



Landfill Inspection Report



:

Date:

6-27-12

Additional Comments: identify each violation and/or correction
The item listed is in violation of the Waste Discharge Requirements for this site.
 Cracked concrete well pad for SMGW-35 (Attachment 1, Photo 8 and 9).
Please take steps to correct this violation, no later than August 30, 2012. Contact me at 858-627-3988 if you have
any questions.

Signed by Regional Board Inspector: Date: ain 6-27-12 MG

Received by Manager/Supervisor:

Attachment 1: Site Inpsection Photos






Photo 1 – Looking North West, bench roads and side slopes.



Photo 2 - Top Deck, looking North East.






Photo 3 - Top Deck, looking East



Photo 4 –Drainage channel on 2nd Bench road from top deck.

Attachment 1 June 20, 2012




Photo 5 - Same as Photo 4



Photo 6 - Looking South, Main Road to top and bottom of Landfill.



Photo 7 – Same as Photo 6.

Photo 8- SMGW-35, Crack in Well Seal.



Photo 9-SMGW-35, Crack in Well Seal.



Photo 10-North West Detention Basin



Photo 11 – Northern Slope




Photo 11-Western Detention Basin



Photo 12 - Same As Photo 11.




Photo 13 – Treatment System




Photo 14 - Treatment System




Photo 15-Leachate Collection Tanks.




Photo 16 - Landfill retaining wall.



Photo 17 – SMGW-40

