CALIFORNIA REGIONAL WATER QUALITY CONTROL BOARD SAN DIEGO REGION

2375 Northside Drive, Suite.100, San Diego, CA 92108 Phone (619) 516-1990 • Fax (619) 516-1994 http://www.waterboards.ca.gov/sandiego/

Amendment No. 1 to Clean Water Act Section 401 Water Quality Certification No. R9-2012-0083

PROJECT: CP San Onofre to CP Pulgas Double Track -

Stage 2: MP 216.65 to MP 218.3 Certification Number R9-2012-0083

APPLICANT: San Diego Association of Governments

401 B Street Suite 800

San Diego, CA 92101

Reg. Meas. ID: 387689 Place ID: 787023 Party ID: 39834 Person ID: 524619 WDID: 9000002522

On February 22, 2013, Clean Water Act Section 401 Water Quality Certification No. R9-2012-0083 (Certification) was issued to the San Diego Association of Governments (Applicant) for the CP San Onofre to CP Pulgas Double Track - Stage 2: MP 216.65 to MP 218.3 Project (Project). On December 26, 2018, the Certification was amended to reflect changes in the amount of impacts and mitigation locations.

By letter dated <u>April 10, 2017</u>, the Applicant requested the Certification be amended to <u>accommodate railway design changes and the relocation of compensatory mitigation</u> from onsite to offsite, due to the failure of the onsite mitigation.

Based on the Applicant's request, the California Regional Water Quality Control Board, San Diego Region (San Diego Water Board) is amending the Certification. Except as modified or superseded by the Certification modifications set forth below, all of the findings, provisions and other requirements of Certification No. R9-2012-0083 remain in full force and effect. The following changes are made to Certification No. R9-2012-0083 and are shown in underline/strikeout format to indicate added and removed language:

Page 2-3, PROJECT DESCRIPTION is modified as follows:

The construction of the Project will permanently impact 0.397 0.44 acres (1257 1,217 linear feet) of jurisdictional waters of the United States which include 0.017 0.01 acre (125 112 linear feet) of non-wetlands within Mulefat scrub and Riparian scrub habitats and 0.38 0.43 acre (1,132 1,105 linear feet) of wetlands waters within Mulefat scrub and Riparian scrub habitats. The Applicant reports that the Project purpose cannot be practically accomplished in a manner which would avoid or result in less adverse impacts to aquatic resources considering all potential practicable alternatives, such as the potential for alternate available locations, designs, reductions in size, configuration

San Diego Association of Governments CP San Onofre to CP Pulgas Double Track – Stage 2: MP 216.65 to MP 218.3 Certification No. R9-2012-0083

or density. Project impacts and compensatory mitigation are summarized in the following table:

Impacts and Compensatory Mitigation:	Acreage:	Linear feet:
Permanent Impacts to non-wetland waters of the U.S.	0.017 acre	125 linear feet
Temporary Impacts to non wetland waters of the U.S.	0.021 acre	161 linear feet
Permanent Impacts to wetland waters of the U.S.	0.38 acre	1,105 linear feet
Temporary Impacts to wetland waters of the U.S.	0.34 acre	1,395 linear feet
Mitigation: offsite establishment of wetlands	0.38 acre	1,105 linear feet
Mitigation: offsite enhancement of wetlands	1.101 acres, minimum	To be determined.
Mitigation: offsite establishment of non- vegetated drainages	-0.01 acre	112 linear feet
Mitigation: offsite enhancement of non- vegetated drainages	-0.028 acre	To be determined.

San Diego Association of Governments CP San Onofre to CP Pulgas Double Track –

Stage 2: MP 216.65 to MP 218.3 Certification No. R9-2012-0083 Certified: February 22, 2013 Amended: January 28, 2019

Mitigation: onsite restoration of wetlands	0.34 acre,	To be
	minimum	determined, but
		approximately
		1,395 linear feet.
		,

Pages 8-9 ADDITIONAL CONDITIONS: IMPACTS AND COMPENSATORY MITIGATON is modified as follows:

- A. Impacts to waters of the United State and/or State associated with the Project are limited to:
 - 1. Permanent impacts to non-wetland waters of the U.S. and State of no more than 0.017 0.01 acre and 125 112 linear feet.
 - 2. Temporary impacts to non-wetland waters of the U.S. and State of no more than 0.21 0.03 acre and 161 217 linear feet.
 - 3. Permanent impacts to wetland waters of the U.S. and State of no more than 0.38 0.43 acre and 1,132 1,105 linear feet.
 - 4. Temporary impacts to wetland waters of the U.S. and State of no more than 0.34 0.27 acre and 1,395 1,217 linear feet.
- B. A compensatory mitigation plan acceptable to the San Diego Water Board must be submitted within 60 days of issuance of this Certification.
- C. Mitigation must be in-kind with the impacts or be of a higher ecological function.
- D. Mitigation must be within the Santa Margarita San Luis Rey watershed.
- E. The mitigation plan must follow the 2008 Mitigation Rule².
- F. The Ceompensatory mitigation-plan must propose include the following:
 - 1. Establishment of a minimum of 0.38 acre, 1,132 linear feet, of wetlands as Mulefat scrub and Riparian scrub.
 - 2. Enhancement of a minimum of 1.101 acres of wetlands as Mulefat scrub and Riparian scrub.

¹ The 0.21 acre is a typographic error in the original Certification: it should have stated 0.021 acre.

² See Department of Defense, Department of the Army, Corps of Engineers, 33 CFR Parts 325 and 332 and Environmental Protection Agency, 40 CFR Part 230, Compensatory Mitigation for Losses of Aquatic Resources; Final Rule. Access at http://www.usace.army.mil/Missions/CivilWorks/RegulatoryProgramandPermits/mitig_info.aspx

San Diego Association of Governments

CP San Onofre to CP Pulgas Double Track –

Certified: February 22, 2013

Amended: January 28, 2019

Stage 2: MP 216.65 to MP 218.3 Certification No. R9-2012-0083

- 3. Establishment of a minimum of 0.017 acre, 125 linear feet, of non-vegetated drainages.
- 4. Enhancement of a minimum of 0.021 acre of non-vegetated drainages.
- 5. Onsite restoration of 0.34 acres, ~1,395 linear feet, of Riparian scrub and associated understory.

	<u>Impacts</u> (acres)	Impacts (linear ft.)	Mitigation for Impacts (acres)	Mitigation Ratio (area mitigated :area impacted)	Mitigation for Impacts (linear ft.)	Mitigation Ratio (linear feet mitigated :linear feet impacted)
Permanent Impacts						
Wetland	0.43	1,105	0.43 @ Foss 0.052 @ SLR Establishment ¹	1.14:1	<u>N/A</u>	N/A
Riparian Zone	0.01	112	1.13 @ Foss 0.325 @ SLR Enhancement ²	1.45:1	N/A	N/A
<u>Combined</u> <u>Totals</u>	<u>0.44</u>	<u>1,217</u>	<u>1.937</u>	<u>4.4:1</u>		
Temporary Impacts						
Wetland	0.27	1,217	0.38 @ SLR Enhancement ³	<u>1.27:1</u>		

San Diego Association of Governments CP San Onofre to CP Pulgas Double Track –

Stage 2: MP 216.65 to MP 218.3 Certification No. R9-2012-0083

Riparian Zone	0.03	217		

Certified: February 22, 2013

Amended: January 28, 2019

- 1. <u>Purchase of Wetland establishment credits from Foss Lake Mitigation (Foss) and San Luis Rey Mitigation (SLR)</u>
 Banks.
- 2. <u>Purchase of Wetland enhancement credits from Foss Lake Mitigation (Foss) and San Luis Rey Mitigation Banks</u> (SLR).
- On-site re-establishment of wetland and riparian flora was repeatedly attempted over a three year period as mitigation for temporary impacts. Changes to on-site hydrology prevented wetland and riparian flora to reestablish. Upland grasses and shrubs were established onsite where wetland/riparian mitigation failed.
 Temporary impacts were mitigated through the purchase of wetland mitigation credits from the San Luis Rey Mitigation Bank.

Page 17 ATTACHMENT 1: PROJECT INFORMATION is modified as follows:

Applicant:

Mr. Rob Rundle Keith Greer

Principal Planner

San Diego Association of Governments

Department of Land Use and Transportation Planning

Environmental/Public Facilities Planning

401 B Street

Suite 800

San Diego, CA 92101

Telephone: 619-699-6949 7390

Fax:

619-699-4888 1905

Email:

rob.rundle keith.greer@sandag.org

Page 20 ATTACHMENT 1: PROJECT INFORMATION is modified as follows:

Certification No. R9-2012-0083

Impacted Wetlands and Waters of the United States and State: Permanent impacts:

Wetland waters - - 0.38 acre, 1,132 linear feet.

Certified: February 22, 2013

Amended: January 28, 2019

Non-wetland waters - 0.017 acre, 125 linear feet.

Temporary:

Wetland waters — 0.34 acre, 1,395 linear feet.

Non-wetland-waters - 0.021 acre, 161 linear feet.

Compensatory Mitigation:

Compensatory mitigation will include the following:

- Offsite establishment of 0.38 acre, 1,132 linear feet, of wetlands as Mulefat scrub and Riparian scrub at Foss Lake.
- Offsite enhancement of 1.101 acres of wetlands as Mulefat scrub and Riparian scrub with linear feet to be determined at Foss Lake.
- Offsite establishment of 0.017 acre, 125 linear feet of nonvegetated drainages.
- Offsite enhancement of 0.021 acre of non-vegetated drainages with linear to be determined.
- Onsite restoration of 0.34 acre, approximately 1,395 linear feet, of riparian trees and associated understory.

Certified: February 22, 2013 Amended: January 28, 2019

January 2019

Notification: Any person aggrieved by this action of the San Diego Water Board may petition the State Water Resources Control Board (State Water Board) to review the action in accordance with the California Code of Regulations, title 23, sections 3867 and following. The State Water Board must receive the petition by 5:00 p.m., 30 days after the date of this Certification Amendment. Copies of the law and regulations applicable to filing petitions may be found on the Internet at:

http://www.waterboards.ca.gov/public_notices/petitions/water_quality or will be provided upon request.

I, David W. Gibson, Executive Officer, do hereby certify the forgoing is a full, true, and correct copy of Amendment No. 1 to Certification No. R9-2012-0083 issued on January 28, 2019.


ØÁVID W. GIBSON

Executive Officer


San Diego Water Board

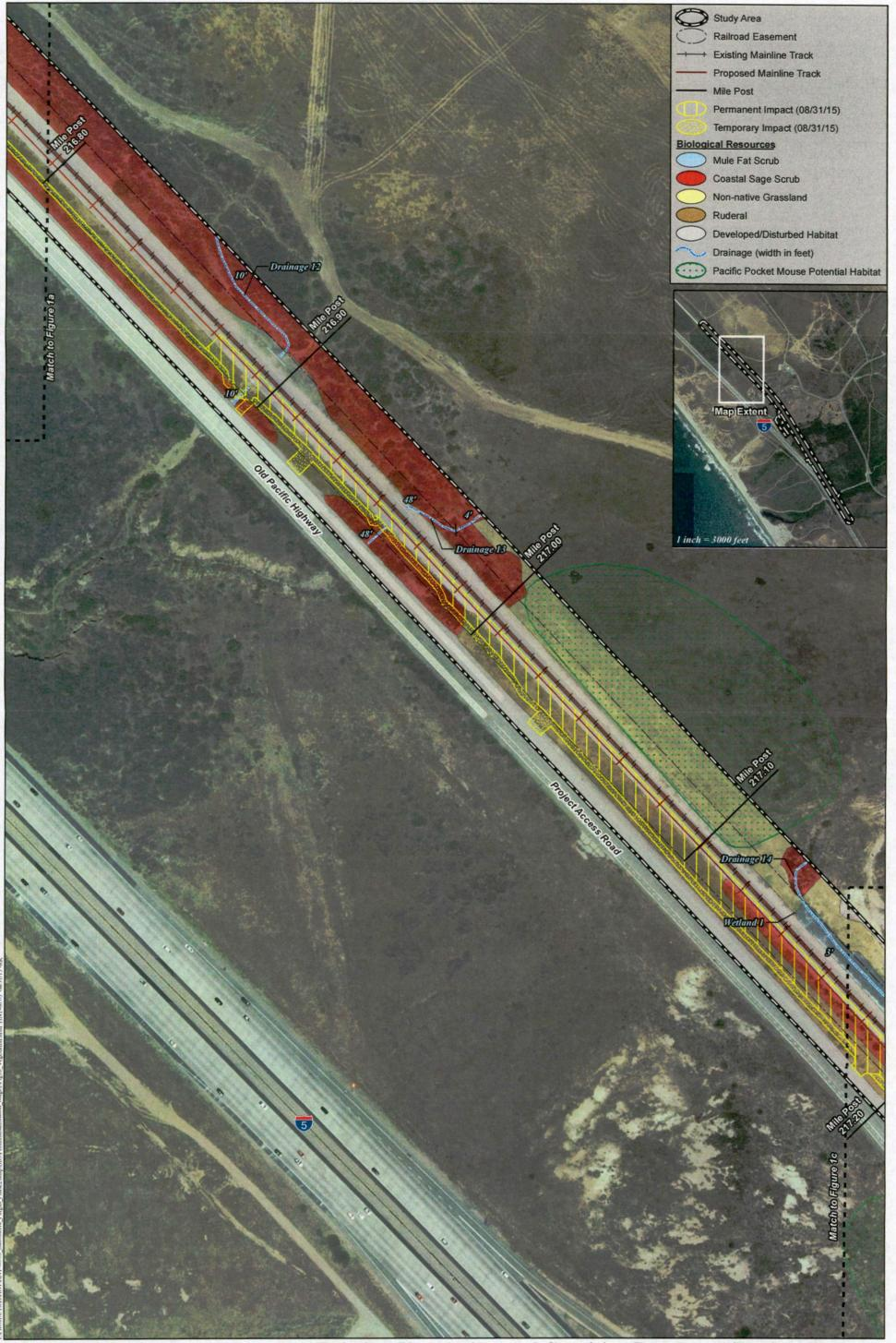
San Diego Association of Governments San Onofre to Pulgas Double Track Amendment 1 Certification No. R9-2012-0083

ATTACHMENT 1 REVISED PROJECT IMPACTS FIGURES (15)

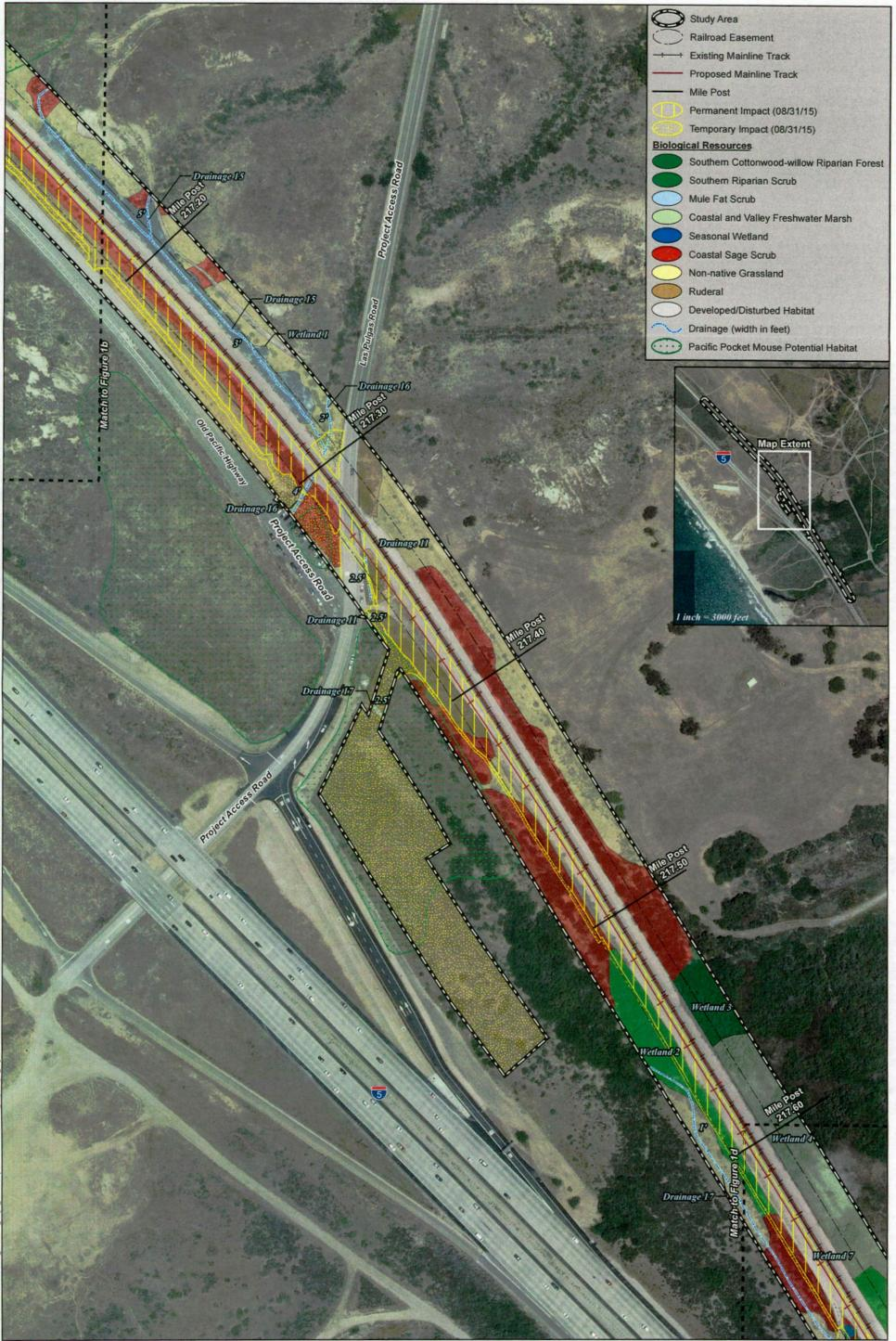




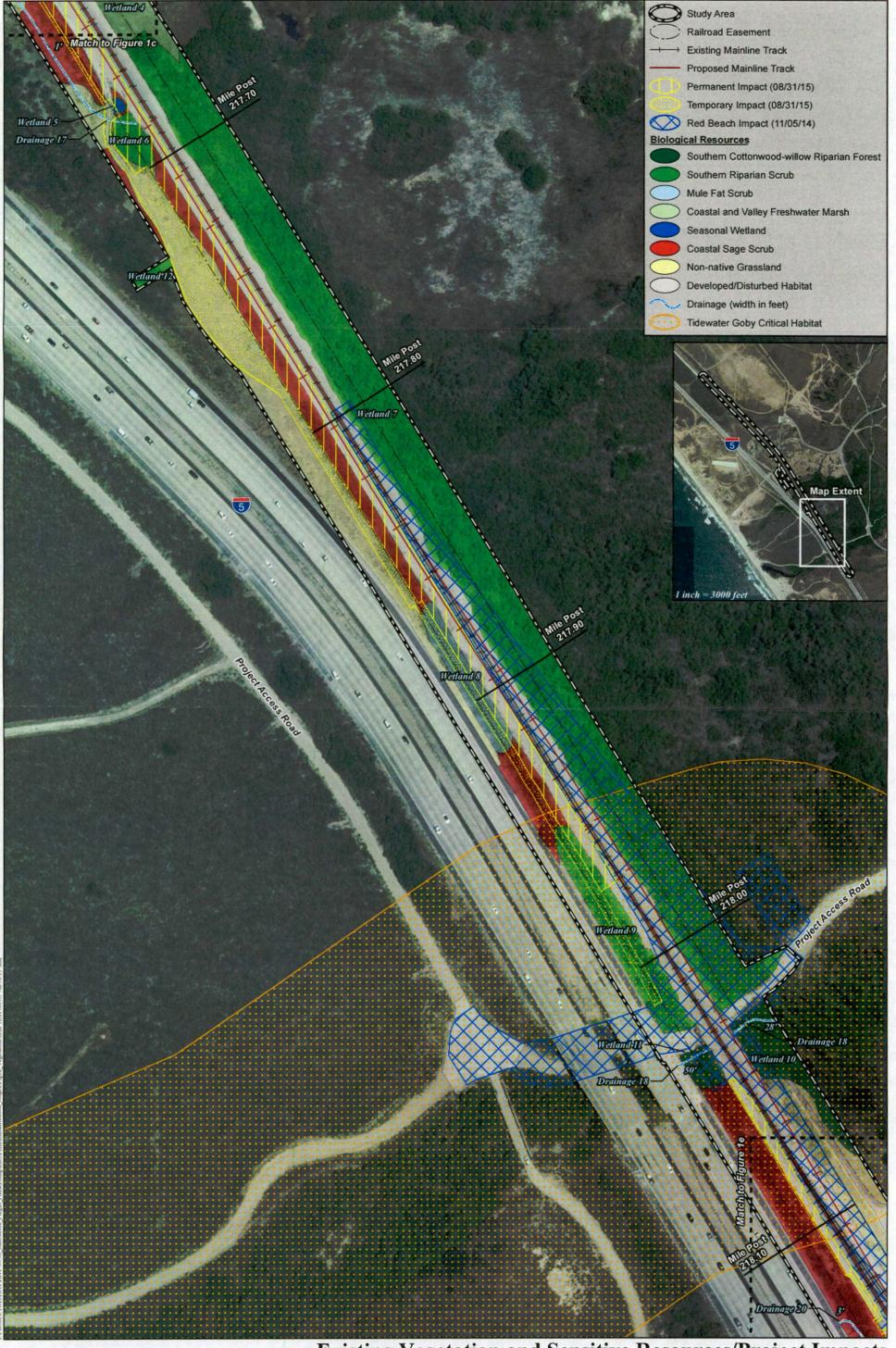


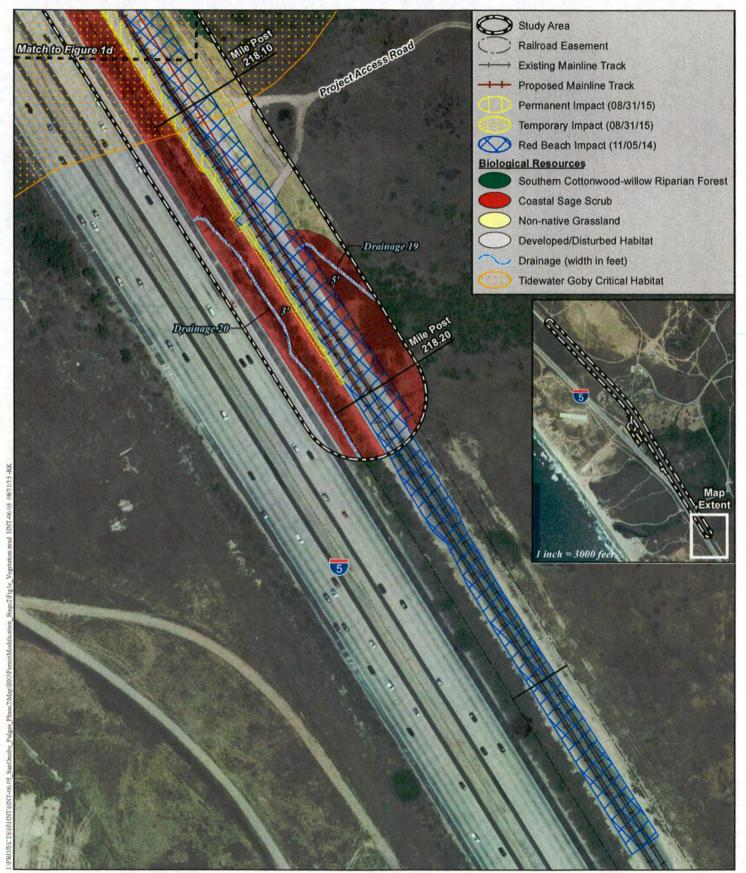














Existing Vegetation and Sensitive Resources/Project Impacts













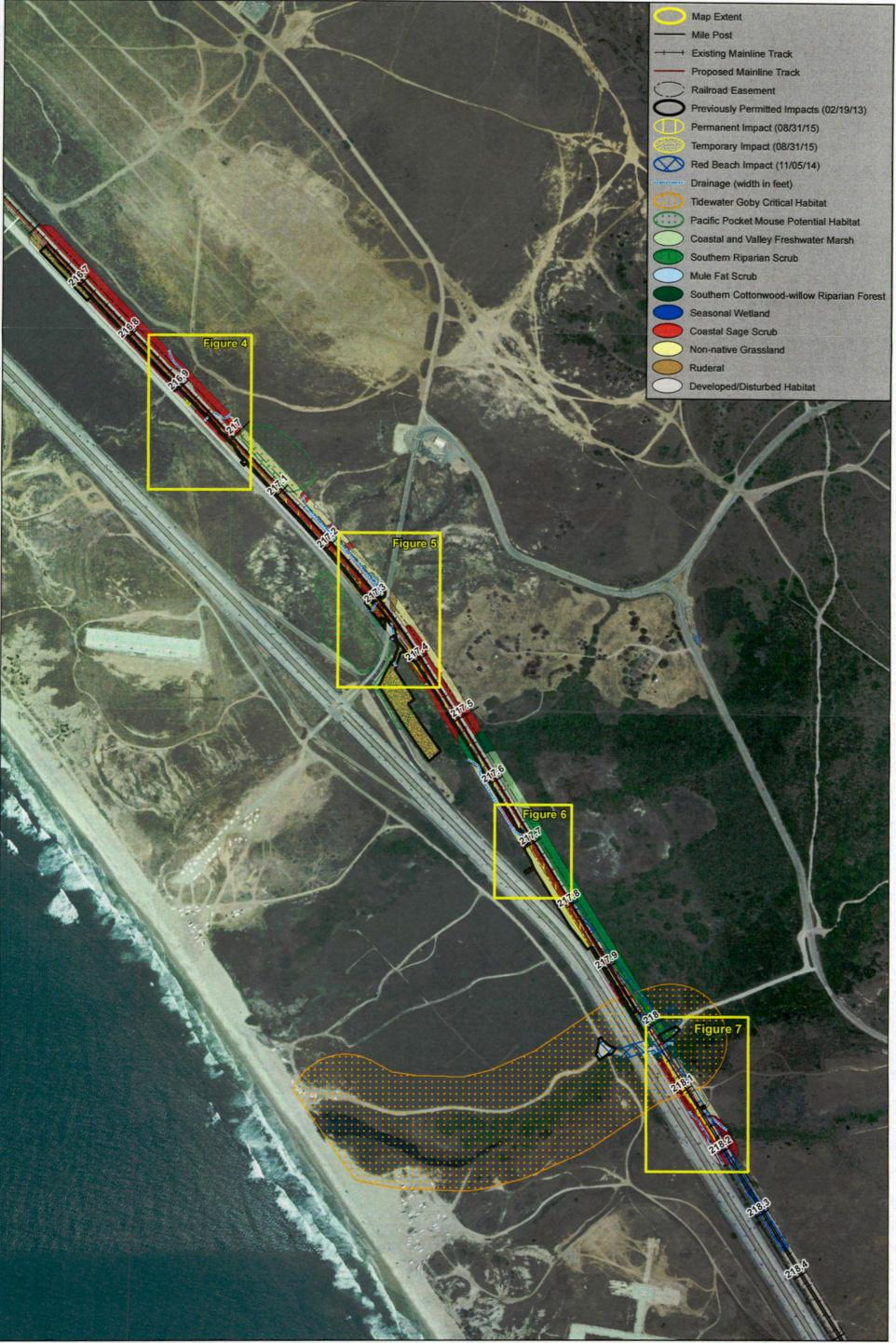




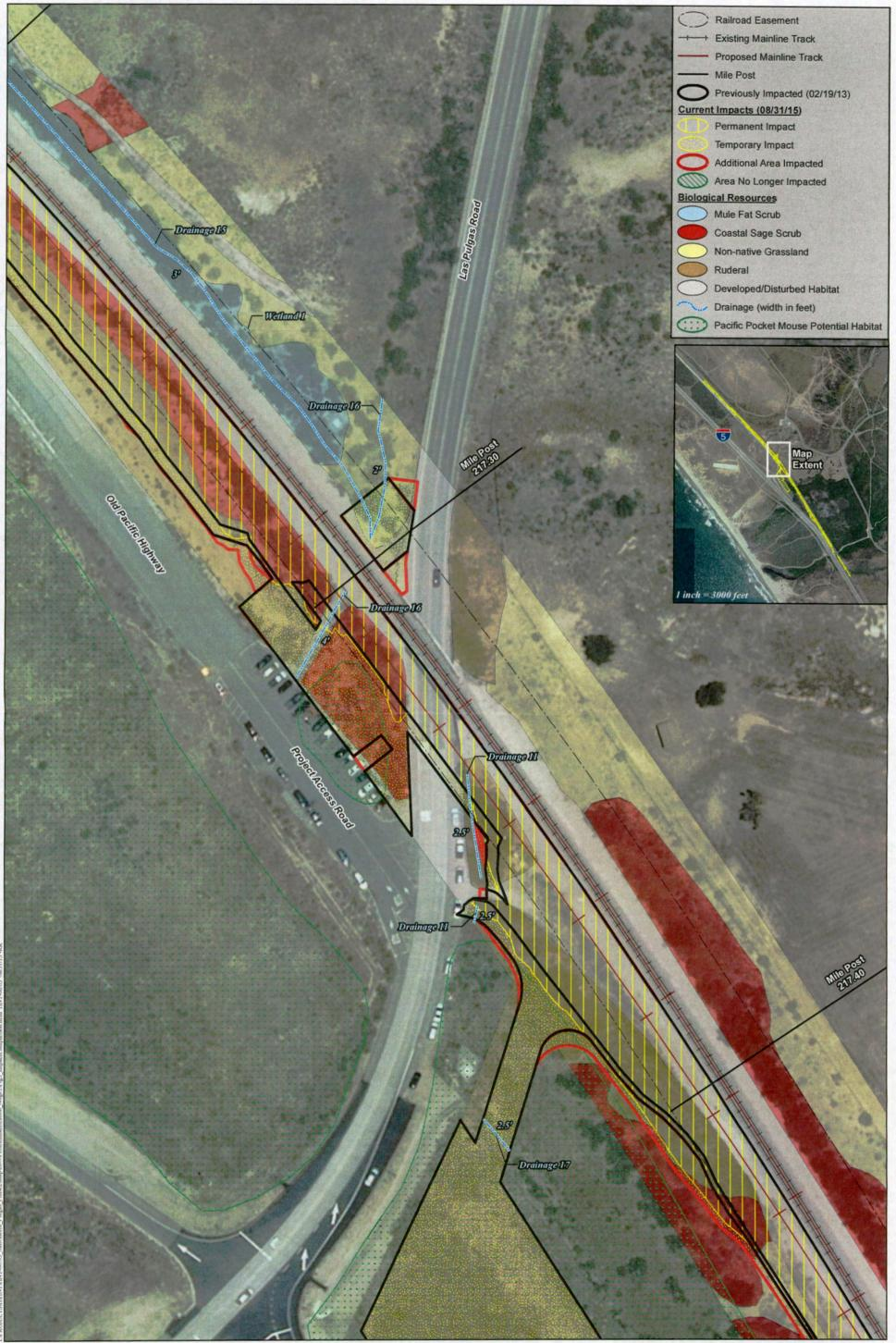




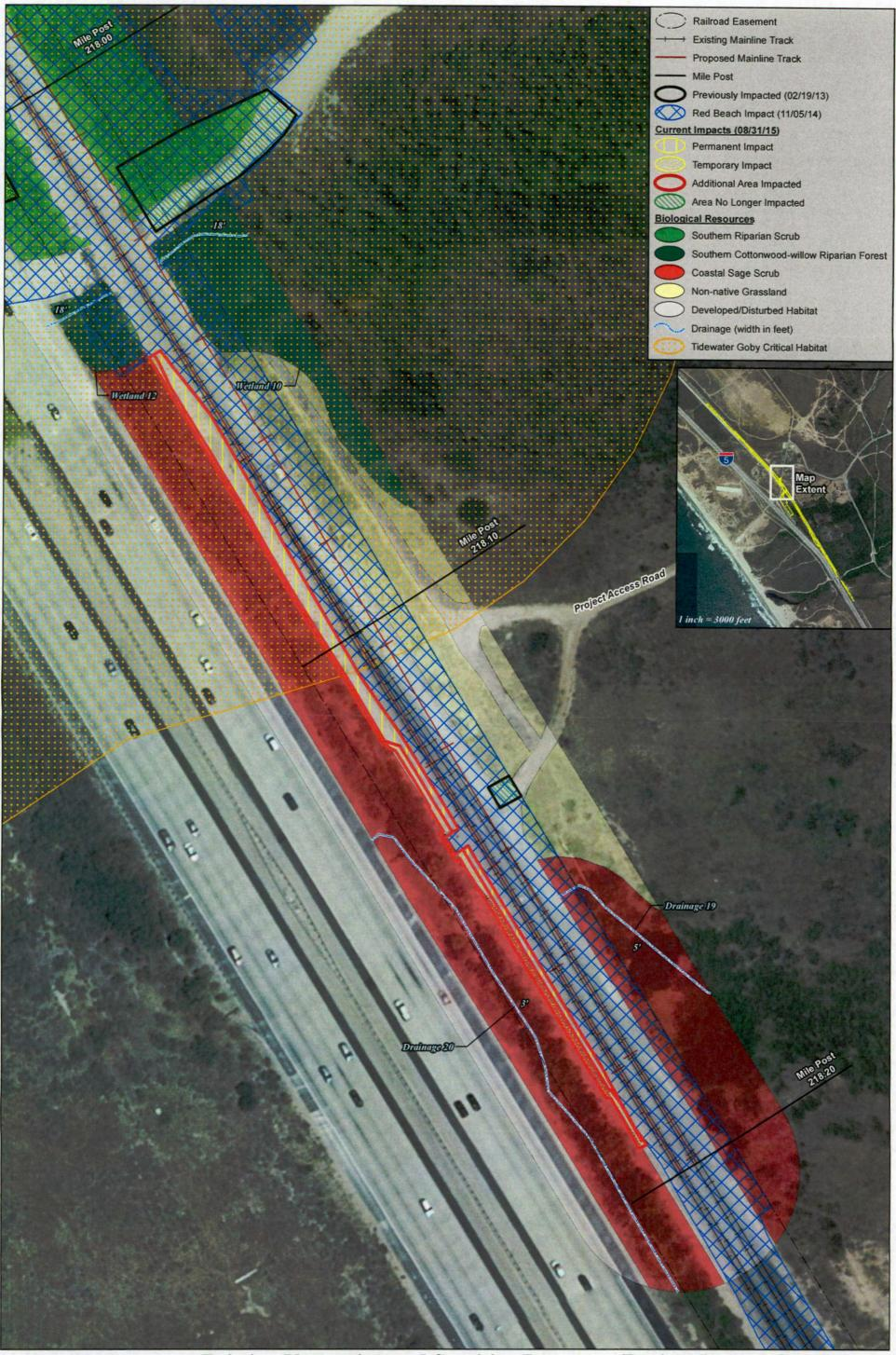




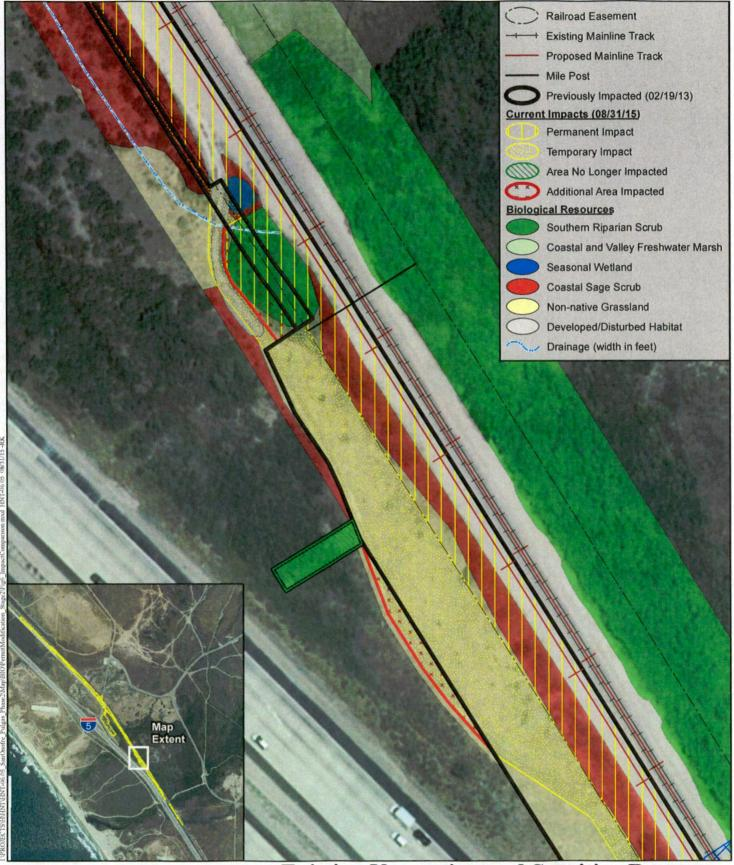
Impact Comparison between Current Permitted Project and Modified Project - Key Map









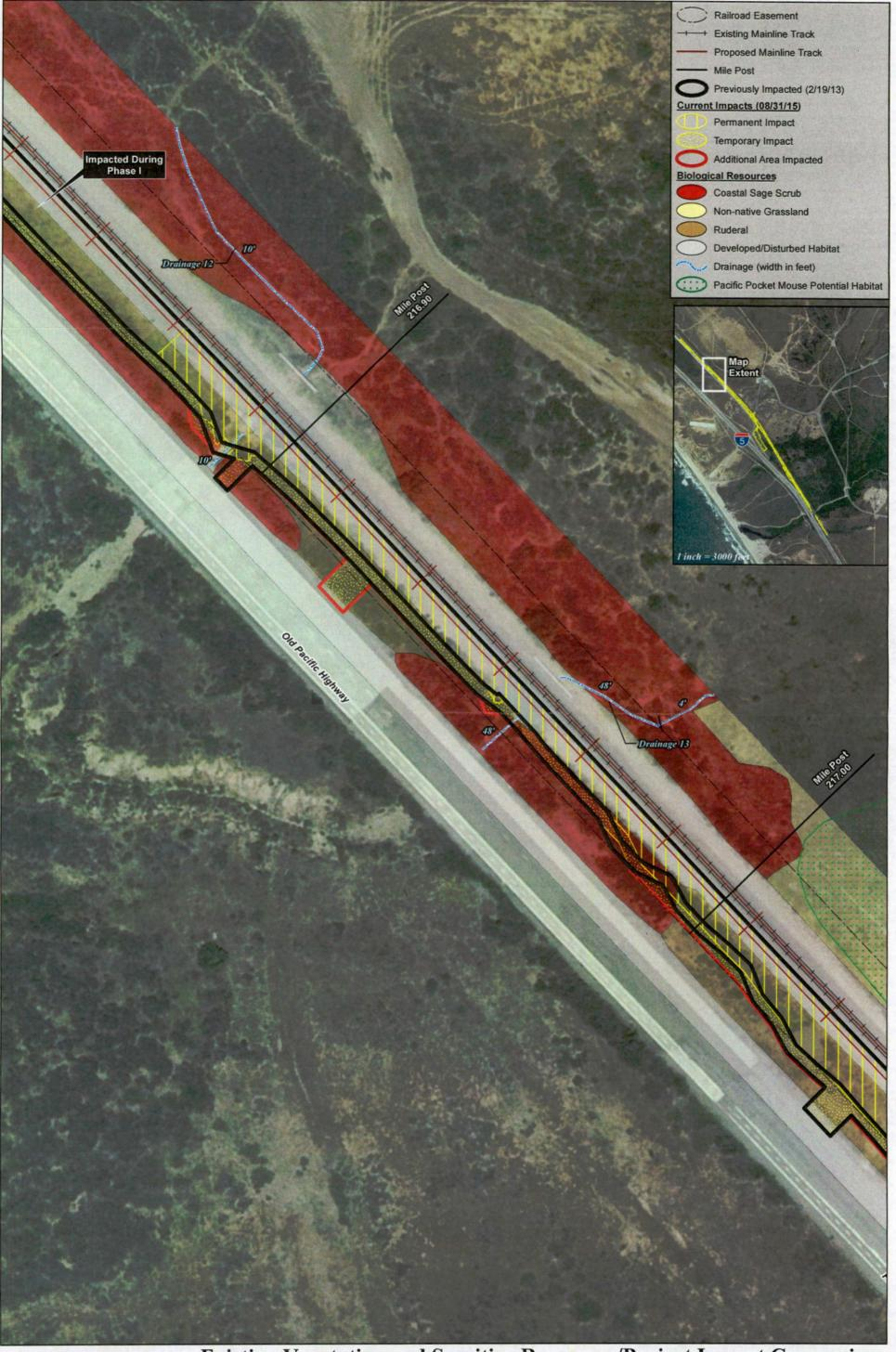


Existing Vegetation and Sensitive Resources
/Project Impact Comparison
CP SAN ONOFRE TO CP PULGAS DOUBLE TRACK PROJECT
STAGE 2: MP 216.5 TO MP 218.3

Figure 6





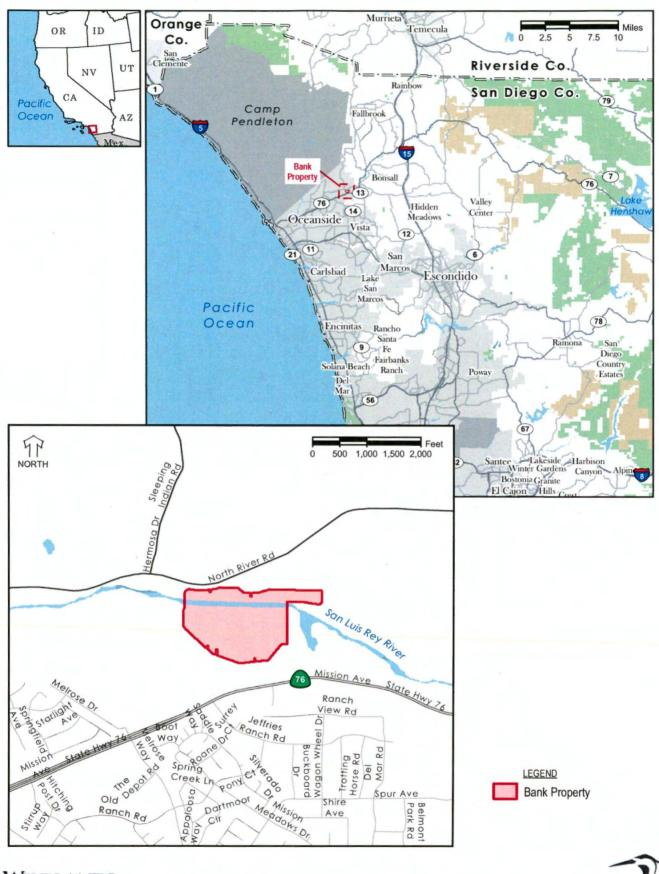




San Diego Association of Governments San Onofre to Pulgas Double Track Amendment 1 Certification No. R9-2012-0083

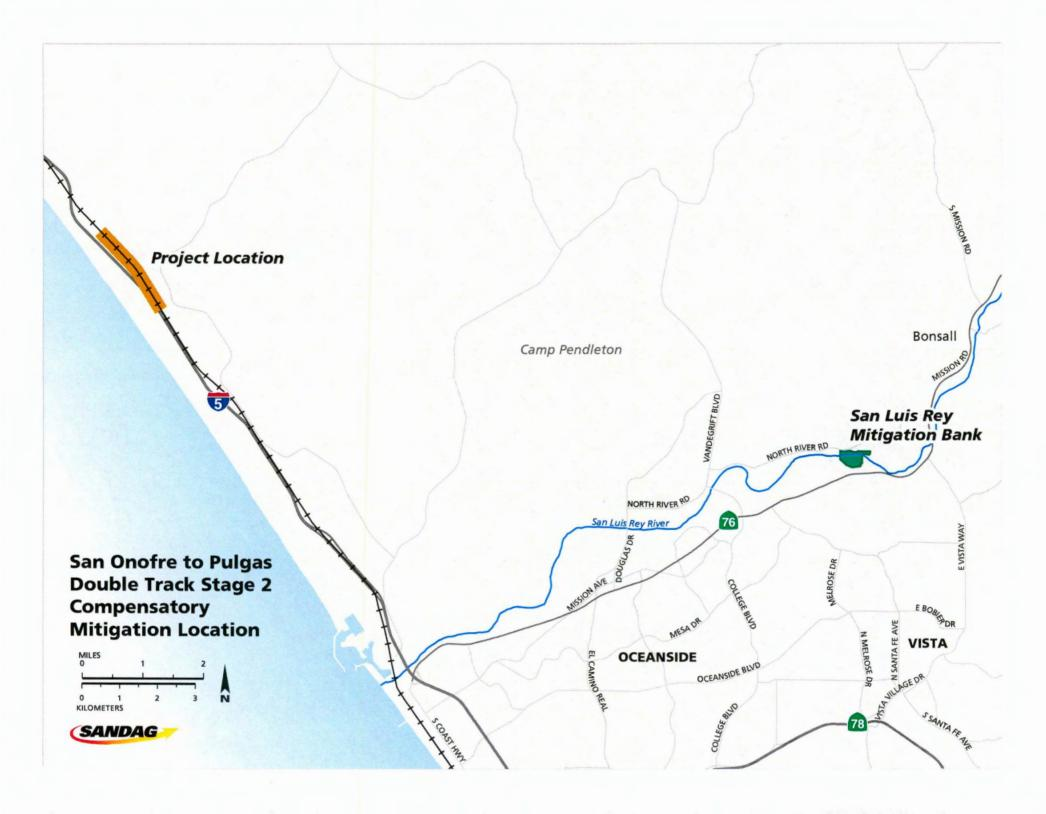
ATTACHMENT 2

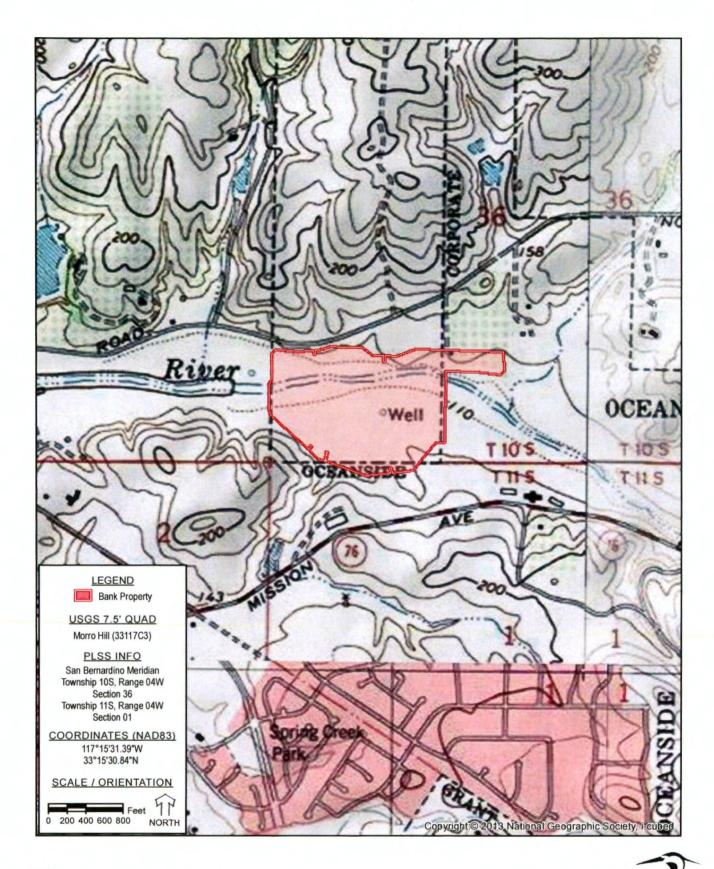
SAN LUIS REY MITIGATION BANK LOCATION MAPS AND FIGURES (4)



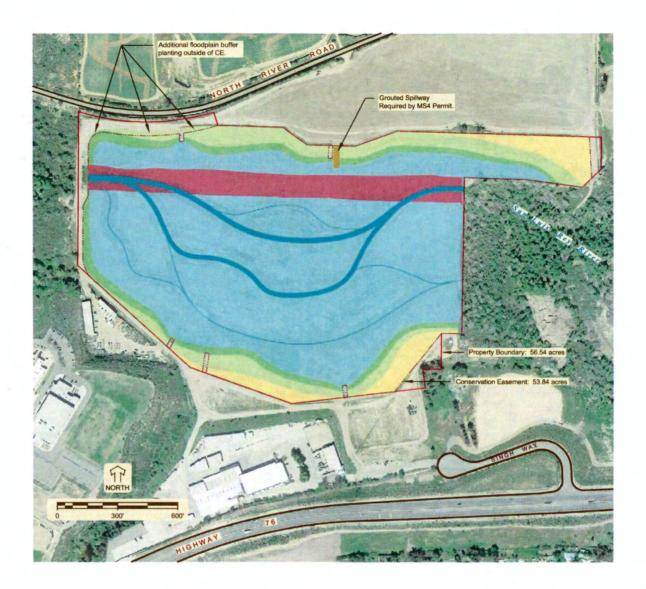
WILDLANDS

San Luis Rey Mitigation Bank RWQCB Annual Report Figure 1 Regional Vicinity Map





WILDLANDS





Habitat Type

Rehabilitated River: Wetland Waters of the U.S./State Re-established River: Wetland Waters of the U.S./State Re-established Floodplain: Waters of the U.S./State Re-established Floodplain: State jurisdictional/Non-Waters of the U.S. Re-established Grassland Buffer: Non-Waters of the U.S./State

Existing Riparian Forest*

Total: * Existing Riparian Forest is not a creditable habitat type.



San Diego Association of Governments San Onofre to Pulgas Double Track Amendment 1 Certification No. R9-2012-0083

ATTACHMENT 3

SAN LUIS REY MITIGATION BANK CREDIT INVENTORY LEDGER

	EY MITIGATION BANK VENTORY LEDGER				7		• • •		1. 2. 1.	•
· · · · · ·										
	Credit Purchaser Name Address Phone Number		Agency & Agency File Number(s)	Waters of the State (*50.27 Total Credits)						
							Buffer	Credits	Credit	Endowmer
Contract No.		Project Name		Wetland Waters of the U.S./State Credits (Rehabilitate)	Wetland Waters of the U.S./State Credits (Re-establish) *35.82 Credits	Waters of the U.S./State Credits (Re-establish) *3.87 Credits	Waters of the State/Non- waters of the U.S. (Re-establish) *5,30 Credits	Grassland Non waters of the U.S./State** (Re-establish) *3,25 Credits	Transfer Date	Amount
				1 110	OCIOZ OTOGRA	VIII CIGGIS			··	
	Credit Release #1 - 15% Bank Establ	ishment, January 28, 2015		0.790	5.380	0.680	0.800	0.490		
	Credit Release #2 - 25% As-Builts, Ju	uty 7, 2016		1.320	8.962	0.965	1,319	0,813		
	Credit Release #3 - 15% Year 2 Perio	rmance, June 14, 2018		0.790	5.380	0.580	0.800	0,490		
	Total Released to Date	1		2,900	19,712	2,125	2,919	1.793		
				ļ						
SLRMB-15-01	San Diego Gas & Electric Company 8315 Century Perk Court San Diego. CA 92123 (658) 837-3756	Various O & M Projects: 0.05 - Transmission Line 698 0.004 - ETS21593 Access Road Repair 2222341, CPEN 0.02 - e17 S2538 Tower 718311 Access Road Repair Access Road Repair 0.011 - e17 S31503 Access Rd Repair at Z510515 0.04 - e17 S31503 Access Rd Repair inidem Meadows 0.13 - Misston Trails Gas Access Road Repair 0.002 - e17 S31872 Project 0.0002 - e17 S31872 Project 0.0002 - e17 S3322 Project 0.01 - e17 S21593 Access Road Repair 2223141, CPEN Project 0.002 - e17 S3329 Torrey Pries Culvert Phase II 0.005 - e17 S3181.01 De Luz Crossing 0.034 - e17 S30903-01 Carlsbad Drainage Crossings 0.05 - e17 S3090	Corps SPL-2011-00271-PJB RWQCB R9-2015-0158 RWQCB R9-2015-0194 RWQCB R9-2016-0118 RWQCB R9-2016-0035 Corps SPL-2010-00159 RWQCB R0-2016-0215 SWRCB File No. TBD RWQCB R9-2015-0158 SWRCB R9-2015-0158 SWRCB NWP 12 SWRCB NWP 12 RWQCB R9-2017-0093 RWQCB R9-2018-0016 Chars to be determined		0.800				01/28/15	\$ 6.824.
	Bonsall Group, LLC 2603 Main Street, Surte 1300 Irvine, CA 92614		Corps SPL-2008-00617-RJV CDFW 1600-2014-0003-R5							
SLRMB-15-02	(949) 851-7259 McMelin QC2, LLC	Lilac del Cielo	RWQCB R9-2014-0015	 	0.440				01/29/15	\$ 3,753,
SLRMB-15-05	2750 Womble Road, Suite 200 San Diego, CA 92106 (619) 794-1208	Quarry Creek Master Plan	Corps SPL-2012-00807-RJV RWQCB R9-2013-0101		0.250				01/29/15	\$ 2,132,
SLRMB-15-07	Dougherty Citrus, Inc. 10872 Meads Ave. Orange, CA 92869 (714) 639-8221	Dougherty Citrus Residential	Corps SPL-2013-00832-PJB RWQCB R9-2013-0180			0.010			02/04/15	\$ 85.

z Marketing/Sales Loga Pending Logs/San Lule Rey 1 9/4/2018

-	Credit Purchaser Name Address Phone Number			Ĭ	Water						
		Project Name	Agency & Agency File Number(s)	(*53,52 Total Gredit Waters of the State (*50,27 Total Gredits)							
							Buffer	Credits	Credit	1	
Contract No.				Wetland Waters of the U.S./State Credits (Rehabilitate)	Wetland Waters of the U.S./State Credits (Re-establish)	Waters of the U.S./State Credits (Re-establish)	Waters of the State/Non- waters of the U.S. (Re-establish)	Grassland Non waters of the U.S./State** (Re-establish) *3.25 Credits	Transfer Date	Endowment Amount	
· · · · · ·	Harper Construction			15.28 Credits	135,82 Credits	13,87 Credits	*5.30 Credits	3.25 Credits			
SLRMB-15-08	2241 Kettner Blvd., Suite 300 San Diego, CA 92101-1769 (619) 233-7900	Camp Pendleton P-109 CNATT	Corps SPL-2012-00572-SAS		0.890				02/04/15	\$ 7,592.5	
SLRMB-15-03	Shea Homes Limited Partnership 9990 Mesa Rim Rd., Ste. 200 San Diego, CA 92121 (858) 526-6551	Staver Road	Corps SPL-2014-374 RWQCB R9-2014-0061	_	0.090				02/10/15	\$ 767,7	
SLRMB-15-04	City of San Marcos 1 Civic Center Drive San Marcos, CA 92069 (760) 744-1050	Citywide Storm Channel Maintenance	Corps SPL-2010-00371-RJV RWQCB 11C-063 CDFW 1600-2011-0232-R5		1,000				02/24/15	\$ 8,531.0	
SLRMB-15-09	San Diego Gas & Electric Company 8315 Century Park Court San Diego, CA 92123 (858) 654-0225	Jeff Valley Spillway Repair	Corps SPL-2014-00296-SAS RWQCB R9-2014-0057		0.020			:	03/03/15	\$ 170.6	
SLRMB-15-06	The Oceanside Project Owner LLC 2235 Encintas Blvd., Suite 216 Encinitas, CA 92024 (760) 944-7511	Villa Storia	CDFW 1800-2014-0242-R5		0.240				03/10/15	\$ 2,047.4	
SLRMB-15-10	North County Transit District 810 Mission Avenue Oceanside, CA 92054 (760) 968-6582	Bypass Freight Tract Emergency Repairs	Corps SPL-2013-00811-RJV		0.050				05/18/15	\$ 426.5	
SLRMB-15-11	Meritage Homes of California, Inc. 1250 Corona Pointe Ct., Ste. 210 Corona, CA 92879 (951) 547-8312	Sugarbush Development known as Quintessa	To be determined		0,100				05/20/15	\$ 853,11	
SLRMB-15-12	Lennar Homes of California, Inc. 980 Montecto Drive, Suite 302 Corons, CA 92879 (951) 817-3567	Briarwood Development	RWQCB R9-2015-0028	0,310	0.110				05/2 7/15	\$ 3,583,0	
SLRMB-15-13	Meritage Homes of California, Inc. 1250 Corona Pointe Ct., Ste. 210 Corona, CA 92879 (951) 547-8312	Sugarbush Development known as Quintessa	To be determined		0.020				07/06/15	\$ 170.63	
SLRMB-15-14	U.S. General Services Administration 795 E. San Ysidro Blvd. San Diego, CA 92173 (619) 730-7370	San Ysidro Land Port of Entry Improvements	Corps SPL-2015-00390-RAG		0.220				09/17/15	\$ 1,876.8	
SLRM8-15-15	Don Mechling 14633 High Valley Rd. Poway, CA 92064 (858) 748-5511	Mechling - High Valley Residential Development	RWQCB WQC No. 08C-016 Corps NWP No. 39		0.080				10/01/15	\$ 682.4	

	Credit Purchaser Name Address Phone Number			5 %		of the U.S. and 3,52 Total Cred		*			
			Agency & Agency File Number(s)	Waters of the State (*60.27. Total Credits)							
				1			Buffer	Credits	Credit		
Contract No.		Project Name		Wetland Waters of the U.S./State Credits (Rehabilitate)	Westland Waters of the U.S./State Credits (Re-establish)	Waters of the U.S./State Credits (Re-establish)	Waters of the State/Non- waters of the U.S. (Re-establish) *5.30 Credits	Grassland Non waters of the U.S./State** (Re-establish) *3.25 Credits	Transfer Date	Endowment Amount	
	Shea Homes Limited Partnership	 		1				1			
SLRMB-15-16	9990 Mesa Rim Rd., Ste. 200 San Diego, CA 92121 (858) 528-6551	Hidden Valley Estates	Corps SPL-2015-00409 RWQCB R9-2015-0101 CDFW 1600-2015-0104-R5		0.080				11/09/15	\$	682,48
SLRMB-15-17	Hinide Investment Properties, LLC 5350 Kearny Mesa Road San Diego, CA 92111 (858) 279-9700	A-Way Motors	Corps SPL-2015-00145-TOB RWQCB 813827 amon)		0.030				12/10/15	s	255.93
	Montecito Rench, LLC	,									
SLRMB-16-18	402 W. Broadway, Suite 1320 San Diego, CA 92101-8579 (619) 896-7355	Montecito Ranch	RWQCB R6-2013-0179		0.060				01/15/16	\$	511.86
	Alta Colina, LLC 560 First Street, Surte 104 Lake Oswego, OR 97035										
SLRMB-16-19	(503) 675-3925 Vallecitos Water District	Approved Tract Map 29476	RWQCB R9-2014-0129		0.020		ļ		01/20/16	\$	170.62
	201 Vallecitos de Oro San Marcos, CA 92069-1453		-	ŀ							
SLRMB-16-20	(760) 744-0460	Land Outfall Access Road	Corps SPL-2014-00706-RJV	l	0,430			.	01/22/16		3,668.33
Endowment fun	d deposit to bring amount deposited to Riverside County Transportation	o 15% minimum funding level for	Release #2 (as-builts) - February	17, 2016	 		ļ	 		\$ 7	2,556,9
	Department 3525 14th Street Riverside, CA 92501		Corps SPL-2006-02205-RJV CDFW 1600-2014-0234-R6								
SLRMB-16-21	(951) 955-1506 Kevin Gawle 2268 Via Aprilia	Clinton Keith Road Extension	RWQCB 07C-110 Corps SPL-2015-00346-WSZ			0.150			04/27/16	\$ 1	1,292.3
SLRMB-16-22	Del Mar, CA 92014 (619) 368-5172	Valley Ridge Estates Project	CDFW 1600-2015-0083-R5 RWQCB R9-2015-0088		0,060				06/06/16	\$	516.95
	Riverside County Transportation Department 3525 14th Street		2000								
SLRMB-16-23	Riverside, CA 92501 (951) 955-1506	Briggs Road Improvement at Warm Springs Creek Project	CDFW 1600-2015-0180-R6 RWQCB R9-2015-0173	i	0.020			<u> </u>	06/09/16	\$	172,32
	San Diego County Water Authority 4677 Overland Avenue San Diego, CA 92123	Carryover Storage and San	Corps SPL-2006-01015-RRS USFWS FWS-SDG-08B00061- 08F0732								
SLRMB-16-24	(858) 522-6758 SDG&E	Vincent Dem Raise	CDFW 1600-2008-0216-R5		3.230			ļ	08/05/16	\$ 27	7,829.26
	1010 Tavern Road, SD 1116 Alpine, CA 91901					i					
SLRMB-16-25	(858) 503-5211 FVS Partners, LLC	TL 629	RWQCB R9-2015-0142 Corps SPL-2014-00594-PJB		0.010			 	08/05/16	\$	86.16
	4100 Newport Place, Suite 400 Newport Beach, CA 92660	French Valley South Tenative	CDFW 1600-2014-0129-R6 CDFW 1600-2015-0106-R6]			
SLRM8-16-27	(619) 462-1515	Tract 30837	RWQCB R9-2014-0088	0.010	1				09/30/16	\$	86.16

				Waters of the State (*50,27 Total Credits)							
	Credit Purchaser Name		100000000000000000000000000000000000000				Buffer	Credits	Credit		
Contract No.	Address Phone Number	Project Name	Agency & Agency File Number(s)	Wetland Waters of the U.S./State Credits (Rehabilitate)	Wetland Waters of the U.S./State Credits (Re-establish)	Waters of the U.S./State Credits (Re-establish)	Waters of the State/Non- waters of the U.S. (Re-establish)	Grassland Non waters of the U.S./State** (Re-establish)	Transfer Date	Endowmen Amount	
	LS Terracina, LLC 55 E. Rincon Street, Suite 300 Corona, CA 92879	Terracina Residential	Corps SPL-2012-00852 CDFW 1600-2012-0189-R6	5.20 Credits			U.SU CIEURS				
SLRMB-16-28	(951) 898-5525 Reyes Construction, Inc./CPEN	Development	RWQCB R9-2012-0008	_	0.250			\longrightarrow	12/19/16	\$	2,153.9
SLRMB-17-29	7540 Metropolitan Drive, Suite 101 San Diego, CA 92108 (909) 62-2259	Stuart Mesa Road Repairs	Corps SPL-2015-00119-MBT		0.230				03/15/17	\$	2,014.5
SLRMB-16-26a	University of California, San Diego 9500 Gilman Drive Mail Code 0074 La Jolla, CA 92093-0074	UC San Diego Osler Parking Structure Project	Corps SPL-2016-00620-AP CDFW 1600-2016-0201-R5 RWQCB R9-2016-0184		0.150				05/17/17	\$	2,584.7
SLRMB-17-30	Washington Road 1 Inv., LLC 3121 Michelson Drive, Suite 150 Irvine, CA 92612 (949) 837-0404	Washington Street Improvement	Corps SPL-2016-00236-PJB CDFW 1600-2016-0019-R6 RWQCB R9-2016-0056		0,150				07/07/17	\$	1,313.8
SLRMB-17-31	City of Murrieta 1 Town Square Murrieta, CA 92562 (951) 461-6076	Clinton Keith Road at I-215 Interchange	RWQCB 07C-0114		0.200				07/12/17	\$	3,503.6
SLRMB-17-32	City of Murrieta 1 Town Square Murrieta, CA 92562 (951) 461-6076	Whitewood (Meadowlark) Road Between Baxter Road and Keller Road	Corps SPL-2015-00336-PJB CDFW 1600-2015-0069-R6 RWQCB R9-2015-0074		0,300				07/14/17	\$	5,255.4
SLRMB-17-33	FAIT Insurance Partnership, LLC 1151 Dove St., Suite 175 Newport Beach, CA 92660 (949) 252-9334	Murrieta's Hospitality Commons	RWQCB R9-2016-0193		0.050				08/03/17	\$	875,9
SLRMB-17-34	City of San Diego 525 B Street, Suite 750 San Diego, CA 92101 (619) 533-5275	Langmuir Street and Osler Street Storm Drain Improvements	RWQCB R9-2016-0209		0.040				09/26/17	s	700.7
	Western Pacific Housing, Inc. 2280 Wardlow Circle, Suite 100 Corona, CA 92880		Corps SPL-2015-00782-PJB CDFW 1600-2015-0175-R6								
SLRMB-17-35	(949) 837-0404 Tule Wind, LLC 6822 S. Lamar St. Littleton, CO 80128	Santa Rosa Highlands	RWQCB R9-2015-0174 County of San Diego		0.750					\$	13,138.5
SLRMB-17-36	(720) 357-3190 San Diego Association of Governments 401 B Street, Suite 800	Tule Wind	3300 09-019		0.050				12/15/17	\$	875.9
SLRMB-18-37	San Diego, CA 92101 (619) 595-5665	San Onofre to Pulgas Phase 2 Double Track	Corps SPL-2012-00705-CMS RWQCB 12C-083	1	0.380				01/02/18		6.656.8



CREDIT IN	VENTORY LEDGER		* .		, в, 1						`
				Waters of the U.S. and Buffar (*63.52 Total Credits)							
					Waters of the State (°50,27 Total Credits)						
	Credit Purchaser Name		1				Buffer Credits		Credit		
Contract No.	Address Phone Number	: Project Name	Agency & Agency File Number(s)	Wetland Waters of the U.S./State Credits (Rehabilitate) *5,28 Credits	Wetland Waters of the U.S./State Credits (Re-establish)	Waters of the U.S./State Credits (Re-establish)	Waters of the State/Non- waters of the U.S. (Re-establish) *5,30 Credits	Grassland Non- waters of the U.S./State** (Re-establish)	Transfer Date		owment nount
	Adfai 1. LLC	+	+	-5,28 Credits	*35,82 Credits	-3.87 Credits	5,50 C100ICE	3,25 Credits		├	
	8109 Santaluz Village Green South San Diego, CA 92127										
	(619) 559-0372 TOR Investments, L.P.	Riker Ranch Subdivision	RWQCB R9-2016-0084		0.120				01/18/18	\$	2,102.1
	1000 Pioneer Way El Cajon, CA 92020	Lake Jennings Park Road]			
SLRMB-18-39	(619) 247-4382	Subdivision	RWQCB R9-2015-0146		0,050			i I	05/09/18	\$	917.7
EL 1140 40 40	Mr. Joseph Justus 33402 Hillorst Ct Wildomer, CA 92595 (951) 300-6403	Hillcrest Court	RWQCB R9-2017-0115		0.010				05/16/18		183.50
SLRMB-18-40	Lakeside Fire Protection District 1566 Metvin Lane El Cajon, CA 92021	Pilitorest Court	Corps SPL-2018-00199		0.010				03/10/10	i	183.50
SLRMB-18-41	(619) 972-2765	Lakeside Fire Station #1	RWQCB R9-2018-0064			0,060			06/06/18	\$	1,101.35
	Raul Cervantes 13654 Sage Meadow Lane Valley Center, CA 92082										
SLRMB-18-42	(780) 738-8800	Culverts of Cervantes	RWQCB R9-2017-0186	+	0.010		<u> </u>	1	06/28/18	1	183,5
	TOTAL CREDITS SOLD	 		0,320	10.990	0.220	0.000	0.000		<u> </u>	
	AVAILABLE CREDITS	1,		2,580	8,722	1.905	2,919	1,793	•	e 48	5,488.02

^{*}Total Credits are subject to the Credit Release Schedule as specified in Exhibit F-1 of the Bank Enabling Instrument.
**Grassland Credits not approved by CDFW.

San Diego Association of Governments San Onofre to Pulgas Double Track Amendment 1 Certification No. R9-2012-0083

ATTACHMENT 4

SAN LUIS REY MITIGATION BANK AGREEMENT FOR SALE OF MITIGATION CREDITS DECEMBER 15, 2017

AGREEMENT FOR SALE OF MITIGATION CREDITS SAN LUIS REY MITIGATION BANK

USACE File No. SPL-2012-00705-CMS RWQCB File No. 12C-083

This Agreement is made and entered into this ______ day of December, 2017 by and between WILDLANDS SLR HOLDINGS I, LLC, a Delaware limited liability company ("Bank Sponsor") and SAN DIEGO ASSOCIATION OF GOVERNMENTS, a California public agency ("Project Proponent"), collectively referred to as "Parties," as follows:

RECITALS

- A. Bank Sponsor has developed the San Luis Rey Mitigation Bank ("Bank") located in San Diego County, California; and
- B. The Bank has been developed pursuant to a Bank Enabling Instrument entered into by and between Bank Sponsor, United States Army Corps of Engineers ("USACE"), and California Department of Fish and Wildlife ("CDFW"); and
- C. Bank Sponsor has received the approval of the USACE and CDFW to operate the Bank as a mitigation bank with wetland waters of the United States/State credits, waters of the United States/State credits and buffer credits for sale as compensation for the loss of waters of the United States, waters of the State and/or State jurisdictional habitats; and
- D. Project Proponent is seeking to implement the project described on Exhibit "A" attached hereto ("Project"), which would unavoidably and adversely permanently impact waters of the U.S. thereon, and seeks to compensate for such impacts by purchasing 0.38 acre of Reestablished River: Wetland Waters of the U.S./State credits from Bank Sponsor; and
- E. Project Proponent has been authorized by USACE (File No. SPL-2012-00705-CMS) and Regional Water Quality Control Board ("RWQCB") (File No. 12C-083) to purchase 0.38 acre of Re-established River: Wetland Waters of the U.S./State credits; and
- F. Project Proponent desires to purchase from Bank Sponsor and Bank Sponsor desires to sell to Project Proponent 0.38 acre of Re-established River: Wetland Waters of the U.S./State credits.

NOW, THEREFORE, THE PARTIES AGREE AS FOLLOWS:

1. Bank Sponsor hereby agrees to sell to Project Proponent and Project Proponent hereby agrees to purchase from Bank Sponsor 0.38 acre of Re-established River: Wetland Waters of the U.S./State credits ("Credits") for the purchase price of \$218,500.00 ("Purchase Price"). The Purchase Price for said Credits shall be paid by wire transfer of funds according to written instructions by Bank Sponsor to Project Proponent, or by check payable to "Wildlands"

SLR Holdings I, LLC." Upon receipt of the Purchase Price, Bank Sponsor will deliver to Project Proponent an executed Bill of Sale in the form attached hereto as Exhibit "B."

- 2. The sale and transfer herein is not intended as a sale or transfer to Project Proponent of a security, license, lease, easement, or possessory or non-possessory interest in real property, nor the granting of any interest of the foregoing.
- 3. Project Proponent shall have no obligation whatsoever by reason of the purchase of the Credits, to support, pay for, monitor, report on, sustain, continue in perpetuity, or otherwise be obligated or liable for the success or continued expense or maintenance in perpetuity of the Credits sold, or the Bank. As required by law, Bank Sponsor shall monitor and make reports to the appropriate agency or agencies on the status of any Credits sold to Project Proponent. Bank Sponsor shall be fully and completely responsible for satisfying any and all conditions placed on the Bank or the Credits, by all state or federal jurisdictional agencies.
- 4. The Credits sold and transferred to Project Proponent shall be nontransferable and non-assignable, and shall not be used as compensatory mitigation for any other Project or purpose, except as set forth herein.
- 5. Project Proponent must deliver the Purchase Price to Bank Sponsor within 30 days of the date of this Agreement. After the 30-day period this Agreement will be considered null and void and Bank Sponsor shall have no further obligations hereunder.

IN WITNESS WHEREOF, the parties have executed this Agreement the day and year first above written.

BANK SPONSOR

WILDLANDS SLR HOLDINGS I, LLC, a Delaware limited liability company

Its: Mark Heintz, Manager

PROJECT PROPONENT

SAN DIEGO ASSOCIATION OF GOVERNMENTS, California public agency

Name: Charles Mucos Stoll

Its: Director of Land Use and Transportation Planning

Exhibit "A"

DESCRIPTION OF PROJECT TO BE MITIGATED

A total of 5.8 miles of second mainline rail track will be added to the LOSSAN coastal rail line within the U.S. Marine Corps Base Camp Pendleton. The project spans San Onofre State Park to Las Flores Creek just south of Las Pulgas Road in the NCTD railroad right-of-way. The project also includes the replacement of two rail bridges, the addition of a universal track crossover, and new signaling. SANDAG has completed the engineering, environmental permitting, and design of the entire project, which is being built in two stages.

SANDAG completed Stage 1 of construction in November 2015. The project added 4.2 miles of double track from San Onofre State Park to Las Flores Creek just south of Las Pulgas Road in the NCTD railroad right-of-way. Stage 1 also included the replacement of a wood timber trestle bridge, built in 1931, with a modern concrete structure, new signaling, and a retaining wall. The project was ranked as the No. 1 priority among all rail projects in San Diego County according to the 2009 LOSSAN Prioritization Analysis compiled for SANDAG.

The second stage of construction will complete a 1.6-mile segment of second track from north of Las Pulgas Road to Las Flores Creek, on Camp Pendleton, north of Oceanside in the County of San Diego, California.

Exhibit "B"

BILL OF SALE

Contract # SLRMB-18-37

USACE File No. SPL-2012-00705-CMS

RWQCB File No. 12C-083

In consideration of \$218,500.00, receipt of which is hereby acknowledged,

WILDLANDS SLR HOLDINGS I, LLC, a Delaware limited liability company ("Bank

Sponsor") does hereby bargain, sell and transfer to the SAN DIEGO ASSOCIATION OF

GOVERNMENTS, a California public agency ("Project Proponent") 0.38 acre of Re-established

River: Wetland Waters of the U.S./State Credits for the San Onofre to Pulgas Phase 2 Double

Track Project, in the San Luis Rey Mitigation Bank in San Diego County, California, developed

and approved under the authority of the United States Army Corps of Engineers and California

Department of Fish and Wildlife.

Bank Sponsor represents and warrants that it has good title to the Credits, has good right

to sell the same, and that they are free and clear of all claims, liens, or encumbrances.

Bank Sponsor covenants and agrees with the Project Proponent to warrant and defend the

sale of the Credits hereinbefore described against all and every person and persons whomsoever

4

lawfully claiming or to claim the same.

DATED: January 2, 2018

WILDLANDS SLR HOLDINGS I, LLC, a Delaware limited liability company

By:

Name:

Its:

Wildlands, Manager

Mark Heintz, Manager

M:marketing\Agreement\saleSLR_SAN ONOFRE.doc

Revised: 1/3/2018