ROBERT D. THORNTON (CA 72934) rthornton@nossaman.com MARY LYNN COFFEE (CA 145605) ASHLEY J. REMILLARD (CA 252374) DAVID J. MILLER (CA 274936) NOSSAMAN LLP 18101 Von Karman Avenue **Suite 1800** 5 Irvine, CA 92612 Telephone: (949) 833-7800 (949) 833-7878 Facsimile: 7 Attorneys for Petitioner 8 Foothill/Eastern Transportation Corridor Agency 9 10 **BEFORE THE CALIFORNIA** 11 STATE WATER RESOURCES CONTROL BOARD 12 13 In the Matter of the Petition of: PETITION FOR REVIEW AND 14 THE FOOTHILL/EASTERN MEMORANDUM OF POINTS AND TRANSPORTATION CORRIDOR AGENCY **AUTHORITIES IN SUPPORT THEREOF** 15 FOR REVIEW OF ACTION, AND FAILURE TO ACT, BY THE CALIFORNIA 16 REGIONAL WATER QUALITY CONTROL BOARD, SAN DIEGO REGION, IN 17 CONNECTION WITH WASTE DISCHARGE 18 REQUIREMENTS, TENTATIVE ORDER NO. R9-2103-0007 19 20 21 22 23 24 25 26 27 28 Petition for Review 343998 7.DOC

Pursuant to Water Code section 13320 and California Code of Regulations, title 23, section 2050, the Foothill/Eastern Transportation Corridor Agency ("F/ETCA") hereby petitions 3 the State Water Resources Control Board ("State Board") for review of certain actions, and failure to act, by the California Regional Water Quality Control Board for the San Diego Region 4 ("Regional Board"). F/ETCA seeks review of the Regional Board's June 19, 2013 denial of Waste Discharge Requirements (Tentative Order No. R9-2013-0007) ("Revised Tentative Order") for the Tesoro Extension Project ("Project") – a 5.5 mile extension of State Route 241 ("SR 241") in Orange County. In denying the Revised Tentative Order, the Regional Board abused its discretion and otherwise failed to act in accordance with law. More specifically, the Regional Board violated mandatory requirements of the California Environmental Quality Act ("CEOA") applicable to responsible agencies, failed to adopt any findings in violation of law, acted in excess of its jurisdiction because it denied the Revised Tentative Order for reasons 12 wholly unrelated to water quality, and relied upon irrelevant and incompetent information. 1. **CONTACT INFORMATION FOR PETITIONER:** F/ETCA's mailing address, telephone number and email address are as follows: Robert D. Thornton Nossaman LLP 18101 Von Karman **Suite 1800** Irvine, CA 92620-1047 Phone: (949) 833-7800 Email: rthornton@nossaman.com 20 SPECIFIC ACTION OR INACTION OF THE REGIONAL BOARD THAT THE 2. STATE BOARD IS REQUESTED TO REVIEW: F/ETCA brings this petition to request review and reversal of the Regional Board's final decision to deny the Revised Tentative Order relating to the Project. A copy of the Revised Tentative Order recommended for adoption by the Regional Board staff is attached hereto as 26 Exhibit 1.

Petition for Review

343998 7 DOC

1

2

5

7

8

9

10

11

13

14

15

16

17

18

19

21

22

23

24

25

27

#### 3. DATE ON WHICH THE REGIONAL BOARD ACTED OR REFUSED TO ACT:

By a three-to-two vote, the Regional Board denied the Revised Tentative Order at a public hearing on June 19, 2013.

# 4. A FULL AND COMPLETE STATEMENT OF THE REASONS THE ACTION OR FAILURE TO ACT WAS INAPPROPRIATE OR IMPROPER:

As more fully set forth in F/ETCA's Memorandum of Points and Authorities below, in denying the Revised Tentative Order, the Regional Board abused its discretion and otherwise failed to act in accordance with governing law, failed to adopt written findings as required by law, and exceeded the Regional Board's jurisdiction. Specifically, but without limitation, the Regional Board:

- a. Violated section 21167.3 of the Public Resources Code which requires the Regional Board to assume that the environmental documentation for the Project complies with CEQA;
- b. Violated section 15050 of the Guidelines for the Implementation of the California Environmental Quality Act (Cal. Code Regs., tit. 14, § 15000 et seq.; hereinafter "CEQA Guidelines") which provides that the CEQA determinations of the lead agency are final and conclusive on the Regional Board;
- c. Failed to comply with applicable law requiring the Regional Board to make findings describing the facts relied upon by the Regional Board to support its decision, and explaining the factual and legal basis of the Regional Board's decision;
- d. Exceeded the Regional Board's statutory authority because it denied the Revised Tentative Order for reasons wholly unrelated to the Regional Board's water quality jurisdiction; and
- e. Relied upon incompetent and irrelevant information.

#### 5. THE MANNER IN WHICH THE PETITIONER IS AGGRIEVED:

F/ETCA is a Joint Powers Agency formed by the County of Orange and 12 cities in the

Petition for Review

343998 7.DOC

27

28

County to plan, finance, design, construct and operate a toll highway system in Orange County, California. The F/ETCA Board Members are all elected officials who collectively represent 1.8 million people. F/ETCA has proposed the Project, a 5.5 mile long extension of the existing SR 241 from its current terminus at Oso Parkway to Cow Camp Road immediately north of SR 74 in Orange County. The purpose of the Project is to reduce existing and forecasted deficiencies and congestion on Interstate 5 and the arterial network in southern Orange County. F/ETCA is the CEQA lead agency for the proposed Project.

The Regional Board's denial of the Tentative Order prevents the timely implementation of the Project, which is an element of the Southern California Regional Transportation Plan, and the general plans of the County of Orange and of every city in south Orange County. The Regional Board's decision also adversely impacts implementation of the South Coast Air Quality Management Plan which identifies the Project as a Transportation Control Measure necessary for Southern California to reduce air emissions and comply with state and federal air quality laws. The Regional Board's decision will result in an increase in the severe and unsafe congestion on Interstate-5 and local arterials in south Orange County, adversely impact air quality, and adversely impact the public health and safety of the 1.8 million people represented by the F/ETCA Board Members and the residents of Southern California generally.

## 6. THE SPECIFIC ACTION THE PETITIONER REQUESTS:

F/ETCA requests that the State Board adopt the Revised Tentative Order recommended by the Regional Board staff. In the alternative, F/ETCA requests that the State Board reverse and remand the Regional Board's decision to deny the Revised Tentative Order, with instructions to comply with applicable law and adopt the Revised Tentative Order.

# 7. STATEMENT OF POINTS AND AUTHORITIES IN SUPPORT OF LEGAL ISSUES RAISED IN PETITION:

Please see F/ETCA's Memorandum of Points and Authorities below and incorporated by reference as if fully set forth herein.

Petition for Review

1 8. STATEMENT THAT THE PETITION HAS BEEN SENT TO THE APPROPRIATE REGIONAL BOARD AND TO THE DISCHARGERS, IF NOT 2 THE PETITIONER: 3 A true and correct copy of this Petition and Memorandum of Points and Authorities with 4 attached Exhibits was mailed to the Regional Board via First Class mail on July 18, 2013. 5 STATEMENT THAT THE ISSUES RAISED IN THE PETITION WERE PRESENTED TO THE REGIONAL BOARD BEFORE THE REGIONAL BOARD 6 ACTED, OR AN EXPLANATION OF WHY THE PETITIONER COULD NOT RAISE THOSE OBJECTIONS BEFORE THE REGIONAL BOARD: 7 As more fully set forth in F/ETCA's Memorandum of Points and Authorities below, the 8 Regional Board denied the Revised Tentative Order against the recommendation of the Regional 9 Board staff, without adopting a resolution, and without making any findings identifying the facts 10 relied upon by the Regional Board or explaining the factual or legal basis for its decision. As 11 such, F/ETCA was unable to raise certain substantive issues or objections before the 30-day 12 deadline to petition the State Board pursuant to Water Code section 13320, subdivision (a). 13 Otherwise, to the extent possible, the substantive issues and objections raised herein were 14 presented to the Regional Board. Specifically, F/ETCA submitted extensive documentation in 15 support of the Revised Tentative Order including, but not limited to, written comments dated 16 March 29, 2013 and June 7, 2013, and oral testimony before the Regional Board during public 17 hearings on March 13, 2013 and June 19, 2013. 18 19 DATED: July 18, 2013 Respectfully Submitted, 20 NOSSAMAN LLP 21 22 By: 23 BERT D. THORNTON MARY LYNN COFFEE 24 ASHLEY J. REMILLARD DAVID J. MILLER 25 Attorneys for Petitioner FOOTHILL/EASTERN TRANSPORTATION 26 CORRIDOR AGENCY 27 28

Petition for Review

343998 7.DOC

# TABLE OF CONTENTS

3	1.		
1			INTRODUCTION1
4	2.		FACTUAL BACKGROUND
5		A.	The Tesoro Extension Project
6		B.	Overview of California Environmental Quality Act Review4
7		C.	The Tentative Order6
8		D.	Revised Tentative Order8
9		E.	The Regional Board's Decision11
10	3.		ARGUMENT
12		A.	Standard of Review
13		B.	The Regional Board Violated Public Resources Code Section 21167.3 and CEQA Guidelines Section 15050
14			(i) Pending Litigation
15			(ii) Legal Standards
16			(iii) The Regional Board's Determination
17 18		C.	The Regional Board Failed to Make Written Findings to Support its  Denial of the Tentative Order
19			(i) The Regional Board Failed to Make Findings In Violation of Law
20			(ii) The Regional Board Relied on Improper Evidence21
21		D.	The Regional Board Failed to Comply with Applicable Requirements Regarding the Scope of its Jurisdiction
22	4.		CONCLUSION
23			
24			
25			
26			
27			
28			
			n for Review 7.DOC i

1	TABLE OF AUTHORITIES				
2	Page(s)				
3	CASES				
4					
5					
6	Bam, Inc. v. Board of Police Commissioners (1992) 7 Cal.App.4th 134321				
7	Cal. State Restaurant Assn. v. Whitlow				
8	(1976) 58 Cal.App.3d 34022				
9	California State Parks Foundation, et al. v. Foothill/Eastern Transportation Corridor Agency,				
0	No. 37-2013-00049797 (S.D. Super. Ct. March 23, 2006)				
1	Cassady v. Morgan, Lewis & Bockius LLP				
12	(2006) 145 Cal.App.4th 22021				
13	City of Lodi v. Randtron (2004) 118 Cal.App.4th 33722				
14					
15	(1989) 209 Cal.App.3d 1169				
16	Ferdig v. State Personnel Bd. (1969) 71 Cal.2d 96				
17					
8	La Prade v. Department of Water and Power of the City of Los Angeles (1945) 27 Cal.2d 4721				
9	People ex rel. Attorney General Bill Lockyer and State Park and Recreation Commission				
20	v. Foothill/Eastern Transportation Corridor Agency, et al., No. 06-GIN051371 (S.D. Super. Ct. March 23, 2006)				
21					
22	(1994) 29 Cal.App.4th 1736				
23	Sierra Club v. City of Hayward (1981) 171 Cal.3d 84020				
24	The People of the State of California, ex rel. Attorney General Kamala D, Karris v.				
25	Foothill/Eastern Transportation Corridor Agency, et al.,				
26	No. 37-2013-00050001 (S.D. Super. Ct. May 23, 2013)				
27	Topanga Assn. for a Scenic Community v. County of Los Angeles (1974) 11 Cal.3d 506				
28					
	Petition for Review 343998 7 DOC				

# TABLE OF AUTHORITIES

2		Page(s)
3	STATUTES	
4	Code Civ. Proc., § 1094.5	19, 20
5	Evidence Code, §§ 801-805	18
6	Gov. Code, § 11405.20	18
7	Gov. Code, § 11425.10	21, 22
8	Gov. Code, § 11425.10, subd. (a)(6)	
9	Gov. Code, § 11425.50	19, 21
0	Gov. Code, § 11445.1060	18
1	Gov. Code, § 11445.30	18
2	Gov. Code, § 11513	18
3	Gov. Code, § 66484.3	4
4	Pub. Resources Code, § 13260	26
5	Pub. Resources Code, § 13263	26
6		
7	Pub. Resources Code, § 21002.1, subd. (d)	17
8	Pub. Resources Code, § 21067	4
9	Pub. Resources Code, § 21069	13
20	Pub. Resources Code, § 21166	13
1	Pub. Resources Code, § 21167.3	passim
22	Pub. Resources Code, § 21167.3, subd. (b)	
.3	Pub. Resources Code, § 21167.3, subd. (d)	17
4	Water Code, § 13000 et seq	22
25	Water Code, § 13050	5
27	Water Code, § 13241	6, 23
8	Water Code, § 13260, subd. (a)	
.5		
	Petition for Review 343998 7.DOC iii	

# **TABLE OF AUTHORITIES**

2	Page(s)			
3	STATUTES			
4	Water Code, § 13263			
5	Water Code, § 13263, subd. (a)			
6	Water Code, § 13320			
7	Water Code, § 13320, subd. (b)			
8	REGULATIONS			
9	Cal. Code Regs., tit. 14, § 15000 et seq			
10	Cal. Code Regs., tit. 14, § 15050			
11	Cal. Code Regs., tit. 14, § 15162			
12	Cal. Code Regs., tit. 14, § 15233			
13	Cal. Code Regs., tit. 14, § 15381			
14	Cal. Code Regs., tit. 23, § 648 et seq			
15	Cal. Code Regs., tit. 23, § 648, subd. (a)			
16	Cal. Code Regs., tit. 23, § 648, subd. (b)			
17	Cal. Code Regs., tit. 23, § 2052, subd. (c)			
18	Cal. Code Regs., tit. 23, § 3742, subd. (a)			
19	Cal. Code Regs., tit. 23, § 2050			
20				
21				
22				
23				
24				
25				
26				
27				
28				
	Petition for Review 343998 7 DOC			

## MEMORANDUM OF POINTS AND AUTHORITIES

## 1. INTRODUCTION

The Foothill/Eastern Transportation Corridor Agency ("F/ETCA") petitions the State Water Resources Control Board ("State Board") pursuant to Water Code section 13320 and California Code of Regulations, title 23, section 2050 for review of certain actions, and failure to act, by the California Regional Water Quality Control Board for the San Diego Region ("Regional Board" or "Board") in connection with Waste Discharge Requirements (Tentative Order No. R9-2013-0007) ("Revised Tentative Order") for the Tesoro Extension Project ("Project" or "Tesoro Extension").

The Regional Board staff determined that the Revised Tentative Order complied with all applicable water quality standards and recommended that the Regional Board approve the Revised Tentative Order. Nevertheless, without issuing any written findings, the Regional Board rejected the Regional Board staff recommendations and denied the Revised Tentative Order on June 19, 2013. In doing so, the Regional Board ignored mandatory requirements of the California Environmental Quality Act ("CEQA") applicable to responsible agencies, exceeded the Regional Board's jurisdiction under the California Water Code, failed to make any written findings as required by law, abused its discretion, and otherwise acted in violation of law. The Regional Board denied the Revised Tentative Order based on irrelevant and incompetent information not properly before the Board and entirely unrelated to the water quality jurisdiction of the Regional Board. The State Board should adopt the Revised Tentative Order, or in the alternative, reverse and remand the Revised Tentative Order to the Regional Board with instructions to adopt the Revised Tentative Order.

## 2. FACTUAL BACKGROUND

# A. The Tesoro Extension Project

The Tesoro Extension is an approximately 5.5 mile long extension of existing State Route ("SR") 241 from its current terminus at Oso Parkway to Cow Camp Road immediately north of SR 74 in Orange County ("County"), California. The location of the Project is shown below.

Petition for Review

343998 7.DOC



(Exhibit 2, p. 52.)

Petition for Review

The purpose of the Project is to provide a transportation facility that will reduce existing and forecasted deficiencies and congestion on Interstate 5 ("I-5") and the arterial network in the southern portion of the County. The Project will serve both local (existing and future) and intra-and inter-regional trips. The Project is a component of the Southern California Regional Transportation Plan and Regional Transportation Improvement Program, and the general plans of the County of Orange and every city in south Orange County. The Project is identified as a Transportation Control Measure in the South Coast Air Quality Management Plan — an air quality measure adopted by the South Coast Air Quality Management District to comply with state and federal air quality requirements.

The Project includes four general-purpose travel lanes, two in each direction, and a state-of-the-art water quality treatment system and other water quality protection measures. The

The Project includes four general-purpose travel lanes, two in each direction, and a state-of-the-art water quality treatment system and other water quality protection measures. The Project will be owned and operated by the California Department of Transportation ("Caltrans") upon opening of the roadway to traffic. The toll collection facilities will be operated by F/ETCA.

The Project is situated within an unincorporated portion of the County, within Rancho Mission Viejo ("RMV"). The Regional Board approved a section 401 water quality certification for Cow Camp Road. The first phase of Cow Camp Road is constructed and the second phase is scheduled for completion in 2014. The Project is almost entirely within the RMV Ranch Plan area. RMV has obtained approvals for development of the Ranch Plan from the County, the U.S. Fish and Wildlife Service, and the California Department of Fish and Wildlife. The U.S. Army Corps of Engineers ("USACOE") approved a Special Area Management Plan regarding the Ranch Plan under the federal Clean Water Act. In a settlement agreement with the County and RMV, several environmental groups (including members of the Save San Onofre Coalition ["Coalition"]) agreed to the residential and commercial development in the Ranch Plan, including roads and utilities in substantially the same location as the Project.

The existing SR 241 is a tolled highway owned and maintained by Caltrans, with F/ETCA operating the toll collection facilities. SR 241 extends for approximately 25 miles within the eastern portion of the County. Beginning at its north-end at SR 91 within the City of Anaheim, SR 241 travels south/southeast through unincorporated areas of the County and the

Petition for Review

cities of Irvine, Lake Forest, and Mission Viejo, and then terminates to the south at Oso Parkway. SR 241 is the only regional north-south alternative to I-5 in southern Orange County.

## B. Overview of California Environmental Quality Act Review

F/ETCA is the CEOA lead agency for the proposed Project. The Project is substantially the same as alignments previously evaluated between Oso Parkway and Ortega Highway in prior final environmental impact reports certified by F/ETCA pursuant to CEQA. Although the current planning and environmental review effort for the Project has been underway for approximately four years, planning for a transportation corridor in South Orange County began over 30 years ago. In 1981, the County certified Environmental Impact Report ("EIR") 123, which analyzed the establishment of a transportation corridor in the southeast portion of the County and added the Foothill Transportation Corridor (now designated as SR 241) to the County Master Plan of Arterial Highways. In 1991, F/ETCA certified EIR No. 3 analyzing alignment alternatives for the extension of SR 241. In February 2006, F/ETCA certified the South Orange County Transportation Infrastructure Improvement Project ("SOCTIIP") Final Subsequent Environmental Impact Report ("FSEIR") which described and analyzed extensions of SR 241 of varying lengths and connections, along with non-corridor alternatives such as widening the I-5 freeway. F/ETCA approved the "Green Alignment" alternative for the SOCTIIP connecting SR 241 with I-5 south of San Clemente. In February 2008, the California Coastal Commission ("CCC") denied F/ETCA's request for a consistency determination for SOCTIIP with regard to impacts in the coastal zone which is ten miles south of the Project. (Exhibit 2, pp. 1-3.) F/ETCA appealed the decision to the U.S. Secretary of Commerce, which upheld the CCC's decision in December 2008. (Ibid.) In 2009, F/ETCA began exploring possible modifications to SOCTIIP.

l Public Resources Code section 21067 defines a lead agency as "the public agency which has the principal responsibility for carrying out or approving a project which may have a significant effect on the environment." F/ETCA is a Joint Powers Agency formed by the County and 12 cities in the County to plan, finance, design, construct and operate a toll highway system in Orange County, California. (See Gov. Code, § 66484.3.) Thus, F/ETCA is the agency with the authority and responsibility to carry out the Project.

Petition for Review

343998 7.DOC

4

2425

26

27

28

1

2

3

4

5

6

7

8

9

10

11

12

13

14

15

16

17

18

19

20

21

22

The Project is a modification of the SOCTIIP.<sup>2</sup> The SOCTIIP Preferred Alternative was 1 2 approximately 16 miles long, from Oso Parkway to I-5. With minor design adjustments, the 3 Project follows the alignment of the Green Alignment between Oso Parkway and Cow Camp Road analyzed in the FSEIR. (Exhibit 2, p. 2-1.) The primary design alterations include a slight shift to the east to avoid impacts to an existing irrigation reservoir currently utilized for ranching activities in RMV. (*Ibid.*) In addition, an alignment shift to the west near the southerly terminus 6 of the Project will avoid impacts to an earthen streambed, thereby reducing impacts to surface 7 waters of the State. (Ibid.) These shifts in alignment are also designed to avoid all discharge of 8 9 dredged or fill material to waters of the United States. (Id., p. 3-1.) In a letter dated November 5, 10 2012, the USACOE determined that Project activities will not occur within waters of the United States, that the Project is not subject to USACOE jurisdiction under Section 404 of the Clean 12 Water Act ("CWA"), and that a Section 404 permit is not required for the Project. However, the Project has minor impacts to ephemeral waters of the State, as defined by section 13050 of the 13 Water Code. 14 F/ETCA prepared an Addendum to the FSEIR in February 2013 ("Addendum") (attached 15 hereto as Exhibit 2) to evaluate whether the modifications proposed by the Project required the preparation of a subsequent or supplemental EIR.<sup>3</sup> The Regional Board received the Addendum, on February 15, 2013, provided public notice of the Addendum and solicited public comment. 18

The Regional Board conducted a day-long public hearing on the Addendum and Tentative Order No. R9-2013-0007 on March 13, 2013 hearing. The Regional Board provided an additional opportunity for written public comment on the Addendum and the F/ETCA compliance with CEOA through June 7, 2013. The Regional Board then allowed for an additional opportunity for public comment on the Addendum at the June 19, 2013 hearing. The Addendum concludes that

26

27

28

11

16

17

19

20

21

22

23

24

Petition for Review

<sup>25</sup> 

<sup>&</sup>lt;sup>2</sup> For a full legal analysis supporting F/ETCA's determination that the Project is a modification of SOCTIIP, please see its March 29, 2013 letter to the Regional Board (attached hereto as Exhibit 3).

<sup>&</sup>lt;sup>3</sup> On April 18, 2013, the F/ETCA Board of Directors adopted Resolution 2013F-005 approving the Addendum and a conceptual design for the Project. F/ETCA filed a Notice of Determination regarding the adoption of the Resolution with the State Clearinghouse on April 19, 2013.

the Project will not have any new significant impacts, or more severe significant impacts, that were not addressed in the 2006 SOCTIIP FSEIR.

## C. The Tentative Order

On August 10, 2012, F/ETCA submitted a Report of Waste Discharge ("ROWD") to construct the Project. (Wat. Code, § 13260, subd. (a).) F/ETCA submitted additional information to complete the ROWD application on October 4, 2012 and November 8, 2012. The Regional Board deemed the ROWD complete on November 14, 2012. F/ETCA proposes to discharge fill material into waters of the State in association with construction activities at the Project site. The Project will result in the discharge of fill in a total of 0.64 acre of waters of the State, including 0.40 acres (5,297 linear feet) of permanent impacts and 0.24 acres (1,819 linear feet) of temporary impacts into jurisdictional waters in the Mission Viejo Hydrologic Area (901.20) in the San Juan Hydrologic Unit (901.00).

The Regional Board released Tentative Order No. R9-2013-0007, Waste Discharge Requirements for the Foothill/Eastern Transportation Corridor Agency, Tesoro Extension (SR 241) Project, Orange County, for public review and comment on January 17, 2013 ("Tentative Order"). The Regional Board subsequently extended the deadline for comments on the Tentative Order from February 18 to February 25, 2013, and conducted a day-long public hearing on March 13, 2013.

Pursuant to Water Code section 13263, subdivision (a), the Regional Board must prescribe WDRs regarding the nature of any proposed discharge, existing discharge, or material change in an existing discharge. Such WDRs must implement any relevant water quality control plans, taking into consideration beneficial uses to be protected, the water quality objectives reasonably required for those purposes, other waste discharges, the need to prevent nuisance, and the provisions of Water Code section 13241. As applied to the Project, the Water Quality Control Plan for the San Diego Basin, adopted on September 8, 1994 as amended, designates existing and potential beneficial uses for surface and ground waters within the San Diego region. (Exhibit 1, pp. B-6 – B-10.) The plan also establishes water quality objectives for surface waters and ground waters within the Mission Viejo Hydrologic Area (901.20). (*Ibid.*) The basin plan

states "certification [of WDRs] is dependent upon the assurances that the project will not reduce water quality below applicable standards" including the "the water quality objectives established and the beneficial uses which have been designated for the surface waters." (*Id.*, p. B-10.)

The Tentative Order's requirements included:

- Requirements that addressed effects on, and threats to, applicable water quality standards resulting from discharges attributed to the Project.
- Requirements to ensure beneficial uses are maintained or enhanced through mitigation and monitoring requirements for impacts to waters of the State.
- The establishment of compensatory mitigation requirements which offset adverse
  water quality impacts attributed to the Project in a manner that protects and
  restores the abundance, types, and conditions of aquatic resources and supports
  their beneficial uses, in order to meet the objectives of the "No Net Loss Policy"
  for wetlands (Executive Order W-59-93).
- Requiring that F/ETCA comply with the requirements of State Water Resources
   Control Board Water Quality Order No. 2009-0009-DWQ, NPDES
   No. CAS000002, General Permit for Storm Water Discharges Associated with
   Construction and Land Disturbance Activities.
- Requiring that water quality objectives applicable to the unnamed tributaries of Cañada Gobernadora and Cañada Chiquita Creeks not be exceeded.

(Id., pp. 8-16.)

The Tentative Order concluded that, as regulated by the WDRs, the discharge of fill as the result of the Project would not reduce water quality below these applicable standards. (See *id.*, p. 8 [staff conclusion that "[t]hrough compliance with the waste discharge requirements of [the] Order, the Project will not result in State water quality standards being violated."].) Specifically, the Tentative Order requires, among other things, implementation of BMPs during construction and post-construction, compensatory mitigation measures, establishment of conservation easements, and compliance with reporting requirements. At the March 13, 2013 hearing, Regional Board staff testified regarding the Tentative Order, including explaining the

3 4

5 6

8 9

7

10

11 12

13

14

16

15

17

18

19

20 21

22

23

24 25

26

27

28

compensatory mitigation and BMPs proposed for the Project. Regional Board staff commended F/ETCA for its compensatory mitigation strategy, stating:

> To compensate for permanent impacts to waters of the State, the tentative order requires 20.31 acres of establishment, restoration and enhancement of aquatic resources. This includes approximately 10,000 linear feet of mitigation. In addition, the tentative order requires 13.55 acres of upland buffer restoration. This amount of mitigation acreage is substantially higher than what's typically required for similar projects. At a minimum, 4.05 acres of wetlands will be established, which represents a mitigation ratio of over 15 to 1 for wetland impacts. By comparison, mitigation ratios for similar projects are typically around 3 to 1. The mitigation ensures no net loss and overall net gain of wetland acreage, which is required by the 'no net loss' policy. Given the comprehensive approach and large mitigation ratios, it is anticipated that the proposed mitigation will adequately compensate for impacts to water[s] from the State associated with the discharge of fill material.

(See Transcript Excerpts from March 13, 2013 Hearing, pp. 22-23, emphasis added (attached hereto as Exhibit 4).) Regional Board staff further commented that F/ETCA had proposed a "[gold] standard of mitigation" for the Project. (Id., pp. 31-32.)

At the conclusion of the proceedings, the Regional Board continued the public hearing to June 19, 2013 to allow staff and counsel adequate time to (1) evaluate the comments submitted on CEOA compliance, (2) prepare responses to remaining issues, and (3) draft revised conditions and/or additional findings for inclusion in the Tentative Order. (Ibid.) The Regional Board staff subsequently propounded four questions to F/ETCA and the Coalition. F/ETCA and the Coalition responded to the questions on March 29, 2013. (See F/ETCA response, Exhibit 3.)

#### D. **Revised Tentative Order**

On June 19, 2013, the Regional Board held its second hearing on the Tentative Order relating to the Project. Regional Board staff opened the hearing with its presentation regarding the Revised Tentative Order. Among other things, Regional Board staff testified how the Tentative Order had been revised since the March 13, 2013 hearing, including, but not limited to:

> Addition of monitoring and reporting requirements to ensure that the compensatory mitigation strategy for the Project is successful, to asses the

Petition for Review

effectiveness of BMP strategies in protecting water quality, and to monitor compliance with the receiving water limitations of the Revised Tentative Order;

- Additional requirements regarding the establishment, restoration, and enhancement of 21.27 acres of waters of the State and 13.55 acres of upland watershed buffer restoration;
- Requiring that the Runoff Management Plan for the Project be in conformance with the statewide storm water NPDES permit for Caltrans, Order No. 2012-0011-DWQ, NPDES No. CAS000003;
- Requiring F/ETCA to implement all post-construction BMPs described in the RMP to be installed and functional within 30 days of Project completion and prior to any authorized use of the Tesoro Extension; and
- Requiring F/ETCA to submit the results of the receiving water monitoring in an Annual Monitoring Report, due prior to December 1<sup>st</sup> of each year, with such receiving water monitoring reporting to continue for at least five years following Project construction completion.

(See Exhibit 1, pp. 7-26; see also Transcript from June 19, 2013 Hearing, pp. 18-22 (attached hereto as Exhibit 6); June 19, 2013 Executive Officer Summary Report, pp. 3-4 (attached hereto as Exhibit 7).)

Regional Board staff testified that the revisions to the Regional Board addressed the Coalition's comments regarding potential effects on the supply of sediment bed material to Chiquita Creek, Gobernadora Creek and San Juan Creek, as well as comments regarding the timing of the Regional Board's approval of certain monitoring and mitigation plans. (Exhibit 6, pp. 17-20.) Regional Board staff further testified that, with these revisions, the mitigation in the Tentative Order "meets the mitigation requirements of CEQA and adequately addresses impacts to waters of the State." (*Id.*, p. 20.) Regional Board staff concluded: "[The] Order contains waste discharge requirements to ensure beneficial uses are maintained or enhanced through mitigation and monitoring requirements for impacts to waters of the State. The waste discharge

| D .::: C D .:

requirements are designed to ensure and verify that the highest level of water quality is maintained consistent with the maximum benefit to the people of the State." (Exhibit 1., p. 9.)

Regional Board staff also testified:

1

2

3

4

5

6

7

8

9

10

11

12

13

14

15

16

17

1.8

19

20

21

22

23

24

2.5

26

27

28

The San Diego Water Board, as a responsible agency under CEOA. has relied on TCA's environment[al] impact report and subsequently approved addendum as required by CEQA. The San Diego Water Board, as a responsible agency, has made findings for impact[s] to resources within its responsibility and has incorporated mitigation measures and a monitoring and reporting plan in the order. The mitigation measures for the Tesoro Extension Project will reduce impacts to resources that are within the board's purview to [a] less than significant level. San Diego Water Board counsel has reviewed the information submitted in the responses to the board CEQA question and considered the findings and conclusions of the resolution adopted by [the] TCA board of directors. Based on these and other considerations, San Diego Water Board counsel has concluded that the CEQA documentation provided by TCA is adequate for the San Diego Water Board, as a responsible agency, to rely upon in considering adoption of the revised tentative order.

(Exhibit 6, pp. 16-17.) After noting that impacts to waters of the State "will be mitigated at a very high ratio to establishment and restoration projects consistent with and exceeding water board standards," Regional Board staff recommended adoption of the Tentative Order. (*Id.*, p. 27.)

In the Response to Comments Report, Revised Tentative Order No. R9-2013-0007, Regional Board staff addressed opponents' comments regarding potential hydromodification impacts. Specifically, Regional Board staff noted that a Model Water Quality Plan ("MWQP") and HMP had been developed in response to permit requirements from the Regional Board in Order R9-2009-0002 and the "MS4" permit. The MWQP and HMP are specific to the south Orange County watershed management area and contain structural best management practice ("BMP") requirements designed to protect receiving waters in the area from the effects of hydromodification. Regional Board Staff testified that the Tentative Order specifically required F/ETCA to submit and implement a Runoff Management Plan that clearly indicates compliance with all of the requirements in the HMP, including those regarding coarse bed material sediment supply.

Petition for Review

# E. The Regional Board's Decision

Despite its staff's recommendation, in a three-to-two decision, the Regional Board denied the Revised Tentative Order. Notably (and against advice of its counsel), the Regional Board did not issue written findings regarding its decision. (*Id.*, p. 206.) Nor did the Regional Board assume that the Project's CEQA documentation was adequate, as required by law, which Regional Board staff explained and acknowledged. (*Id.*, p. 206). Instead, as evidenced by the Board Members' comments during deliberations, the Regional Board made its decision based on extra-record evidence not properly before the Board and entirely unrelated to water quality.

During deliberations on the Revised Tentative Order, Board Member Kalemkiarian – referring to the May 23, 2013 Attorney General complaint described above—stated "I guess what's most persuasive to me . . . was reading through the attorney general's complaint or writ, actually, because *I do not believe that the project is Tesoro, and I think that the project [that] has been presented is the entire [SOCTIIP] highway.*" (Exhibit 6, p. 198, emphasis added.) Ms. Kalemkiarian conceded that, with respect to the Project before the Board, "the water quality standards will be met." (*Id.*, pp. 204-205; see also *id.*, p. 198 [stating "I don't question the staff's conclusion that this segment meets water quality standards"].) Nonetheless, she explained that after reading the Attorney General's complaint, she was able to identify her concerns about the Project, which related to the project description. (*Id.*, pp. 204-205). After reading portions of the complaint aloud, Ms. Kalemkiarian stated: "This is not an adequate project description . . . I do not believe that the project description is genuine." (*Id.*, p. 205.)

Following Ms. Kalemkiarian's comments, Mr. Abarbanel stated: "I think the project that's in front of us is actually pretty clear. It's the [SOCTIIP] project that was presented here in 2008.... Some people might say I made up what the project is, but I went to the website of the Transportation Corridor Authority and it shows the project going all the way through Interstate 5, somewhere kind of in San Diego County. I don't know if that's where they're going to do it. But that's the goal of their project and they're asking us to support that, and I cannot." (*Id.*, pp. 201-202.) Similarly, Regional Board Chair Morales stated, "As I see it, the project as envisioned may

end up [south of San Clemente]; may not. I don't know. I do think it's more than five and a half miles though." (*Id.*, p. 203.)

The above statements constitute *the only grounds* cited by the Regional Board majority for its decision. The majority did not to cite to any facts at all regarding water quality issues to justify the decision. The majority did not attempt to offer any explanation for the rejection of the Regional Board staff's findings that the Project complied with all applicable water quality standards. And the Regional Board majority failed to explain why the majority chose to ignore the Regional Board counsel's conclusion that Public Resources Code section 21167.3 imposed a mandatory obligation to assume that F/ETCA's CEQA documentation regarding the Project complied with CEQA.

#### 3. ARGUMENT

#### A. Standard of Review

The State Board reviews the denial of the Tentative Order by the Regional board *de novo*. Water Code section 13320, subdivision (b), provides that "[t]he evidence before the state board shall consist of the record before the regional board, and *any other relevant evidence* which, in the judgment of the state board, should be considered to effectuate and implement the policies of this division." (Emphasis added.) Moreover:

The state board may find that the action of the regional board, or the failure of the regional board to act, was appropriate and proper. Upon finding that the action of the regional board, or the failure of the regional board to act, was inappropriate or improper, the state board may direct that the appropriate action be taken by the regional board, refer the matter to any other state agency having jurisdiction, take the appropriate action itself, or take any combination of those actions. In taking any such action, the state board is vested with all the powers of the regional boards under this division.

(*Id.*, subd. (c), emphasis added.) Before taking any such final action, the State Board "may, in its discretion, hold a hearing for the purpose of oral argument or receipt of additional evidence or both." (Cal. Code Regs., tit. 23, § 2052, subd. (c).)

Petition for Review

Thus, in reviewing F/ETCA's petition challenging the denial of the Tentative Order, the State Board is not required to defer to the findings of the Regional Board. Of course, here, the Regional Board made no findings to which the State Board could defer.

# B. The Regional Board Violated Public Resources Code Section 21167.3 and CEQA Guidelines<sup>4</sup> Section 15050

Based on the testimony of Board Members at the June 19, 2013 hearing, the Regional Board appears to have denied the Tentative Order on the grounds that it believes the Project's CEQA documents—specifically, the project description in the 2013 Addendum to the 2006 FSEIR and in F/ETCA's resolution adopting the Addendum — are inadequate. In making this determination, the Regional Board violated section 21167.3 of the Public Resources Code.

# Section 21167.3 provides:

In the event that an action or proceeding is commenced [alleging that an EIR does not comply with CEQA] is commenced . . . responsible agencies shall assume that the [EIR] . . . does comply with [CEQA] and shall approve or disapprove the project according to the timetable for agency action . . . .

(Pub. Resources Code, § 21167.3, subd. (b), emphasis added; see also Cal. Code Regs., tit. 14, § 15233 ["If a lawsuit is filed challenging an EIR . . . for noncompliance with CEQA, responsible agencies shall act as if the EIR . . . complies with CEQA"].) In other words, when, as here, (1) an action challenging an EIR under CEQA has commenced and (2) no final determination has been made on the issue of CEQA compliance, responsible agencies<sup>5</sup> are *required* to assume that an EIR complies with CEQA. (Pub. Resources Code, § 21167.3.)

Since the Project is a modification of SOCTIIP, F/ETCA prepared the Addendum to determine whether there were changes in circumstances or new information of substantial importance that would require preparation of a subsequent or supplemental EIR. (Pub. Resources Code, § 21166; see also Cal. Code Regs., tit. 14, § 15162.) F/ETCA, as the lead

Petition for Review

<sup>&</sup>lt;sup>4</sup> As used herein, "CEQA Guidelines" refers to the Guidelines for the Implementation of the California Environmental Quality Act (Cal. Code Regs., tit. 14, § 15000 et seq.).

<sup>&</sup>lt;sup>5</sup> The Regional Board is a responsible agency under CEQA because it has discretionary approval authority over WDRs. (Pub. Resources Code, § 21069; Cal. Code Regs., tit. 14, § 15381.)

agency, found that a supplemental or subsequent EIR was not required or authorized under CEQA (Exhibit 2), and the F/ETCA Board of Directors approved the Addendum in April 2013. (See Exhibit 1, p. 10.) Regional Board staff thereafter concluded: "The San Diego Water Board has considered the environmental effects of the Project, as shown in the FSEIR and the changes identified in the Addendum. The San Diego Water Board finds that since F/ETCA's approval of the Addendum on April 18, 2013, none of the conditions under CEQA Guidelines section 15162 trigger the need for the San Diego Water Board to prepare a subsequent or supplemental EIR in its role as responsible agency under CEQA. Therefore, under CEQA Guidelines section 15050, the decision of F/ETCA, as Lead Agency, is final and conclusive on all persons, including responsible agencies." (*Ibid.*) Accordingly, the Regional Board acted improperly when it failed to assume that the Project's FSEIR and Addendum—including the project description—comply with CEQA. (Pub. Resources Code, § 21167.3.)

## (i) Pending Litigation

As described in detail in Exhibit 3, at the time of the Regional Board's decision, litigation was pending concerning the FSEIR and the Addendum. (*California State Parks Foundation, et al. v. Foothill/Eastern Transportation Corridor Agency*, Petition for Writ of Mandate, Nos. 06-GIN051194, 06-GIN0513721 (S.D. Super. Ct. March 23, 2006); *People ex rel. Attorney General Bill Lockyer and State Park and Recreation Commission v. Foothill/Eastern Transportation Corridor Agency, et al.*, No. 06-GIN051371 (S.D. Super. Ct. March 23, 2006). On January 12, 2011, the Superior Court of San Diego County approved a stipulated order and settlement agreement (attached hereto as Exhibit 8) regarding the litigation. Pursuant to the settlement, the parties agreed to a dismissal without prejudice as a means of effectuating a stay of the proceedings, and the Court expressly reserved jurisdiction to set aside the dismissal and reinstate the proceedings upon the written request of a party. Specifically, the settlement agreement provides:

The stay shall terminate and no longer be in effect upon the written request filed in Court by any Petitioner is either of the consolidated proceedings to set aside the dismissal and reinstate the proceedings, following notice to all Parties hereto through their counsel of record. Upon such request, the dismissal shall be set aside, and the

Petition for Review

343998 7.DOC

proceedings shall be reinstated without the necessity to refile the pleadings or other papers filed in the proceedings prior to the dismissal, all of which shall be deemed filed as of their original filing dates.

(Exhibit 8, ¶2.) On May 22, 2013, the petitioners in the above cases filed motions to reinstate the litigation concerning the FSEIR. In doing so, the parties sought to reinitiate the 2006 challenge to the FSEIR, as well as challenge the F/ETCA's Board of Directors approval of the Addendum in April 2013. The California Attorney General filed similar papers on May 23, 2013. (*The People of the State of California, ex rel. Attorney General Kamala D, Karris v. Foothill/Eastern Transportation Corridor Agency, et al.*, No. 37-2013-00050001 (S.D. Super. Ct. May 23, 2013).) Subsequently, certain of the petitioners in the 2006 cases also filed petitions for writs of mandate challenging the F/ETCA's certification of the Addendum and approval of the Project. (*California State Parks Foundation, et al. v. Foothill/Eastern Transportation Corridor Agency*, No. 37-2013-00049797 (San Diego Super. Ct.); *The People of the State of California v. Foothill/Eastern Transportation Corridor Agency*, Case No. 37-2013-00050001-CU-WM-NC (San Diego Super. Ct.).)

In sum, proceedings have been initiated to challenge both the FSEIR and the Addendum under CEQA. As such, CEQA required the Regional Board to assume that the FSEIR and Addendum for the Project comply with CEQA, and that the determinations of the F/ETCA concerning the Project were "final and conclusive."

#### (ii) Legal Standards

The plain text of Public Resources Code section 21167.3 required the Regional Board to assume that F/ETCA's CEQA documentation regarding the Project complied with CEQA. The legislative history also makes it clear that Public Resources Code section 21167.3 was intended to impose stringent limitations on the ability of responsible agencies to question the adequacy of the lead agency's CEQA compliance where CEQA litigation is filed. In its report on the proposed legislation, the Resources Agency opined on the following question: "Should the only challenge of the lead agency's determination [of the adequacy of an EIR] be in court?" (Bill

Petition for Review

343998 7.DOC

Analysis, Natural Resources Agency, AB 884 (Apr. 29, 1977) (1977-78 Reg. Session).) In supporting such a requirement, the agency noted "prohibiting responsible agencies from raising the issue of adequacy at a later point in the process would be helpful to applicants and help streamline the process" and "the responsible agencies would be freed [from] the costs of litigation brought by other parties against them for using an inadequate EIR." (*Id.*, p. 5.) Thus, by electing to include such language, the Legislature sought not only to limit the susceptibility of an EIR to legal challenge, but to ensure that such challenges were limited to the courts. (*Ibid.*; see also Enrolled Bill Report, Dept. of Finance, AB 884 as amended on Aug. 31, 1977 (Sept. 23, 1977) [discussing the bill's goal of limiting the susceptibility of EIRs to legal attack.].)

As the Court of Appeal held in *City of Redding v. Shasta County Local Agency Formation Commission*, (1989) 209 Cal.App.3d 1169, the Legislature enacted section 21167.3 to streamline the CEOA process by designating one forum for challenges to an EIR. The court held:

The evident intent of section 21167.3 is to expedite CEQA review where a lawsuit contesting CEQA documentation is pending by designating *one forum* for resolution of claims of unlawful documentation [i.e., a negative declaration or EIR] and by requiring project review to proceed while the claims are resolved. *That forum is the court*.

(City of Redding, supra, 209 Cal.App.3d at p. 1181, first emphasis in original, second emphasis added.) The Court of Appeal recognized the intent of the Legislature to preclude a collateral attack on the validity of CEQA documentation in two forums. Given that lawsuits have been filed challenging the FSEIR and Addendum under CEQA and no final determination has been reached in such lawsuits, the Regional Board is foreclosed from questioning the adequacy of the FSEIR and Addendum in the WDR proceedings for the Project. That is, just as section 21167.3 barred the City of Redding from adjudicating the validity of the lead agency's CEQA documentation, it also bars the Regional Board from challenging the validity of the FSEIR and Addendum and from questioning the adequacy of the Project description in the Addendum. In addition, CEQA Guidelines section 15050 imposed an obligation on the Regional Board to treat the F/ETCA's determinations in F/ETCA's Resolution approving the Addendum as "final and conclusive."

Petition for Review

343998 7.DOC

# (iii) The Regional Board's Determination

As a responsible agency under CEQA, the Regional Board's role is strictly limited. It is "responsible for considering only the effects of those activities involved in a project which it is required by law to carry out or approve." (Pub. Resources Code, § 21002.1, subd. (d).) In its limited role, and because litigation is pending regarding the Tesoro Extension, CEQA required that the Regional Board rely on the CEQA documentation approved by F/ETCA. (Pub. Resources Code, § 21167.3, subd. (d).)

Despite clear statutory mandates to the contrary, the Regional Board failed to assume that the CEQA documentation for the Project was adequate, and failed to treat F/ETCA's determinations in F/ETCA's resolution approving the Addendum as "final and conclusive." During deliberations, Board Members Kalemkiarian, and Abarbanel and Regional Board Chair Morales relied on improper evidence in rejecting the Revised Tentative Order. Rather than rely on what was provided by F/ETCA, they all rejected the Project description as modified in the Addendum and relied on improper sources to conclude that the Project description was inadequate. This is a clear violation of Public Resources Code section 21167.3 and CEQA Guidelines section 15050.

Public Resources code section 21167.3 and CEQA Guidelines section 15050 were adopted to avoid the kind of collateral attack on the validity of the FSEIR and Addendum attempted here by the Regional Board.<sup>6</sup> The Regional Board failed to assume that the FSEIR and the Addendum comply with CEQA and failed to treat F/ETCA's determinations in the Addendum as "final and conclusive." Thus, in light of the Legislature's clear mandate in section 21167.3, CEQA Guidelines section 15050, and controlling case law, the Regional Board abused its discretion and acted improperly when it denied the Tentative Order and its decision should be reversed.

Petition for Review

343998 7.DOC

<sup>&</sup>lt;sup>6</sup> Notably, counsel for the Regional Board reminded the Board Members of section 21167.3, stating: "Essentially under CEQA the lead agency drives the process. And as a responsible agency, we are bound by the lead agency's document even if litigation is filed challenging the lead agency's approval." (Exhibit 6, p. 36.)

# 

# C. The Regional Board Failed to Make Written Findings to Support its Denial of the Tentative Order

An adjudicatory proceeding is defined as "an evidentiary hearing for determination of facts pursuant to which the State Board or a Regional Board formulates and issues a decision." (Cal. Code Regs., tit. 23, § 648, subd. (a); Gov. Code, § 11405.20.) With limited exceptions, adjudicatory proceedings for the Regional Board are governed by article 2 of title 23 of the California Code of Regulations, chapter 4.5 of the Administrative Procedure Act ("APA") (commencing with section 11400 of the Government Code), Government Code section 11513, and Evidence Code sections 801-805. (Cal. Code Regs., tit. 23, § 648, subd. (b).)

The Regional Board can choose to conduct either an informal (Gov. Code, § 11445.10-.60) or formal (Cal. Code Regs., tit. 23, § 648 *et seq.*) adjudicative proceeding. For an informal hearing, the notice of hearing must state that the Regional Board has elected to proceed in such a manner. (Gov. Code, § 11445.30.)

# (i) The Regional Board Failed to Make Findings In Violation of Law

The notice of hearing related to the Regional Board's consideration of the Tentative Order was issued on June 18, 2013 (attached hereto as Exhibit 9). The notice explains that matters before the Regional Board may be "quasi-legislative or quasi-judicial." (Exhibit 9, p. 10.) Quasi-legislative matters are limited to rulemaking and informational proceedings. (*Id.*, p. 12.) Quasi-judicial proceedings, including formal and informal hearings, are considered adjudicative, and as described above, must comply with the rules governing adjudicatory proceedings. The notice further states that "adjudicative proceedings include hearings to receive evidence concerning the issuance of waste discharge requirements." (*Id.*, p. 10.) As the Regional Board's consideration of the Tentative Order was such a proceeding, it was subject to the rules governing adjudicatory proceedings.

Notably, the provisions that govern the Regional Board's adjudicatory proceedings include the following:

"The governing procedure by which an agency conducts an adjudicative proceeding is subject to all of the following requirements:

2 3

The decision shall be in writing, be based on the record, and include a statement of the factual and legal basis of the decision as provided in Section 11425.50."

15

16 17

18

19 20

21

22 23

24

25

26 27

28

(Gov. Code, § 11425.10, subd. (a)(6), emphasis added; see also Gov. Code, § 11425.50 ["[t]he decision shall be in writing and shall include a statement of the factual and legal basis for the decision"].) The Regional Board entirely failed to comply with this requirement. Not only was the Regional Board's decision not in writing, but it was not based on the record and did not include statements regarding the factual and legal basis for the decision. Indeed, the Regional Board wholly failed to articulate any rational basis for its decision. Instead, Board Members Kalemkiarian and Abarbanel and Regional Board Chair Morales simply determined, despite the F/ETCA's findings and the evidence in the record to the contrary, that the project under consideration was not the 5.5 mile Tesoro Extension, but the 16-mile SOCTIIP highway. (See Exhibit 6, pp. 198-205.) This determination entirely lacks a legal or factual basis. It is contrary to the findings of Regional Board staff, who recommended adoption of the Tentative Order, finding the conditions and mitigation measures in the WDR would protect water quality and water resources. (*Id.*, p. 27.)

The Regional Board's failure to make findings to support its decision to deny the Tentative Order was contrary to law and an abuse of discretion. (Code Civ. Proc., § 1094.5.) Four decades ago, the California Supreme Court made it clear that quasi-judicial decisions of administrative agencies are required to be supported by written findings that identify the facts relied upon by the agency and that explain the connection between such facts and the agency's legal conclusions. (Topanga Assn. for a Scenic Community v. County of Los Angeles (1974) 11 Cal.3d 506.) In *Topanga*, a planning commission granted a zoning variance to an investment company in Topanga Canyon in Los Angeles County. Local property owners unsuccessfully appealed the decision to the county board of supervisors, and thereafter sought relief by means of administrative mandamus in court. Among other things, the issue before the California Supreme Court was whether the planning commission was required to render findings to support its

Petition for Review

343998 7.DOC

decision. (*Id.* at p. 510.) In holding that administrative agencies, including the planning commission, were required to render such findings, the Court held that "[a]mong other functions, a findings requirement serves to conduce the administrative body to draw legally relevant subconclusions supportive of its ultimate decision; the intended effect is to facilitate orderly analysis and minimize the likelihood that the agency will randomly leap from evidence to conclusions." (*Id.* at p. 516.) The Court continued, stating "[i]n addition, findings enable the reviewing court to trace and examine the agency's mode of analysis." (*Ibid.*)

To support its decision, the Court explained that its analysis began "with consideration of Code of Civil Procedure section 1094.5, the state's administrative mandamus provision which

To support its decision, the Court explained that its analysis began "with consideration of Code of Civil Procedure section 1094.5, the state's administrative mandamus provision which structures the procedure for judicial review of adjudicatory decisions rendered by administrative agencies." (*Id.* at p. 514.) It noted that section 1094.5 defined "abuse of discretion" as an order or decision "that is not supported by the findings, *or* the findings are not supported by evidence. (*Id.* at p. 515, emphasis in original.) The Court concluded:

[I]mplicit in section 1094.5 is a requirement that the agency which renders the challenged decisions must set forth findings to bridge the analytic gap between the raw evidence and ultimate decision or order. If the Legislature had desired otherwise, it could have declared as a possible basis for issuing mandamus the absence of substantial evidence to support the administrative agency's action. By focusing, instead, upon the relationships between evidence and findings and between findings and ultimate action, the Legislature sought to direct the reviewing court's attention to the analytic route the administrative agency traveled from evidence to action. In doing so, [the Court] believe[d] that the Legislature must have contemplated that the agency would reveal this route.

(*Ibid.*) The court reasoned that the language in section 1094.5 requiring a court to compare the evidence and ultimate decision to the "findings" left no room for the conclusion that speculation as to the administrative agency's basis for decision was acceptable. (*Ibid.*; see also *Sierra Club v. City of Hayward* (1981) 171 Cal.3d 840, 858-62 [holding explicit findings are needed to determine whether an administrative agency "strayed from the statutorily created pathway from evidence to ultimate conclusion."].)<sup>7</sup>

Petition for Review

343998 7.DOC

<sup>&</sup>lt;sup>7</sup> The Regional Board's failure to make findings to support its denial of the Tentative Order is

Here, the Regional Board entirely failed to make findings relating to its decision to deny the Tentative Order; such failure was an abuse of discretion. Indeed, the Regional Board neither provided a way to "trace and examine [its] mode of analysis," nor explained "the relationships between evidence and findings and between findings and ultimate action." (*Topanga Assn. for a Scenic Community v. County of Los Angeles, supra,* 11 Cal.3d at pp. 515-16.)

In sum, the Regional Board's failure to make findings regarding its denial of the Revised Tentative Order violated Government Code section 11425.10, is contrary to law, and constitutes an abuse of discretion.

# (ii) The Regional Board Relied on Improper Evidence

Government Code section 11425.50 requires the Regional Board's decisions to "be based exclusively on the evidence of record in the proceeding and on matters officially noticed in the proceeding." The Regional Board failed to comply with this requirement. To the extent the Regional Board attempted to articulate a factual basis for its decision, its conclusions were derived from extra-record evidence not properly before it. "Administrative tribunals exercising quasi judicial powers which are required to make a determination after a hearing *cannot act on their own information*. Nothing may be treated as evidence which has not been introduced as such, inasmuch as a hearing requires that the party be apprised of the evidence against him in order that he may refute, test and explain it." (*La Prade v. Department of Water and Power of the City of Los Angeles* (1945) 27 Cal.2d 47, 51-52, emphasis added.)

Indeed, Ms. Kalemkiarian based her decision on allegations in a recently filed Attorney General complaint, and Mr. Abarbanel based his on information found on the F/ETCA website. (See Exhibit 6, pp. 198-205.) Allegations in a civil complaint are not evidence. (*Cassady v. Morgan, Lewis & Bockius LLP* (2006) 145 Cal.App.4th 220, 241, citing *San Diego Police Officers Assn. v. City of San Diego* (1994) 29 Cal.App.4th 1736, 1744 & fn. 8.) The use of the

particularly egregious given its decision departed from the Regional Board staff's recommendations. (See Exhibit 7, p. 1; see also *Bam, Inc. v. Board of Police Commissioners* (1992) 7 Cal.App.4th 1343, 1346 [noting that "where the decision of the hearing examiner is rejected," findings by the decision-maker are critical].)

Petition for Review

343998 7.DOC

website is a reliance on extrajudicial evidence, as its contents were never introduced into evidence and F/ETCA was never afforded the opportunity to rebut or refute it. Such allegations and information do not constitute evidence in quasi-judicial proceedings. In short, the Regional Board violated Government Code section 11425.10 by failing to make written findings that, based on the record, explained the factual and legal basis for its decision.

# D. The Regional Board Failed to Comply with Applicable Requirements Regarding the Scope of its Jurisdiction

It is well established that an "administrative agency may only exercise those powers conferred on it by statute." (City of Lodi v. Randtron (2004) 118 Cal.App.4th 337, 359, citing Association for Retarded Citizens v. Department of Developmental Services (1985) 38 Cal.3d 384, 390-392.) Actions outside the scope of those authorized by statute "must be considered void." (Association for Retarded Citizens v. Department of Developmental Services, supra, 38 Cal.3d at p. 391 [holding administrative acts not authorized by the Legislature are void].) In other words: "Administrative bodies and officers have only such powers as have expressly or impliedly been conferred upon them by the Constitution or by statute. [Citations]. In the absence of valid statutory or constitutional authority, an administrative agency may not . . . substitute its judgment for that of the Legislature. Administrative [actions] in conflict with applicable statutes are null and void. [Citations.]" (Cal. State Restaurant Assn. v. Whitlow (1976) 58 Cal.App.3d 340, 346–347, citing Ferdig v. State Personnel Bd. (1969) 71 Cal.2d 96, 103.)

The Legislature has prescribed the jurisdiction of the Regional Board. That is, the authority of the Regional Board is limited to those activities set forth in applicable statutes, including the Porter-Cologne Water Quality Control Act ("Porter-Cologne"), Water Code, § 13000 et seq. Specifically, Water Code section 13263 provides that, after the necessary hearing, the Regional Board "shall prescribe requirements as to the nature of any proposed discharge, existing discharge, or material change in an existing discharge, . . . with relation to the conditions existing in the disposal area or receiving waters upon, or into which, the discharge is made or proposed." In prescribing these requirements, the Regional Board "shall implement any

Petition for Review

relevant water quality control plans that have been adopted, and shall take into consideration the beneficial uses to be protected, the water quality objectives reasonably required for that purpose, or other waste discharges, the need to prevent nuisance, and the provisions of Section 13241."

(*Ibid.*) Water Code section 13241 provides that the Regional Board "shall establish such water quality objectives in water quality control plans as in its judgment will ensure reasonable protection of beneficial uses and the prevention of nuisance . . . ."

These provisions set the limits on the Regional Board's scope of review. Nowhere does the Water Code provide any other basis for a Regional Board decision on waste discharge requirements. Indeed, applicable regulations confirm that the scope of the Regional Board's review is limited to water quality. Specifically, "when acting as a responsible agency, [the Regional Board] may prohibit, postpone, or condition the discharge of waste . . . or other entitlement for use for any project subject to CEQA to protect against environmental damage to water resources, to minimize adverse environmental impacts on water resources, or to ensure long-term protection of water resources, or if the information required [for a waste discharge report] has not been timely submitted to the board." (Cal. Code Regs., tit. 23, § 3742, subd. (a).) "The board's authority under . . . subdivision [(a)] is limited to the protection of water resources within its purview." (Ibid, emphasis added; see also Pub. Resources Code, § 21002.1 [stating a "responsible agency shall be responsible for considering only the effects of those activities involved in a project which it is required by law to carry out or approve"].)

In short, the role of the Regional Board is to ensure that applicable water quality standards are met. Notably, Regional Board staff concluded that the Project would satisfy such standards and recommended adoption of the Revised Tentative Order. Specifically, staff found that "[t]hrough compliance with the waste discharge requirements of [the] Order, the Project will not result in State water quality standards being violated." (Exhibit 1, p. 8.) Staff further found: "[The] Order contains waste discharge requirements to ensure beneficial uses are maintained or enhanced through mitigation and monitoring requirements for impacts to waters of the State. The waste discharge requirements are designed to ensure and verify that the highest level of water quality is maintained consistent with the maximum benefit to the people of the State." (Id.,

Petition for Review

p. 9.) Nothing presented at the June 19 hearing nor discussed by the Regional Board contradicts these findings. Indeed, no other state highway has been required to satisfy such rigorous water quality standards. (*Id.*, p. 7.)

Opponents made only one assertion related to water quality issues. The opponents of the Project claimed that the Project would adversely impact coarse bed material supply to San Juan Creek. (See March 13, 2013 Executive Officer Summary Report (attached hereto as Exhibit 5).) Opponents' testimony, however, relied on a report that contained "gross inaccuracies" that rendered their conclusions "completely unreliable." (Exhibit 4., p. 46.) Indeed, the report focused on Wagon Wheel Canyon as a purported example of how the project will have an impact on the supply of coarse sediment to receiving waters. (*Ibid.*) The problem with their report, however, as documented in the testimony of Dr. Paul Bopp, was that the "Tesoro Extension Project is *not* located within Wagon Wheel Canyon." (Id., p. 47, emphasis added.) Rather, the Tesoro Extension is actually located completely within an area slated for future development as part of the RMV Plan. (Id., p. 48.) Opponents' own consultant previously concluded in studies concerning the Ranch Mission Viejo Ranch Plan development that the area of the Project is an appropriate location for roads. (Id., p. 49.) Dr. Paul Bopp testified that "mislocating the project effectively makes the conclusions of the [opponents' expert] highly suspect, considering the impact identified in Wagon Wheel Canyon are nonexistent . . . ." (Ibid.) Regional Board Staff concurred that the Project was not located in Wagon Wheel Canyon and thus completing undermining the opponents' claim regarding potential hyrdomodification impacts.

Despite the complete absence of any evidence contradicting the findings of the Regional Board staff, the Regional Board denied the Revised Tentative Order. The three members of the Regional Board who voted to deny approval of the Tentative Order failed to articulate a single fact related to water quality impacts to support their decision. Throughout the course of the March 13 and June 19 hearings, the Regional Board majority asked questions regarding, among other things, greenhouse gas emissions (Exhibit 6, pp. 45, 75), impacts on farmland (*id.*, p. 61), impacts on cultural and archaeological resources (*id.*, p. 136), and matters of transportation policy (*id.*, pp. 76-77). Not one of these issues is within the jurisdiction of the Regional Board.

4

5

6

7

8

9

10

11

12

13

14

15

16

17

18

19

20

21

22

23

24

25

26

27

In fact, Regional Board staff reminded Board Members of this when questioned about air quality impacts: "We didn't evaluate findings for air quality impacts because [...] those findings are within the responsibility of the lead agency. And as the responsible agency, with our task of protecting water quality, we don't make findings regarding air quality impacts, unless we are the lead agency, which we aren't." (*Id.*, p. 47).

The Regional Board resolutely disregarded guidance from staff and counsel regarding the limits on the Regional Board's jurisdiction. For example, in response to questions from Board Member Abarbanel regarding impacts from the Project compared to impacts from SOCTIIP, counsel for the Regional Board explained: "Our authority, as you know, is to protect water quality and water resources. And staff has made the determination that the documentation submitted by TCA and the project description and approval that they have made for this extension with the mitigation measures that we have included in our order address all those impacts to water quality. So we're not making any specific findings with respect to any other impacts to other resources or other future potential segments." (Exhibit 6, p. 35.) Yet, Mr. Abarbanel denied the Revised Tentative Order on the grounds that he believes the scope of the Project is improper—a determination not within the Regional Board's authority and wholly unrelated to water quality concerns. (Id., p. 202; see also id., pp. 201-202 [testimony of Ms. Kalemkiarian that the project description is improper]; id., p. 203 [testimony of Mr. Morales that the Project is more than 5.5 miles].)

<sup>8</sup> During the March 13, 2013 hearing, Board Member Abarbanel disclosed that he is a member of

the Sierra Club. (Exhibit 4, p. 14.) The Save San Onofre Coalition ("Coalition") includes the

Petition for Review

<sup>2.5</sup> 

Sierra Club, and was designated as an interested party for purposes of the June 19 hearing. (See Exhibit 9 [describing rules applicable to interested parties].) This means that the Coalition—and therefore the Sierra Club—was afforded the same rights and privileges as F/ETCA at the hearing, including having the same amount of time to present oral testimony. (See Exhibit 6.) Put another way, this means that Board Member Abarbanel was a member of one of the parties in the proceeding over which he presided. Further, the Sierra Club engaged in a public relations blitzkrieg against the Project and urged its members to "take action" against the Project on June 17, 2013—two days prior to the June 19 hearing. (See http://angeles2.sierraclub.org/take\_action/blog/2013/06/take\_action\_stop\_toll\_road\_again.) Mr. Abarbanel failed to disclose any ex parte communications with the Sierra Club in violation of Regional Board rules governing ex parte communications.

The Regional Board does not have the authority to question the F/ETCA definition of the Project. As described in the provisions above, the Regional Board's authority is limited to rendering decisions on whether the F/ETCA complied with water quality standards applicable to the Revised Tentative Order. It is the role of lead agency here to determine the scope of the project. (See Pub. Resources Code, §§ 13260, 13263 [explaining that a person who proposes to discharge waste must file a report with the Regional Board; the Regional Board then makes a decision based on that report].) Here, as the lead agency, F/ETCA was authorized to determine the scope of the Project, and did so pursuant to applicable law. (See Exhibit 2.) Thus, not only is it improper for the Regional Board to question F/ETCA's determination regarding the Project scope, but it does not have the authority to do so.

Pursuant to the Porter-Cologne Act and other applicable laws, the Regional Board is authorized to issue waste discharge requirements to comply with applicable water quality standards. Despite Regional Board staff's expressly finding that the Project, as conditioned in the Revised Tentative Order, complied with all applicable water quality standards, the Regional Board denied the Revise Tentative Order. In doing so, the Regional Board exceeded its statutory authority and abused its discretion. As such, the Regional Board's denial of the Revised Tentative Order should be reversed.

## 4. CONCLUSION

As described above, the Regional Board abused its discretion and violated applicable law. The Regional Board (i) failed to make the findings required by law, (ii) violated Public Resources Code section 21167.3 requiring the Regional Board to assume that the F/ETCA complied with CEQA, (iii) violated CEQA Guidelines section 15050, (iv) abused its discretion and exceeded its jurisdiction by basing its decision on matters unrelated to water quality, and (v) ignored the findings of Regional Board Staff in the Revised Tentative Order that the F/ETCA complied with applicable water quality standards.

For the foregoing reasons the State Board should adopt the Revised Tentative Order, or in the alternative, reverse and remand the Tentative Order to the Regional Board with instructions to adopt the Revised Tentative Order.

Petition for Review

DATED: July 18, 2013 Respectfully Submitted, **NOSSAMAN LLP** By: ERT D. THORNTON MARY LYNN COFFEE ASHLEY J. REMILLARD DAVID J. MILLER Attorneys for Petitioner FOOTHILL/EASTERN TRANSPORTATION **CORRIDOR AGENCY** Petition for Review

1 LIST OF EXHIBITS 2 Exhibit 1: California Water Quality Control Board, San Diego Region, Item No. 9, Revised 3 Tentative Order No. R9-2013-0007 Waste Discharge Requirements for Foothill/Eastern Transportation Corridor Agency, Tesoro Extension (SR 241) 4 Project, Orange County (June 19, 2013) 5 Exhibit 2: Addendum to the South Orange County Transportation Infrastructure Improvement Project (SOCTIIP) Final Subsequent Environmental Impact Report 6 (SCH #2001061046), Tesoro Extension Project, prepared by the Foothill/Eastern Transportation Corridor Agency (February 2013) 7 Exhibit 3: Correspondence from Robert D. Thornton, Nossaman LLP on behalf of 8 Foothill/Eastern Transportation Corridor Agency to Darren Bradford, California 9 Regional Water Quality Control Board Re: Foothill/Eastern Transportation Corridor Agency, Tesoro Extension (SR 241) Project, Orange County; Response 10 to Questions for Written Response on Tentative Order No. R9-2013-0007 (March 29, 2013) 11 Exhibit 4: Reporter's Partial Transcript of Proceedings, California Regional Water Quality 12 Control Board, San Diego Region, Meeting Notice and Agenda, Legal Advisory Committee, Item No. 8 Water Discharge Requirements: Foothill/Eastern 13 Transportation Corridor Agency, Tesoro (SR 241) Extension, Orange County (March 13, 2013) 14 15 Exhibit 5: California Regional Water Quality Control Board Item No. 9. Executive Officer Summary Report, Waste Discharge Requirements: Foothill/Eastern 16 Transportation Corridor Agency, Tesoro Extension (SR 241) Project, Orange County (Tentative Order No. R9-2013-0007) (March 13, 2013) 17 Exhibit 6: Reporter's Partial Transcript of Proceedings, California Regional Water Quality 18 Control Board, San Diego Region, Meeting Notice and Agenda, Legal Advisory Committee, Item No. 9 Water Discharge Requirements: Foothill/Eastern 19 Transportation Corridor Agency, Tesoro (SR 241) Extension, Orange County (June 19, 2013) 20 21 Exhibit 7: California Regional Water Quality Control Board Item No. 9, Executive Officer Summary Report, Waste Discharge Requirements: Foothill/Eastern 22 Transportation Corridor Agency, Tesoro Extension (SR 241) Project, Orange County (Tentative Order No. R9-2013-0007) (June 19, 2013) 23 California State Parks Foundation v. Foothill/Eastern Transportation Corridor Exhibit 8: 24 Agency, San Diego Superior Court Case No. GIN051194 and GIN051371 (Consolidated) Stipulated Order Approving Interim Settlement with Tolling 25 Agreement and Dismissal Without Prejudice, and Retaining the Court's Jurisdiction to Set Aside Dismissal and Enforce Interim Settlement (filed January 26 12, 2011) 27 California Regional Water Quality Control Board, San Diego Region, Revised Exhibit 9: Meeting Notice and Agenda for June 19, 2013. 28

28

Petition for Review 343998 7.DOC

### CALIFORNIA WATER QUALITY CONTROL BOARD SAN DIEGO REGION

9174 Sky Park Court, Suite 100, San Diego, CA 92123-4353 Phone (858) 467-2952 Fax (858) 571-6972 www.waterboards.ca.gov/sandiego

#### **REVISED TENTATIVE ORDER NO. R9-2013-0007**

# WASTE DISCHARGE REQUIREMENTS FOR FOOTHILL/EASTERN TRANSPORTATION CORRIDOR AGENCY

### TESORO EXTENSION (SR 241) PROJECT ORANGE COUNTY

The following Discharger is subject to waste discharge requirements as set forth in this Order:

Table 1. Discharger Information

Discharger	Foothill/Eastern Transportation Corridor Agency
Name of Project	Tesoro Extension (SR 241)
Project Address	125 Pacifica #120, Irvine, CA 92618
CIWQS Party Number	536510

Discharges by the Foothill/Eastern Transportation Corridor Agency from the discharge points identified below are subject to the waste discharge requirements set forth in this Order:

**Table 2: Discharge Location** 

Discharge Point	Discharge Description	Discharge Point Latitude	Discharge Point Longitude	Receiving Water
1	Clean Fill	33.532853°N	33.532853°N -117.600563°W Unnamed the State to Cañada Gobernado	
2	Clean Fill	Fill 33.536310°N -117.59		Unnamed waters of the State tributary to Cañada Gobernadora Creek
3	Clean Fill	33.548477°N	33.548477°N -117.596190°W Unnamed was the State to Cañada Gobernado	
4	Clean Fill	33.553264°N	-117.595168°W	Unnamed waters of the State tributary to Cañada Gobernadora Creek

June 19, 2013

Foothill/Eastern Transportation Corridor Agency Tesoro (SR 241) Extension Revised Tentative Order No. R9-2013-0007

**Table 2: Discharge Location Continued** 

Discharge Point	Discharge Description	Discharge Point Latitude	Discharge Point Longitude	Receiving Water
A2	Clean Fill	Clean Fill 33.542563° N -117.594		Unnamed waters of the State tributary to Cañada Gobernadora Creek
АЗ	Clean Fill	33.544166° N	-117.594145°W	Unnamed waters of the State tributary to Cañada Gobernadora Creek
F	Clean Fill	33.539938°N	N -117.597137° W	Unnamed waters of the State tributary to Cañada Gobernadora Creek
G	Clean Fill	33.547330°N	-117.593120°W	Unnamed waters of the State tributary to Cañada Gobernadora Creek
Н	I Clean Fill 33.551465°		-117.594385°W	Unnamed waters of the State tributary to Cañada Gobernadora Creek
J	Clean Fill	ean Fill 33.581497°N -117.6		Unnamed waters of the State tributary to Cañada Chiquita Creek
К	Clean Fill	33.581031°N	-117.608638°W	Unnamed waters of the State tributary to Cañada Chiquita Creek
L Clean Fill		33.581565°N	-117.607591°W	Unnamed waters of the State tributary to Cañada Chiquita Creek
T5 Clean Fill		33.563031°N	-117.605581°W	Unnamed waters of the State tributary to Cañada Chiquita Creek
T6A Clean Fill		33.565526° N	-117.608472°W	Unnamed waters of the State tributary to Cañada Chiquita Creek
T6E Clean Fill		33.563933° N	-117.608397° W	Unnamed waters of the State tributary to Cañada Chiquita Creek
T7C	Clean Fill	33.568236° N	-117.611080°W	Unnamed waters of the State tributary to Cañada Chiquita Creek
Т8	Clean Fill	33.577195°N	-117.609911°W	Unnamed waters of the State tributary to Cañada Chiquita Creek

une 19, 2013 Supporting Document No. 4

June 19, 2013

Supporting Document No. 9

Foothill/Eastern Transportation Corridor Agency Tesoro (SR 241) Extension Revised Tentative Order No. R9-2013-0007

**Table 2: Discharge Location Continued** 

Discharge Point	Discharge Description	Discharge Point Latitude	Discharge Point Longitude	Receiving Water
lW1 (wetland)	Clean Fill	33.574888° N	-117.612536°W	Isolated Wetland
T6W (wetland)	Clean Fill	33.562923°N	-117.608649°W	Wetland feature- unnamed waters of the State tributary to Cañada Chiquita Creek

#### **Table 3: Administrative Information**

This Order was adopted by the California Regional Water Quality Control Board, San Diego Region on:	June 19, 2013
This Order shall become effective on:	June 19, 2013

I, David W. Gibson, Executive Officer, do hereby certify that this order is a full, true, and correct copy of an order adopted by the California Regional Water Quality Control Board, San Diego Region, on June 19, 2013.

Tentative
David W. Gibson
Executive Officer

June 19 2013 Document No. 4 Item No. 9
Supporting Document No. 9
Supporting Document No. 9

June 19, 2013

Foothill/Eastern Transportation Corridor Agency Tesoro (SR 241) Extension Revised Tentative Order No. R9-2013-0007

### **TABLE OF CONTENTS**

I.	PROJECT INFORMATION	5 <del>5</del>
II.	FINDINGS	
III.	DISCHARGE PROHIBTIONS	12 <del>12</del>
IV.	CONSTRUCTION BEST MANAGEMENT PRACTICES	
·V.	POST- CONSTRUCTION BEST MANAGEMENT PRACTICES	
VI.	RECEVING WATER LIMITATIONS	
VII.	COMPENSATORY MITIGATION	1616
VIII.	RECEIVING WATER MONITORING	
IX.	REPORTING REQUIREMENTS	
Χ.	PROVISIONS	
<u>XI.</u>	_NOTIFICATIONS	
ATTA	ACHMENT A: PROJECT SITE MAPS	
	ACHMENT B: INFORMATION SHEET	
	ACHMENT C: MITIGATION SITE MAPS	
	CHMENT D: NON-FEDERAL WATERS OF THE STATE	
ATTA	CHMENT E: TREATMENT CONTROL BEST MANAGEMENT PRACTICE	
ATTA	CHMENT F: CHIQUITA CANYON PERIMETER CONSERVATION FASEMI	ENT

June 19, 2013

Foothill/Eastern Transportation Corridor Agency Tesoro (SR 241) Extension Revised Tentative Order No. R9-2013-0007

#### I. PROJECT INFORMATION

The following Project is subject to waste discharge requirements as set forth in this Order:

Table 4. Project Information

Discharger	Foothill/Eastern Transportation Corridor Agency		
Name of Project	Tesoro Extension (SR 241)		
Project Address	Terminus at Oso Parkway to the future Cow Camp Road immediately north of SR-74 east of San Juan Capistrano, Orange County, CA		
Project Contact, Title, and Phone	Valerie McFall, Director, Environmental Services (949) 754-3475		
Mailing Address	125 Pacifica #120, Irvine, CA 92618		
Type of Project	Transportation		
CIWQS Place Number	785677		
WDID Number	9000002505		

#### II. FINDINGS

The California Regional Water Quality Control Board, San Diego Region (hereinafter San Diego Water Board) finds:

- A. Report of Waste Discharge. The Foothill/Eastern Transportation Corridor Agency (hereinafter Discharger or F/ETCA) is a Joint Powers Agency created by the California State Legislature to plan, finance, design, construct and operate a toll highway system in Orange County, California. The F/ETCA submitted a Report of Waste Discharge (ROWD) to construct the Tesoro Extension (SR 241) (Tesoro Extension or Project), located in Orange County on August 10, 2012. Additional information to complete the ROWD application was received on October 4, 2012 and November 8, 2012. The ROWD was deemed complete on November 14, 2012. The Discharger proposes to discharge fill material to waters of the State associated with construction activity at the Project site.
- B. **Project Location.** The Project is an approximate 5.5 mile long extension of the existing State Route (SR) 241 from its current terminus at Oso Parkway to the future Cow Camp Road immediately north of SR-74 in Orange County. The Project is located within an area shown on the Cañada Gobernadora and San Clemente US Geological Survey 7.5-minute quadrangle maps. Attachment A of this Order provides the location of the Project and mitigation sites.
- C. **Receiving Waters.** The Project Study Area contains a total of 16.01 acres and 28,747 lineal feet of surface waters of the State and/or waters of the United States, of which a total of 14.35 acres constitute wetlands pursuant to federal Clean Water Act guidance in the United States Army Corps of Engineers (USACOE) Wetlands Delineation 1987 Manual and Supplements, and Title 33, Code of Federal Regulations, Part 328 (33 CFR 328). The receiving waters in

June 19, 2013

Foothill/Eastern Transportation
Corridor Agency
Tesoro (SR 241) Extension
Revised Tentative Order No. R9-2013-0007

the vicinity of the Project are Cañada Gobernadora Creek and Cañada Chiquita Creek. The Project area lies within the Mission Viejo Hydrologic Area. Individual hydrologic subareas (HSA) defined in the Mission Viejo Hydrologic area include Oso; Upper Trabuco; Middle Trabuco; Gobernadora; Upper San Juan; Middle San Juan; Lower San Juan; and Ortega. Lands within the Project watersheds are largely undeveloped, and the majority of the terrain is natively vegetated or used for rangeland or agricultural purposes.

D. **Project Description.** The purpose of the Project is to provide a transportation facility that will reduce existing and forecasted deficiencies and congestion on the I-5 freeway and the arterial network in southern Orange County. The Project will serve both local (existing and future) and intra- and inter-regional trips. F/ETCA is the Project sponsor overseeing construction and is also the California Environmental Quality Act (CEQA) lead agency for the proposed Project. Upon opening of the Tesoro Extension roadway, the California Department of Transportation (Caltrans) will assume ownership of the roadway facility and responsibility for roadway maintenance. F/ETCA will be the toll operator for the roadway and maintain tolling equipment.

The Project includes four general-purpose travel lanes, two in each direction. The center median from Oso Parkway to the Cow Camp Road will be revegetated with a native seed mix and will include drainage improvements, similar to the median along the existing SR-241. The median offers future opportunities for bus rapid transit, light rail, or additional lanes as traffic conditions warrant. Cow Camp Road will be constructed by Rancho Mission Viejo and the County of Orange prior to, or concurrent with, the construction of the Tesoro Extension Project. An interchange at "G" Street and SR-241 will be constructed 0.6 mile north of Cow Camp Road (See Project Site Maps, Attachment A). The footprint for the Tesoro Extension Project includes areas for grading, remedial grading, and construction disturbance areas. In addition to the paved road and associated bridges and interchanges, the construction area includes access roads, materials storage areas, areas for utility relocations, and areas for the construction of Best Management Practices (BMPs). The Project adds approximately 100 acres of impervious surface. More details about the Project and Project impacts are described in Attachments A-E of this Order.

- E. **Project Impacts.** The Project will result in the discharge of waste (fill) in a total of 0.64 acre of waters of the State, including 0.40 acre (5,297 linear feet) of permanent impacts and 0.24 acres (1,819 linear feet) of temporary impacts to jurisdictional waters in the Mission Viejo Hydrologic Area (901.20) in the San Juan Hydrologic Unit (901.00) (See Attachment B, Table 1).
- F. **Project Mitigation.** The Discharger submitted a compensatory mitigation plan, Draft Habitat Mitigation and Monitoring Plan (HMMP) for the Tesoro Extension Project, prepared by NewFields, in October of 2012. To compensate for unavoidable impacts to wetland and non-wetland waters of the State, the

June 19, 2013

Foothill/Eastern Transportation Corridor Agency Tesoro (SR 241) Extension Revised Tentative Order No. R9-2013-0007

> Discharger proposes 20.31 acres (10.316 linear feet) of mitigation and an additional 13.55 acres of upland buffer restoration. The draft HMMP provides for implementation of compensatory mitigation which offsets adverse water quality impacts attributed to the Project in a manner that protects and restores the abundance, types and conditions of aquatic resources and supports their beneficial uses. A finalized HMMP is subject to the approval of the San Diego Water Board and must be implemented under the terms and conditions of this Order.

- G. Water Code section 13267 authorizes the San Diego Water Board to require technical and monitoring reports. The only restriction is that the burden, including costs of preparing the reports, must bear a reasonable relationship to the need for and the benefits to be obtained from the reports. Sections VIII and IX of this Order establish monitoring and reporting requirements to ensure that the compensatory mitigation strategy for the Project is successful, to assess the effectiveness of BMP strategies in protecting water quality, and to monitor compliance with the receiving water limitations of this Order.
- Project Runoff Management Plan. The Discharger submitted a post construction storm runoff management plan (RMP), Runoff Management Plan. 241 Tesoro Extension Project, prepared by Saddleback Constructors dated February 14, 2012. The RMP provides for the prevention of adverse impacts to aquatic resources through Best Management Practices (BMPs) and incorporation of various project design features for erosion control and water quality treatment. The Discharger reports that the BMPs are in conformance with applicable requirements set forth in the Caltrans statewide storm water NPDES Permit. Order No. 2012-0011-DWQ, NPDES No. CAS000003. The Discharger further reports that most of the BMPs are designed with a safety factor such that they will function in conditions beyond those specified in the Caltrans NPDES Permit. This Order requires that post construction BMPs and project design features provide for the capture and treatment of the 85th percentile, 24-hour storm event from 100 percent of the added impervious surfaces and compliance with the South Orange County Hydromodification Plan (HMP) and the draft Model Water Quality Management Plan (Model WQMP) for South Orange County.
- Regulatory Authority and Reason for Action. By letter dated November 5, 2012, the U.S. Army Corps of Engineers (USACOE) determined that the proposed Project activities will not occur within waters of the United States and therefore the Project is not subject to USACOE jurisdiction under Section 404 of the Clean Water Act (CWA) and a Section 404 permit is not required for the Project. However, surface waters affected by the Project are waters of the State, as defined by section 13050 of the Water Code which include all water bodies, including wetlands and ephemeral, intermittent and perennial stream channels, in all flow conditions, including effluent dominated and seasonally dry. Waste discharges to these waters are subject to State regulation under division 7 of the Water Code (commencing with section 13000).

June 19, 2013

Foothill/Eastern Transportation Corridor Agency Tesoro (SR 241) Extension Revised Tentative Order No. R9-2013-0007

> This Order is issued pursuant to Water Code section 13263, and establishes waste discharge requirements for the discharge of fill material, including structural material and/or earthen wastes from Project construction activities, to waters of the State. The waste discharge requirements of this Order are necessary to adequately address potential and anticipated impacts to waters of the State, and to ensure compliance with applicable water quality control plans and polices.

- L. Statement of Basis. The San Diego Water Board developed the requirements in this Order based on information submitted as part of the ROWD and other available information. The Information Sheet in Attachment B of this Order contains background information and the supporting rationale for the requirements of this Order and is hereby incorporated into this Order and constitutes part of the Findings for this Order.
- Water Quality Control Plan. The San Diego Water Board adopted a Water Quality Control Plan for the San Diego Basin (hereinafter Basin Plan) on September 8, 1994 that designates beneficial uses, establishes water quality objectives, and contains implementation programs and policies to achieve those objectives for Cañada Gobernadora Creek, Cañada Chiquita Creek, and other receiving waters addressed through the Plan. Subsequent revisions to the Basin Plan have also been adopted by the San Diego Water Board and approved by the State Water Resources Control Board (State Water Board). Beneficial uses applicable to the unnamed tributaries of Cañada Gobernadora and Cañada Chiquita Creeks specified in the Basin Plan are as follows:

Table 1. Basin Plan Beneficial Uses of Cañada Gobernadora and Cañada Chiquita Creeks

Discharge Points	Receiving Water Name	Beneficial Use(s) (check these)	
1, 2, 3, 4, A <sub>2</sub> , A <sub>3</sub> , F, G, H  Unnamed tributaries to Cañada Gobernadora Creek		Municipal and Domestic Supply; Industrial service supply; agricultural supply; contact water recreation; non-contact water recreation; warm freshwater habitat; cold freshwater habitat; and wildlife habitat.	
J, K, L, T5, T6A, T6E, T7C, T8, IW1, T6W	Unnamed tributaries to Cañada Chiquita Creek	Municipal and Domestic Supply; Industrial service supply; agricultural supply; contact water recreation; non-contact water recreation; warm freshwater habitat; cold freshwater habitat; and wildlife habitat.	

Together with an anti-degradation policy, the Basin Plan beneficial uses and water quality objectives serve as water quality standards under the Clean Water Act. This Order specifies waste discharge requirements that are necessary to adequately address effects on, and threats to, applicable water quality standards resulting from discharges attributed to the Project. Through compliance with the waste discharge requirements of this Order, the Project will not result in State water quality standards being violated.

K.L Anti-Degradation Policy. The State Water Resources Control Board established California's anti-degradation policy in State Water Board Resolution

March 16, 2015 June 19, 2013 Item No. 9 Item No. 4

Foothill/Eastern Transportation Corridor Agency Tesoro (SR 241) Extension Revised Tentative Order No. R9-2013-0007 June 19, 2013 Supporting Document No. 9

No. 68-16 (Policy) which requires that existing quality of waters be maintained unless degradation is justified based on specific findings. Minimal water quality degradation may be allowed under the Policy only if any change in water quality is consistent with the maximum benefit to the people of the State; the degradation will not unreasonably affect present and anticipated beneficial uses; and the degradation will not result in violation of any applicable Water Quality Control Plan. Discharges must meet requirements that will result in the best practicable treatment or control to avoid pollution or a condition of nuisance. Consistent with the Policy, this Order contains waste discharge requirements to ensure beneficial uses are maintained or enhanced through mitigation and monitoring requirements for impacts to waters of the State. The waste discharge requirements are designed to ensure and verify that the highest level of water quality is maintained consistent with the maximum benefit to the people of the State.

- L.M. No Net Loss Policy. In 1993, the Governor of California issued the California Wetlands Conservation Policy (Executive Order W- 59-93). Commonly referred to as the "No Net Loss Policy" for wetlands, the Executive Order requires State agencies to "ensure no overall net loss [of wetlands] and achieve a long-term net gain in the quantity, quality, and permanence of wetlands acreage and values in California in a manner that fosters creativity, stewardship and respect for private property." This Order meets the objectives of Executive Order W-59-93 through the establishment of compensatory mitigation requirements which offset adverse water quality impacts attributed to the Project in a manner that protects and restores the abundance, types, and conditions of aquatic resources and supports their beneficial uses.
- California Environmental Quality Act. The Discharger is the Lead Agency under the California Environmental Quality Act (Public Resources Code section 21000, et seq., (CEQA)). The Discharger certified a Final Subsequent Environmental Impact Report (FSEIR) for the "South Orange County Transportation Improvement Project" (Transportation Improvement Project), and filed a Notice of Determination (SCH # 2001061046) on February 23, 2006, in accordance with California Code of Regulations, title 14, section 15094 (California Code of Regulations, title 14 section 15000 et seg. hereinafter referred to as "CEQA Guidelines") under CEQA Guidelines Title 14, California Code of Regulations. The Discharger determined the Transportation Improvement Project, without mitigation, wouldil have a significant effect on the environment. Therefore, the Final FSEIR incorporateds mitigation measures that to mitigate many of the Transportation Improvement Project's effects on the environment to less than significant. For those impacts that the Discharger determined to be unavoidable impacts where mitigation was infeasible, the Discharger adopted a Statement of Overriding Considerations finding that the specific benefits of the project outweighed the unavoidable adverse impacts.

Foothill/Eastern Transportation Corridor Agency Tesoro (SR 241) Extension Revised Tentative Order No. R9-2013-0007 June 19, 2013 Supporting Document No. 9

On April 18, 2013, the Board of Directors of the F/ETCA approved a conceptual design for the Tesoro Extension and an Addendum to the FSEIR for the Tesoro Extension. As described in the F/ETCA Addendum, the Tesoro Extension is a segment of the Transportation Improvement Project and would extend SR 241 from Oso Parkway to Cow Camp Road. The Addendum states that the alignment of the Tesoro Extension is substantially the same as alignments previously evaluated in the FSEIR for the road segment between Oso Parkway and Ortega Highway. The Addendum states that the differences between the Tesoro Extension and the "Preferred Alignment" described in the FSEIR relates to the "conversion of the folded diamond interchange at Cow Camp Road to a simpler T-intersection configuration." The Tesoro Extension also involves some shifts in road alignment to reduce impacts to surface waters.

In approving the conceptual design for the Tesoro Extension, the Board of Directors adopted findings and determined: 1) that the Tesoro Extension approval would result in no new significant effects and no increase in the severity of an impact as described in the FSEIR; 2) that the Project modifications do not require the preparation of a subsequent or supplemental EIR under Public Resources Code section 21166 or CEQA Guidelines section 15162; and 3) an Addendum is appropriate and may be used to fulfill the environmental review requirements of the Project. F/ETCA determined that the Addendum addressed minor environmental effects associated with minor alterations to the Project design and changes in circumstances that have occurred since certification of the FSEIR. On April 23, 2013, a Notice of Determination for the approval and F/ETCA's decision to prepare an Addendum was posted and filed in the Orange County Recorder's Office and with the State Clearinghouse.

#### San Diego Water Board Findings

As a responsible agency under CEQA, (CEQA Guidelines section 15096), 7the San Diego Water Board has reviewed the lead agency's F/ETCA's Final FSEIR, Findings, and Statement of Overriding Considerations, and the Addendum F/ETCA prepared pursuant to CEQA Guidelines section 15164. None of the significant unavoidable environmental impacts triggering the lead agency's adoption of the Statement of Overriding Considerations are within the areas of responsibility of the San Diego Water Board. The San Diego Water Board has considered the environmental effects of the Project, as shown in the FSEIR and the changes identified in the Addendum. The San Diego Water Board finds that since F/ETCA's approval of the Addendum on April 18, 2013, none of the conditions under CEQA Guidelines section 15162 trigger the need for the San Diego Water Board to prepare a subsequent or supplemental EIR in its role as responsible agency under CEQA. Therefore, under CEQA Guidelines section 15050, the decision of F/ETCA, as Lead Agency, is final and conclusive on all persons, including responsible agencies. The San Diego Water Board also finds that none of the significant unavoidable environmental impacts addressed in the FSEIR that led to the F/ETCA's adoption of the Statement of Overriding

Foothill/Eastern Transportation Corridor Agency Tesoro (SR 241) Extension Revised Tentative Order No. R9-2013-0007 June 19, 2013 Supporting Document No. 9

Considerations are within the areas of responsibility of the San Diego Water Board.

The San Diego Water Board also concludes, however, that without mitigation, the Project as proposed may have a significant effect on resources within the San Diego Water Board's purview on the environment. Pursuant to CEQA Guidelines section 15091 subdivision (a) (1), the San Diego Water Board finds that changes or alterations have been required in, or incorporated into, the Project which avoid or substantially lessen the significant environmental effects that are within the San Diego Water Board's purview as identified in the FSEIR and Addendum.

This Order requires implementation of mitigation measures that will reduce effects on the environment <a href="mailto:theta">that are</a> within the San Diego Water Board's <a href="mailto:jurisdiction-responsibility">jurisdiction-responsibility</a> to less than significant. For impacts to resources within the San Diego Water Board's purview, the mitigation measures include: establishment, restoration, and enhancement of 21.27 acres of waters of the State and 13.55 acres of upland watershed buffer restoration. These measures are described in more detail in section VII of this Order and in section 7.0 of the Information Sheet (Attachment B to this Order). Additional mitigation measures for the potential impacts to water resources are described in sections IV and V of this Order. The Order requires the Discharger to comply with a monitoring and reporting program that will ensure that the mitigation measures are implemented and the requirements of this Order are met. <a href="Mitigation monitoring">Mitigation monitoring and reporting requirements are set forth in section IX of this Order.</a>

- N.O. Executive Officer Delegation of Authority. The San Diego Water Board by prior resolution has delegated all matters that may legally be delegated to its Executive Officer to act on its behalf pursuant to Water Code section 13223. Therefore, the Executive Officer is authorized to act on the San Diego Water Board's behalf on any matter within this Order unless such delegation is unlawful under Water Code section 13223 or this Order explicitly states otherwise
- O.P. Public Notice. The San Diego Water Board has notified the Discharger and interested agencies and persons of its intent to prescribe waste discharge requirements for the discharge and has provided them with an opportunity to submit their written comments and recommendations. Details of the notification are provided in the Information Sheet provided in Attachment B of this Order.
- Q. Public Hearing. The San Diego Water Board, in a public meeting, heard and considered all comments pertaining to the discharge. Details of the Public Hearing are provided in the Information Sheet provided in Attachment B of this Order.

March 16, 2015 Item No. 9 2013 Porfing Document No. 4

Foothill/Eastern Transportation Corridor Agency Tesoro (SR 241) Extension Revised Tentative Order No. R9-2013-0007 June 19, 2013 Supporting Document No. 9

P.R.

IT IS HEREBY ORDERED that, in order to meet the provisions contained in Division 7 of the Water Code (commencing with section 13000) and regulations adopted thereunder, the Discharger shall comply with the requirements in this Order.

#### III. DISCHARGE PROHIBTIONS

- A. The discharge of waste, in a manner or location other than as described in the Report of Waste Discharge or findings of this Order, and for which valid waste discharge requirements are not in force is prohibited.
- B. The discharge of sand, silt, clay, or other earthen materials from any activity in quantities which cause deleterious bottom deposits, turbidity, or discoloration in waters of the State or which unreasonably affect, or threaten to affect, beneficial uses of such waters is prohibited.
- C. The treatment, storage, or disposal of waste in a manner that creates a pollution, contamination or nuisance, as defined by Water Code section 13050, is prohibited.
- D. The dumping, deposition, or discharge of waste directly into waters of the State, or adjacent to such waters in any manner which may permit it's being transported into the waters, is prohibited unless authorized by the San Diego Water Board
- E. The Discharger must comply with all applicable Discharge Prohibitions contained in Chapter 4 of the Basin Plan, incorporated into this Order as if fully set forth herein.

#### IV. CONSTRUCTION BEST MANAGEMENT PRACTICES

- A. Prior to the start of the project, and annually thereafter, the Discharger must educate all personnel on the requirements in this Order, including pollution prevention measures, spill response, and Best Management Practices (BMPs) implementation and maintenance.
- B. The Discharger must, at all times, maintain appropriate types and sufficient quantities of materials on-site to contain any spill or inadvertent release of materials that may cause a condition of pollution or nuisance if the materials reach waters of the United States and/or State.
- C. The Discharger, and/or all legally responsible parties in the Project construction area, must enroll in and comply with the requirements of State Water Resources Control Board Water Quality Order No. 2009-0009-DWQ, NPDES No. CAS000002, General Permit for Storm Water Discharges Associated with Construction and Land Disturbance Activities, and any subsequent revisions thereto.

Jugapporthig Document No. 4 tem No. 9

Supporting Document No. 9

Foothill/Eastern Transportation Corridor Agency Tesoro (SR 241) Extension Revised Tentative Order No. R9-2013-0007 June 19, 2013

- D. The treatment, storage, and disposal of wastewater during the life of the project must be done in accordance with waste discharge requirements established by the San Diego Water Board pursuant to Water Code 13260.
- E. Discharges of concentrated flow during construction or after completion of the Project must not cause downstream erosion or damage to properties or stream habitat.
- F. Water containing mud, silt, or other pollutants from equipment washing or other activities, must not be discharged to waters of the United States and/or the State or placed in locations that may be subjected to storm flows. Pollutants discharged to areas within a stream diversion area must be removed at the end of each work day or sooner if rain is predicted.
- G. All surface waters, including ponded waters, must be diverted away from areas undergoing grading, construction, excavation, vegetation removal, and/or any other activity which may result in a discharge to the receiving waters. Diversion activities must not result in the degradation of beneficial uses or exceedance of water quality objectives of the receiving waters. Any temporary dam or other artificial obstruction constructed must only be built from materials such as clean gravel which will cause little or no siltation. Normal flows must be restored to the affected stream immediately upon completion of work at that location.
- H. Cofferdams and water barrier construction shall be adequate to prevent seepage into or from the work area. Cofferdams or water barriers shall not be made of earth or other substances subject to erosion or that contain pollutants. When dewatering is necessary to create a temporary dry construction area, the water shall be pumped through a sediment-settling device before it is returned to the water body. The enclosure and the supportive material shall be removed when the work is completed, and removal shall proceed from downstream to upstream.
- I. All areas that will be left in a rough graded state must be stabilized no later than two weeks after completion of grading. The Discharger is responsible for implementing and maintaining BMPs to prevent erosion of rough graded areas. Hydroseed areas must be revegetated with native species appropriate for the area. The revegetation palette must not contain any plants listed on the California Invasive Plant Council Invasive Plant Inventory, which can be found online at <a href="http://www.cal-ipc.org/ip/inventory/weedlist.php">http://www.cal-ipc.org/ip/inventory/weedlist.php</a>. Follow-up seed applications must be made as needed to cover bare spots and to maintain adequate soil protection.
- J. Except as authorized by this Order, substances hazardous to aquatic life including, but not limited to, petroleum products, raw cement/concrete, asphalt, and coating materials, must be prevented from contaminating the soil and/or entering waters of the United States and/or State. BMPs must be implemented to prevent such discharges during each Project activity involving hazardous

March 16, 2015 Item No. 9 pporting Document No. 4

Foothill/Eastern Transportation
Corridor Agency
Tesoro (SR 241) Extension

Supporting Document No. 9

June 19, 2013

materials.

Revised Tentative Order No. R9-2013-0007

K. Removal of vegetation must occur by hand, mechanically, or using United States Environmental Protection Agency (USEPA) approved herbicides deployed using applicable BMPs to prevent impacts to beneficial uses of waters of the State. Use of aquatic pesticides must be done in accordance with State Water Resources Control Board Water Quality Order No. 2004-0009-DWQ, Statewide General National Pollutant Discharge Elimination System Permit For The Discharge Of Aquatic Pesticides For Aquatic Weed Control In Waters Of The United States General Permit No. CAG990005, and any subsequent revisions thereto.

#### V. POST- CONSTRUCTION BEST MANAGEMENT PRACTICES

- A. All storm drain inlet structures within the Project boundaries must be stamped and/or stenciled with appropriate language prohibiting non-storm water discharges.
  - B. The Discharger must install and implement the post construction BMPs for the Project described in the Runoff Management Plan (RMP) for 241 Tesoro Extension Project, prepared by Saddleback Constructors for F/ETCA, and dated February 14, 2012. Post-construction BMPs must be installed and functional within 30 days of Project completion and prior to any authorized use of the State Route (SR) 241 Tesoro Extension.
- B. Post-construction BMPs The Runoff Management Plan (RMP) for 241 Tesoro Extension Project, prepared by Saddleback Constructors for F/ETCA, and dated February 14, 2012 The RMP must be in conformance with applicable requirements set forth in the statewide storm water NPDES permit for the California Department of Transportation (Caltrans), Order No. 2012-0011-DWQ, NPDES No. CAS000003. Post construction BMPsThe RMP must also provide for the capture and treatment of the 85th percentile, 24-hour storm event from 100 percent of the added impervious surfaces, and comply with the draft Model Water Quality Management Plan (Model WQMP) for South Orange County, dated December 16, 2011, and the draft South Orange County Hydromodification Plan (HMP), dated December 11, 2011.
  - 1. Update RMP. The Discharger must update the RMP to conform with the above applicable requirements and submit an updated RMP to the San Diego Water Board no later than October 31, 2013. The Discharger shall provide documentation that the updated RMP was prepared and certified by a properly qualified engineer, registered in the State of California. A statement of qualifications of the responsible lead professionals shall be included in the RMP.
  - 2. RMP Implementation. The Discharger shall implement the updated RMP as unless otherwise directed in writing by the San Diego Water Board. All post-

thill/Eastern Transportation June 19, 2013 idor Agency

Foothill/Eastern Transportation Corridor Agency Tesoro (SR 241) Extension Revised Tentative Order No. R9-2013-0007

construction BMPs described in the RMP must be installed and functional within 30 days of Project completion and prior to any authorized use of the State Route (SR) 241 Tesoro Extension.

- C. All post-construction structural treatment BMPs, including, but not limited to, vegetated swales and media filters, must be regularly inspected and maintained in perpetuity per manufacturers' specifications for proprietary structural devices, and at frequencies no less than those recommended by the California Storm Water Quality Association (CASQA)<sup>1</sup> guidance for non-proprietary measures. At a minimum, the Discharger must comply with the following:
  - 1. Final maintenance plans for the vegetated swales must be developed and implemented based on CASQA guidance.
  - 2. Flow-based treatment BMPs (e.g., media filters and vegetated swales) must be inspected at a minimum monthly from October through April and at least twice from May through September each year.
  - 3. Retention basins must be maintained as necessary to prevent nuisance conditions, including those associated with odors, trash, and disease vectors. Such maintenance shall not compromise the ability of the basins to perform water quality treatment required by this Order.
  - 4. Records must be kept regarding inspections and maintenance in order to assess the performance of the systems and determine whether adaptations are necessary to protect receiving waters.
- D. Bridges, culverts, dip crossings, or other stream crossing structures shall be designed and installed so they will not cause scouring of the stream bed and erosion of the banks in the vicinity of the Project. Storm drain lines/culverts and other stream crossing structures shall be designed and maintained to accommodate at least a 100-year, 24-hour storm event, including associated bedload and debris with a similar average velocity as upstream and downstream sections. Bottoms of temporary culverts shall be placed at stream channel grade and bottoms of permanent culverts shall be open bottom or embedded and backfilled below the grade of the stream greater than or equal to a depth of 1 foot.
- E. If groundwater dewatering is required for the Project, the Discharger shall enroll in and comply with the requirements of San Diego Water Board Order No. R9-2008-0002 NPDES No. CAG919002, General Waste Discharge Requirements For Groundwater Extraction Waste Discharges From Construction, Remediation,

<sup>&</sup>lt;sup>1</sup> California Storm Water Quality Association (*California Storm Water BMP Handbook, New Development and Redevelopment 2003*), available on-line at: <a href="http://www.cabmphandbooks.org/">http://www.cabmphandbooks.org/</a> [Accessed on January 15, 2012]

Item No. 9

Just porting Document No. 4

tem No. 9

Supporting Document No. 9

June 19, 2013

Foothill/Eastern Transportation Corridor Agency Tesoro (SR 241) Extension Revised Tentative Order No. R9-2013-0007

and Permanent Groundwater Extraction Projects to Surface Waters within The San Diego Region Except for San Diego Bay.

#### VI. RECEVING WATER LIMITATIONS

- A. The receiving water limitations set forth below for the unnamed tributaries of Cañada Gobernadora and Cañada Chiquita Creeks are based on applicable water quality standards contained in the Basin Plan and federal regulations and are a required part of this Order. Project activities shall not cause or contribute to violation of these receiving water limitations.
  - 1. Water Quality Objectives. Water quality objectives applicable to the unnamed tributaries of Cañada Gobernadora and Cañada Chiquita Creeks established in Chapter 3 of the Basin Plan shall not be exceeded.
  - 2. Priority Pollutant Criteria. Priority pollutant criteria applicable to the unnamed tributaries of Cañada Gobernadora and Cañada Chiquita Creeks promulgated by the USEPA through the a) National Toxics Rule (NTR) (40 CFR 131.36 promulgated on December 22, 1992 and amended on May 4, 1995) and b) California Toxics Rule (CTR) (40 CFR 131.38, (65 Fed. Register 31682-31719), adding Section 131.38 to Title 40 of the Code of Federal Regulations, on May 18, 2000) shall not be exceeded.

#### VII. COMPENSATORY MITIGATION

- A. **Duty to Comply.** The Discharger shall retain responsibility for providing compensatory mitigation for the Project as required in this Order and shall direct any agreement(s) to obtain compensatory mitigation services.
- B. Compensatory Management Plan Development. The Discharger shall update and finalize the *Draft Habitat Mitigation and Monitoring Plan (HMMP) for the Tesoro Extension Project*, prepared by NewFields, dated October 2012. The HMMP must be received by the San Diego Water Board no later June 14July 26, 2013 and prior to the start of Project construction. The finalized and updated HMMP shall contain the following elements to the satisfaction of the San Diego Water Board:
  - 1. A description of the legal arrangements and instruments for financial assurance, protection, and management that will be used to ensure the long term protection of the compensatory mitigation sites in perpetuity.
  - 2. A description of the interim and long-term management and reporting plans for the compensatory mitigation sites including but not limited to:

June 19, 2013

Foothill/Eastern Transportation Corridor Agency Tesoro (SR 241) Extension Revised Tentative Order No. R9-2013-0007

- a. A description and schedule of maintenance, after initial construction, to support achievement of performance standards and maintenance for any other purpose.
- b. A detailed long-term plan that specifies how the site will be used, how the site will be maintained, who will be responsible for the work, and a schedule for all activities.
- c. Management measures that will be implemented to ensure long-term sustainability after performance standards have been achieved; the responsible party for implementing the management measures; and long-term financing mechanisms; as well as the conditions that will trigger certain maintenance needs or management activities. Compensatory mitigation sites shall be designed to be self-sustaining when mature to the maximum degree practicable.
- 3. A description of the factors considered during the site selection process. This should include consideration of watershed needs, and the practicability of accomplishing ecologically self-sustaining aquatic resource restoration, establishment, enhancement, and/or preservation at the compensatory mitigation site.
- 4. A map of suitable scale and description to identify the ecological characteristics of the compensatory mitigation sites and how that replaces the functions and services of the Project impact sites. This may include descriptions of historical and existing plant communities, historical and existing hydrology, soil conditions, and other site characteristics appropriate to the type of water body proposed as mitigation.
- 5. A description of the amount and form of financial assurance (e.g. performance bonds, escrow accounts, casualty insurance, letters of credit, legislative appropriations for government sponsored projects, or other appropriate instruments) to be provided, including a brief explanation of the rationale for this determination.
- 6. Detailed written specifications and work descriptions for the development of the compensatory mitigation sites, including at a minimum, timing, sources of water (include proof of pertinent water right(s), if applicable), methods for establishing desired plant communities, and erosion control measures.
- 7. A description and schedule of maintenance requirements to ensure the continued viability of the aquatic resources once initial construction is completed.

March 16, 2015 Item No. 9 Porting Document No. 4

Supporting Document No. 9

June 19, 2013

Foothill/Eastern Transportation Corridor Agency Tesoro (SR 241) Extension Revised Tentative Order No. R9-2013-0007

- 8. A description of ecologically based, and measureable, performance standards that will be used to determine whether the compensatory mitigation objectives are being met.
- A description of the factors or parameters that will be monitored to determine whether the compensatory mitigation is on track to meet performance standards and whether adaptive management is needed. A schedule for monitoring and reporting must be included.
- 10. A description of how the compensatory mitigation sites will be managed, in perpetuity after performance standards have been achieved, to ensure the long-term sustainability of the resource. The description shall identify the long-term finance mechanisms and the party responsible for long-term management.
- 11. An adaptive management plan that includes a management strategy to address unforeseen changes in site conditions or other components of the compensatory mitigation sites. The adaptive management plan must be of sufficient detail to guide decisions for revising the compensatory mitigation plans and implementing corrective measures as necessary to address both foreseeable and unforeseen circumstances.
- C. Compensatory Mitigation Plan Implementation. Following receipt of a complete Habitat Mitigation and Monitoring Plan (HMMP), containing the information required under section VII.B. of this Order, the HMMP will be posted on the San Diego Water Board website and released for public review and comment for a minimum of 30 days. Based on the timely comments received, the San Diego Water Board Executive Officer will determine whether to hold a public hearing for San Diego Water Board consideration of the HMMP. If no hearing is scheduled the San Diego Water Board Executive Officer may inform the Discharger in writing that the HMMP is complete based on available information and that the Discharger shall commence with implementation of the HMMP at the general locations described in Attachment C of this Order. Before beginning these activities the Discharger shall:
  - 1. Notify the San Diego Water Board of its intent to initiate the actions included in the HMMP; and
  - 2. Comply with any conditions set by the San Diego Water Board.
- D. **Temporary Project Impacts.** The Discharger must restore areas of temporary disturbance which could result in a discharge or a threatened discharge to waters of the United States and/or State. Restoration must include grading of disturbed areas to pre-project contours and revegetation with native species. The Discharger must implement all necessary BMPs to control erosion and runoff from areas associated with this project. The revegetation palette must not

Justipporting Document No. 4 Item No. 9
Supporting Document No. 9

Foothill/Eastern Transportation
Corridor Agency
Tesoro (SR 241) Extension
Revised Tentative Order No. R9-2013-0007

asive Plant Council Invasive Plant

June 19, 2013

contain any plants listed on the California Invasive Plant Council Invasive Plant Inventory, which can be found online at <a href="http://www.cal-ipc.org/ip/inventory/weedlist.php">http://www.cal-ipc.org/ip/inventory/weedlist.php</a>. Follow-up applications shall be made, as needed, to cover bare spots and to maintain adequate soil protection.

- E. **Timing of Compensatory Mitigation**. The Discharger shall implement the compensatory mitigation projects in accordance with the tasks and schedule described below:
  - 1. The construction of the compensatory mitigation projects must be completed no later than 18 months following the initial discharge of dredge or fill material into waters of the State. The Discharger shall submit a written notification to the San Diego Water Board providing the date of the initial discharge of dredge or fill material into waters of the State. This notification must be received by the San Diego Water Board no later than five (5) days following the initial discharge. Delays in implementing mitigation must be compensated for by an increased mitigation implementation of 10 percent of the cumulative compensatory mitigation for each month of delay.
  - 2. Within 6 months of the start of Project construction, the Discharger shall document that adequate funding to purchase and maintain the compensatory mitigation sites exists to satisfy the compensatory mitigation requirements of the Project as described in the HMMP in perpetuity.
  - 3. Mitigation maintenance and monitoring programs required and approved by the San Diego Water Board shall begin upon completion of construction of the compensatory mitigation projects.
- F. **Conservation Easement**. The Discharger must comply with the following requirements:
  - 1. The Discharger must provide a copy of the Conservation Easement for the compensatory mitigation sites to the San Diego Water Board no later than 6 months following issuance of this Order. The Conservation Easement Deed shall indicate the "Grantor" (property owner) and "Grantee" (holder) of the Conservation Easement.
  - 2. Pursuant to Civil Code Section 815, and Government Code Sections 65965-65968, the holder of the Conservation Easement for Mitigation Area B, per the existing easement agreement with U.S. Fish and Wildlife Service and the California Department of Fish and Wildlife (CDFW), shall continue to be held by the Discharger (See Attachment F). For Mitigation Area A, the holder of the Conservation Easement shall be the Reserve at Rancho Mission Viejo. The Discharger shall provide documentation to the

Item No. 9
Juga 1997(113 Document No. 4
tem No. 9

Supporting Document No. 9

June 19, 2013

Foothill/Eastern Transportation Corridor Agency Tesoro (SR 241) Extension Revised Tentative Order No. R9-2013-0007

San Diego Water Board that it has sufficient funds available to allow it to monitor the compensatory mitigation sites in perpetuity and to ensure compliance with the satisfactory Conservation Easements and report to the agencies. The Discharger shall provide such documentation of adequate and available funds no later than 18 months from the effective date of this Order.

- 3. Each Conservation Easement must ensure that the property designated for compensatory mitigation will be retained in perpetuity and maintained without future development or encroachment on the site or activities which could otherwise reduce the functions and values of the site for the variety of beneficial uses of waters of the State that it supports. The Conservation Easement or other appropriate legal limitation must prohibit, without exception, all residential, commercial, industrial, institutional, and transportation development, and any other infrastructure development that would not maintain or enhance the wetland functions and values of the site. Other infrastructure development to be prohibited includes, but is not limited to, additional utility lines, maintenance roads, and areas of maintained landscaping for recreation.
- 4. The Conservation Easement must provide the Assessor's Parcel Numbers for all of the properties in the compensatory mitigation sites.
- 5. Recordation of the Conservation Easement shall occur no later than ten (10) days after the Discharger receives concurrence from the San Diego Water Board, and any other agency with jurisdiction, that the Compensatory Mitigation Sites have achieved the performance criteria set forth in the approved Final Habitat Mitigation and Monitoring Plan (approved Final HMMP) required in sections VII.B and VII.C of this Order.
- 6. Endowment funding for the interim and long-term management of the compensatory mitigation sites must meet the following requirements:
  - a. Pursuant to California Civil Code section 815.3 and California Government Code section 65965 et seq., the Discharger shall hold an endowment for purposes of funding long-term management of the compensatory mitigation sites.
  - b. The Discharger shall include a line item in its annual budget for the interim and long-term management of the compensatory mitigation sites and segregate funds as necessary to ensure compliance with the long-term management requirements of the Conservation Easement and the approved Final HMMP.
  - c. The Discharger must provide the San Diego Water Board with proof of full funding for the endowment fund for the interim and long-term

Justipporting Document No. 4 Item No. 9
Supporting Document No. 9

June 19, 2013

Foothill/Eastern Transportation Corridor Agency Tesoro (SR 241) Extension Revised Tentative Order No. R9-2013-0007

management of the compensatory mitigation sites in accordance with the HMMP no later than 6 months from the issuance of this Order.

- G. **Financial Assurance**. The Discharger must comply with the following requirements to use a letter of credit, an escrow account, or other form of financial security acceptable to the San Diego Water Board, as a form of financial assurance:
  - 1. No later than 6 months from the issuance of this Order, the Discharger shall provide the San Diego Water Board an irrevocable letter of credit or proof of another form of financial assurance acceptable to the San Diego Water Board in an amount determined by the San Diego Water Board to be sufficient for the value of (1) the acquisition of sites in the land required for compensatory mitigation, (2) the estimated cost of obtaining the Conservation Easement, (3) the estimated cost of construction of the compensatory mitigation projects, and (4) the estimated cost of achieving establishment and compliance with the performance measures set forth in the approved Final HMMP. The Discharger shall prepare a draft financial assurance instrument and submit it to the San Diego Water Board for its approval no later than 90 days following issuance of this Order. The financial assurance instrument shall allow the San Diego Water Board to immediately draw on the financial assurance instrument if the San Diego Water Board determines in its sole discretion that the Discharger has failed to meet its mitigation obligations.
  - 2. The Discharger's bank shall finalize and execute the financial assurance instrument after the San Diego Water Board approves the draft financial assurance instrument.
  - 3. If the Discharger has not met its mitigation obligations within 60 days prior to the financial assurance instrument's expiration date, the Discharger shall confirm with its bank that the expiration date will be extended. If the bank elects not to extend the expiration date, the Discharger shall establish a new financial assurance instrument replace the original financial assurance instrument. The new financial assurance instrument shall be subject to the San Diego Water Board's approval following the same procedure described in the requirements above. The Discharger shall maintain a financial assurance instrument in place, as described above, until the Discharger has met its mitigation obligations.

#### **VIII. RECEIVING WATER MONITORING**

A. The Discharger shall develop a monitoring program to assess effects of the project on the physical, chemical, and biological integrity of receiving waters. In addition, monitoring shall be performed by the Discharger to assess compliance with the receiving water limitations of this Order. The monitoring may be

Foothill/Eastern Transportation Corridor Agency Tesoro (SR 241) Extension Revised Tentative Order No. R9-2013-0007 June 19, 2013

performed either by the Discharger or through participation in a water body monitoring coalition or both as determined by the San Diego Water Board.

- A.1. Monitoring Coalitions. To achieve maximum efficiency and economy of resources, the San Diego Water Board encourages the Discharger to establish or join a water body-monitoring coalition.

  Monitoring coalitions enable the sharing of technical resources, trained personnel, and associated costs and create an integrated water and sediment monitoring program within each water body. Focusing resources on water body issues and developing a broader understanding of pollutants effects in these water bodies enables the development of more rapid and efficient response strategies and facilitates better management of water quality.
  - a. If a water body monitoring coalition is established, the coalition shall be responsible for monitoring within the designated water body and for ensuring that appropriate studies and reports required under this Order are completed in a timely manner.
  - b. The coalitions shall coordinate with the San Diego Water Board to
    ensure that all coalition participants are proactive and responsive to
    potential water quality related issues as they arise during
    monitoring and assessment.
- 2. Monitoring Plan. The Discharger or water body monitoring coalition shall prepare and submit a Monitoring Plan to assess compliance with the Receiving Water Limitations of this Order. The Monitoring Plan shall be submitted no later than January 1, 2014, and shall contain the following elements:
  - a. Quality Assurance Project Plan. A Quality Assurance Project Plan (QAPP) describing the project objectives and organization, functional activities, and quality assurance/quality control protocols for the water and bioassessment monitoring.
  - b. Conceptual Model. A Conceptual Model identifying the physical and chemical factors that control the fate and transport of pollutants and receptors that could be exposed to pollutants in the water and sediment. The Conceptual Model will serve as the basis for assessing the appropriateness of the Monitoring Plan design. The Conceptual Model shall consider:

June 19, 2013

Foothill/Eastern Transportation Corridor Agency Tesoro (SR 241) Extension Revised Tentative Order No. R9-2013-0007

- (1) Points of discharge into the segment of the water body or region of interest;
- (2) Direction of predominant currents:
- (3) Historic or legacy conditions in the vicinity;
- (4) Nearby land uses or actions:
- (5) Beneficial uses of the receiving waters;
- (6) Potential constituents of concern;
- (7) Potential receptors of concern; and
- (8) Other sources or discharges in the immediate vicinity.
- c. Bioassessment. The Monitoring Plan shall include provisions for bioassessment monitoring using the professional level non-point source protocol of the California Stream Bioassessment procedure to assess effects of the project on the biological integrity of receiving waters.
- d. Spatial Representation. The Monitoring Plan shall be designed to ensure that the sample stations are spatially representative to evaluate positive or negative site specific impacts on watershed conditions resulting from the Tesoro Extension Project within the water body segment or region of interest.
- e. **Existing Data and Information**. The Monitoring Plan design shall take into consideration existing data and information of appropriate quality.
- f. Monitoring Frequency. The Monitoring Plan shall include a schedule for completion of all sample collection and analysis activities and submission of the Receiving Water Monitoring Reports described in Reporting Requirements section IX.F of this Order.

<sup>&</sup>lt;sup>2</sup> Copies of the California Stream Bioassessment Procedure can be obtained at <a href="http://www.dfg.ca.gov/cabw/cabwhome.html">http://www.dfg.ca.gov/cabw/cabwhome.html</a>. Additional Information on Stream bioassessment may be obtained at <a href="http://www.waterboards.ca.gov/rwqcb9/water">http://www.waterboards.ca.gov/rwqcb9/water</a> issues/programs/bioassessment/index.shtml

March 16, 2015 Item No. 9 Supporting Document No. 4

Supporting Document No. 9

Foothill/Eastern Transportation Corridor Agency Tesoro (SR 241) Extension Revised Tentative Order No. R9-2013-0007 June 19, 2013

- 3. Monitoring Plan Implementation. The Discharger or water body monitoring coalition shall implement the Monitoring Plan in accordance with the schedule contained in the Monitoring Plan unless otherwise directed in writing by the San Diego Water Board. Before beginning sample collection activities, the Discharger or water body monitoring coalition shall:
  - a. Notify the San Diego Water Board at least fourteen days in advance of the beginning of sample collection activities.; and
  - b. Comply with any conditions set by the San Diego Water Board with respect to sample collection methods, such as providing split samples.

#### **VIII.IX.** REPORTING REQUIREMENTS

- A. Mitigation and monitoring reporting must be conducted for the compensatory mitigation sites and submitted to the San Diego Water Board prior to December 1st of each year. The Discharger shall provide a report to the San Diego Water Board after the completion of baseline surveys of aquatic resources at the compensatory mitigation sites. The Discharger shall also provide annual reports for the compensatory mitigation sites during the management period for the first five years and until all long-term performance measures identified in the approved HMMP have been met to the satisfaction of the San Diego Water Board. The reports must (1) document conditions at the mitigation sites so that changes can be tracked and management issues identified and addressed and (2) include the following information:
  - 1. The following identification numbers in the header or subject line: Place ID No. 785677, Order No. R9-2013-0007;
  - 2. The names, qualifications, and affiliations of the persons contributing to the report;
  - 3. A status report on the construction of the Project;
  - 4. Tables presenting the raw data collected in the field as well as analyses of the physical and biological data, including at a minimum:
    - a. Topographic complexity characteristics at each mitigation site;
    - b. Upstream and downstream habitat and hydrologic connectivity; and
    - c. Width of native vegetation buffer around the entire mitigation site.
  - Qualitative and quantitative comparisons of current mitigation conditions with pre-construction conditions and previous mitigation monitoring results;
  - 6. Other items specified in the approved HMMP;

Foothill/Eastern Transportation Corridor Agency Tesoro (SR 241) Extension Revised Tentative Order No. R9-2013-0007

June 19, 2013

- 7. Results of general compensatory mitigation sites conditions, global positioning system (GPS) recordation of jurisdictional waters, and changes in hydrology. Any recommendations for habitat enhancement measures, changes in the monitoring program, or issues such as weed removal and erosion control;
- 8. An annual monitoring report, prepared by the easement holder, documenting compliance with the conservation easement. At the discretion of the Conservation Easement holder, the report may be prepared and submitted as a separate report or the information may be submitted to the San Diego Water Board in the Annual Compliance and Effectiveness Report prepared for the San Juan Creek Watershed/Western San Mateo Creek Watershed Special Area Management Plan and Southern Subregion Habitat Conservation Plan;
- 9. Photo documentation must be conducted in accordance with the State Water Resources Control Board Standard Operating Procedure 4.2.1.4.3 The Discharger must conduct photo documentation of the Project site, post construction BMPs, and mitigation areas prior to, during, and after Project construction. In addition, photo documentation must include Geographic Positioning System (GPS) coordinates for each of the photo points referenced. The report must include a compact disc that contains digital files of all the photos (*jpeg file type or similar*); and
- 10. Documentation that Project information has been uploaded to the California Wetlands Portal at <a href="http://www.californiawetlands.net/tracker/">http://www.californiawetlands.net/tracker/</a>.
- B. California Rapid Assessment Method. The California Rapid Assessment Method (CRAM) must be utilized at the impact and mitigation sites prior to impacts to establish pre-project baseline conditions. In addition, CRAM must be utilized at the mitigation sites at years 3 and 5 following completion of the mitigation site construction and continuing until success criteria have been met. The results of the CRAM assessment must be submitted each year with the Annual Monitoring Reports and data must be uploaded into eCRAM (http://www.cramwetlands.org).
- C. Geographic Information System Reporting. The Discharger must submit Geographic Information System (GIS) shape files of the impact and mitigation areas with the annual report. All impact and mitigation areas shape files must be polygons. Two GPS readings (points) must be taken on each line of the polygon and the polygon must have a minimum of 10 points. GIS metadata must also be

<sup>&</sup>lt;sup>3</sup> Available at

Jugango Amg Document No. 4 Item No. 9
Supporting Document No. 9

June 19, 2013

Foothill/Eastern Transportation Corridor Agency Tesoro (SR 241) Extension Revised Tentative Order No. R9-2013-0007

submitted.

- D. **Project Completion Report.** Within 30 days of Discharger's final acceptance of the completed Project by the design build contractor, the Discharger must submit a Project Completion Report to the San Diego Water Board containing the following information:
  - 1. The dates for initiation of Project construction and completion of Project construction:
  - 2. An evaluation, interpretation and tabulation of Project activities detailing the completion of construction and compliance with all requirements of this Order and all applicable mitigation measures contained in the Project's certified Final Environmental Impact Report for the South Orange County Transportation Infrastructure Improvement Project;
  - 3. As-built Project drawings no bigger than 11inches x 17inches; and
  - 4. Photos of the completed Project including post-construction BMPs.
- E. Compensatory Mitigation Completion Report. The Discharger must prepare and submit a report to the San Diego Water Board, within 30 days of completion of mitigation site preparation and planting, containing the following information:
  - 1. The as-built status of the mitigation sites;
  - 2. Mitigation site topography maps;
  - 3. Planting locations;
  - 4. Pre- and post-construction photos of the mitigation sites; and
  - 5. A survey report documenting the boundaries of mitigation sites.
- F. Receiving Water Monitoring Reporting. The Discharger shall submit the results of the receiving water monitoring in the Annual Monitoring Report, due prior to December 1<sup>st</sup> of each year. Receiving water monitoring reporting shall continue for at least five years following project construction completion. Five years after construction completion, the Discharger may request changes to or elimination of the receiving water monitoring reporting. Receiving water monitoring results must be submitted to the San Diego Water Board in electronic format. The Receiving Water Monitoring Reports shall contain the following information:

March 16, 2015 Item No. 9 Jugapporting Document No. 4 Item No. 9 Supporting Document No. 9

Foothill/Eastern Transportation Corridor Agency Tesoro (SR 241) Extension Revised Tentative Order No. R9-2013-0007 June 19, 2013

- a. Analysis. An evaluation, interpretation and tabulation of the water and bioassessment monitoring data including interpretations and conclusions as to whether applicable Receiving Water Limitations in this Order have been attained at each sample station. The analysis shall also include a discussion of water quality trends, the effects of the Project on receiving waters, and the effectiveness of Project BMPs.
- b. Sample Location Map. The locations, type, and number of samples shall be identified and shown on a site map.
- c. California Environmental Data Exchange Network. A statement certifying that the monitoring data and results have been uploaded into the California Environmental Data Exchange Network (CEDEN).
- Water Board any noncompliance which may endanger human health or the environment. Any information shall be provided orally within 24 hours from the time the Discharger becomes aware of the circumstances. A written submission shall also be provided within five (5) days of the time the Discharger becomes aware of the circumstances. The written submission shall contain a description of the incident and its cause, the period of the noncompliance including exact dates and times; and if the noncompliance has not been corrected, the anticipated time it is expected to continue, and steps taken or planned to reduce, eliminate, and prevent reoccurrence of the noncompliance. The San Diego Water Board may waive the above-required written report under this provision on a case by case basis if an oral report has been received within 24 hours.
- Hazardous Substance Discharge. Except for a discharge which is in compliance with this Order, any person who, without regard to intent or negligence, causes or permits any hazardous substance or sewage to be discharged in or on any waters of the State, shall as soon as (a) that person has knowledge of the discharge, (b) notification is possible, and (c) notification can be provided without substantially impeding cleanup or other emergency measures. immediately notify the County of Orange, Environmental Health Division in accordance with California Health and Safety Code section 5411.5 and the California Office of Emergency Services of the discharge in accordance with the spill reporting provision of the State toxic disaster contingency plan adopted pursuant to Government Code Title 2, Division 1, Chapter 7, Article 3.7 (commencing with section 8574.17), and immediately notify the State Water Board or the San Diego Water Board of the discharge. This provision does not require reporting of any discharge of less than a reportable quantity as provided for under subdivisions (f) and (g) of section 13271 of the Water Code unless the Discharger is in violation of a Basin Plan prohibition.
- H.l. Oil or Petroleum Product Discharge. Except for a discharge which is in compliance with this Order, any person who without regard to intent or negligence, causes or permits any oil or petroleum product to be discharged in or on any waters of the State, or discharged or deposited where it is, or probably

luggporting Document No. 4 tem No. 9

Supporting Document No. 9

June 19, 2013

Foothill/Eastern Transportation Corridor Agency Tesoro (SR 241) Extension Revised Tentative Order No. R9-2013-0007

will be, discharged in or on any waters of the State, shall, as soon as (a) such person has knowledge of the discharge, (b) notification is possible, and (c) notification can be provided without substantially impeding cleanup or other emergency measures, immediately notify the California Office of Emergency Services of the discharge in accordance with the spill reporting provision of the State oil spill contingency plan adopted pursuant to Government Code Title 2, Division 1, Chapter 7, Article 3.7 (commencing with section 8574.1). This requirement does not require reporting of any discharge of less than 42 gallons unless the discharge is also required to be reported pursuant to Clean Water Act section 311, or the discharge is in violation of a Basin Plan prohibition

- L.J. Report Submittal. The Discharger shall submit both one complete electronic copy (on compact disc or other appropriate media) and one complete paper copy of all reports required under this Order including notifications, technical reports, and monitoring reports. All correspondence and documents submitted to the San Diego Water Board must include the following identification numbers in the header or subject line: Place ID No. 785677, Order No. R9-2013-0007. The preferred electronic format for each report submission is PDF format that is text searchable.
- J.K. Signatory Requirements. All applications, reports, or information submitted to the San Diego Water Board must be signed and certified as follows:
  - 1. For a corporation, by a responsible corporate officer of at least the level of vice president; or
  - 2. For a partnership or sole proprietorship, by a general partner or proprietor, respectively; or
  - 3. For a municipality, or a State, federal, or other public agency, by either a principal executive officer or ranking elected official.
- K.L. Duly Authorized Representative. Applications, reports, or information submitted to the San Diego Water Board may be signed by a duly authorized representative of that person described in Reporting Requirement J above if:
  - 1. The authorization is made in writing by a person described above;
  - 2. The authorization specifies either an individual or position having responsibility for the overall operation of the regulated activity; and
  - 3. The written authorization is submitted to the San Diego Water Board.

If such authorization is no longer accurate because a different individual or position has responsibility for the overall operation of the Project, a new authorization satisfying the above requirements must be submitted to the San

March 16, 2015 Item No. 9 March 19, 2013 March 2013 March 16, 2015 Item No. 4

Supporting Document No. 9

Foothill/Eastern Transportation Corridor Agency Tesoro (SR 241) Extension Revised Tentative Order No. R9-2013-0007

June 19, 2013

Diego Water Board prior to or together with any reports, information, or applications, to be signed by an authorized representative.

L.M. Certification. All applications, reports, or information submitted to the San Diego Water Board must be signed and certified as follows:

"I certify under penalty of law that I have personally examined and am familiar with the information submitted in this document and all attachments and that, based on my inquiry of those individuals immediately responsible for obtaining the information, I believe that the information is true, accurate, and complete. I am aware that there are significant penalties for submitting false information, including the possibility of fine and imprisonment."

M.N. Submittal Address. Unless otherwise directed in writing by the San Diego Water Board, the Discharger must submit reports required under this Order, or other information required by the San Diego Water Board, to:

Executive Officer California Regional Water Quality Control Board, San Diego Region 9174 Sky Park Court, Suite 100 San Diego, California 92123

#### IX.X. PROVISIONS

- A. **Duty to Comply.** The Discharger must comply with all conditions of this Order. Any noncompliance with this Order constitutes a violation of the Water Code and is grounds for (a) enforcement action; (b) termination, revocation and reissuance, or modification of this Order; or (c) denial of a report of waste discharge in application for new or revised waste discharge requirements.
- B. **Duty to Comply.** The Discharger must, at all times, fully comply with the engineering plans, specifications and technical reports submitted to the San Diego Water Board) to support this Order and all subsequent submittals required under this Order and as described herein. The conditions within this Order shall supersede conflicting provisions within such plans, specifications, technical reports and other submittals required under this Order.
- C. Need to Halt or Reduce Activity Not a Defense. It shall not be a defense for a Discharger in an enforcement action that it would have been necessary to halt or reduce the permitted activity in order to maintain compliance with the conditions of this Order.
- D. Duty to Mitigate. The Discharger shall take all reasonable steps to minimize or prevent any discharge in violation of this Order that has a reasonable likelihood of adversely affecting human health or the environment, including such accelerated or additional monitoring as may be necessary to determine the

Justepporting Document No. 4 tem No. 9

Supporting Document No. 9

June 19, 2013

Foothill/Eastern Transportation Corridor Agency Tesoro (SR 241) Extension Revised Tentative Order No. R9-2013-0007

nature and impact of the noncompliance.

- E. **Property Rights.** This Order does not convey any property rights of any sort or any exclusive privileges. The issuance of this Order does not authorize any injury to persons or property or invasion of other private rights, or any infringement of State or local law or regulations
- F. Inspection and Entry. The Discharger must allow the San Diego Water Board or the State Water Resources Control Board, and/or their authorized representative(s) (including an authorized contractor acting as their representative), upon the presentation of credentials and other documents, as may be required by law, to:
  - 1. Enter upon the Discharger's premises, where a regulated facility or activity is located or conducted, or where records are kept under the conditions of this Order;
  - 2. Access and copy, at reasonable times, any of the Discharger's records that must be kept under the conditions of this Order;
  - 3. Inspect and photograph, at reasonable times, any of the Discharger's facilities, equipment (including monitoring and control equipment), practices or operations regulated or required under this Order; and
  - 4. Sample or monitor, at reasonable times, for the purposes of assuring compliance with this Order or as otherwise authorized by the Water Code, any substances or parameters at any location where a regulated facility or activity is located or conducted under the conditions of this Order.

The San Diego Water Board or the State Water Resources Control Board, and/or their authorized representative(s) (including an authorized contractor acting as their representative) will, to the extent feasible and appropriate, coordinate with the Discharger at least 24 hours prior to entry, unless the need for access is to address an emergency.

- G. Retention of Records. The Discharger shall retain records of all monitoring information, including all calibration and maintenance records, copies of all reports required by this Order, and records of all data used to complete the application for this Order. Records shall be maintained for a minimum of five years from the date of the sample, measurement, report, or application. Records may be maintained electronically. This period may be extended during the course of any unresolved litigation regarding this discharge or when requested by the San Diego Water Board.
- H. **Duty to Provide Information.** The Discharger shall furnish to the San Diego Water Board, within a reasonable time, any information which the San Diego

Justipporting Document No. 4 Item No. 9
Supporting Document No. 9

June 19, 2013

Foothill/Eastern Transportation Corridor Agency Tesoro (SR 241) Extension Revised Tentative Order No. R9-2013-0007

Water Board may request to determine whether cause exists for modifying, revoking and reissuing, or terminating this Order. The Discharger shall also furnish to the San Diego Water Board, upon request, copies of records required to be kept by this Order.

- l. **Duty to Provide Information.** When the Discharger becomes aware that it failed to submit any relevant facts in a Report of Waste Discharge or submitted incorrect information in a Report of Waste Discharge or in any report to the San Diego Water Board, it shall promptly submit such facts or information.
- J. **Reopener Provision.** This Order may be modified, revoked and reissued, or terminated for cause including, but not limited to, the following:
  - 1. Violation of any terms or conditions of this Order.
  - 2. Obtaining this Order by misrepresentation or failure to disclose fully all relevant facts.
  - 3. A change in any condition that requires either a temporary or permanent reduction or elimination of the authorized discharge.
  - 4. A change in the USACOE non-jurisdictional determination for the Project that requires the San Diego Water Board's consideration and action upon a CWA section 401 certification application for the Project pursuant to <u>California Code of Regulations</u>, title 23, 23 CCR sections 3830 -3869.
- K. **Reopener Provision.** The filing of a request by the Discharger for the modification, revocation, reissuance, or termination of this Order, or notification of planned changes or anticipated noncompliance does not stay any condition of this Order.
- L. **Reopener Provision.** The San Diego Water Board reserves the right to suspend, cancel, or modify and reissue this Order, after providing notice to the Discharger, if the San Diego Water Board determines that the Project fails to comply with any of the terms or requirements of this Order or if the or if the results of the Project have unintended impacts to water quality.
- M. Transfer of Responsibility. This Order is not transferable to any person except after notice to the San Diego Water Board. This notice must be in writing and received by the San Diego Water Board at least 30 days in advance of any proposed transfer. The notice must include a written agreement between the existing and new Discharger containing a specific date for the transfer of this Order's responsibility and coverage between the current Discharger and the new discharger. This agreement shall include an acknowledgement that the existing Discharger is liable for violations up to the transfer date and that the new discharger is liable from the transfer date on. The San Diego Water Board may

Jusepporthig Document No. 4 tem No. 9

Supporting Document No. 9

June 19, 2013

Foothill/Eastern Transportation Corridor Agency Tesoro (SR 241) Extension Revised Tentative Order No. R9-2013-0007

require modification or revocation and reissuance of this Order to change the name of the Discharger and incorporate such other requirements as may be necessary under the Water Code.

- N. Order Availability. A copy of this Order, the application, and supporting documentation must be available at the Project site during construction for review by site personnel and agencies. A copy of this Order must also be provided to the contractor and all subcontractors working at the Project site.
- O. **Enforcement Authority.** In the event of any violation or threatened violation of the conditions of this Order, the violation or threatened violation shall be subject to any remedies, penalties, process or sanctions as provided for under State law.
- P. Investigation of Violations. In response to a suspected violation of any condition of this Order, the San Diego Water Board may, pursuant to Water Code sections 13267 and 13383, require the holder of any permit or license subject to this Order to investigate, monitor, and report information on the violation. The only restriction is that the burden, including costs of preparing the reports, must bear a reasonable relationship to the need for and the benefits to be obtained from the reports.

#### X.XI. NOTIFICATIONS

- A. These requirements have not been officially reviewed by the United States Environmental Protection Agency and are not issued pursuant to CWA section 402.
- B. The provisions of this Order are severable, and if any provision of this Order, or the application of any provision of this Order to any circumstance, is held invalid, the application of such provision to other circumstances, and the remainder of this Order, shall not be affected thereby.
- C. This Order becomes effective on the date of adoption by the San Diego Water Board.

March 16, 2015
Item No. 9
Juge 19, 2013
Document No. 4
Item No. 9
Supporting Document No. 9
June 19, 2013

F/ETCA Tesoro Extension (SR 241) Project Order No. R9-2013-0007

## ATTACHMENT B INFORMATION SHEET

#### **Table of Contents**

1.0	Applicant2
2.0	Project Description 2
3.0	Regulatory Background 33
4.0	California Environmental Quality Act55
5.0	Water Quality Standards and Prohibitions66
6.0	Basis for Waste Discharge Requirements
7.0	Mitigation Measures
8.0	Runoff Management Plan (RMP)
9.0	Monitoring and Reporting Requirements
10.0	Public Participation
11.0	Information and Copying
12.0	Submission of Written Comments
13.0	Public Hearing
14.0	Additional Information
15.0	WDR Petitions <u>18</u> 18
16.0	Documents Used in Preparation of the Information Sheet and Order $\underline{18}18$
170	Interested Parties 1010

March 16, 2015
Item No. 9
June 19 2013
Document No. 4
Item No. 9
Supporting Document No. 9

June 19, 2013

F/ETCA Tesoro Extension (SR 241) Project Order No. R9-2013-0007

#### 1.0 Applicant

Foothill/Eastern Transportation Corridor Agency (Hereinafter Discharger) 125 Pacifica #120 Irvine, CA 92618

District Contact: Valerie McFall (949) 754-3475 vmcfall@thetollroads.com

#### 2.0 Project Description

The Project is an approximate 5.5 mile long extension of the existing State Route (SR) 241 from its current terminus at Oso Parkway to the future Cow Camp Road immediately north of SR-74 in Orange County. The Project is located within the Cañada Gobernadora and San Clemente US Geological Survey 7.5-minute quadrangle maps.

The purpose of the Project is to provide a transportation facility that will reduce existing and forecasted deficiencies and congestion on the I-5 freeway and the arterial network in southern Orange County. The Project will serve both local (existing and future) and intra- and inter-regional trips.

The Project includes four general-purpose travel lanes, two in each direction. The center median from Oso Parkway to the Cow Camp Road will be revegetated with a native seed mix and will include drainage improvements, similar to the median along the existing SR-241. The median offers future opportunities for bus rapid transit, light rail, or additional lanes as traffic conditions warrant.

Cow Camp Road will be constructed by Rancho Mission Viejo and the County of Orange prior to, or concurrent with, the construction of the Tesoro Extension Project. An interchange at "G" Street and SR-241 will be constructed 0.6 mile north of Cow Camp Road (See Project Site Maps, Attachment A).

The footprint for the Tesoro Extension Project includes areas for grading, remedial grading, and construction disturbance areas. In addition to the paved road and associated bridges and interchanges, the construction area includes access roads, materials storage areas, areas for utility relocations, and areas for the construction of Best Management Practices (BMPs). The Project adds approximately 100 acres of impervious surface.

June 19, 2013

F/ETCA
Tesoro Extension (SR 241) Project
Order No. R9-2013-0007

The Project will discharge waste (fill) in a total of 0.64 acre of waters of the State, including 0.40 acre (5,297 linear feet) of permanent impacts and 0.24 acres (1,819 linear feet) of temporary impacts to jurisdictional waters in the Mission Viejo Hydrologic Area (901.20) in the San Juan Hydrologic Unit (901.00), as summarized in Table 1.

By letter dated November 5, 2012, the United States Army Corps of Engineers (USACE) determined that the Project activities will not occur within waters of the United States and therefore the Project is not subject to USACE jurisdiction under Section 404 of the Clean Water Act (CWA) and a Section 404 permit is not required for the Project. The 0.64 acre of wetland and non-wetland waters was determined by the USACE to be isolated waters outside of federal jurisdiction. These isolated waters remain non-federal waters of the State, and discharges to these waters are thereby regulated pursuant to California Water Code Section 13260, et. seq.

Table 1: Jurisdictional Impact Summary

	Permane	Permanent Impact		Temporary Impact	
Jurisdiction Type	Area (acres)	Length (LF)	Area (acres)	Length (LF)	
Surface Waters of the State (non-wetland; ephemeral)	0.20	5,297	0.15	1,819	
Waters of the State (wetland)	0.20	NA	0.09	NA	
Total	0.40	5,297	0.24	1,819	

#### 3.0 Regulatory Background

Section 13260(a) of the California Water Code (Water Code) requires that any person discharging waste or proposing to discharge waste within any region, other than to a community sewer system, which could affect the quality of the waters of the State, file a Report of Waste Discharge (ROWD). The discharge of dredged or fill material constitutes a discharge of waste that could affect the quality of waters of the State. Water Code section 13263(a) requires that Waste Discharge Requirements (WDRs) be prescribed as to the nature of any proposed discharge, existing discharge, or material change in an existing discharge. Such WDRs must implement any relevant water quality control plans, taking into consideration beneficial uses to be protected, the water quality objectives reasonably required for those purposes, other waste discharges, the need to prevent nuisance, and the provisions of Water Code section 13241.

Construction activities associated with the proposed discharges of fill threaten beneficial uses on-site and downstream. The Discharger will file a Notice of

March 16, 2015
Item No. 9
June 19, 2013
Document No. 4
Item No. 9
Supporting Document No. 9

June 19, 2013

F/ETCA Tesoro Extension (SR 241) Project Order No. R9-2013-0007

Intent to the State Water Resources Control Board (State Board) for coverage under State Board Order No. 2009-0009-DWQ, National Pollutant Discharge Elimination System (NPDES) General Permit, For Storm Water Discharges Of Associated With Construction And Land Disturbance Activities (Order No. 2009-0009-DWQ). The San Diego Water Board may conduct inspections to verify compliance with Order No. 2009-0009-DWQ, including, but not limited to, implementation of a storm water pollution prevention plan.

Since all federal waters can also be considered waters of the State, the State of California largely relies on Section 401 of the federal Clean Water Act (CWA) (33 U.S.C. § 1341) to regulate discharges of dredged or fill material to waters of the State. That section requires an applicant to obtain "water quality certification" from California that the project will comply with State water quality standards before certain federal licenses or permits may be issued. Each water quality certification includes a condition of coverage with State Water Resources Control Board's General Order No. 2003-0017-DWQ, Statewide General Waste Discharge Requirements for Dredge and Fill Discharges that have Received State Water Quality Certification.

In light of recent U.S. Supreme Court rulings, isolated waters, or waters lacking a significant nexus to a traditionally navigable waterbody, are no longer considered waters of the U.S. (i.e. federal waters), and therefore no longer require certification pursuant to Section 401 of the CWA. In order to comply with the State's "No Net Loss" Policy for wetlands (Executive Order W-59-93), discharges of waste to these nonfederal, State wetlands are being regulated pursuant to California Water Code Section 13260.

On November 5, 2012, the USACE determined the Project property contained no waters of the U.S. On August 10, 2012, the Discharger submitted a ROWD, along with required fees in accordance with the State Water Board's Dredge and Fill Fee Calculator, for discharges of fill associated with the Project to the California Regional Water Quality Control Board, San Diego Region (San Diego Water Board). Pursuant to fee schedules currently set in CCR Title 23, no annual fees are required, and a threat to water quality (TTWQ) and complexity (CPLX) rating is not applicable for the site. By letter dated November 14, 2012, the San Diego Water Board informed the Discharger that the application was complete.

Order No. R9-2013-0007 serves as individual waste discharge requirements for discharges of fill to non-federal waters of the State.

March 16, 2015
Item No. 9
Juga 19, 2013
Document No. 4
Item No. 9
Supporting Document No. 9
June 19, 2013

F/ETCA
Tesoro Extension (SR 241) Project
Order No. R9-2013-0007

#### 4.0 California Environmental Quality Act

Before the San Diego Water Board can issue WDRs, the project must have a final, valid environmental document meeting the criteria of the California Environmental Quality Act (CEQA). The CEQA document must fully disclose the potential significant adverse impacts of the project and identify measures to avoid, minimize, rectify, reduce or compensate for the impacts identified, including a monitoring and reporting program to ensure compliance with the proposed mitigation measures.

The Discharger is the <u>Lead aAgency</u> under the California Environmental Quality Act (Public Resources Code section 21000, et seq., (CEQA)). <u>The San Diego Water Board is a responsible agency (CEQA Guidelines section 15096)</u>. <u>Before the San Diego Water Board can issue WDRs, a project must have a final, valid environmental document meeting the criteria of the California Environmental Quality Act (CEQA) (See section II.N of the Order for a more complete discussion of CEQA, the San Diego Water Board's role under CEQA, and its findings).</u>

The Discharger certified a Final Environmental Impact Report (EIR) for the South Orange County Transportation Improvement Project, and filed a Notice of Determination (SCH # 2001061046) on February 23, 2006, under CEQA Guidelines Title 14, California Code of Regulations. The Discharger determined the Project, without mitigation, will have a significant effect on the environment. Therefore, the Final EIR incorporates mitigation measures that mitigate many of the Project's effects on the environment to less than significant. For those impacts the Discharger determined to be unavoidable impacts, the Discharger adopted a Statement of Overriding Considerations finding that the benefits of the project outweighed the impacts.

As a responsible agency under CEQA, The San Diego Water Board has reviewed the lead agency's Discharger's Final Supplemental EIR, Findings. and Statement of Overriding Considerations, and Addendum F/ETCA prepared for the Tesoro Extension. None of the significant unavoidable environmental impacts triggering the lead agency's adoption of the Statement of Overriding Considerations are within the areas of responsibility of the San Diego Water Board. The San Diego Water Board also concludes that without mitigation, the Project as proposed may have a significant effect on resources within the San Diego Water Board's purview.on the environment. The San Diego Water Board finds that with This Order requires implementation of the mitigation measures required by this Order, that will reduce effects on the environment that are within the San Diego Water Board's jurisdiction responsibility will be avoided or lessened to less than significant (CEQA Guidelines section 15091 subd. (a)(1)). Pursuant to CEQA Guidelines section 15097, The Order requires the Discharger to comply with monitoring and reporting programs that will ensure that the mitigation measures are implemented and the requirements of this Order are met.

F/ETCA Tesoro Extension (SR 241) Project Order No. R9-2013-0007

#### 5.0 Water Quality Standards and Prohibitions

Section 303 of the federal Clean Water Act (33 U.S.C. §1313) defines the term water quality standards as the uses of the surface waters, the water quality criteria which are applied to protect those uses, and an antidegradation policy<sup>1</sup>. A water quality standard defines the water quality goals for a water body by designating the use or uses to be made of the water body, by setting criteria to protect the uses, and by protecting water quality through non-degradation provisions. Under the Porter-Cologne Water Quality Control Act (California Water Code, Division 7, Chapter 2 §13050), these concepts are defined separately as beneficial uses and water quality objectives. Beneficial uses and water quality objectives are required to be established for all waters of the State, both surface and ground waters.

The Project will affect Cañada Gobernadora Creek, Cañada Chiquita Creek and associated tributaries in the Mission Viejo Hydrologic Area (901.20) in the San Juan Hydrologic Unit (901.00). Individual hydrological subareas (HSA) defined in the Mission Viejo hydrologic area include Oso; Upper Trabuco; Middle Trabuco; Gobernadora; Upper San Juan; Middle San Juan; Lower San Juan; and Ortega.

The Cañada Gobernadora Creek sub-basin originates in the community of Coto de Caza and drains southerly into San Juan Creek. The northern portion of the sub-basin consists of the Coto de Caza residential community and the southern portion has undergone ranching operations. The 11.10-square mile Cañada Gobernadora sub-basin is an elongated valley that is aligned north to south. This sub-basin is predominantly underlain by sands and silts and has the potential to generate relatively high amounts of sediment where the surface is disturbed and channelized.

The Cañada Chiquita sub-basin has a catchment of 9.24 square miles and is aligned north to south. Below the "narrows" in middle Chiquita Canyon, soils are predominantly sands, silts, and clays. Above the narrows, the soils contain slightly more gravels and cobbles. The sandy substrates mean that the main creek is prone to incision under altered hydrologic regimes. Several active headcuts are present in Cañada Chiquita Creek, and the channel is presently incising in several locations. The Chiquita sub-basin produces substantially less sediment than Gobernadora Canyon. Cañada Chiquita Creek rises at an elevation of about 1,000 feet, near the Plano Trabuco, and flows southwest for 1

<sup>&</sup>lt;sup>1</sup> Pursuant to the federal Clean Water Act, water quality standards are composed of three parts: (1) designated uses, e.g., protection of fish and wildlife, recreation and drinking water supply (40 C.F.R. 131.10); (2) numeric or narrative water quality criteria to protect those uses (40 C.F.R. 131.11); and (3) an antidegradation policy (40 C.F.R. 131.12).

March 16, 2015
Item No. 9
June 19, 2013
Item No. 4
Item No. 9
Supporting Document No. 9
June 19, 2013

F/ETCA Tesoro Extension (SR 241) Project Order No. R9-2013-0007

mile, then due south for about 6 miles to the confluence with San Juan Creek about 1 mile west of Cañada Gobernadora Creek.

The Water Quality Control Plan for the San Diego Basin (9) (Basin Plan), adopted on September 8, 1994 as amended, designates existing and potential beneficial uses for surface and ground waters within the San Diego region. Beneficial uses within the project area are summarized in Table 2 below.

Table 2. Beneficial Uses of the Project Site Surface and Ground Waters

Beneficial Use	Description		
Municipal and	Uses of water for community, military, or individual water supply systems,		
Domestic Supply (MUN)	including, but not limited to, drinking water supply.		
Agricultural Supply (AGR)	Uses of water for farming, horticulture, or ranching, including, but not limited to, irrigation, stock watering, or support of vegetation for range grazing.		
Industrial Service Supply (IND)	Uses of water for industrial activities that do not depend primarily on water quality, including, but not limited to, mining, cooling water supply, hydraulic conveyance, gravel washing, fire protection, and oil well repressurization.		
Contact Water Recreation (REC1)	Uses of water for recreational activities involving body contact with water where ingestion of water is reasonably possible. These uses include, but are not limited to, swimming, wading, water-skiing, skin and scuba diving, surfing, whitewater activities, fishing, and uses of natural hot springs.		
Non-contact Water Recreation (REC2)	Uses of water for recreational activities involving proximity to water, but not normally involving contact with water where water ingestion is reasonably possible. These uses include, but are not limited to, picnicking, sunbathing, hiking, beachcombing, camping, boating, tide pool and marine life study, hunting, sightseeing, or aesthetic enjoyment in conjunction with the above activities.		
Warm Freshwater Habitat (WARM)	Uses of water that support warm water ecosystems including, but not limited to, preservation or enhancement of aquatic habitats, vegetation, fish, or wildlife, including invertebrates.		
Cold Freshwater Habitat (COLD)	Uses of water that support cold water ecosystems, including, but not limited to, preservation or enhancement of aquatic habitats, vegetation, fish, or wildlife, including invertebrates.		
Wildlife Habitat (WILD)	Uses of waters that support wildlife habitats, including, but not limited to, the preservation and enhancement of vegetation and prey species used by wildlife, such as waterfowl.		

June 19, 2013

F/ETCA Tesoro Extension (SR 241) Project Order No. R9-2013-0007

The Basin Plan establishes Water Quality Objectives for surface waters within the Mission Viejo Hydrologic Area (901.20) as shown in Table 3 below.

Table 3. Water Quality Objectives for Surface Waters in the Mission Viejo Hydrologic Area

Constituent	Concentration
Total Dissolved Solids	500
Chloride	250
Sulfate	250
Percent Sodium	60
Nitrogen and Phosphorus	b
Iron	0.3
Manganese	0.05
Methylene Blue-Activated Substances	0.5
Boron	0.75
Turbidity (NTU)	20
Color Units	20
Fluoride	1

- All units are mg/L unless otherwise noted.
- b. Concentrations of nitrogen and phosphorus, by themselves or in combination with other nutrients, shall be maintained at levels below those which stimulate algae and emergent plant growth. Threshold total Phosphorus (P) concentrations shall not exceed 0.05 mg/l in any stream at the point where it enters any standing body of water, or 0.025 mg/l in any standing body of water. A desired goal in order to prevent plant nuisances in streams and other flowing waters appears to be 0.1 mg/l total P. These values are not to be exceeded more than 10% of the time unless studies of the specific body in question clearly show that water quality objective changes are permissible and changes are approved by the San Diego Water. Analogous threshold values have not been set for nitrogen compounds; however, natural ratios of nitrogen to phosphorus are to be determined by surveillance and monitoring and upheld. If data are lacking, a ratio of N:P =10:1 shall be used.

June 19, 2013

F/ETCA
Tesoro Extension (SR 241) Project
Order No. R9-2013-0007

The Basin Plan establishes Water Quality Objectives for ground waters within the Mission Viejo Hydrologic Area (901.20) as shown in Table 4 below.

Table 4. Water Quality Objectives for Ground Waters in the Mission Viejo Hydrologic Area

Mission Viejo Hydrologic Area								
		Concentration (mg/L or as noted)						
Constituent	Oso	Upper Trabuco	Middle Trabuco	Gobernadora	Upper San Juan	Middle San Juan	Lower San Juan	Ortega
Total	120	500	750	1200	500	750	1200	1100
Dissolved Solids	0	Anni manakan m						
Chloride	400	250	375	400	250	375	400	375
Sulfate	500	250	375	500	250	375	500	450
Percent Sodium	60	60	60	60	60	60	60	60
NO <sub>3</sub>	45	45	45	45	45	45	45	45
Iron	0.3	0.3	0.3	0.3	0.3	0.3	0.3	0.3
Manganese	0.05	0.05	0.05	0.05	0.05	0.05	0.05	0.05
Methylene Blue- Activated Substances	0.5	0.5	0.5	0.5	0.5	0.5	0.5	0.5
Boron	0.75	0.75						
Turbidity (NTU)	5	5	5	5	5	5	5	5
Color Units	15	15	15	15	15	15	15	15
Fluoride	1	1	1	1	1	1	1	1

The Basin Plan establishes the following Waste Discharge Prohibitions pursuant to California Water Code §13243:

- Prohibition No. 1. The discharge of waste to waters of the state in a manner causing, or threatening to cause a condition of pollution, contamination, or nuisance as defined in California Water Code §13050, is prohibited.
- Prohibition No. 2. The discharge of waste to land, except as authorized by waste discharge requirements or the terms described in California Water Code §13264 is prohibited.
- Prohibition No. 3. The discharge of pollutants or dredged or fill material to waters of the United States except as authorized by an NPDES permit or a dredged or fill material permit (subject to the exemption described in California Water Code §13376) is prohibited.

March 16, 2015 Item No. 9 Jนราชาวิธีกาส์ครู้3Document No. 4 Item No. 9 Supporting Document No. 9 June 19, 2013

F/ETCA Tesoro Extension (SR 241) Project Order No. R9-2013-0007

- Prohibition No. 7. The dumping, deposition, or discharge of waste directly into waters of the state, or adjacent to such waters in any manner which may permit it's being transported into the waters, is prohibited unless authorized by the San Diego Water Board.
- Prohibition No. 14. The discharge of sand, silt, clay, or other earthen materials from any activity, including land grading and construction, in quantities which cause deleterious bottom deposits, turbidity or discoloration in waters of the state or which unreasonably affect, or threaten to affect, beneficial uses of such waters is prohibited.

#### 6.0 Basis for Waste Discharge Requirements

Order No. R9-2013-0007 establishes requirements for the discharge of wastes pursuant to Division 7 of the California Water Code and Article 4, Title 23 of the California Water Code, and establishes mitigation and monitoring provisions based on best professional judgment. The Basin Plan states "certification is dependent upon the assurances that the project will not reduce water quality below applicable standards as defined in the Clean Water Act (i.e., the water quality objectives established and the beneficial uses which have been designated for the surface waters.)" The waste discharge requirements, reporting requirements, and standard provisions in Order No. R9-2013-0007 are established in accordance with Division 7 of the California Water Code. The discharge of fill as regulated by Order No. R9-2013-0007 will not reduce water quality below applicable standards.

#### 7.0 Mitigation Measures

Compensatory mitigation for permanent impacts to wetland and non-wetland waters is proposed within Chiquita Canyon. Attachment C shows the general location of the two proposed mitigation areas, Mitigation Area A and Mitigation Area B. The total mitigation acreage, including San Diego Water Board and California Department of Fish and Wildlife (CDFW) jurisdictional areas, includes establishment and restoration/enhancement (21.27 acres) and upland watershed buffer restoration (13.55 acres) and comprises a total of 34.82 acres. The following sections describe existing conditions and the type of mitigation that is proposed for each area.

#### Mitigation Area A

Mitigation Area A is a 15.96-acre area adjacent to Tesoro High School; located along Chiquita Creek and one of its tributaries (refer to Attachment C). Mitigation Area A is also downstream of the Conservation Area. The establishment/restoration in Mitigation Area A will include the following:

March 16, 2015

June 19, 2013
Item No. 9
Item No. 4
Supporting Document No. 9
Supporting Document No. 9
June 19, 2013

F/ETCA Tesoro Extension (SR 241) Project Order No. R9-2013-0007

- Restoration of 2.73 acres of southern willow scrub
- Restoration of 0.45 acre of existing channel
- Establishment of 2.36 acres of southern willow scrub
- Establishment of 4.79 acres of mulefat scrub
- Establishment and restoration of 5.63 acres of wet meadow

The soils in Mitigation Area A are suitable for the proposed wetland and riparian establishment, restoration, and enhancement. Soils within Upper Chiquita Canyon along the creek have been mapped as Chino silty clay loam in the *Soil Survey of Orange and Western Part of Riverside Counties, California*. Clay soils have high water holding capacity, which allows for the slow release of moisture, increasing the duration in which water becomes available to plants. The presence of wet meadow habitat along this creek is driven by the soil characteristics and will allow for this type of habitat to be established under the restored hydrologic regime.

#### Mitigation Area B

Mitigation Area B is an 18.86-acre area within the approximately 1,158-acre Upper Chiquita Canyon Conservation Area (Conservation Area), the headwaters of Chiquita Creek.

The Discharger holds the conservation easement on this land, and they have managed the land for the past 15 years. The Conservation Area, no longer grazed, is a 1,158-acre site composed of north-south orientated, narrow to broad valleys between rolling hills. Elevations of the site range between 670 to 1,217 feet above sea level. The Conservation Area currently supports two main plant communities, annual grasslands and coastal sage scrub, with small areas of oak woodland, and remnant perennial grasslands. Additionally, some areas are ecotones that transition from annual grasslands to coastal sage scrub. Cattle grazing has occurred for more than 80 years in the low valleys of the Conservation Area. Within these areas, non-wetland ephemeral drainages have been disturbed and in some cases lost completely. Mitigation Area B is located in the southern end of the Conservation Area (refer to Attachment C). In the upper section of the mitigation area, an old ranch berm exists that blocks the ephemeral drainage course from the northern end of the main valley of the Conservation Area. The entire proposed mitigation area is currently annual grassland.

Establishment and restoration actions for Mitigation Area B are:

- Establishment of 0.14 acre of southern sycamore woodland
- Restoration of 4.70 acres of riparian oak/elderberry restoration
- Restoration of 13.55 acres of native grassland restoration (upland buffer)

March 16, 2015
Item No. 9
June 19, 2013
Item No. 4
Item No. 9
Supporting Document No. 9
June 19, 2013

F/ETCA Tesoro Extension (SR 241) Project Order No. R9-2013-0007

- Establishment of 4,873 linear feet (0.22 acre) of ephemeral drainage
- Restoration of 5,456 linear feet (0.25 acre) of ephemeral drainages

The soils within Mitigation Area B are mainly Botella Clay Loam, with some areas of Capistrano Sandy Loam that currently support annual grasslands, but are typically soils that support native perennial grassland vegetation and oak/elderberry habitat. The presence of these soils and water holding characteristics will allow for these types of habitats to be established and restored under the restored hydrologic regime.

Mitigation activities are expected to be successful based on the location, soil type, expected hydrology, and the use of plant species that occur on-site and are known to perform well in habitat restoration programs.

Mitigation will be conducted as outlined in the *Habitat Mitigation and Monitoring Plan for the Tesoro Extension Project,* prepared by NewFields, October, 2012 and any subsequent versions reviewed and approved by the San Diego Water Board).

Long term maintenance beyond the minimum five-year mitigation monitoring program must be provided. The Discharger shall be responsible for managing the mitigation site in perpetuity to ensure the long-term sustainability of the resource. Long-term management shall include, but is not limited to; adaptive management, long-term financing mechanisms, and a conservation easement.

For the reasons above, it is anticipated that the proposed mitigation will adequately compensate for impacts to waters of the state associated with the discharge of fill material.

June 19, 2013

F/ETCA Tesoro Extension (SR 241) Project Order No. R9-2013-0007

Table 5, *Impact and Compensatory Mitigation Summary*, provides a summary of the jurisdictional impacts and conceptual mitigation approach.

**Table 5. Impact and Compensatory Mitigation Summary** 

Jurisdiction   Permanent		Mitigation Proposed (Establishment, Restoration, and Enhancement)		Water Board	
Туре	Area (acres)	Length (LF)	Site A	Site B	Mitigation Ratio
waters of the state (non-wetland; ephemeral)	0.20	5,297		Establishment: 0.22 acre (4860 LF) of ephemeral, non-wetland drainage area     Restoration: 0.25 acre (5,456 LF) of existing ephemeral, non-wetland drainage area.     Restoration: 4.70 acres of mixed live oak/elderberry habitat     Establishment: 0.14 acre southern sycamore riparian     Restoration: 13.55 acres perennial grassland upland buffer	2.4:1 (ac) 1.9:1 (LF)
waters of the state (wetland)	0.20	NA	Establishment: 5.63 acres establishment and enhancement of wet meadow (minimum 4.84 acres of wetland establishment)     Establishment: 2.36 acres- establishment of southern willow woodland     Establishment: 4.79 acres – establishment of mulefat scrub     Enhancement: 0.45 acre – enhancement of existing channel     Enhancement: 2.73 acres - enhancement of existing southern willow woodland	apiano bullet	15:1
Total			11.93-acres wetland	0.47-acre ephemeral drainage, 10,316 LF	

March 16, 2015

Item No. 9

June 19, 2013
Item No. 4

Supporting Document No. 9

June 19, 2013

F/ETCA
Tesoro Extension (SR 241) Project
Order No. R9-2013-0007

#### 8.0 Runoff Management Plan (RMP)

The post-construction Best Management Practices (BMPs) for the Project are detailed in *Runoff Management Plan, 241 Tesoro Extension Project* prepared by Saddleback Constructors for the Discharger, February 14, 2012. All onsite highway runoff for SR-241 from the area north of San Juan Creek to Oso Parkway will be conveyed to treatment BMPs via storm drain systems equipped with:

- Grated catch basins that minimize trash and debris entering the network.
- A pipeline network that conveys the runoff flows to treatment BMPs with a mainline that runs longitudinally along the highway, and
- Flow splitters that route water quality flows to the BMPs and allow peak flows to continue on their original flow path.

There are 44 proposed onsite drainage systems for this section of the project, and each will convey flow to treatment BMPs which include; 5 Austin Sand Filters (ASF), 5 Biofiltration Swales (BSW), and 3 Detention Basins (EDB). Treatment BMP locations are shown in Attachment E. The BMP exhibits in Attachment E show the preliminary onsite drainage network locations.

Through this Order (Order No. R9-2013-0007), the Project is conditioned to mitigate (infiltrate, filter, and/or treat), prior to discharging to receiving waters, the volume of runoff produced by all storms up to and including the 24-hour, 85th percentile storm event for volume-based BMPs and/or the 1 hour, 85th percentile multiplied by a factor of two for flow-based BMPs, as determined from the local historical rainfall record. The Project must also conform to the Caltrans Project Planning and Design Guide (PPDG), California Department of Transportation, 2010, the draft Model Water Quality Management Plan (Model WQMP) for South Orange County, dated December 16, 2011, and the draft South Orange County Hydromodification Plan (HMP), dated December 11, 2011.

#### 9.0 Monitoring and Reporting Requirements

Requirements for monitoring and reporting for the Tesoro Extension (SR 241) mitigation project are found in Order No. R9-2013-0007. Monitoring results will be uploaded by the Discharger to California Wetland Portal (<a href="http://www.californiawetlands.net/tracker/">http://www.californiawetlands.net/tracker/</a>) for public review.

#### 10.0 Public Participation

The public was notified by a San Diego Water Board internet website posting on August 24, 2012 that a report of waste discharge application for WDRs for the Project was submitted.

March 16, 2015
Item No. 9
June 19, 2013
Item No. 4
Item No. 9
Supporting Document No. 9
June 19, 2013

F/ETCA Tesoro Extension (SR 241) Project Order No. R9-2013-0007

As a step in the WDR adoption process, the San Diego Water Board developed Tentative Order No. R9-2013-0007, a draft version of the Order. The San Diego Water Board has taken the following steps to encourage public participation in the San Diego Water Board's proceedings to consider adoption of the Tentative Order.

#### **Notification of Interested Parties**

The San Diego Water Board notified the Discharger and interested agencies and persons of its intent to prescribe waste discharge requirements for the discharge and provided them with an opportunity to submit their written comments and recommendations. Notification was provided through the <u>issuance of notices to interested persons</u>, <u>posting of documents</u>, <u>and notices on the San Diego Water Board website and the <u>circulation of the San Diego Water Board Meeting agenda to interested personspublication</u>.</u>

The Tentative Order No. R9-2013-0007 and subsequent revisions of the Tentative Order wereas posted on the San Diego Water Board's website for public review and comment on January 17, 2013, February 12, 2013, and May 30, 2013.

#### 11.0 Information and Copying

The Report of Waste Discharge (ROWD), related documents, the tentative Order including discharge specifications and special provisions, comments received, and other information are on file and may be inspected at the address below at any time between 8:00 a.m. and 5:00 p.m., Monday through Friday. Copying of documents may be arranged through the San Diego Water Board by calling 858-467-2952.

#### 12.0 Submission of Written Comments

Interested persons wishing to submit written comments on the <u>Revised</u> Tentative Order must submit them so that they are received no later than 5:00 p.m. on <u>February 18June 7</u>, 2013. Comments should be submitted either in person during business hours or by mail to:

David W. Gibson, Executive Officer
Attn: Darren Bradford
Place ID No. 785677
California Regional Water Quality Control Board, San Diego Region
9174 Sky Park Court, Suite 100
San Diego, CA 92123

March 16, 2015 Item No. 9 Juga ปรุงาศิกษ์ Document No. 4 Item No. 9 Supporting Document No. 9 June 19, 2013

F/ETCA
Tesoro Extension (SR 241) Project
Order No. R9-2013-0007

The limitation on written comments the San Diego Water Board will accept is briefly described below. The early submission of written comments on the Revised Tentative Order is encouraged. Electronic written comments are acceptable and should be submitted via e-mail to the attention of Darren Bradford at rb9 tesoro@waterboards.ca.govdbradford@waterboards.ca.gov.

Please indicate in the subject line of all written comments "Comment – Revised Tentative Order No. R9-2013-0007, Place ID: 785677." If the submitted written comments exceed five pages in length or contain foldouts, color graphics, or maps, 15 hard copies must be submitted for distribution to the San Diego Water Board members and staff.

The submission of written comments is the opportunity for interested persons to raise and comment on issues pertaining to the terms and conditions of the Tentative Order. Consistent with State Water Resources Control Board regulations that apply to this proceeding, written comments received after the close of the comment period will not be accepted and will not be incorporated into the administrative record if doing so would prejudice any party. Written comments received by the close of the comment period will be provided to the San Diego Water Board members for their review in advance of a public hearing to consider adoption of the Tentative Order. All timely written comments will also be posted as they are received on the San Diego Water Board website.

In response to a request for an extension of the public comment period by Shute, Mihaly & Weinberger LLP on behalf of Save San Onofre Coalition, the deadline for submission of comments on the Tentative Order was extended from February 18, 2013 to February 25, 2013. The San Diego Water Board ultimately extended the deadline for written comments until March 1, 2013. As discussed at the March 13, 2013 hearing, for the June 19, 2013 continuance of the hearing, written comments will be accepted on two issues only: 1) revisions to the Tentative Order made after the March 13, 2013 hearing; and 2) comments related to CEQA.

#### 13.0 Public Hearing

<u>Revised</u> Tentative Order No. R9-2013-0007 will be considered by the San Diego Water Board for adoption in a public hearing during its regular Board meeting as follows:

Date: March 13June 19, 2013

Time: 9:00 a.m.

Location: Regional Water Quality Control Board

San Diego Water Board Meeting Room

9174 Sky Park Court, Suite 100

San Diego, CA 92123

March 16, 2015 Item No. 9 Jugepporting Document No. 4 Item No. 9 Supporting Document No. 9 June 19, 2013

F/ETCA
Tesoro Extension (SR 241) Project
Order No. R9-2013-0007

Please note: the San Diego Water Board will not consider this item before 1:00 p.m. On January 17, 2013 May 30, 2013, a public hearing notice and copies of the Tentative Order were emailed to all known interested persons and posted on the San Diego Water Board's website. Interested persons are invited to attend the public hearing. Participants in the public hearing will have an opportunity to address the San Diego Water Board members at the hearing subject to reasonable limitations prior to the Board taking action on the Tentative Order.

Please be aware that dates and venues may change. The San Diego Water Board Web address is

http://www.waterboards.ca.gov/sandiego/board\_info/agendas/ where you can access the current agenda for changes in dates and locations.

#### Information and Copying

The Report of Waste Discharge (ROWD), related documents, the tentative Order including discharge specifications and special provisions, comments received, and other information are on file and may be inspected at the address below at any time between 8:00 a.m. and 5:00 p.m., Monday through Friday. Copying of documents may be arranged through the San Diego Water Board by calling 858-467-2952.

#### **Register of Interested Persons**

Any person interested in being placed on the mailing list for information regarding Order No. R9-2013-0007 should contact Darren Bradford (see contact information below), reference the project, and provide a name, address, phone number, and email address.

#### 14.0 Additional Information

For additional information, interested persons may write to the following address or contact Darren Bradford of the San Diego Water Board staff at 858-637-7137 or via email at DBradford@waterboards.ca.gov.

Attn: Darren Bradford California Regional Water Quality Control Board San Diego Region 9174 Sky Park Court, Suite 100 San Diego, CA 92123

March 16, 2015 Item No. 9 Jugepport Mot 3 Item No. 9 Supporting Document No. 9

June 19, 2013

F/ETCA
Tesoro Extension (SR 241) Project
Order No. R9-2013-0007

#### 15.0 WDR Petitions

A person may petition the State Board to review the decision of the San Diego Water Board regarding the final Order in accordance with California Water Code Section 133320. A petition must be made within 30 days of the San Diego Water Board taking an action.

## 16.0 Documents Used in Preparation of the Information Sheet and Order

The following documents were used in the preparation of this Information Sheet and Order No. R9-2013-0007:

- a. Application/Report of Waste Discharge submitted on August 10, 2012 with 13 attachments.
- b. Supplemental application information submitted on October 4, 2012.
- c. Draft Habitat Mitigation and Monitoring Plan, October 1, 2012.
- d. Drainage Plan. Prepared by CH2M Hill, October 1, 2012.
- e. Final Drainage Report. Prepared by Saddleback Constructors, June 1, 2012.
- f. Chiquita Woods Wildlife UC General Plan, prepared by CH2M Hill, September 30, 2012.
- g. Sam Creek Bridge General Plan, Prepared by CH2M Hill, September 30, 2012.
- h. Wildlife/Access UC No. 3 General Plan, prepared by CH2M Hill, September 30, 2012.
- i. Runoff Management Plan: 241 Tesoro Extension Project, Prepared by Saddleback Constructors, February 14, 2012.
- f. South Orange County Transportation Infrastructure Improvement Project Environmental Impact Report, SCH #2001061046, February 23, 2006.
- g. South Orange County Transportation Infrastructure Improvement Project, Notice of Determination, SCH #2001061046, February 23, 2006.

March 16, 2015 Item No. 9 Ju ชื่อคุร โดย Document No. 4 Item No. 9 Supporting Document No. 9 June 19, 2013

F/ETCA
Tesoro Extension (SR 241) Project
Order No. R9-2013-0007

- h. Letter from the U.S. Army Corps of Engineers to the Transportation Corridor Agencies. Subject: Determination regarding requirement for Department of the Army Permit, November 5, 2012.
- i. Storm Water Pollution Prevention Plan Outline: 241 Tesoro Extension Project, Prepared by Saddleback Constructors, July 27, 2012.
- j. Addendum to The South Orange County Transportation Infrastructure Improvement Project (SOCTIIP) Final Subsequent Environmental Impact Report Sch # 2001061046, February 15, 2013.
- k. <u>State Route 241 Tesoro Extension Project, Notice of Determination, SCH</u> #2001061046, April 23, 2013.

#### 17.0 Interested Parties

The following individuals and/or entities have been identified as interested parties:

Damon Nagami Natural Resources Defense Council dnagami@nrdc.org

Susan Meyer Army Corps of Engineers Susan.A.Meyer@usace.army.mil

Bill Orme
State Water Resources Control Board, Division of Water Quality
BOrme@waterboards.ca.gov

David Zoutendyk
U.S. Fish and Wildlife Service
David Zoutendyk@fws.gov

Kelly Fisher
California Department of Fish and Game
kfisher@dfg.ca.gov

Stefanie Sekich-Quinn Surfrider Foundation Ssekich@surfrider.org

Michael D. Fitts
Endangered Habitats League

March 16, 2015 Item No. 9

Jusepporting Document No. 4 Item No. 9 Supporting Document No. 9 June 19, 2013

F/ETCA Tesoro Extension (SR 241) Project Order No. R9-2013-0007

#### gostodas1@yahoo.com

Bill White
Shute, Mihaly & Weinberger, LLP
White@smwlaw.com

<u>John Everett</u> <u>Office of the California Attorney General</u> <u>John.Everett@doj.ca.gov</u>

Tech Staff Info & Use				
File No.	12C-072			
WDID	9000002505			
Reg. Measure ID	387248			
Place ID	785677			
Party ID	536510			

March 16, 2015
Item No. 9
JuSeippo2013 Document No. 4
Item No. 9
Supporting Document No. 6

# ADDENDUM TO THE SOUTH ORANGE COUNTY TRANSPORTATION INFRASTRUCTURE IMPROVEMENT PROJECT (SOCTIP) FINAL SUBSEQUENT ENVIRONMENTAL IMPACT REPORT SCH # 2001061046

## **TESORO EXTENSION PROJECT**

#### **LEAD AGENCY:**

#### FOOTHILL/EASTERN TRANSPORTATION CORRIDOR AGENCY

125 Pacifica, Suite #120 Irvine, California 92618 Contact: Ms. Valarie McFall 949.754.3475

# Addendum to the SOCTIII Final SEIR ocument No. 6 Tesoro Extension Project

## TABLE OF CONTENTS

Section 1.0:	Introduction 1-1
	1.1 Background
	1.2 Purpose of the Addendum
	1.3 Findings of this Addendum
	1.4 Conclusion
Section 2.0:	Project Description
	2.1 Project Location and Setting
	2.2 SOCTIIP Preferred Alternative/A7C-FEC-M2-1
	2.3 Proposed Project
Section 3.0:	Environmental Analysis
	3.1 Findings
	3.2 Lead Agency Determination
	LIST OF TABLES
Table 1	Project Permits and Approvals Needed
Table 2	Summary of Project Effects on Biological Resources for the Tesoro
	Extension Project Compared to the Preferred Alternative/A7C-FEC-M3-5
Table 3	Summary of Vehicle Miles Traveled and Vehicle Hours Traveled3-10
Table 4	Daily Greenhouse Gas Emissions
Table 5	Summary of Environmental Impacts
	LIST OF FIGURES (provided at end of document)
Figure 1	Regional Vicinity
Figure 2	Site Vicinity Map
Figure 3	SOCTIIP and Tesoro Comparison
Figure 4	Future Alignment Alternatives
Figure 5	Proposed Project
Figure 6	Typical Cross Section
Figure 7	RMV Planning Areas

 ${\color{red} \underline{\bf Appendices:}} \qquad \quad {\rm Appendix} \;\; {\rm A-Applicable} \;\; {\rm Mitigation} \;\; {\rm Measures/Commitments/Conditions}$ 

March 16, 2015 Item No. 9 Juge 19 2013 Document No. 4 Item No. 9 Supporting Document No. 6

1.0 Introduction

Addendum to the SOCTHP Final Sign Rocument No. 6
Tesoro Extension Project

#### 1.0 INTRODUCTION

The Foothill/Eastern Transportation Corridor Agency (F/ETCA) proposes to construct an approximately 5.5-mile long extension of the existing State Route (SR) 241 ("Tesoro Extension" or "Project") from its current terminus at Oso Parkway to Cow Camp Road immediately north of SR 74 (Ortega Highway) in Orange County ("County"). F/ETCA is the sponsor and the California Environmental Quality (CEQA) Lead Agency for the proposed Project. Refer to Figure 1, Regional Vicinity, and Figure 2, Site Vicinity Map.

The existing SR 241 is a tolled road facility owned and maintained by Caltrans with the F/ETCA operating the toll collection facilities. The SR 241 extends for approximately 25 miles within the eastern portion of the County. Beginning at its north-end at SR 91 within the City of Anaheim, SR 241 travels south/southwest through unincorporated areas of the County, and the cities of Irvine, Lake Forest, and Mission Viejo, and then terminates to the south at Oso Parkway. The northern portion of SR 241 is referred to as the Eastern Transportation Corridor (ETC), while the southern portion (south of its confluence with SR 133) is referred to as the Foothill Transportation Corridor (FTC).

F/ETCA has conducted an environmental analysis of the Tesoro Extension Project to determine the appropriate form of CEQA clearance document. Technical support documents are on file and available for review at F/ETCA, 125 Pacifica, Irvine, California. As a result of the analysis, F/ETCA has concluded that an Addendum to the South Orange County Transportation Infrastructure Improvement Project (SOCTIIP) Final Subsequent Environmental Impact Report (SEIR), certified in February 2006 by the F/ETCA is the appropriate CEQA clearance. Minor alterations of the footprint and analysis are addressed in this Addendum. The SOCTIIP Final SEIR and this Addendum serve as the CEQA document addressing the environmental impacts of the proposed Project. In addition, a substantial portion of the Project site is located within areas approved for development under the Rancho Mission Viejo's (RMV) Ranch Plan, which is covered under *The Ranch Plan Final Program EIR* (Ranch Plan EIR).

#### 1.1 BACKGROUND

#### Subsequent EIR History

Although the current planning and environmental review effort for the Tesoro Extension has been underway for approximately four years, planning for a transportation corridor in South Orange County began over 30 years ago. In 1981, the County Master Plan of Arterial Highways (MPAH) was amended to include several transportation corridors to meet the long-term needs of fast-growing Orange County (County). While these corridors were initially contemplated to be public parkways, the shortage of federal and State funding for new highway projects led the County to pursue implementation through a toll road funding mechanism.

Between 1989 and 1991, the F/ETCA prepared TCA EIR No. 3, pursuant to CEQA, for the selection of a locally preferred road alignment for the extension of SR 241. F/ETCA EIR No. 3 was circulated for a 60-day review period that included public hearings. Written responses to comments and a Supplemental EIR were circulated for public review, and F/ETCA EIR No. 3 was certified on October 10, 1991.

In December 1993, the F/ETCA initiated the preparation of a Subsequent EIR (SEIR) to evaluate three alternatives: the CP Alignment, the BX Alignment, and the No-Build Alternative. The CP Alignment is

Ju Seip po 2016 Document No. 4

Addendum to the SOCTIIP Final SEIR Ocument No. 6
Tesoro Extension Project

similar to the 2006 Preferred Alternative approved by the F/ETCA as the lead agency under CEQA (the terms "SOCTIIP", "Preferred Alternative", and "A7C-FEC-M Alternative" are used interchangeably in this Addendum) and is described in more detail below.

In 1996, the F/ETCA agreed to work with the signatory agencies of the National Environmental Policy Act (NEPA)/404 Memorandum of Understanding (MOU) to implement the policies of the MOU in developing the Environmental Impact Statement (EIS) Section 404 permitting for the SOCTIIP. The SOCTIIP Collaborative was established to implement the NEPA/404 MOU for SOCTIIP, and included representatives from the Environmental Protection Agency, U.S. Army Corps of Engineers (USACOE), U.S. Fish and Wildlife Service (USFWS), Federal Highway Administration, U.S. Marine Corps Base at Camp Pendleton (as a cooperating Agency), TCA (as a non-voting member) and Caltrans.

The first meeting of the above listed agencies was held in August 1999. The participants deliberated over 28 months to develop the Project's Purpose and Need statement. The group then identified 29 SOCTIIP alternatives (included in the project area), plus transportation demand and transportation system strategies to be studied. The group then narrowed these down to 24 alternatives (19 toll road alternatives, three non-toll road alternatives and two no action alternatives). A technical report was prepared for each of these 24 alternatives. Over the course of this collaborative effort, some alternatives were eliminated from further evaluation in the Draft EIS/SEIR because they did not meet the Project's Purpose and Need. The remaining eight toll and two non-toll alternatives were included as full alternatives in the Draft EIS/SEIR.

As background, the SOCTIIP has undergone a lengthy, multi-decade evaluation under state and federal law, which demonstrated that the alternative identified by the Collaborative agencies (A7C-FEC-M) is environmentally preferable and that other alternatives (such as the widening of I-5) are not "reasonable and available" because (1) the alternatives entail more severe impacts on the human or natural environment, and (2) there is no identified funding for the non-toll road alternatives. The currently proposed Project is planned for the northerly 5 ½ miles of the A7C-FEC-M alignment and reflects the Collaborative's evaluation of the appropriate alignment for that portion of the Project and the approved Rancho Mission Viejo Ranch Plan development project. The location of this Project is appropriate in light of the prior SOCTIIP alternatives analysis directed by the Collaborative, the Collaborative agreement on the preliminary Least Environmentally Damaging Practicable Alternative (LEDPA) (which includes this extension) including the USACOE November 1, 2005 letter of agreement on the preliminary LEDPA, the Southern Subregion Habitat Conservation Plan (HCP), the San Juan Creek and Western San Mateo Watersheds Special Area Management Plan (SAMP) and the approved Ranch Plan. The Project alignment in the proposed location is consistent with the infrastructure plan illustrated and addressed in the Southern Subregion HCP. Additional discussion is provided under Applicability of Project with Approved Plans.

The Preferred Alternative is a refined alignment based on the A7C-FEC-M Initial corridor alternative. The A7C-FEC-M-Initial Alternative alignment evaluated in the Draft EIS was refined in order to minimize environmental impacts and address engineering requirements. The refined A7C-FEC-M Alternative was approved as the Preferred Alternative by F/ETCA Board at the time the Final SEIR was certified in February 2006. More specifically, the refinements included the following elements to further reduce environmental impacts:

- Reduction in footprint the cross-section was reduced
- Consistency with RMV Ranch Plan to maximize open space

# Addendum to the SOCTIIP Final SIR Rocument No. 6 Tesoro Extension Project

- Consistency with Southern Orange County Natural Community Conservation Plan (NCCP)
- Minimize impacts on wetlands and other natural resources
- Minimize utility relocation impacts
- Inclusion of additional wildlife crossings
- Minimization of access road impacts
- Minimization of impacts of extended detention basins to cultural resources

The Tesoro Extension Project alignment is substantially the same as alignments previously evaluated between Oso Parkway and Ortega Highway. Refinements to the Project as well as previous refinements to the SOCTIIP Preferred Alternative and the SOCTIIP A7C-FEC-M which resulted in the SOCTIIP Preferred Alternative, have all been incremental refinements with minor adjustments made to reduce or avoid impacts or to respond to landowner requests. For example, the Preferred Alignment in the Final SEIR incorporated some minor revisions compared to the SOCTIIP A7C-FEC-M alignment. Between Planning Area 2N and Planning Area 2S the alignment was shifted slightly to the northeast for reasons as described on pages 2-3 and 2-4 of the Final SEIR. The only other notable difference between these alternatives was the elimination of two full diamond interchanges: one at K-Street and another further south at G-Street. The Preferred Alignment in the FEIR has only one interchange at Cow Camp Road near the southern boundary of PA-2.

The Preferred Alternative design between Oso Parkway and Cow Camp Road was evaluated to determine if any further refinements were appropriate for the Project based on current conditions and input from the landowner and developer of the Ranch Plan. The difference between the Tesoro Extension and the Preferred Alignment in the Final SEIR relates to the conversion of the folded diamond interchange at Cow Camp Road to a simpler T-intersection configuration. The Tesoro Extension also shifted the alignment in PA-2 to the west to help minimize impacts to surface waters. In addition, near the northern end of PA-2, a slight shift of the alignment to the east was done to avoid an existing reservoir used for ranch operations.

The reduction in the total disturbance area limits for the Preferred Alternative was approximately 9 ha (23 ac) compared with the A7C-FEC-M-Initial Alternative, and 15 ha (37 ac) compared with the A7C-FECM-Ultimate Alternative. The ultimate buildout assumption for the Preferred Alternative was a maximum of six lanes. Figure 3, SOCTIP and Tesoro Comparison, shows the Preferred Alternative and the A7C-FEC-M Alternative for comparison.

The F/ETCA was the lead agency for the SEIR, which was subject to CEQA requirements and an approval process separate from the finalization of the EIS. The TCA Board of Directors acted in February 2006 to approve the Preferred Alternative and certify the Final SEIR.

In February 2008, the F/ETCA appeared before the California Coastal Commission (CCC) requesting a Consistency Determination for SOCTIIP, as required through our 404 Permit with the USACOE, but was denied. The CCC denied the F/ETCA request citing other alternatives were reasonable and available to the agency. The F/ETCA appealed this decision to the U.S. Secretary of Commerce, which upheld the CCC's previous decision. However, the ruling issued in December 2008 states:

Based on the foregoing, the record establishes that the Project is not consistent with the objectives of the [Coastal Zone Management Act] because a reasonable alternative is available — namely, the [Central Corridor-Avenida La Pata Variation — CC-ALPV] alternative. The [CCC] stated that the CC-ALPV alternative can be implemented in a manner consistent with California's Program, and has described the alternative with sufficient

Jusapsorthig Document No. 4 Item No. 9

Addendum to the SOCTIIP Final SEIR ocument No. 6
Tesoro Extension Project

specificity. The CC-ALPV alternative is available because it satisfies the Project's primary or essential purpose and presents no financial, legal, or technical barrier to implementation. The CC-ALPV alternative is reasonable because it costs less than [SOCTIIP] and presents a net advantage to coastal uses and resources.

This decision in no way prevents TCA from adopting other alternatives determined by the [CCC] to be consistent with California's Program. In addition, the parties are free to agree to other alternatives, including alternatives not yet identified, or modifications to the Project that are acceptable to the parties.

Subsequent to the February 2008 CCC decision, the F/ETCA received its Streambed Alteration Agreement for SOCTIIP from the California Department of Fish and Wildlife (CDFW), as well as a no jeopardy finding in the biological opinion issued by the USFWS as a result of the Section 7 consultation under the Federal Endangered Species Act.

In early 2009, the F/ETCA launched an outreach program and met with nearly 300 stakeholders over a two year period. The stakeholders included meetings with supporters and opponents of the Project, as well as local and government agencies with the goal of obtaining feedback on the need for the Project. The outreach process concluded that traffic was a major concern for those in South Orange County, especially with the approved development of The Ranch Plan moving forward and the severity of existing congestion on Interstate 5 and local arterials.

In October 2011, the F/ETCA Board of Directors authorized staff to proceed with completing updated environmental studies, engineering plans and develop a financing strategy for the Project. Additionally, in August 2012, the F/ETCA Board of Directors authorized staff to execute and obtain all necessary environmental permits and approvals for the Tesoro Extension Project.

The Tesoro Extension Project does not preclude a connection to any of the 19 toll road alternatives evaluated in the SOCTIIP Technical Reports, as illustrated by the various connections shown on <u>Figure 4</u>, <u>Future Alignment Alternatives</u>. These connections are preliminary layouts and have not been advanced to a concept level of engineering design; however, there is no indication that any of the connections cannot be successfully engineered and all can be constructed with standard cut and fill grading.

#### **Proposed Project**

As noted above, the Tesoro Extension Project is proposed to extend the existing SR 241 from Oso Parkway to Cow Camp Road. The alignment is proposed between Cañada Chiquita to the west and Cañada Gobernadora to the east, both of which are tributary to San Juan Creek to the south of the Project site; refer to Figure 2. The Project generally follows the same alignment as SOCTIIP Preferred Alternative/A7C-FEC-M up to Cow Camp Road, with minor alterations in the design to avoid impacts to existing uses and/or surface waters; refer to Figure 3.

The Project, when added to the existing SR 241 facility, would provide for regional transportation circulation. F/ETCA and RMV have been coordinating on the Tesoro Extension Project as it relates to RMV's approved development. As noted on Figure 3, these minor design alterations include a potential maximum shift of 500 feet for a distance of approximately 2,500 linear feet to the east to avoid impacts to an existing irrigation reservoir currently utilized by RMV for ranching activities. In addition, a slight shift of approximately 800 feet to the west for a distance of approximately 4,500 linear feet near the southerly terminus of the Project would occur in order to avoid impacts to an earthen streambed. These design alterations result in Project avoidance of discharge of dredged or fill material to all Waters of the U.S., including wetlands.

Addendum to the SOCTIIP Final En Rocument No. 6
Tesoro Extension Project

Item No. 9

The Project is located within the RMV, where the approved RMV Ranch Plan proposes up to 14,000 dwelling units, as well as retail, office, and recreational uses, within a development area of approximately 7,694 acres. Figure 5, <u>Proposed Project</u> illustrates the limits of the proposed Project and RMV Planning Areas. The remaining 15,121 acres would be retained as open space with infrastructure and other uses as provided for in the following documents:

- The Southern NCCP/MSAA/HCP Joint Programmatic EIR/EIS on the HCP: The Southern Subregion NCCP/Master Streambed Alteration Agreement (MSAA)/HCP was approved by the USFWS on January 11, 2006. It established a 32,818-acre permanent wildlife habitat reserve that includes 16,536 acres of the RMV. The HCP is intended to protect numerous sensitive animal species and vegetation communities, while allowing for buildout of the Ranch Plan on other portions of the RMV.
- San Juan Creek and Western San Mateo Creek Watershed SAMP and EIS on the SAMP (the USACOE was the lead agency under NEPA for the EIS). The San Juan Creek and Western San Mateo Creek Watershed SAMP is a watershed-level planning document that provides for reasonable economic development (e.g., buildout of the RMV) within the watershed, while also protecting and managing sensitive aquatic biological and hydrological resources. The SAMP established permitting procedures, aquatic resources preservation, aquatic resources restoration, and aquatic resources management.

Full build-out is proposed to occur over a period of approximately 20 to 25 years. Planning Area (PA) 1, near the Antonio Parkway/Ortega Highway intersection, just west/southwest of the Project site, is currently under construction. As shown on <u>Figures 2</u> and <u>3</u>, the Project would traverse PAs 2 North (N) and 2 South (S), residential areas of this County-approved development. The EIR prepared for the RMV Ranch Plan was certified by the County in 2004. Area plans are being developed and reviewed for PA 2S. Related plans such as design studies and applications for applicable permits are being processed.

The Ranch Plan approvals require a certain level of transportation infrastructure to support the development. The Ranch Plan evaluated and incorporated both the Tesoro Extension Project (as part of the SR 241 extension) and, in the alternative, a local arterial (F Street). F Street would follow a similar alignment as the Tesoro Extension Project; however, it would not provide for regional connectivity and free flow of traffic. In addition, F Street is not required for RMV development until somewhere between the 7,501st and 10,000th Equivalent Dwelling Unit. Therefore, construction of F Street as Ranch Plan infrastructure is not projected to occur until several years in the future. Although F Street is not presently planned for implementation by RMV, and would not provide the same regional benefits as the Tesoro Extension, the footprint of F Street has been analyzed in several environmental documents, which provides additional background to the physical effects of a road in that location. These effects have been previously identified and evaluated in the Ranch Plan EIR, the Southern Subregion HCP EIR/EIS, and the SAMP EIS, in addition to the SOCTIIP Final SEIR.

#### Changes to Project Addressed in this Addendum

This Addendum addresses potential environmental impacts of the Project changes and completes the necessary environmental analysis as required pursuant to provisions of CEQA, Public Resources Code Section 21000 et seq., and the State CEQA Guidelines. This document is an Addendum to the previously certified SEIR for SOCTIIP. These two documents, the 2006 Final SEIR and this Addendum, together with the other environmental documents incorporated by reference herein, serve as

## Addendum to the SOCTIIP HONOTINE Rocument No. 6 Tesoro Extension Project

the environmental review of the Preferred Alternative as revised. The Preferred Alternative reviewed in this Addendum includes changes to the project previously approved by the F/ETCA.

Pursuant to provisions of CEQA and State CEQA Guidelines, the F/ETCA is the lead agency charged with the responsibility of deciding whether to adopt these Project changes for incorporation into the Tesoro Extension. As part of its decision-making process, the F/ETCA is required to review and consider potential environmental effects that could result from construction and operation of the Preferred Alternative. The 2006 Final SEIR found the following effects of project development to be significant unavoidable impacts: traffic (short-term), land use, farmland, pedestrian and bicycle facilities, air quality; wildlife, fisheries and vegetation; and threatened and endangered species, archaeological resources, visual resources, military uses, mineral resources, and recreation resources.

In February 2006, the TCA Board of Directors certified the Final SEIR (SCH No. 2001061046) and adopted Findings and a Statement of Overriding Considerations for environmental effects associated with project development found to be significant, unavoidable, and adverse.

The F/ETCA review of the changes to the Preferred Alternative is limited by provisions set forth in CEQA and the State CEQA Guidelines. It is limited to examining environmental effects associated with changes between the Project as currently revised and the project reviewed in the certified 2006 Final SEIR. Pursuant to CEQA and State CEQA Guidelines, the F/ETCA is preparing this Addendum to determine whether there are changes in circumstances or new information of substantial importance that would require preparation of a Subsequent or Supplemental EIR.

According to Section 21166 of CEQA and Section 15162 of State CEQA Guidelines, a subsequent EIR is not required for the Tesoro Extension Project unless F/ETCA determines on the basis of substantial evidence that one of more of the following conditions are met:

- 1. Substantial changes are proposed in the project that require major revisions of the previous EIR due to involvement of new significant environmental effects or a substantial increase in severity of previously identified significant effects.
- Substantial changes have occurred with respect to circumstances under which the project is undertaken that will require major revisions of the previous EIR due to involvement of new significant environmental effects or a substantial increase in the severity of previously identified significant effects.
- 3. New information of substantial importance, which was not known and could not have been known with exercise of reasonable diligence at the time the previous EIR was certified, shows any of the following:
  - The project will have one or more significant effects not discussed in the previous EIR.
  - Significant effects previously examined will be substantially more severe than identified in the previous EIR.
  - Mitigation measures or alternatives previously found not to be feasible would in fact be
    feasible and would substantially reduce one or more significant effects of the project,
    but the project proponent declines to adopt the mitigation measures or alternatives.
  - Mitigation measures or alternatives that are considerably different from those analyzed in the previous EIR would substantially reduce one or more significant effects on the

## Addendum to the SOCTIIP Final SEIR Cocument No. 6 Tesoro Extension Project

environment, but the project proponent declines to adopt the mitigation measures or alternatives.

According to State CEQA Guidelines, Section 15163, if any of the conditions noted above are present but only minor additions or changes would be necessary to make the previous Final SEIR adequate to apply to the project in the changed situation, a Supplemental EIR may be prepared.

Section 15164 of State CEQA Guidelines states that an Addendum to an EIR shall be prepared "if some changes or additions are necessary, but none of the conditions described in Section 15162 calling for preparation of a subsequent EIR have occurred." Thus, if none of the above conditions are met, the F/ETCA may not require preparation of a Subsequent or Supplemental EIR. Rather, the F/ETCA can decide that no further environmental documentation is necessary or can require an Addendum be prepared.

This Addendum reviews the changes to the Project and to the existing conditions that have occurred since the 2006 Final SEIR was certified and compares the environmental effects of the proposed Project with the modifications to the original project previously disclosed in the 2006 Final SEIR. It also reviews new information of substantial importance that was not known and could not have been known with exercise of reasonable diligence at the time the 2006 Final SEIR was certified, and evaluates whether there are new or more severe significant environmental effects associated with changes in circumstances under which project development is being undertaken. It further examines whether, as a result of any changes or any new information, a Subsequent or Supplemental EIR may be required. This examination includes an analysis of provisions of Section 21166 of CEQA and Section 15162 of the State CEQA Guidelines and their applicability to the Project. The focus of the examination is on whether the previous 2006 Final SEIR may be used for the Project.

#### **Evaluation of Environmental Impacts**

This Addendum compares anticipated environmental effects of the Project as modified by the F/ETCA with those disclosed in the previous SEIR to review whether any conditions set forth in Section 15162 of the State CEQA Guidelines requiring preparation of a Subsequent or Supplemental EIR are met. Potential individual and cumulative environmental effects of the Project are addressed for each of the following areas:

- Aesthetics
- Agriculture and Forestry Resources
- Air Quality
- Biological Resources
- Cultural Resources
- Geology/Soils
- Greenhouse Gas Emissions
- Hazards & Hazardous Materials
- Hydrology/Water Quality

- Land Use/Planning
- Mineral Resources
- Noise
- Population/Housing
- Public Services
- Recreation
- Transportation/Traffic
- Utilities/Service Systems
- Cumulative

<u>Section 3.0</u> of this Addendum contains the analysis and explanation of the potential environmental impacts of the proposed changes to the Project. The analysis is the F/ETCA's basis for its determination that no Subsequent or Supplemental EIR may be required for the proposed Project.

Addendum to the SOCTIII Final SEIR Rocument No. 6
Tesoro Extension Project

#### 1.2 PURPOSE OF THE ADDENDUM

When a proposed project is changed or there are changes in the environmental setting, a determination must be made by the Lead Agency as to whether an Addendum or Subsequent/Supplemental EIR is prepared. Environmental criteria are set forth in CEQA Section 21166 and CEQA Guidelines Sections 15162-15164 to assess which environmental document is appropriate (an Addendum or a Subsequent/Supplemental EIR).

#### 1.3 FINDINGS OF THIS ADDENDUM

The F/ETCA has determined that analysis of the Project's environmental effects is best provided through use of an Addendum, and that none of the conditions set forth in Public Resource Code Section 21166 or Section 15162 of the State CEQA Guidelines requiring preparation of a Subsequent or Supplemental EIR have been met.

- 1. There are no substantial changes to the Project that would require major revisions of the 2006 Final SEIR due to new significant environmental effects or a substantial increase in severity of impacts identified in the 2006 Final SEIR.
- 2. No substantial changes have occurred in the circumstance under which the Project is being undertaken that will require major revisions of the 2006 Final SEIR to disclose new significant environmental effects or that would result in a substantial increase in severity of impacts identified in the 2006 Final SEIR.
- 3. There is no new information of substantial importance, which was not known at the time the 2006 Final SEIR was certified, indicating that:
  - The Project will have one or more significant effects not discussed in the 2006 Final SEIR;
  - There are no impacts that were determined to be significant in the 2006 Final SEIR that would be substantially more severe;
  - There are no additional mitigation measures or alternatives to the Project that would substantially reduce one or more significant effects identified in the 2006 Final SEIR; and
  - There are no additional mitigation measures or alternatives rejected by the Project proponent that are considerably different from those analyzed in the 2006 Final SEIR that would substantially reduce any significant impact identified in that EIR.

The complete evaluation of potential environmental effects of the Project, including rationale and facts supporting County findings, is contained in <u>Section 3.0</u> of this Addendum.

#### 1.4 **CONCLUSION**

This Addendum addresses the environmental effects associated with minor alterations to the Project design and changes in circumstances that have occurred since certification of the Final SEIR. The conclusions of the analysis in this Addendum are not substantially different from those determined in the Final SEIR within the same geographic area. The Tesoro Extension Project generally follows the

Jussepson Porting Document No. 4 Item No. 9

Addendum to the SOCTIIP Final SIR Rocument No. 6
Tesoro Extension Project

same alignment as SOCTIIP Preferred Alternative/A7C-FEC-M, up to Cow Camp Road, with minor alterations to avoid impacts to existing uses and/or surface waters.

Based upon the information provided in <u>Section 3.0</u>, <u>Environmental Analysis</u>, of this document, the Tesoro Extension Project would not result in new or increased impacts, major revisions to the Final SEIR, or new information of substantial importance that was not known and could not have been known at the time the Final SEIR was certified. The Project would not result in significant effects not discussed in the Final SEIR, nor would the effects of the Project be more severe, new, or different and no previously rejected mitigation measures are found to be feasible. Therefore, an Addendum is appropriate, and this Addendum has been prepared to describe the minor design alterations to the Tesoro Extension Project in relation to the Final SEIR.

March 16, 2015 Item No. 9 Jugeppoath Document No. 4 Item No. 9 Supporting Document No. 6

2.0 Project Description

Addendum to the SOCTIIP Final SER Rocument No. 6
Tesoro Extension Project

### 2.0 PROJECT DESCRIPTION

The proposed Project involves the construction of an approximately 5.5-mile long extension of the existing SR 241 from its current terminus at Oso Parkway to Cow Camp Road immediately north of SR 74. As noted above within Section 1.0, the southerly extension of the existing SR 241 was analyzed within the SOCTIIP Draft EIS/Final SEIR, in which the A7C-FEC-M alignment was identified as the preferred alternative. The Preferred Alternative/A7C-FEC-M proposed to extend SR 241 from Oso Parkway to I-5, near the Orange/San Diego County border. The Tesoro Extension Project generally follows the same alignment as the Preferred Alternative/A7C-FEC-M up to Cow Camp Road, with minor design alterations to avoid impacts to existing uses and/or surface waters; refer to Figure 3. A detailed description of the Project location and minor alterations to the Project is provided below.

#### 2.1 PROJECT LOCATION AND SETTING

The proposed Project is located north of the City of San Juan Capistrano, in unincorporated Orange County; refer to <u>Figure 1</u>. Generally, the Project is located on presently undeveloped areas within RMV, north of SR 74, south of Oso Parkway, east of Antonio Parkway, and west of Coto de Caza; refer to <u>Figure 2</u>.

The Project site is undergoing residential and commercial development, but has historically been utilized for agricultural and cattle grazing purposes. The alignment is proposed between Cañada Chiquita to the west and Cañada Gobernadora to the east, both of which are tributary to San Juan Creek to the south of the Project site.

The Project site is located within the San Juan Creek Watershed. The San Juan Creek watershed is a diverse mix of open space and urban development, exhibiting a range of physical characters, from mountainous chaparral-covered headwaters, to rolling hills covered with sage scrub to a coastal plain that ends at the Pacific Ocean. The watershed is approximately 496 square miles extending from the Cleveland National Forest in the Santa Ana Mountains to the Pacific Ocean at Doheny State Beach near Dana Point Harbor.

#### 2.2 SOCTIIP PREFERRED ALTERNATIVE/A7C-FEC-M

The SOCTIIP Preferred Alternative/A7C-FEC-M alignment was approximately 16 miles long plus approximately 0.8 miles of improvements along I-5. The proposed facility included four general-purpose travel lanes, two in each direction, for the entire length of the facility. Two additional lanes were proposed to be added in the northern section of the alignment as future traffic conditions warranted. Key components of the SOCTIIP Preferred Alternative/A7C-FEC-M included continuous mainline travel lanes and ramps south of Oso Parkway, several wildlife structures/bridges to facilitate wildlife movement, an approximately 2,100 foot bridge structure crossing San Juan Creek, a toll plaza north of Ortega Highway, ramp toll plazas at Cow Camp Road and Avenida Pico, an approximately 2,859 foot elevated bridge structure spanning San Mateo Creek and I-5 providing a direct connection to I-5, and reconstruction of the existing I-5/Basilone Road interchange.

The total footprint of ultimate A7C-FEC-M was 1,254 acres, while the total footprint for the Preferred Alternative was 1,194 acres. This included areas for grading, remedial grading and construction disturbance, areas for paved roads and associated bridges and interchanges, access roads, materials

February 2013 2-1 Project Description

Addendum to the SOCTIII Final SEIR Ocument No. 6
Tesoro Extension Project

storage areas, areas for utility relocations and areas for the construction of water quality Best Management Practices (BMPs). The alignment for the Preferred Alternative/A7C-FEC-M within the vicinity of the Tesoro Extension Project is depicted on <u>Figure 4</u>.

#### 2.3 PROPOSED PROJECT

As noted above, the Tesoro Extension Project generally follows the Preferred Alternative/A7C-FEC-M alignment between Oso Parkway and Cow Camp Road. The primary design alterations considered as part of the Addendum are slight shifts in the alignment to avoid impacts to existing uses and/or surface waters. Specifically, the proposed alignment may be shifted slightly to the east to avoid impacts to an existing irrigation reservoir currently utilized for ranching activities on the RMV. In addition, an alignment shift to the west near the southerly terminus of the Project would occur in order to avoid impacts to an earthen streambed; refer to Figure 3. The proposed terminus would also not prohibit future alternative alignments as defined in the SOCTIIP Final SEIR and as depicted in Figure 4.

The Project will operate as a part of the existing SR 241, and does not require any extensions or other improvements to operate effectively, as demonstrated in the Traffic Study. The Tesoro Extension Project does not preclude a connection to any of the 19 toll road alternatives evaluated in the SOCTIIP Technical Reports, as illustrate by the various connections shown on Figure 4. These connections are preliminary layouts and have not been advanced to a concept level of engineering design; however, there is no indication that any of the connections cannot be successfully engineered and all can be constructed with standard cut and fill grading.

The Tesoro Extension Project and associated impact boundaries are depicted on Figure 5. Final design plans will limit construction of the Project within the existing SR 241 to the existing right of way (R/W). It includes four general-purpose travel lanes, two in each direction. The center median, from Oso Parkway to Cow Camp Road would be revegetated with a native seed mix similar to the median along the existing SR 241 north of Oso Parkway. The median offers future opportunities for bus rapid transit, light rail, or additional lanes as traffic conditions warrant. These transit and rail opportunities are not evaluated in this Addendum, since they are not presently proposed. The typical cross section associated with the Project is shown on Figure 6, Typical Cross Section.

Cow Camp Road from Antonio Parkway to SR 241 is a local thoroughfare that is classified as a major highway and would ultimately consist of three lanes in each direction, plus turning lanes, and is projected to carry 30,000+ trips per day (2035). A portion of Cow Camp Road (from Antonio Parkway to west of Chiquita Creek) has been constructed. The next phase of Cow Camp Road (Chiquita Creek to the eastern boundary of PA 2) will be constructed by RMV and County of Orange prior to, or concurrent with, the construction of the proposed Project and is scheduled for initiation of construction in June/July 2013.<sup>1</sup> The PAs associated with the approved RMV Ranch Plan are depicted on Figure 7, RMV Planning Areas.

The footprint for the proposed Project includes areas for grading, remedial grading and construction disturbance areas. In addition to the paved road and associated bridges and interchanges, the

February 2013 2-2 Project Description

<sup>&</sup>lt;sup>1</sup> Board of Directors Agenda, Interstate 5 South County Projects Update Handout, Orange County Transportation Authority, January 14, 2013.

## Item No. 9

#### Addendum to the SOCTIIP Final SER Ocument No. 6 **Tesoro Extension Project**

construction area includes access roads, materials storage areas, areas for utility relocations and areas for the construction of the BMPs.

Both temporary and permanent activities and facilities are anticipated within the proposed Project footprint. Permanent facilities and activities include:

- Paved road areas
- landform modifications
- Tolling points
- Bridge support structures
- Ramps and structures at interchange locations
- Drainage structures (including cross culverts)
- Realignment of existing agricultural and utility access roads
- Sites for water quality BMPs (primarily Austin sand filters, extended detention basins and bioswales)

Temporary facilities and activities include:

- Cut and fill grading to establish final road elevations. Following grading, all slopes within the open space areas would be revegetated with a native habitat by the following fall
- Erection of falsework for bridge construction
- Material storage areas
- Staging Areas
- Temporary utility relocations
- Remedial grading

Bridges have also been incorporated at select drainage crossings to minimize hydrologic impacts, avoid/minimize impacts to the CDFW and U.S. Army Corps of Engineers (USACOE) regulated resources, and provide for continued wildlife movement in the area.

Finished road grade for the proposed Project would be accomplished using standard cut and fill grading operations. Concrete box girder construction is anticipated at the major bridge locations. Concrete would be used to pave the mainline of the road; however, a permeable friction overlay would be constructed over the roadway to allow for infiltration of stormwater.

Heavy-duty earth moving equipment would be used for road grading and paving. It is anticipated that the type of equipment would consist of:

Scrapers

Compactors

Dozers

Loaders

Dump trucks

Backhoes

# Addendum to the SOCTIIP Final SER Rocument No. 6 Tesoro Extension Project

- Water trucks
- Paving machines
- Steel wheel rollers

- Excavators
- Belly dump trucks
- Rubber tired rollers

Equipment anticipated for bridge construction would include:

- Cranes
- Pile driving hammers
- Low boy trailers
- Drilling rigs

- Forklifts
- Concrete pump trucks
- Concrete trucks

This equipment would be used for clearing and grubbing, grading, excavation, backfilling, materials and equipment delivery and removal, concrete and asphalt installation, and other construction activities. Staging areas within the disturbance limits would be used during construction for materials storage, equipment and employee parking, temporary storage of soils and other related activities. Access to the construction areas would be via existing public roads and existing ranch/utility access roads.

#### **Project Construction**

Construction activities and equipment for the Project would be consistent with the Final SEIR and is provided for informational purposes only. No new substantial change or new impacts would occur.

Construction duration is anticipated to be approximately 18-24 months beginning in 2013. Project initiation would occur at Oso Parkway and extend south towards its terminus at Cow Camp Road.

The basic overall construction steps proposed for the Project are listed below:

- Mobilize equipment to the Project site
- Clear road right-of-way (R/W)
- Oso Bridge Construction
  - o Relocate Oso Parkway utilities to outside of the proposed Oso Parkway bridge area
  - o Build Oso Parkway detour
  - o Move traffic to detour
  - Construct one side of the Oso bridge on existing fill
  - o Install utilities into new half of Oso bridge
  - Shift traffic from the existing detour to the new bridge
  - o Remove fill on Oso Parkway
  - o Construct the other side of the Oso Parkway bridge on falsework
  - Install utilities into second half of Oso bridge
  - o Construct intersection modifications and adjacent roadway transitions

# Addendum to the SOCTIII Final SEIR Ocument No. 6 Tesoro Extension Project

- O Modify signals at ramps
- o Restripe
- · Perform remedial grading and cut/fill operations
- Cross culvert installation
- Structure construction at Chiquita Wildlife Crossing and Sam Creek Bridge
- Fine grading for roadway section
- Sewer relocation at Wildlife Crossing #3
- Drainage, Corridor Operating System and electrical construction
- BMP installation
- Tolling gantry installation
- Irrigation and landscaping
- Pavement construction
- Signing and striping
- Open to traffic

#### Right-of-Way Acquisition

The proposed Project is located within RMV and parcels are held by various entities controlled by RMV. The F/ETCA would acquire, in-fee, the parcels required for the Project construction and upon the opening of the roadway, Caltrans would assume facility ownership, maintenance responsibilities, and tort liability. The F/ETCA would construct and be the toll operator for the facility, and maintain tolling equipment through an encroachment permit with Caltrans. The R/W associated with the Preferred Alternative/A7C-FEC-M was similar to the proposed Project (similar landowners, land uses and parcel locations).

The Project site consists of existing Caltrans R/W located along the existing SR 241, north of Oso Parkway and vacant land south of Oso Parkway, owned by RMV. As part of the Project, approximately 260 acres of new R/W would be acquired by the F/ETCA and transferred to the state upon opening day.

#### Project Permits and Approvals Needed

A description of the permits and approvals required for the Project is provided below within <u>Table 1</u>, <u>Project Permits and Approvals Needed</u>.

Ju**Sapp**oជាទៀបocument No. 4 Item No. 9

Addendum to the SOCTIIP Final SEIR Ocument No. 6
Tesoro Extension Project

## Table 1 Project Permits and Approvals Needed

Agency	Permit/Approval	Triggering Project Feature		
USFWS	Section 7 Consultation for Threatened and Endangered Species	Presence and/or potential presence of Thread- leaved brodiaea, Arroyo toad, Southwestern willow flycatcher, Coastal California gnatcatcher and Least Bell's vireo.		
CDFW	1602 Agreement Minor Amendment	Alteration of Streambed		
	CESA 2080.1 Consistency Determination	Potential presence of state-listed species		
RWQCB	Waste Discharge Requirements	Fill impacts to wetlands and Waters of the State		
Caltrans	Encroachment Permit	Construction within R/W at existing SR 241		
State Water Resources Control Board	Coverage under General Construction Permit	General construction area greater than one acre		
County of Orange	Encroachment Permit	Construction and connection to Cow Camp Road		
Various (Utilities)	Encroachment Permit	Construction within existing easements		

March 16, 2015 Item No. 9 JuSeppotings Document No. 4 Item No. 9 Supporting Document No. 6

3.0 Environmental Analysis

Item No. 9

Addendum to the SOCTIII Final SEIR ocument No. 6
Tesoro Extension Project

### 3.0 ENVIRONMENTAL ANALYSIS

As discussed in <u>Section 1.0</u>, <u>Introduction</u>, this comparative analysis has been undertaken pursuant to the provisions of Section 21166 of CEQA and CEQA Guidelines Sections 15162 and 15153 to provide the F/ETCA with the factual basis for determining whether any changes in the Project, any changes in circumstances, or any new information since the Final SEIR was certified require preparation of a Subsequent/Supplemental EIR or Addendum to the SEIR previously prepared.

The Tesoro Extension Project alignment remains substantially the same as the SOCTIIP Preferred Alternative/A7C-FEC-M from Oso Parkway to Cow Camp Road. Minor design alterations to the alignment were made to avoid RMV ranch facilities and surface waters; refer to Figure 3. The Project was also designed to avoid discharge of dredged or fill material to Waters of the U.S. (USACOE jurisdictional waters). As a result of these changes, updated analysis for impacts within the Project area is provided in this Addendum. Updates were also conducted to address current conditions of existing resources

The analysis below demonstrates that the Tesoro Extension Project would not result in new or increased impacts in comparison to the Final SEIR, would not require major revisions to the SEIR, or result in new information of substantial importance that was not previously known at the time the Final SEIR was certified. The analysis is based on a comparison of the impacts within the same geographic area. See <a href="Applicable Mitigation Measures/Commitments/Conditions">Applicable Mitigation Measures/Commitments/Conditions</a> for a list of mitigation measures and project design features (PDFs) incorporated into the Project. This list is based on the mitigation measures and PDFs adopted for the Preferred Alternative/A7C-FEC-M, and has been refined to clarify which measures are applicable to the Tesoro Extension Project.

Since the SOCTIIP Final SEIR was certified, construction has begun on the Ranch Plan. Construction in Planning Area 1 and Cow Camp Road has changed the existing conditions in the Project vicinity; however, these developments have not changed circumstances in a way that substantially altered the conclusions of the SOCTIIP Final SEIR.

Aesthetics. Analysis within the Final SEIR concluded that aesthetic impacts related to the Preferred Alternative/A7C-FEC-M between Oso Parkway and Cow Camp Road would be significant and unavoidable. The proposed Project alignment is located within Assessment Units (AU) 1, 36, and 37 of the Final SEIR. Impacts within AU37 north of Ortega Highway were determined to be significant and unavoidable due to remedial grading, cut and fill, and the construction of travel lanes that would alter the panoramic rural view from Ortega Highway. Development within the Ranch Plan will also alter these views.

Aesthetic impacts associated with the proposed Project would be similar in nature to the impacts identified for the Preferred Alternative/A7C-FEC-M between Oso Parkway and Cow Camp Road within the Final SEIR. Implementation of the proposed Tesoro Extension Project may result in both short-term and long-term impacts to sensitive viewers surrounding the Project site. Grading, cutting of slopes, and construction-related vehicle access and staging of construction materials would occur within proposed roadway R/W along the length of the Project site. Construction associated with the Project would result in exposed surfaces, construction debris, equipment, truck traffic, soil stockpiles, and construction staging areas to nearby sensitive viewers (i.e., motorists, institutional and recreational users, as well as partial distant views from residents at Coto de Caza).

Addendum to the SOCTIIP Final Sign Rocument No. 6 **Tesoro Extension Project** 

In addition, the Project may result in an alteration to the visual character of the Project area after construction of the Project is completed. The Project may also result in minor light/glare impacts. Minimal nighttime safety lighting would be included as part of the Project, and any new lighting would be equipped with shielding in accordance with Caltrans specifications to minimize light spillover impacts to surrounding areas. Similar to the existing SR 241, the majority of the alignment would not be subject to nighttime lighting to minimize light/glare impacts within open space areas. approximately half of the proposed Project site is located within areas already approved for development under the RMV Ranch Plan (PAs 2N and 2S). The remainder of the alignment replicates areas that have been designated for infra in the approved HCP/SAMP/RMV Ranch Plan.

The level of disturbance, impact area, and alignment of the Project are substantially the same as the Preferred Alternative/A7C-FEC-M within the Project limits. As such, a significant and unavoidable impact is expected to remain. Development associated with build out of the RMV would occur regardless of the proposed Project, and a substantial alteration in the aesthetic character of areas within and surrounding PAs 2N and 2S is expected to occur as RMV development progresses. Analysis of aesthetic impacts within the RMV area as part of the Ranch Plan EIR, Southern Subregion HCP EIR/EIS, and SAMP EIS also concluded that significant aesthetic impacts would occur due to landform alteration, alterations to visual character, ridgelines and light and glare, even in the absence of the proposed Project.

While minor design alterations have been incorporated into the Project, the change in the aesthetic characteristics of the vicinity would not be substantial. The proposed alignment may be shifted slightly to the east to avoid impacts to an existing irrigation reservoir currently utilized for ranching activities on the RMV, and would be shifted to the west near the southerly terminus of the Project would occur in order to avoid impacts to an earthen streambed. The areas affected by these minor design alterations are similar to Preferred Alternative/A7C-FEC-M and are void of any unique development, topography, or other characteristics that would alter the conclusions reached within the Final SEIR.

Conclusion for Aesthetics: The Tesoro Extension Project would not result in new significant individual or cumulative effects not discussed in the Final SEIR. In addition, Project impacts would not be substantially more severe and no previously rejected mitigation measures are found to be feasible in comparison to the analysis of the Preferred Alternative/A7C-FEC-M between Oso Parkway and Cow Camp Road within the Final SEIR.

Agriculture and Forestry Resources. The Final SEIR concluded that a significant and unavoidable impact would occur in relation to farmland impacts under the Preferred Alternative/A7C-FEC-M. However, these significant impacts associated with the Preferred Alternative/A7C-FEC-M alignment would occur south of Cow Camp Road, beyond the boundaries associated with the Tesoro Extension Project. The Final SEIR indicated that no farmland of prime, unique, or statewide importance exists within the RMV.

Farmlands within and immediately adjacent to the Tesoro Extension Project alignment are limited to cattle grazing areas. The central portion of the alignment would affect a small area utilized for limited barley production used as cattle feed on the RMV ranch. The nearest row crops to the Project site are situated north and south of the existing Chiquita Wastewater Reclamation Plant (CWRP) in Chiquita Canyon, approximately 0.25-mile west of the Project site. In addition, the 244-acre Color Spot Nursery is situated approximately 0.5-mile east of the southerly terminus of the Project site, north of San Juan Creek. No agricultural areas outside of the Project alignment (including the Color Spot Nursery and row crops adjacent to CWRP) would be affected by the Project. Based on Natural Resources

Addendum to the SOCTIIP Final SIR Document No. 6
Tesoro Extension Project

Conservation Service (NRCS) ratings for agricultural lands, the entirety of the Project site is designated as "Grazing Land", and no farmland of prime, unique, or statewide importance exists. Moreover, there are no timberland areas within or adjacent to the Project site, as the Project area has been previously disturbed by agricultural and cattle grazing activities. Moreover, no existing forestry resources or zoning for forest land exists within the Project area. While minor design alterations have been incorporated into the Project, these changes would not result in any additional impacts to agriculture or forestry resources. The proposed alignment may be shifted slightly to the east to avoid impacts to an existing irrigation reservoir currently utilized on the RMV, and would be shifted to the west near the southerly terminus of the Project in order to avoid impacts to an earthen streambed. The areas affected by these minor design alterations are similar to the Preferred Alternative/A7C-FEC-M and are void of any agriculture/forestry resources that would alter the conclusions reached within the Final SEIR.

Conclusion for Agriculture and Forestry Resources: The Tesoro Extension Project would not result in significant individual or cumulative effects not discussed in the Final SEIR. In addition, Project impacts would not be more severe, new, or different and no previously rejected mitigation measures are found to be feasible in comparison to the analysis of the Preferred Alternative/A7C-FEC-M between Oso Parkway and Cow Camp Road within the Final SEIR.

<u>Air Quality</u>. The Final SEIR included an analysis of the Preferred Alternative/A7C-FEC-M's short-term (construction) and long-term (operational) air quality impacts. The Final SEIR concluded that the Preferred Alternative/A7C-FEC-M would result in significant and unavoidable impacts during the short-term construction process, in addition to significant and unavoidable impacts during operations due to NO<sub>x</sub> emissions in exceedance of South Coast Air Quality Management District (SCAQMD) thresholds.

Based on the Project's Air Quality modeling the Tesoro Extension Project is not expected to result in new or increased air quality impacts in comparison to the analysis provided in the Final SEIR. As noted above, the Preferred Alternative/A7C-FEC-M and the Project generally follow the same alignment through the RMV and share similar design characteristics. Construction emissions due to activities within the Project site are expected to be similar since the construction methodology associated with the Project would be substantially the same as the Preferred Alternative/A7C-FEC-M (e.g., similar design, topography, geologic conditions, and equipment). Earthwork quantities associated with the Project are expected to be balanced, and haul trip lengths would be substantially reduced in comparison to the Preferred Alternative/A7C-FEC-M due to the shorter length of the proposed extension. On an operational basis, background conditions and traffic volumes identified in the Final SEIR have not substantially changed.<sup>2</sup> The Project would result in regional transportation and air quality benefits by: 1) reducing congestion on I-5 and on the arterial network and local circulation system in south Orange County; 2) transferring through-vehicle trips, particularly intra- and inter-regional trips between south Orange County and north Orange County and Riverside County, to portions of the regional highway system that have, or will have free-flowing conditions, thereby providing congestion relief on I-5; and 3) improving regional goods movement.

The proposed Project would remain a Transportation Control Measure (TCM) as the Project is included in the Southern California Association of Governments (SCAG) 2012–2035 Regional Transportation Plan/Sustainable Communities Strategy (RTP/SCS) that reduces air pollutant emissions by providing

<sup>&</sup>lt;sup>2</sup> Tesoro Extension Project Traffic Analysis, Stantec Inc.

### Addendum to the SOCTIIP Final SER Rocument No. 6 Tesoro Extension Project

relief of existing and projected congestion. The TCMs include toll roads, express lanes, high occupancy vehicle lanes, and dedicated truck toll lanes.

The proposed Project has also been reviewed by the SCAG Transportation Conformity Working Group (TCWG) to determine if the Project represents a Project of Air Quality Concern (POAQC). Based on the particulate matter (PM) analysis for the Project, it is not expected that PM<sub>2.5</sub> and PM<sub>10</sub> emissions would result in violations of Federal air quality standards, increase in the frequency or severity of existing violations, or delay timely attainment of National Ambient Air Quality Standards (NAAQS). On October 23, 2012, the TCWG determined that the proposed Project does not represent a POAQC.

Conclusion for Air Quality: The Tesoro Extension Project would not result in significant individual or cumulative effects not discussed in the Final SEIR. In addition, Project impacts would not be more severe, new, or different and no previously rejected mitigation measures are found to be feasible in comparison to the analysis of the Preferred Alternative/A7C-FEC-M between Oso Parkway and Cow Camp Road within the Final SEIR.

<u>Biological Resources</u>. A Biological Opinion (BO) was issued for the SOCTIIP Preferred Alternative/A7C-FEC-M in April of 2008. The USFWS determined that the SOCTIIP Preferred Alternative/A7C-FEC-M was not likely to jeopardize the continued existence of any listed species.

Because the proposed Project overlaps with the northerly 5.5 miles of the previously evaluated Preferred Alternative/A7C-FEC-M footprint, the 2012 Biological Assessment<sup>3</sup> for the Project determined that two federally listed species are within the Project footprint and three are located outside the Project footprint, compared to the nine identified in the previous Section 7 consultation process for the SOCTIIP Preferred Alternative/A7C-FEC-M (refer to Table 2, Summary of Project Effects on Biological Resources for the Tesoro Extension Project Compared to the Preferred Alternative/A7C-FEC-M). The impacts of the Project on biological resources are significantly reduced from the impacts described in the Final SEIR.

For fish and wildlife resources within the responsibility of the CDFW, a 1602 Streambed Alteration Agreement was issued in May 2008 for the Preferred Alternative/A7-FEC-M. In September 2012, the CDFW amended its 1602 Agreement with the F/ETCA to include the Tesoro Extension Project.

<u>Table 2</u> describes impacts of the Project on threatened and endangered species compared to the impacts described in the Final SEIR.

The Project is located within the Southern Subregion HCP and thread-leaved brodiaea is a Covered Species under this program. The HCP designates a system of reserves designed to provide for no net loss of habitat value from the present, taking into account management and enhancement. No net loss means no net reduction in the ability of the Subregion to maintain viable populations of target species over the long-term. The Project will impact a small population of brodiaea, but will not substantially reduce the habitat components that are essential for the primary biological needs of the species. In consideration of the proposed avoidance and minimization measures, the loss of these locations is unlikely to adversely affect the conservation of the species. With implementation of mitigation measures, there will be no net loss of primary constituents for the thread-leaved brodiaea. For the

<sup>&</sup>lt;sup>3</sup> The 2012 Biological Assessment is available at the F/ETCA.

specific plant populations in the Project footprint and the combined avoidance and minimization measures in conjunction with the Project's mitigation, Project impacts to brodiaea are less than significant.

Table 2
Summary of Project Effects on Biological Resources for the Tesoro Extension Project
Compared to the Preferred Alternative/A7-FEC-M

Federal/State Endangered Species Act Status	Number of Locations Within Direct Impact Area	Comparison to Final SEIR CEQA Determination
Threatened/Endangered	Two locations consisting of a total of 15-23 individuals each (up to 46 individuals)	Mitigated to less than significant as identified for the Preferred Alternative/A7-FEC-M.
Endangered/	None	Less than significant, avoids direct impact identified in the Preferred Alternative/A7C- FEC-M
Endangered /Endangered	None	Mitigated to less than significant as identified for the Preferred Alternative/A7-FEC-M.
/Threatened	6 territories/ 118.29 acres scrub habitat	No change in level of impact within Project footprint compared to the Preferred Alternative/A7C-FEC-M
Endangered /Endangered	None	Mitigated to less than significant as identified for the Preferred Alternative/A7-FEC-M.
	Endangered Species Act Status  Threatened/Endangered  Endangered/  Endangered /Endangered/Threatened  Endangered	Endangered Species Act Status  Threatened/Endangered Threatened/Endangered Threatened/Endangered Threatened/Endangered Two locations consisting of a total of 15-23 individuals each (up to 46 individuals)  Endangered None  Endangered Two locations consisting of a total of 15-23 individuals each (up to 46 individuals)  None  Endangered Findangered Threatened  None  State  None

The Project would not cross San Juan Creek and therefore, would not directly impact the arroyo toad. Avoidance and minimization measures would be implemented to minimize the potential for direct or indirect impacts on this species. Since the San Juan Creek crossing is not included, the Project impacts on the arroyo toad are less than significant from the Preferred Alternative/A7C-FEC-M.

Additionally, the Project is not expected to directly impact southwestern willow flycatcher or least Bell's vireo. Neither species was observed within the Project area during the 2012 focused surveys. With implementation of avoidance and minimization measures, the potential for direct or indirect impact on these species would be minimized; hence, the Project would be mitigated to less than significant, the same as the Final SEIR conclusion for the Preferred Alternative/A7-FEC-M.

The Project impacts six coastal California gnatcatcher territories. When compared to the impacts identified in the Final SEIR, and considering the annual fluctuations that occur with this species, the impact is consistent with the Final SEIR and does not result in any new significant impact or an increase in severity of an impact. Through avoidance and minimization measures, the potential for direct or indirect impacts on the gnatcatcher would be minimized and would not increase within the Project footprint compared to the Preferred Alternative/A7-FEC-M.

The Final SEIR identified some significant effects to non-listed wildlife and vegetation for the Preferred

Addendum to the SOCTIII Final SEIR Ocument No. 6
Tesoro Extension Project

Item No. 9

Alternative/A7C-FEC-M during construction and operation. The Project will not result in any new significant impacts or any substantial increase in the severity of an impact identified in the Final SEIR. The impacts of the Project are significantly reduced based on the setting and footprint of the Project in the context of the regional plans (the Southern Subregion HCP and SAMP) that provide for a combination of habitat preservation and development, including infrastructure, as described earlier in this Addendum.

Conclusion for Biological Resources: The Tesoro Extension Project would not result in significant individual or cumulative effects not discussed in the Final SEIR. In addition, Project impacts would not be more severe, new, or different and no previously rejected mitigation measures are found to be feasible in comparison to the analysis of the Preferred Alternative/A7C-FEC-M between Oso Parkway and Cow Camp Road within the Final SEIR.

<u>Cultural Resources</u>. The Final SEIR included an analysis of potential impacts to historic, archaeological, and paleontological resources. The Final SEIR concluded that with mitigation, the Preferred Alternative/A7C-FEC-M would not result in adverse impacts to historic or archaeological resources. Several archaeological sites within the Preferred Alternative/A7C-FEC-M study area between Oso Parkway and Cow Camp Road will be avoided. In addition, mitigation measures provided within the Final SEIR minimized impacts to a level below significance. No historical resources were determined to be present along the Preferred Alternative/A7C-FEC-M between Oso Parkway and Cow Camp Road. The results of the paleontological resources survey within the Final SEIR remain confidential to prevent vandalism. However, it was determined that potential impacts to paleontological resources could occur based on the geologic formations beneath the site. The Final SEIR also included mitigation measures to reduce paleontological impacts to a level below significance.

As noted above, the Project generally follows the same alignment as the Preferred Alternative/A7C-FEC-M, with minor alterations to avoid impacts to existing uses and/or surface waters. There are five previously recorded archaeological sites within the disturbance limits. Three of the sites have been determined to not be significant resources for the purposes of CEQA (and determined not eligible for listing on either the National Register of Historic Places or the California Register of Historical Resources). The remaining two resources were determined eligible for listing on the National Register (and thereby for the California Register) under Criterion D. One of these sites is wholly outside the area of direct impact for the Project and would not be affected by the proposed Project and would be protected with the establishment of an environmentally sensitive area (ESA). A small portion of the remaining site extends into the Project site. Work conducted through an Extended Phase I analysis for the Preferred Alternative/A7C-FEC-M demonstrated that the portion of this site that extends into the disturbance limit is not a contributing element of the overall site (it is highly disturbed because the portion that extends into the site is the alluvial flow from the upland archaeological site). The eligible portions of this site are outside of the Project disturbance limits, and would be protected as part of the established ESA.

Portions of the Project area are considered sensitive in relation to paleontological resources due to underlying geologic formations.<sup>6</sup> During construction, there is potential for the destruction of fossils (non-renewable, limited resources), damage to fossils during grading, destruction of rock units (non-

February 2013 3-6 Environmental Analysis

<sup>&</sup>lt;sup>4</sup> Historic Property Survey Report, Tesoro Extension Project, LSA Associates, Inc.

<sup>&</sup>lt;sup>5</sup> Archaeological Survey Report, Tesoro Extension Project, LSA Associates, Inc.

<sup>6</sup> Paleontological Resources Identification and Evaluation Report, Tesoro Extension Project, LSA Associates, Inc.

Addendum to the SOCTIIP Final SER Cocument No. 6
Tesoro Extension Project

Item No. 9

renewable, limited resources) in the study area, loss of contextual data associated with fossils and loss of associations between fossils. During operations, potential indirect adverse impacts are associated with the provision of access to currently inaccessible areas of Orange County, thereby increasing human presence and potential for damage to paleontological resources and/or unauthorized collecting of resources.

However, as shown in <u>Appendix A, Applicable Mitigation Measures/ Commitments/ Conditions</u>, a similar range of mitigation measures as for the Preferred Alternative/A7C-FEC-M, minimizing impacts to paleontological resources within the Final SEIR, would be applicable to the Tesoro Extension Project. These measures include preparation of a Paleontological Mitigation Plan (PMP) in accordance with Caltrans standards. The PMP would include requirements for construction worker training, preconstruction surveys, monitoring, and resource recovery measures. Since the design characteristics of the Project and the Preferred Alternative/A7C-FEC-M between Oso Parkway and Cow Camp Road are substantially the same, paleontological impacts are anticipated to be similar and mitigation measures would reduce impacts to a level below significance.

Additionally, approximately half of the proposed Project site is located within areas approved for development under the RMV Ranch Plan (PAs 2N and 2S). Development associated with the Ranch Plan would occur with or without implementation of the Tesoro Extension Project.

Conclusion for Cultural Resources: The Tesoro Extension Project would not result in significant individual or cumulative effects not discussed in the Final SEIR. In addition, Project impacts would not be more severe, new, or different and no previously rejected mitigation measures are found to be feasible in comparison to the analysis of the Preferred Alternative/A7C-FEC-M between Oso Parkway and Cow Camp Road within the Final SEIR.

Geology and Soils. The analysis within the Final SEIR for geology and soils indicates that the Preferred Alternative/A7C-FEC-M would not result in adverse impacts after mitigation related to temporary construction impacts, earthquake damage, destruction of a unique geologic feature, exposure of people or structures to an increased hazard of landslide or mudslide, exposure of structures to potential damage from expansive or collapsible soil, increased soil erosion above natural conditions or exposure of structures to a potential for distress due to foundation settlement or subsidence.

The Tesoro Extension Project would not result in additional impacts to geology and soils beyond those identified in the Final SEIR. As described in Section 2.0, Project Description, minor design alterations have been incorporated into the Project to avoid impacts to existing uses and/or surface waters. These minor design alterations would result in a slight shift in grading activities in comparison to the Preferred Alternative/A7C-FEC-M. However, this shift in grading would not result in any new or increased geological impacts as geological conditions are expected to be similar. It is anticipated that the Tesoro Project would result in a total of approximately 5.6 million cubic yards of excavation and 5.5 million cubic yards of remedial grading. Since the Tesoro Extension Project and the Preferred Alternative/A7C-FEC-M generally follow the same alignment, share similar design characteristics, and would require a similar construction methodology, it is expected that earthwork quantities would be similar between Oso Parkway and Cow Camp Road. Similar geologic conditions would be encountered during construction and the long-term use (extension of the SR 241) would remain the same.

<sup>&</sup>lt;sup>7</sup> Personal communication between P. Bopp, F/ETCA, and R. Beck. RBF Consulting, December 10, 2012.

Jussupported Document No. 4

### Addendum to the SOCTIIP Final SER Rocument No. 6 Tesoro Extension Project

The primary concern in regards to geology, soils, seismicity, and topography is related to long-term operations. The Project would have a minimal potential to result in construction-related geological hazards. The primary short-term concern would be due to erosion and sedimentation during the construction phase, when new cut and fill slopes and other graded areas would be exposed to wind and water. The construction phase impacts will be mitigated as described in <u>Appendix A</u>. The proposed Project would not result in new or increased impacts pertaining to faulting, seismic ground shaking or seismic-related ground failure, landslides, soil erosion, and unstable geologic units than those described in the Final SEIR.

While minor design alterations have been incorporated into the Project, the overall change in the geological characteristics of the vicinity would not be substantial. The proposed alignment may be shifted slightly to the east to avoid impacts to an existing irrigation reservoir currently utilized on the RMV, and would be shifted to the west near the southerly terminus of the Project would occur in order to avoid impacts to an earthen streambed. The areas affected by these minor design alterations are similar to the Preferred Alternative/A7C-FEC-M and are void of any unique geological characteristics that would alter the conclusions reached within the Final SEIR.

As described in the Final SEIR, approximately half of the proposed Project site is located within an areas approved for development under the RMV Ranch Plan (PAs 2N and 2S). Development associated with the Ranch Plan would occur with or without implementation of the Tesoro Extension Project.

Conclusion for Geology and Soils: The Tesoro Extension Project would not result in significant individual or cumulative effects not discussed in the Final SEIR. In addition, Project impacts would not be more severe, new, or different and no previously rejected mitigation measures are found to be feasible in comparison to the analysis of the Preferred Alternative/A7C-FEC-M between Oso Parkway and Cow Camp Road within the Final SEIR.

<u>Greenhouse Gas Emissions</u>. At the time of certification of the Final SEIR, GHG emissions were not part of the required CEQA analysis. Effective March 18, 2010, the State adopted amendments to the CEQA Guidelines requiring the analysis and mitigation of the effects of GHG emissions in draft CEQA documents.

Recent case law regarding the analysis of GHG found that GHG emissions and global climate change are not "new information" since these effects have been generally known for quite some time (even though previously not a listed topic in the CEQA Guidelines Appendix G). Therefore, for this Project, would not be considered new information pursuant to CEQA, Public Resources Code Section 21166, for which recirculation is required, if the analysis demonstrates no new significant impact or increased severity of an impact. A detailed analysis is provided within the Tesoro Extension Project Air Quality Assessment, and is summarized below.

### Operational Emissions

Climate change refers to long-term changes in temperature, precipitation, wind patterns, and other elements of the earth's climate system. An ever-increasing body of scientific research attributes these climatological changes to greenhouse gases (GHGs), particularly those generated from the production and use of fossil fuels. An individual project does not generate enough GHG emissions to significantly influence global climate change. Rather, global climate change is a cumulative impact. This means that a project may participate in a potential impact through its incremental contribution combined with the

Ju Sep porting Document No. 4 Item No. 9

### Addendum to the SOCTIIP Final SEIR Ocument No. 6 Tesoro Extension Project

contributions of all other sources of GHG.<sup>8</sup> In assessing cumulative impacts, it must be determined if a project's incremental effect is "cumulatively considerable" (refer to CEQA Guidelines sections 15064[h][1] and 15130). To make this determination the incremental impacts of the project must be compared with the effects of past, current, and probable future projects. The GHG emissions analysis is based on traffic data from the *Tesoro Extension Project Traffic Study*, prepared by Stantec, Inc. This data consists of regional traffic volumes and includes growth from past, current, and probable projects.

The AB 32 Scoping Plan contains the main strategies California will use to reduce GHG emissions. As part of its supporting documentation for the AB 32 Scoping Plan, CARB released the GHG inventory for California (forecast last updated October 28, 2010). The forecast is an estimate of the emissions expected to occur in year 2020 if none of the foreseeable measures included in the AB 32 Scoping Plan were implemented. The base year used for forecasting emissions is the average of statewide emissions in the GHG inventory for years 2006, 2007, and 2008.

VMT for Existing, Opening Year (2015), and Horizon Year (2035) No Build and With Project scenarios are depicted in <u>Table 3</u>, <u>Summary of Vehicle Miles Traveled and Vehicle Hours Traveled</u>. The Opening Year scenario addresses conditions soon after the anticipated opening of the Project. The Horizon Year scenario is a long-range cumulative time frame, consistent with the horizon year used for transportation planning in Orange County and the recently adopted 2012-2035 Southern California Association of Governments (SCAG) Regional Transportation Plan/Sustainable Communities Strategy (RTP/SCS). <u>Table 3</u> includes data within the regional area beyond the Project limits, including freeways, arterial roads, and collector streets. As indicated in <u>Table 3</u>, daily VMT for the proposed Project would generally decrease when compared to No Build conditions for both the opening year and the horizon year. Based on the Tesoro Extension Project Traffic Study, prepared by Stantec Inc., total daily VHT would be 322,263.4 during the Opening Year With Project scenario and 387,538.5 during the 2035 With Project scenario. Both the Opening Year and Horizon Year With Project scenarios would result in improvements in VHT when compared to No Build conditions.

Table 4, *Daily Greenhouse Gas Emissions* depicts the estimated future emissions from vehicles traveling within the Project study area (i.e., the regional area surrounding the Project limits, including freeways, arterial roads, and collector streets). The study area for this analysis includes all or portions of Rancho Santa Margarita, Mission Viejo, San Juan Capistrano, San Clemente, Dana Point, and unincorporated Orange County. As shown in Table 4, the existing VMT in the study area generates 7,216 tons per day of carbon dioxide (CO<sub>2</sub>). CO<sub>2</sub> emissions would increase during the Opening Year and Horizon Year scenarios due to VMT growth in the region. Table 4 also indicates that emissions would decrease during the with Project conditions compared to No Build conditions due to the decrease in VMT with the Build Scenario. If the further emissions improvements under AB 1493 (Low Carbon Fuel Standard) were included, the Project would have an even greater decrease in CO<sub>2</sub> emissions.

<sup>&</sup>lt;sup>8</sup> This approach is supported by the AEP: Recommendations by the Association of Environmental Professionals on How to Analyze GHG Emissions and Global Climate Change in CEQA Documents, March 5, 2007, as well as the SCAQMD (Chapter 6: The CEQA Guide, April 2011) and the US Forest Service (Climate Change Considerations in Project Level NEPA Analysis, July 13, 2009).

Table 3
Summary of Vehicle Miles Traveled and Vehicle Hours Traveled

Peak	Non Peak	Total
7,367,237.3	6,456,223.4	13,823,460.7
7,864,644.4	6,919,588.5	14,784,188.2
7,866,988.6	6,917,141.1	14,784,129.7
0.03%	-0.04%	0.00%
9,467,047.4	8,432,187.5	17,899,234.9
9,459,865.7	8,420,485.6	17,880,351.3
-0.08%	-0.14%	-0.11%
167,003.4	134,521.0	301,524.4
178,324.6	144,106.0	322,430.6
178,251.5	144,011.9	322,263.4
-0.04%	-0.07%	-0.05%
241,171.5	174,766.1	388,937.6
213,289.6	174,248.9	387,538.5
-0.41%	-0.30%	-0.36%
	7,367,237.3 7,864,644.4 7,866,988.6 0.03% 9,467,047.4 9,459,865.7 -0.08% 167,003.4 178,324.6 178,251.5 -0.04% 241,171.5 213,289.6	7,367,237.3 6,456,223.4 7,864,644.4 6,919,588.5 7,866,988.6 6,917,141.1 0.03% -0.04% 9,467,047.4 8,432,187.5 9,459,865.7 8,420,485.6 -0.08% -0.14%  167,003.4 134,521.0 178,324.6 144,106.0 178,251.5 144,011.9 -0.04% -0.07% 241,171.5 174,766.1 213,289.6 174,248.9

Table 4
Daily Greenhouse Gas Emissions

	CO <sub>2</sub> 1, 2	CO <sub>2</sub> (Pavley I + LCFS) 1,2
Scenario	tons/day	tons/day
Existing	7,216	6,953
Opening Year (2015)		
No Build	7,717	6,919
With Project	7,717	6,919
Difference from Existing (Percent Change)	501 (6.95%)	-34 (-0.49%)
Difference from No Build (Percent Change)	0 (0%)	0 (0%)
Horizon Year (2035)		
No Build	9,755	6,766
With Project	9,745	6,759
Difference from Existing (Percent Change)	2,529 (35.05%)	-194 (-2.80%)
Difference from No Build (Percent Change)	-10 (-0.11%)	-7 (-0.11%)
CO <sub>2</sub> = carbon dioxide; LCFS = Low Carbon Fuel Standard		
Notes:		
<ol> <li>Emissions calculated using EMFAC2011.</li> </ol>		
2. Based on traffic volumes provided by Stantec, Inc.		

### Construction Emissions

The Project may also result in GHG emissions during the construction process. Construction GHG emissions may include emissions produced as a result of material processing, on-site construction equipment, and truck/passenger vehicle trips to and from the Project site. As noted above under the discussion for Air Quality impacts, the Preferred Alternative/A7C-FEC-M and the Project generally follow the same alignment through the RMV and share similar design characteristics. Construction emissions due to activities within the Project site are expected to be similar since the construction

### Addendum to the SOCTIII Print Sign Rocument No. 6 Tesoro Extension Project

methodology associated with the Project would be substantially the same as the Preferred Alternative/A7C-FEC-M (e.g., similar design, topography, geologic conditions, and equipment). Earthwork quantities associated with the Project are expected to be balanced, and haul trip lengths would be substantially reduced in comparison to the Preferred Alternative/A7C-FEC-M due to the shorter length of the proposed extension. Moreover, mitigation for construction-related air quality impacts within the Final SEIR would remain applicable to the Tesoro Extension Project; refer to Appendix A, Applicable Mitigation Measures/Commitments/Conditions.

### CEQA Conclusion

While construction activities would result in a slight increase in GHG emissions during construction, operational emissions during the proposed Project conditions would decrease from the No Build conditions by 0.11 percent (approximately 10 tons per day) during the 2035 horizon year. As described above, the proposed Project would reduce existing and forecast deficiencies and congestion on I-5 and the surrounding arterial network. Additionally, as depicted in <u>Table 3</u>, VMT and VHT would decrease with the implementation of the proposed Project. As shown in <u>Table 4</u>, emissions would also be reduced with the implementation of the Pavley fuel standards.

The proposed Project is a transportation infrastructure facility that would reduce existing and forecast deficiencies and congestion on I-5 and the surrounding arterial network, implement a TCM project adopted by SCAG, and reduce vehicle hours traveled in the Project area. The proposed Project would result in slightly beneficial impacts in regards to GHG emissions. The Project would result in a reduction in congestion on I-5 and on the arterial network and local circulation system in south Orange County, and is forecast to decrease CO<sub>2</sub> emissions by 0.11 percent (approximately 10 tons per day) in comparison to the No Build condition.

As stated above, the proposed Project is included in the SCAG SCS to reduce GHG emissions from passenger vehicles. The Project is programmed in the RTP (RTP ID ORA052 and FTIP ID ORA052) and is therefore recognized as an improvement project that would improve transportation operations in the region. The proposed Project would reduce congestion and provide better traffic flow through Project area. The 2012 RTP/SCS includes programs, policies, and measures to address air emissions, including GHGs. RTP/SCS measures that help mitigate air emissions, including GHG emissions, are comprised of strategies that reduce congestion, increase access to public transportation, improve air quality, and enhance coordination between land use and transportation decisions.

The proposed Project is located within the unincorporated County of Orange, which does not have an Orange County specific applicable plan, policy, or regulation adopted for the purpose of reducing GHG emissions. Therefore, the proposed Project neither conflicts with a locally adopted plan, policy, or regulation pertaining to GHGs, nor does it impede the state from meeting its AB 32 obligations. The proposed Project is included in the SCAG region's SCS required under SB 375 to reduce GHG emissions from passenger vehicles. The SCS integrates land use and transportation strategies to achieve CARB GHG emissions reduction targets. The SCS includes the proposed Project in its transportation network designed to reduce regional GHG emissions, and the population and employment growth served by the proposed Project is assumed in the SCS. Additionally, the proposed Project is included within the RTP/SCS as Transportation Control Measure (TCM)-01. TCMs are projects that implementing strategies to reduce congestion and emissions from on–road mobile sources. The FCAA Section 108 (f) identifies the types of projects that are eligible to be TCMs. The SR 241 Toll Road Project has been designated as a TCM in all RTPs since 1991, and all AQMPs since 1994. As the

### Addendum to the SOCTIIP Final Space Rocument No. 6 Tesoro Extension Project

Project is consistent with the RTP and SCS adopted by SCAG pursuant to SB 375, it is consistent with a plan adopted to reduce GHG emissions.

As such, the proposed Project would result in a less than significant impact in regards to GHG emissions and consistency with applicable plans, policies, and regulations.

In addition, as described in the Final SEIR, approximately half of the Project site is located within areas approved for development under the RMV Ranch Plan (PAs 2N and 2S). Development associated with the Ranch Plan would occur with or without implementation of the Tesoro Extension Project.

Conclusion for Greenhouse Gas Emissions: The Tesoro Extension Project would not result in significant impacts related to the emission of GHGs. The analysis presented above does not represent new information pursuant to CEQA, Public Resources Code Section 21166.

Hazards and Hazardous Materials. The Final SEIR included an analysis of the Preferred Alternative/A7C-FEC-M's impacts related to hazards and hazardous materials, and concluded that all impacts would be mitigated to a level below significance. Based on the hazardous materials analysis within the Final SEIR, no documented hazardous materials sites were determined to exist along the Preferred Alternative/A7C-FEC-M alignment between Oso Parkway and Cow Camp Road.

As noted above, the Preferred Alternative/A7C-FEC-M and the proposed Project generally follow the same alignment and encounter similar existing conditions in relation to hazardous materials. Based upon the Project's Initial Site Assessment (which considers the minor design alterations incorporated into the Project), no known hazardous materials sites were found to occur along the Project site upon review of governmental hazardous materials records. In addition, site reconnaissance indicates that no Recognized Environmental Conditions (REC) were found to exist within Project site boundaries. Impacts are anticipated to be similar and applicable mitigation measures within the Final SEIR would also apply to the Tesoro Extension Project. The Project would not involve the routine use or disposal of large quantities of hazardous materials, and would not interfere with the implementation of an emergency response or emergency evacuation plan. The Project would provide additional access facilitate emergency response or evacuation.

In addition, approximately half of the proposed Project site is located within areas approved for development under the RMV Ranch Plan (PAs 2N and 2S). Development associated with the Ranch Plan would occur with or without implementation of the Tesoro Extension Project.

Conclusion for Hazards and Hazardous Materials: The Tesoro Extension Project would not result in significant individual or cumulative effects not discussed in the Final SEIR. In addition, Project impacts would not be more severe, new, or different and no previously rejected mitigation measures are found to be feasible in comparison to the analysis of the Preferred Alternative/A7C-FEC-M between Oso Parkway and Cow Camp Road within the Final SEIR.

Hydrology and Water Quality. Based on analysis of hydrology and floodplain impacts within the Final SEIR, the Preferred Alternative/A7C-FEC-M included PDFs between Oso Parkway and Cow Camp Road that minimized impacts to floodplains, waterways, and hydrologic systems to a level below significance. In addition, impacts related to water quality were determined to be less than significant due to the incorporation of various water quality PDFs, which included various BMPs such as bioswales and biostrips, Austin Sand Filters and permeable friction overlay.

Item No. 9 Addendum to the SOCTIIP Final SEIR ocument No. 6

### **Tesoro Extension Project**

The Project would not result in additional impacts to hydrology and water quality beyond those identified in the Final SEIR. As noted above, minor design alterations have been incorporated into the Project to avoid impacts to existing uses and/or surface waters. These minor design alterations would result in a slight shift in grading activities in comparison to the Preferred Alternative/A7C-FEC-M. It is anticipated that the Project would result in a total of approximately 5.6 million cubic yards of excavation and 5.5 million cubic yards of remedial grading. Since the Tesoro Extension Project and the Preferred Alternative/A7C-FEC-M generally follow the same alignment, share similar design characteristics, and would require a similar construction methodology, it is expected that earthwork quantities would be similar between Oso Parkway and Cow Camp Road. Similar hydrological conditions would be encountered during construction and the long-term use (extension of the SR 241) would remain the same.

Based upon the Runoff Management Plan (RMP) prepared for the Project, the Tesoro Extension Project would include a similar range of PDFs/BMPs to provide adequate drainage and minimize potential water quality impacts, such as extended detention basins, bioswales, and flow splitters.9 However, additional PDFs/BMPs that were not proposed as part of the Preferred Alternative/A7C-FEC-M are included in the Tesoro Extension Project, such as Austin Sand Filters and the use of permeable pavement throughout the entire alignment. These additional features are anticipated to result in less runoff and reduced impacts in comparison to the Final SEIR as the use of Austin Sand Filters and permeable pavement was not proposed. The Project would continue to be subject to applicable water quality regulations, which include coverage under the NPDES Construction General Permit and preparation of a Storm Water Pollution Prevention Plan (SWPPP). Moreover, the proposed Project would include a range of on- and off-site drainage facilities that would adequately convey storm water through the Project area, and would maintain pre-project hydrologic conditions in the downstream offsite tributaries.

While minor design alterations have been incorporated into the Project, the overall change in hydrology/water quality impacts would not be substantial. The proposed alignment may be shifted slightly to the east to avoid impacts to an existing irrigation reservoir currently utilized on the RMV, and would be shifted to the west near the southerly terminus of the Project would occur in order to avoid impacts to an earthen streambed. The areas affected by these minor design alterations are similar to the Preferred Alternative/A7C-FEC-M and are void of any unique development, topography, or other characteristics that would alter the conclusions reached within the Final SEIR. The updated RMP prepared for the Project addressed these minor design alterations and determined that the PDFs noted above would be sufficient to meet existing water quality standards.

In addition, as described in the Final SEIR approximately half of the proposed Project site is located within areas approved for development under the RMV Ranch Plan (PAs 2N and 2S). Development associated with the Ranch Plan would occur with or without implementation of the Tesoro Extension Project.

Conclusion for Hydrology and Water Quality: The Tesoro Extension Project would not result in significant individual or cumulative effects not discussed in the Final SEIR. In addition, Project impacts would not be more severe, new, or different and no previously rejected mitigation measures are found to be feasible in comparison to the analysis of A7C-FEC-M between Oso Parkway and Cow Camp Road within the Final SEIR.

<sup>9</sup> Runoff Management Plan, 241 Tesoro Extension Project, Saddleback Constructors.

Addendum to the SOCTHP Final SER Pocument No. 6
Tesoro Extension Project

Land Use and Planning. The analysis of land use and planning impacts related to the Preferred Alternative/A7C-FEC-M within the Final SEIR concluded that impacts in regards to land use and planning would be less than significant. The Tesoro Extension Project would not result in any new or increased land use impacts in comparison to A7C-FEC-M between Oso Parkway and Cow Camp Road.

In addition, the Project would not result in conflicts with existing or proposed land uses in the Project area. The Project generally follows the same alignment as A7C-FEC-M and has been designed to avoid conflicts with future development under The Ranch Plan. The County of Orange approved The Ranch Plan in November 2004, after the publication of the SOCTIIP Draft SEIR. The Ranch Plan depicted an alignment of the SR 241 extension as shown on the MPAH; however, the EIR for The Ranch Plan acknowledged that if another alignment is selected, the development plan would accommodate the selected alignment. The Ranch Plan was approved at a General Plan or conceptual level plan, with development areas shown as "bubbles" with no grading plan or placement of residential units or buildings. Development on the Ranch will not occur without additional, more detailed planning through an Area Plan process with the County of Orange. The future Area Plans can site development away from the Tesoro Extension Project while staying within the development bubbles. Thus, no conflicts with The Ranch Plan would occur under the proposed Project, and no disruption or division of future development would occur. Moreover, mitigation within the Final SEIR would remain applicable Tesoro Extension Project; refer Appendix Applicable. to Measures / Commitments / Conditions.

While minor design alterations have been incorporated into the Project, the overall change in the land use characteristics of the vicinity would not be substantial. The proposed alignment may be shifted slightly to the east to avoid impacts to an existing irrigation reservoir currently utilized on the RMV, and would be shifted to the west near the southerly terminus of the Project would occur in order to avoid impacts to an earthen streambed. The areas affected by these minor design alterations are similar to the Preferred Alternative/A7C-FEC-M and are and would not alter the conclusions reached within the Final SEIR.

Additionally, as described in the Final SEIR, approximately half of the proposed Project site is located within areas approved for development under the RMV Ranch Plan (PAs 2N and 2S). Development associated with the Ranch Plan would occur with or without implementation of the Tesoro Extension Project.

Conclusion for Land Use and Planning: The Tesoro Extension Project would not result in significant individual or cumulative effects not discussed in the Final SEIR. In addition, Project impacts would not be more severe, new, or different and no previously rejected mitigation measures are found to be feasible in comparison to the analysis of the Preferred Alternative/A7C-FEC-M between Oso Parkway and Cow Camp Road within the Final SEIR.

Mineral Resources. The analysis of mineral resources within the Final SEIR concluded that the Preferred Alternative/A7C-FEC-M would not result in significant impacts between Oso Parkway and Cow Camp Road. The Final SEIR identified the availability of mineral resources in San Juan Creek; however, the Tesoro Extension Project would not affect these resources, since it would terminate at Cow Camp Road and would not extend to, or impact, San Juan Creek.

The proposed Project and associated minor design alterations would not result in additional impacts to mineral resources beyond those identified in the Final SEIR. The Project study area is not located within an area of known mineral resources, either of regional or local value; the Final SEIR did not

Jusepporting Document No. 4 Item No. 9

### Addendum to the SOCTHIP Final SELECTION No. 6 Tesoro Extension Project

identify any impacts to mineral resources; therefore, mitigation was not required. Similar to the Preferred Alternative/A7C-FEC-M, the proposed changes would not result in the loss of availability of a known mineral resource or mineral resource recovery site.

In addition, approximately half of the proposed Project site is located within areas approved for development under the RMV Ranch Plan (PAs 2N and 2S). Development associated with the Ranch Plan would occur with or without implementation of the Tesoro Extension Project.

Conclusion for Mineral Resources: The Tesoro Extension Project would not result in significant individual or cumulative effects not discussed in the Final SEIR. In addition, Project impacts would not be more severe, new, or different and no previously rejected mitigation measures are found to be feasible in comparison to the analysis of the Preferred Alternative/A7C-FEC-M between Oso Parkway and Cow Camp Road within the Final SEIR.

Noise. The Final SEIR analyzed the Preferred Alternative/A7C-FEC-M's potential for noise impacts due to construction and long-term operations. The Final SEIR determined that the Preferred Alternative/A7C-FEC-M would not result in significant short-term or long-term impacts upon implementation of required mitigation measures. The Final SEIR determined that construction impacts would be less than significant with adherence to mitigation measures, and since impacts would be temporary and no nighttime construction would occur. On a long-term basis, the Final SEIR determined that the Preferred Alternative/A7C-FEC-M would not result in significant impacts as there would be no exceedance of Community Noise Equivalent Level (CNEL) criteria.

The Tesoro Extension Project is not expected to result in new or increased noise impacts in comparison to the analysis provided in the Final SEIR. As noted above, the Preferred Alternative/A7C-FEC-M and the Project generally follow the same alignment through the RMV and share similar design characteristics. Construction noise due to activities within the Project site are expected to be similar since the construction methodology associated with the Project would be substantially the same (e.g., similar design, topography, geologic conditions, and equipment). Mitigation in the Final SEIR requiring limits on days/hours of construction, maintenance and muffling of construction equipment, coordination with affected schools (including Tesoro High School), use of approved haul routes, and provision of a noise complaint office would remain applicable. No nighttime construction would be required for the Project.

On an operational basis, background conditions and traffic volumes identified in the Final SEIR have not substantially changed. The proposed Project is not expected to result in design or operational changes that would result in additional stationary or roadway noise that would substantially alter conclusions within the Final SEIR. The only sensitive receptor immediately surrounding the Project site is Tesoro High School. Under the Project, a noise barrier may be required adjacent to Tesoro High School, consistent with mitigation provided in the Final SEIR. The requirement for a noise barrier would be determined based on the Noise Abatement Criteria (NAC) within the Caltrans Traffic Noise Analysis Protocol (May 2011) and specified within 23 CFR 772.

Noise abatement was considered for the receptor per FHWA/Caltrans requirements. It was determined that a barrier with a height greater than 10' would provide 5 dBA of noise reduction and comply with the FHWA/Caltrans feasibility requirement. However, FHWA/Caltrans criteria require the barrier to cost less than \$55,000 per benefited dwelling unit. For non-residential uses each 100 feet of frontage is equivalent to one dwelling unit. Tesoro High School has approximately 2,000 feet of frontage along the Project. Therefore, the maximum reasonable cost for the barrier is \$1,155,000. The required barrier

Jusepporting Document No. 4
Item No. 9

Addendum to the SOCTIII Final SER Occument No. 6
Tesoro Extension Project

would need to be approximately 3,700 feet long and the preliminary estimated cost exceeds \$2,000,000 for a 10-foot high wall. While the barrier cost exceeds the reasonable cost limits per FHWA/Caltrans policies, to assess the reasonableness of the barrier consistent with FHWA/Caltrans procedures this finding will be officially documented in a Noise Abatement Decision Report (NADR). This evaluation procedure was also included in Mitigation Measures N-7, N-8 and NC-1 of the Final SEIR. However, the evaluation of whether the barrier is needed has been completed prior to approval of the Project, rather than final design or during construction to ensure full evaluation and disclosure of possible impacts associated with a sound barrier if one had been required. Consistent with what was analyzed in the Final SEIR for the Preferred Alternative/A7C-FEC-M alternative, the Project will not result in a significant noise impact based on Caltrans/FHWA criteria.

The County of Orange has established outdoor and indoor noise standards applicable to schools and are presented in Tables VIII-2 and VIII-3 of the Orange County Noise Element (2005). The standards are presented in terms of the Leq(t). That is the A-weighted equivalent sound level averaged over a period of "t" hours defined to match the hours of operation of the given use. For a school, the interior noise standard is an Leq(10) of 45 dBA and the exterior standard is an Leq(10) of 65 dBA. The noise modeling shows that the future unabated peak hour Leq(h) is projected to be 60 dBA or less on the school grounds. Buildings complying with modern energy efficiency standards provide at least 20 dB of outdoor-to-indoor noise reduction. Therefore, peak hour indoor Leq(h) noise levels will be less than 40 dBA. The Leq(10) is less than the peak hour Leq(h). Therefore, future noise levels at the school will not exceed the County of Orange Noise Standards and the Project will not result in a significant noise impact based on local noise policies.

Conclusion for Noise: The Tesoro Extension Project would not result in significant individual or cumulative effects not discussed in the Final SEIR. In addition, Project impacts would not be more severe, new, or different and no previously rejected mitigation measures are found to be feasible in comparison to the analysis of the Preferred Alternative/A7C-FEC-M between Oso Parkway and Cow Camp Road within the Final SEIR.

Population and Housing. Analysis within the Final SEIR concluded that the Preferred Alternative/A7C-FEC-M could potentially contribute to impacts relating to facilitating or supporting growth in the study area. The facilitated growth, in and of itself, is not an adverse impact. However, the effects of this facilitated growth could result in impacts on a variety of areas, including agricultural resources, hydrology/drainage, water quality, air quality, noise, biological resources, aesthetics, cultural resources, recreation, mineral resources, public services, and utilities and services. The Final SEIR concluded that the displacement of housing or people would not occur, since none exists between Oso Parkway and Cow Camp Road.

While the Tesoro Extension Project would provide transportation infrastructure and serve local and regional traffic needs, it would not result in substantial growth-potential effects. The RMV is the only reasonably foreseeable development proposed in the site vicinity. Within the RMV property, the alignment passes through PAs 2N and 2S, where residential development is proposed, consistent with the approved Ranch Plan; refer to Figure 7. The Project's growth-potential effects would occur within the overall distribution and intensity of development approved by the County under the proposed RMV plan. RMV's plans show circulation elements with and without an extension of the SR 241 Toll Road and the development areas in the land use plan do not shift, intensify or change under the with and without scenario. The buildout of RMV would occur with or without the Project, and The Ranch Plan's growth inducing effects have been previously analyzed within the EIR prepared for the RMV Ranch

Jusepporting Document No. 4 Item No. 9

Addendum to the SOCTIII FINAL SELECTION No. 6
Tesoro Extension Project

Plan that was certified by the County in 2004. Other opportunities for future growth within the Project area beyond the RMV are limited. As such, the Project would not result in growth inducing impacts. Additionally, the Project would not result in the loss of existing housing or displacement of residents. The Ranch Plan depicted an alignment of the SR 241 extension as shown on the MPAH; however, the EIR for The Ranch Plan acknowledged that if another alignment is selected, the development plan would accommodate the selected alignment. The Ranch Plan was approved at a General Plan or conceptual level plan, with development areas shown as "bubbles" with no grading plan or placement of residential units or buildings. Development on the Ranch will not occur without additional, more detailed planning through an Area Plan process with the County of Orange. The future Area Plans can site development away from the Tesoro Extension Project while staying within the development bubbles. In addition, F/ETCA and RMV have been coordinating on the Tesoro Extension Project as it relates to RMV's approved development. As noted on Figure 3, these minor design alterations include a potential maximum shift of 500 feet for a distance of approximately 2,500 linear feet to the east to avoid impacts to an existing irrigation reservoir currently utilized by RMV. In addition, a slight shift of approximately 800 feet to the west for a distance of approximately 4,500 linear feet near the southerly terminus of the Project would occur in order to avoid impacts to an earthen streambed. Thus, no conflicts with The Ranch Plan would occur under the proposed Project, and no disruption or division of future development would occur.

In addition, as described in the Final SEIR, approximately half of the proposed Project site is located within areas approved for development under the RMV Ranch Plan (PAs 2N and 2S). Development associated with the Ranch Plan would occur with or without implementation of the Tesoro Extension Project.

Conclusion for Population and Housing: The Tesoro Extension Project would not result in significant individual or cumulative effects not discussed in the Final SEIR. In addition, Project impacts would not be more severe, new, or different and no previously rejected mitigation measures are found to be feasible in comparison to the analysis of the Preferred Alternative/A7C-FEC-M between Oso Parkway and Cow Camp Road within the Final SEIR.

<u>Public Services</u>. The Final SEIR included an analysis of the Preferred Alternative/A7C-FEC-M's potential impacts related to public services. The Final SEIR concluded that no significant impacts to public services would occur, and identified a range of mitigation measures to minimize impacts to below significance.

The proposed Project would not result in additional impacts to public services beyond those identified in the Final SEIR. As noted above, the RMV is the only reasonably foreseeable development proposed in the site vicinity. Within the RMV property, the alignment passes through PAs 2N and 2S, where residential and/or commercial development have been approved. The Project's growth-potential effects would occur within the overall distribution and intensity of development approved by the County under the proposed RMV plan. RMV's plans show circulation elements with and without an extension of the SR 241 Toll Road and the development areas in the land use plan do not shift, intensify or change under the with and without scenario. The buildout of RMV would occur with or without the Project, and The Ranch Plan's growth inducing effects have been previously analyzed within the EIR prepared for the RMV Ranch Plan that was certified by the County in 2004. Other opportunities for future growth within the Project area beyond the RMV are limited. As such, the Project would not result in growth inducing impacts that would result in additional demand for public services. Thus, demand for fire protection, law enforcement, schools, recreational services, or other public services is not expected to increase in comparison to the analysis in the Final SEIR. Generally, the Project is expected to result in

### Addendum to the SOCTIII Final SIAR Ocument No. 6 Tesoro Extension Project

beneficial impacts in regards to fire protection and law enforcement, since the Project would consist of a new roadway providing enhanced regional access for emergency vehicles.

While minor design alterations have been incorporated into the Project, there would be no change in impacts to public services in comparison to the conclusions of the Final SEIR. The proposed alignment may be shifted slightly to the east to avoid impacts to an existing irrigation reservoir currently utilized on the RMV, and would be shifted to the west near the southerly terminus of the Project would occur in order to avoid impacts to an earthen streambed. The areas affected by these minor design alterations are similar to the Preferred Alternative/A7C-FEC-M and are void of any unique features or characteristics related to public services that would alter the conclusions reached within the Final SEIR.

In addition, as described in the Final SEIR, approximately half of the proposed Project site is located within areas approved for development under the RMV Ranch Plan (PAs 2N and 2S). Development associated with the Ranch Plan would occur with or without implementation of the Tesoro Extension Project.

Conclusion for Public Services: The Tesoro Extension Project would not result in significant individual or cumulative effects not discussed in the Final SEIR. In addition, Project impacts would not be more severe, new, or different and no previously rejected mitigation measures are found to be feasible in comparison to the analysis of the Preferred Alternative/A7C-FEC-M between Oso Parkway and Cow Camp Road within the Final SEIR.

Recreation. The Final SEIR included an analysis of the Preferred Alternative/A7C-FEC-M's impacts to recreational resources, and concluded that significant and unavoidable impacts would occur in the portion of the Preferred Alternative/A7C-FEC-M south of Cow Camp Road. These significant and unavoidable impacts apply to temporary occupancy and permanent acquisition of property, short-term noise, short-term air quality and long-term visual impacts. However, these impacts would occur in areas outside of the Tesoro Extension Project alignment, south of Cow Camp Road (e.g., within Donna O'Neill Land Conservancy or recreational areas along the coast). Thus, the Final SEIR did not identify any significant effects to recreational resources for the Preferred Alternative/A7C-FEC-M between Oso Parkway and Cow Camp Road.

The proposed Project would not result in additional impacts to recreation beyond those identified in the Final SEIR. There are no public or private parks, recreational facilities, or wildlife refuges that would be directly impacted by the Project. Although Tesoro High School is located adjacent to the Project alignment and is equipped with sports fields, a swimming pool, and gymnasium, this facility is not considered accessible to the general public. In addition, the Project would not result in any adverse impacts related to these facilities on the Tesoro High School campus.

In addition, recreational facilities associated with buildout of the RMV would not be affected by the Project. The Ranch Plan was approved at a General Plan or conceptual level plan, with development areas shown as "bubbles" with no grading plan or placement of residential units or buildings. Development on the Ranch will not occur without additional, more detailed planning through an Area Plan process with the County of Orange. The future Area Plans can site development away from the Tesoro Extension Project while staying within the development bubbles. Thus, no conflicts with The Ranch Plan would occur under the proposed Project, and no impacts to proposed recreational facilities would occur.

March 16, 2015 Item No. 9 Supporting Document No. 4

Jusepporthig Document No. 4

Addendum to the SOCTIIP Final SEIR Ocument No. 6
Tesoro Extension Project

While minor design alterations have been incorporated into the Project, the overall change in the recreational characteristics of the vicinity would not be substantial. The proposed alignment may be shifted slightly to the east to avoid impacts to an existing irrigation reservoir currently utilized on the RMV, and would be shifted to the west near the southerly terminus of the Project would occur in order to avoid impacts to an earthen streambed. The areas affected by these minor design alterations are similar to the Preferred Alternative/A7C-FEC-M and are void of any existing or proposed recreational facilities that would alter the conclusions reached within the Final SEIR.

In addition, as described in the Final SEIR, approximately half of the proposed Project site is located within areas approved for development under the RMV Ranch Plan (PAs 2N and 2S). Development associated with the Ranch Plan would occur with or without implementation of the Tesoro Extension Project.

Conclusion for Recreation: The Tesoro Extension Project would not result in significant individual or cumulative effects not discussed in the Final SEIR. In addition, Project impacts would not be more severe, new, or different and no previously rejected mitigation measures are found to be feasible in comparison to the analysis of the Preferred Alternative/A7C-FEC-M between Oso Parkway and Cow Camp Road within the Final SEIR.

Transportation/Traffic. The Final SEIR included a detailed analysis of potential transportation/traffic impacts for the Preferred Alternative/A7C-FEC-M. The analysis reviewed potential impacts related to short-term construction, long-term freeway/tollway mainline operations, arterial roads, and freeway/tollway ramps. The Final SEIR determined that the Preferred Alternative/A7C-FEC-M did not result in any significant impacts in regards to long-term operations, and that no mitigation was required. However, the Final SEIR identified a significant and unavoidable impact regarding short-term construction traffic, due to the movement of construction equipment and workers to and from the site, materials movement, and diversion of traffic on existing roadways.

The Project is anticipated to result in similar short-term construction impacts in comparison to the Preferred Alternative/A7C-FEC-M between Oso Parkway and Cow Camp Road. The Project would incorporate the same range of construction traffic mitigation measures as outlined in the Final SEIR. These measures include preparation of a Construction Traffic Management Plan (CTMP), which would implement designated haul routes, notification through signage and public outreach, and construction scheduling outside of peak traffic hours, among others. In addition, since the Tesoro Extension Project and the Preferred Alternative/A7C-FEC-M generally follow the same alignment, share similar design characteristics, and would require a similar construction methodology, it is expected that earthwork quantities would be similar between Oso Parkway and Cow Camp Road, which would require a similar amount of construction equipment, workers, and materials movement. Although earthwork quantities associated with the Project are expected to be balanced, and haul trip lengths would be substantially reduced in comparison to the Preferred Alternative/A7C-FEC-M due to the shorter length of the proposed extension, it is expected that a significant and unavoidable impact would remain.

Updated traffic analysis conducted for the Project indicates that a potential impact could occur at the intersection of Antonio Parkway/La Pata Avenue and Ortega Highway. A PDF has been incorporated into the Project that would consist of the reconfiguration of the eastbound approach to the intersection to provide one through lane, a shared through/right-turn lane, and a separate right turn lane. This PDF

<sup>10</sup> Tesoro Extension Project Traffic Analysis, Stantec Inc.

Ju**Seip ១០៥៤៧** Document No. 4 Item No. 9

### Addendum to the SOCTIIP Final SER Rocument No. 6 Tesoro Extension Project

would require restriping of the eastbound approach, and no R/W acquisition would be required. Upon implementation of this PDF, long-term operational impacts related to the Tesoro Extension Project would be less than significant.

Similar to the Preferred Alternative/A7C-FEC-M, a number of beneficial effects would also occur with the Project. These beneficial effects include: 1) peak hour traffic reductions on I-5<sup>11</sup>; 2) elimination or reduction in deficiencies in the Antonio Parkway and Ortega Highway arterial corridors<sup>12</sup>; and 3) improved local and regional accessibility, resulting in reduced vehicle miles and vehicle hours traveled (refer to <u>Table 3</u>, above).

While minor design alterations have been incorporated into the Project, no changes in traffic impacts are anticipated. The proposed alignment may be shifted slightly to the east to avoid impacts to an existing irrigation reservoir currently utilized on the RMV, and would be shifted to the west near the southerly terminus of the Project would occur in order to avoid impacts to an earthen streambed. The areas affected by these minor design alterations are similar to the Preferred Alternative/A7C-FEC-M and would not affect circulation during short-term construction or long-term operations.

In addition, as described in the Final SEIR, approximately half of the proposed Project site is located within areas approved for development under the RMV Ranch Plan (PAs 2N and 2S). Development associated with the Ranch Plan would occur with or without implementation of the Tesoro Extension Project.

Conclusion for Transportation/Traffic: The Tesoro Extension Project would not result in significant individual or cumulative effects not discussed in the Final SEIR. In addition, Project impacts would not be more severe, new, or different and no previously rejected mitigation measures are found to be feasible in comparison to the analysis of the Preferred Alternative/A7C-FEC-M between Oso Parkway and Cow Camp Road within the Final SEIR.

<u>Utilities and Service Systems</u>. The Final SEIR included an analysis of the Preferred Alternative/A7C-FEC-M's potential impacts related to utilities and service systems. The Final SEIR concluded that no significant impacts to utilities and service systems would occur, and identified a range of mitigation measures to minimize impacts to below significance.

The Project would not result in additional impacts to utilities and service systems beyond those identified in the Final SEIR. There are a number of utility lines and utility facilities in the study area that may be affected, including wastewater, water, electrical, and communication facilities. During construction of the Tesoro Extension Project, utilities and service systems, which may be impacted at locations where lines and facilities are within and adjacent to the disturbance limits would be relocated or protected in place. During final design and in consultation with utility providers, a determination would be made as to which of the identified utilities would be relocated and plans for the relocations would be developed. In further consultation with utility providers, some obsolete utility facilities may be removed at the request of the provider. Utilities that are not removed or relocated would be protected in place during construction.

February 2013

<sup>11</sup> Tesoro Extension Project Traffic Analysis, Table 5-1, Stantec Inc.

<sup>12</sup> Tesoro Extension Project Traffic Analysis, page 4.3, Stantec Inc.

Jussuppo2013 Document No. 4 Item No. 9

### Addendum to the SOCTIII Final SEIR Ocument No. 6 Tesoro Extension Project

While minor design alterations have been incorporated into the Project, no change impacts to utilities and services would occur. The proposed alignment may be shifted slightly to the east to avoid impacts to an existing irrigation reservoir currently utilized for ranching activities by RMV, and would be shifted to the west near the southerly terminus of the Project would occur in order to avoid impacts to an earthen streambed. The areas affected by these minor design alterations are similar to the Preferred Alternative/A7C-FEC-M and are void of any unique development, utilities, or other characteristics that would alter the conclusions reached within the Final SEIR.

Additionally, as described in the Final SEIR, approximately half of the proposed Project site is located within areas approved for development under the RMV Ranch Plan (PAs 2N and 2S). Development associated with the Ranch Plan would occur with or without implementation of the Tesoro Extension Project.

Conclusion for Utilities and Service Systems: The Tesoro Extension Project would not result in significant individual or cumulative effects not discussed in the Final SEIR. In addition, Project impacts would not be more severe, new, or different and no previously rejected mitigation measures are found to be feasible in comparison to the analysis of the Preferred Alternative/A7C-FEC-M between Oso Parkway and Cow Camp Road within the Final SEIR.

<u>Cumulative Impacts.</u> The Final SEIR included an analysis of cumulative impacts as required under CEQA. The Final SEIR analyzed two primary categories of cumulative projects, consisting of cumulative land development projects and cumulative transportation projects. In comparison to the Tesoro Extension Project, the scope of the cumulative analysis and associated geographic range within the Final SEIR was much larger, since the SOCTIIP build alternatives generally extended substantially further south of Cow Camp Road. As noted within Table 5.4-1, Summary of Cumulative Projects and Potential Cumulative Impacts of the Final SEIR, the SOCTIIP build alternatives were determined to have the potential to result in adverse cumulative effects related to the conversion of agricultural land, cultural resources, visual resources, military resources, mineral resources, paleontological resources, landfill capacity, and recreation resources. As addressed in the Addendum, the Project does not result in any significant impacts, with the exception of visual resources. Therefore, the Project would not contribute to cumulative impacts at the same level that the Preferred Alternative/A7C-FEC-M would have done.

The proposed Project would not result in adverse cumulative impacts not previously discussed in the Final SEIR. The range and severity of cumulative impacts associated with the Project is expected to be less than or similar when compared to the Preferred Alternative/A7C-FEC-M between Oso Parkway and Cow Camp Road. As noted above, the scope and geographic range of cumulative analysis associated with the Tesoro Extension Project are substantially reduced when compared to the SOCTIIP build alternatives. In addition, since the time the Final SEIR was certified (February 2006), the economic recession has affected the rate and scale of growth and associated development activities occurring within the Project area. As a result, the overall intensity of cumulative land development projects is still within the overall projections in the Final SEIR. Although a portion of the primary land development project in the vicinity of the Project site (RMV Ranch Plan) is currently under construction, build out of the Ranch Plan was considered as part of the Final SEIR's cumulative analysis. Moreover, the Final SEIR also considered cumulative transportation projects that included regional MPAH and state highway facilities, some of which are in proximity to the Project site and could result in cumulative impacts (e.g., the La Pata Avenue Gap Closure and the I-5/Ortega Highway Interchange). As such, cumulative effects associated with these transportation facilities were also previously considered as part of the Final SEIR.

Jusepporting Document No. 4
Item No. 9

Addendum to the SOCTIII Final SEIR Cocument No. 6
Tesoro Extension Project

The proposed Project would not affect any military resources, since the Tesoro Extension would not extend through MCB Camp Pendleton. In addition, as discussed in detail within this Addendum, it has been determined that no new or more severe individual impacts would occur when comparing the Tesoro Extension Project to the Final SEIR. Due to the similar degree of individual environmental impacts and nature of cumulative land development/transportation projects in the Project vicinity, cumulative Project impacts would not be more severe, new, or different and no previously rejected mitigation measures are found to be feasible in comparison to the analysis of the Preferred Alternative/A7C-FEC-M between Oso Parkway and Cow Camp Road within the Final SEIR.

Conclusion for Cumulative Impacts: The Tesoro Extension Project would not result in significant cumulative effects not discussed in the Final SEIR. In addition, individual and cumulative Project impacts would not be more severe, new, or different and no previously rejected mitigation measures are found to be feasible in comparison to the analysis of Preferred Alternative/A7C-FEC-M between Oso Parkway and Cow Camp Road within the Final SEIR.

### 3.1 FINDINGS

As described above and outlined in <u>Table 5</u>, <u>Summary of Environmental Impacts</u>, the proposed Project would not result in new or increased impacts as compared to those that were identified in the Final SEIR. The Preferred Alternative/A7C-FEC-M alignment and the proposed Project share similar design characteristics, generally follow the same alignment through the RMV, and encounter similar environmental conditions. The Tesoro Extension Project includes similar PDFs and relevant mitigation measures from the Final SEIR that would remain applicable (refer to <u>Appendix A</u>, <u>Applicable Mitigation Measures/Commitments/Conditions</u>).

The Project does not require major revisions to the Final SEIR, nor does it result in new information of substantial importance that was not known at the time of certification of the Final SEIR. Based upon the evidence included in this Addendum, the proposed Tesoro Extension Project would not result in significant effects not discussed in the Final SEIR, nor would impacts be more severe, new, or different and no previously rejected mitigation measures are found to be feasible.

It is the Lead Agency's finding that the previous environmental document, with this Addendum, may be used to fulfill the environmental review requirements of the Project. Because none of the factors in CEQA Section 21166 apply, a subsequent or supplemental EIR is not required.

March 16, 2015 Item No. 9

Ju ւթեւմ թօգնից Document No. 4 Item No. 9

Addendum to the SOCTIIP Final SEIR Ocument No. 6
Tesoro Extension Project

### 3.2 LEAD AGENCY DETERMINATION

On the basis of the analysis provided within this environmental document:

I find that the minor changes to the Project would recumulative effects not discussed in the SOCTIIP impacts would not be more severe, new, or differentiation measures are found to be feasible in compact Alternative/A7C-FEC-M between Oso Parkway and SEIR. Thus, a Supplemental or Subsequent E. Guidelines Section 15163 and an ADDENDUM to	Final SEIR. In addition, Project ferent and no previously rejected parison to the analysis of Preferred ad Cow Camp Road within the Final IR is not required under CEQA
I find that changes to the Project and/or circumstar be undertaken have occurred, which may result environmental impacts as described under <i>CEQA</i> additions or changes are required to make the F changed situation. Thus, a SUPPLEMENTAL REPORT is required under <i>CEQA Guidelines</i> Sect	in more severe, new, or different  A Guidelines Section 15162. Minor  inal SEIR adequately apply in the  ENVIRONMENTAL IMPACT
I find that changes to the Project and/or circumstant be undertaken have occurred, which may result environmental impacts as described under CEQA SUBSEQUENT ENVIRONMENTAL IMPACT Guidelines Section 15162.	in more severe, new, or different  Guidelines Section 15162. Thus, a
Magare	Foothill/Eastern Transportation Corridor Agency
Signature	Agency
Valarie McFall, Director, Environmental Services	February 15, 2013
Printed Name	Date

## Addendum to the SOCTIII<sup>S</sup>開紹 保留 Rocument No. 6 Tesoro Extension Project

Table 5 Summary of Environmental Impacts

Environmental Issue	Impacts Analysis and Findings for Preferred Alternative/A7C-FEC-M and Reference	Does Proposed Project Involve New or Substantially More Severe Impacts?	Any New Circumstances Involving New or Substantially More Severe Impacts?	Any New Information Requiring New Analysis or Verification?	Prior Environmental Document's Mitigation Measures Implemented or Addressing Impacts?
	Impact: A reduction in visual quality and conflicts with existing visual/aesthetic policies.				
	Finding: Significant and unavoidable impact.	ON	ON	ON	AS-1 through AS-4 PDF-18-1
Aesthetics	Reference: SOCTIIP Final SEIR, Section 7.0, page 7.40.				
	Visual and aesthetic impacts within the Project site would be similar due to the similar alignments, design characteristics, and construction methodology. While minor alterations in design occur, the overall change in the aesthetic characteristics of the vicinity would not be substantial. Note that existing conditions are changing as a result of development of the Ranch Plan.	site would be similar due to the in the aesthetic characteristics of	similar alignments, design cost the vicinity would not be s	haracteristics, and construction ubstantial. Note that existing o	nethodology. While minor onditions are changing as a
	Impact: Impacts to farmland of prime,				
	unique, and/or statewide importance would occur. However, these impacts would occur.				
	south of Cow Camp Road, outside of the				
Agriculture and Forestry	l esoro Extension Project's study area.	ON	ON	NO	AG-1 and AGC-1
Resources	Finding: Significant and unavoidable impact.				
	Reference: SOCTIIP Final SEIR, Section 7.0, page 7-7.				
	No farmland of prime, unique, or statewide importance would be affected. No forest land exists within or adjacent to the site.	ortance would be affected. No	forest land exists within or	adjacent to the site.	
	Impact: CO, HC, NO <sub>x</sub> and PM <sub>10</sub> impacts during construction would exceed SCAQMD three-bolds. NO emissions during long-term				
	operation would also exceed SCAQMD				
	thresholds.	NO	ON	ON	AQ-1 through AQ-7
Air Quality	Finding: Significant and unavoidable impact.				
	Reference: SOCTIIP Final SEIR, Section 7.0 page 7-20				
	missions	due to activities within the corridor are expected to be similar since the construction methodology associated with the Project would be	be similar since the constr	uction methodology associated	with the Project would be
	substantially the same (e.g., similar design, topography, geologic conditions, and equipment). But, the total construction emissions would be only a portion of those addressed in the SOCTID SEIR since the Teach Extension Project is 5, miles, shorter than the full AZC-FEC. M. On an operational basis, background conditions and	e.g., similar design, topography, geologic conditions, and equipment). But, the total construction emissions would be only a portion of those ID SEIR since the Team Expansion Project is 5.5 miles, shorter than the full A7C, EFC. M. On an operational basis, background conditions and	and equipment). But, the to	tal construction emissions woul	d be only a portion of those
	מטטו השפעת ווו נווס טטט וווו טבווין פוווס מייס ייסיי	שות איז בי יהלהן יו והומומויאים חול	ט, סווטויטו מומוי מיט יייי י	FO III. Citati Operationist	יים ממושו מתוום מיווים

Note: Impact findings within Table 5 for the Preferred Alternative/A7C-FEC-M apply to the entire previously-proposed alignment from Oso Parkway to I-5. In certain instances, resources and impacts may not occur within the Tesoro Extension Project site (Oso Parkway to Cow Camp Road).

**Environmental Analysis** 

### Environmental Analysis

## June 19, 2013 Item No. 9 Addendum to the SOCTIIIS HARAISIER Ocument No. 6 Tesoro Extension Project

Environmental Issue	Impacts Analysis and Findings for Preferred Alternative/ATC-FEC-M and Reference	Does Proposed Project Involve New or Substantially More Severe Impacts?	Any New Circumstances Involving New or Substantially More Severe Impacts?	Any New Information Requiring New Analysis or Verification?	Prior Environmental Document's Mitigation Measures Implemented or Addressing Impacts?
	traffic volumes identified in the Final SEIR have not substantially changed. Although the Project represents a new roadway within a currently undeveloped area, it would result in regional transportation and air quality benefits. The proposed Project would remain a Transportation Control Measure as the Project is one of the activities included in the SCAG 2012–2035 RTP/SCS that reduces air pollutant emissions by providing relief of existing and projected congestion. These activities generally include toll roads, express lanes, hich occupancy vehicle lanes, and dedicated truck toll lanes.	not substantially changed. Alth benefits. The proposed Projec reduces air pollutant emissions le lanes, and dedicated truck to	ough the Project represents the would remain a Transport by providing relief of existing oll lanes.	in the Final SEIR have not substantially changed. Although the Project represents a new roadway within a currently undeveloped area, it would ration and air quality benefits. The proposed Project would remain a Transportation Control Measure as the Project is one of the activities 12–2035 RTP/SCS that reduces air pollutant emissions by providing relief of existing and projected congestion. These activities generally include thick concurrences are dedicated truck toll lanes.	ly undeveloped area, it would troject is one of the activities se activities generally include
	Impact: Impacts to wetlands and Waters of the U.S. would be mitigated. Impacts to sensitive plants, plant communities, and habitat fragmentation/wildlife corridors would occur.				TE-1 through 7;-10; 12 through 15; 18 through 22; 25 through 29;
Biological Resources	Finding: Significant and unavoidable impact.	ON	ON	ON	IE-SWF-1 through 3; WV-1 through 20; 22 through 39:
	Reference: SOCTIIP Final SEIR, Section 7.0, page 7-24, 7-25, and 7-33.			ı	WW-1 through 11; CDFG-1 through 63; CDFG-A1; -A2; PDF-11-1; -11-2;-18.2
	The Tesoro Extension Project shares a similar alignment and similar biological conditions would be encountered, except that the Tesoro Extension Project avoids impacts to wetlands and Waters of the U.S. Relevant biological mitigation measures from the Final SEIR would remain applicable.	roject shares a similar alignment and similar biological conditions would be encountered, except that it of the U.S. Relevant biological mitigation measures from the Final SEIR would remain applicable.	conditions would be encounter from the Final SEIR would re	ared, except that the Tesoro Extermain applicable.	ension Project avoids impacts
	Impact: A7C-FEC-M would not result in significant impacts to archaeological, historical, or paleontological resources.				AD-1 through 3.
Cultural Resources	Finding: Less than significant impact with mitigation.	ON	ON	ON	P-1 through 3
	Reference: SOCTIIP Final SEIR, Section 7.0, pages 7-37 and 7-45.				
	No resources eligible for the National Register of Historic Places would be significantly impacted by the Project. Final SEIR measures related to paleontological resources would remain applicable.	Historic Places would be signifi	icantly impacted by the Proje	ct. Final SEIR measures related	to paleontological resources
	Impact: A7C-FEC-M would not result in significant impacts related to temporary impacts or long-term geological hazards.			_	
Geology/Soils	Finding: Less than significant impact with mitigation.	ON	ON	ON	G-1 through 5
	Reference: SOCTIIP Final SEIR, Section 7.0, page 7-43.		c		

Environmental Analysis

## June 19, 2013 Item No. 9 Addendum to the SOCTIIP PROPRING POCUMENT No. 6 Tesoro Extension Project

Environmental Issue	Impacts Analysis and Findings for Preferred Alternative/A7C-FEC-M and Reference	Does Proposed Project Involve New or Substantially More Severe Impacts?	Any New Circumstances Involving New or Substantially More Severe Impacts?	Any New Information Requiring New Analysis or Verification?	Prior Environmental Document's Mitigation Measures Implemented or Addressing Impacts?
	The Tesoro Extension Project shares a similar alignment and similar geologio/soil conditions would be encountered. Similar construction/operational measures would be incorporated to minimize impacts.	lignment and similar geologic/s	oil conditions would be enco	intered. Similar construction/ope	erational measures would be
	Impact: Not addressed in SOCTIIP SEIR. Studies conducted for the California Coastal Commission demonstrated that the A7C-FEC- M would not result in significant impacts related to GHG emissions or consistency with				
Greenhouse Gas Emissions	applicable plans, policies, and regulations.  Finding: Not addressed in the SOCTIIP CEQA Findings. Subsequently determined to be a less than significant impact, and confirmed in this Addendum.	N/A	N/A	ON	N/A
	Reference: N/A While construction activities would result in a slight increase in GHG emissions during construction, operational emissions during the proposed Project conditions would decrease from the No Build conditions by 0.11 percent during the horizon year. The proposed Project would reduce existing and forecast deficiencies and congestion on 1-5 and the surrounding arterial network. Additionally, as depicted in Table 3, VMT and VHT would decrease with the implementation of the proposed Project. Emissions would also be reduced with the implementation of the Pavley fuel standards.	Jht increase in GHG emissions ercent during the horizon year. nnally, as depicted in Table 3, VI of the Pavley fuel standards.	during construction, operatit The proposed Project would MT and VHT would decrease	onal emissions during the propor reduce existing and forecast de with the implementation of the p	sed Project conditions would sficiencies and congestion or proposed Project. Emissions
	Impact: No documented hazardous materials sites were determined to exist along A7C-FEC-M between Oso Parkway and Cow Camp Road.	3			
Hazards & Hazardous Materials	Finding: Less than significant impact with mitigation.	ON	NO	ON	HM-1; -2; -5 through 10; -18
	Reference: SOCTIIP Final SEIR, Section 7.0, page 7-38.				
	The Project generally follows the same alignment and would encounter similar existing conditions in relation to hazardous materials. Updated technical analysis indicates no Recognized Environmental Conditions (RECs) exist within site boundaries. The Project would not involve the routine use or disposal of large quantities of hazardous materials and would not interfere with implementation of an emergency response or evacuation plan.	ows the same alignment and would encounter similar existing conditions in relk nental Conditions (RECs) exist within site boundaries. The Project would not interfere with implementation of an emergency response or evacuation plan	xisting conditions in relation I The Project would not involv nse or evacuation plan.	o hazardous materials. Updated e the routine use or disposal of I	d technical analysis indicates large quantities of hazardous
	Impact: Project design features (PDFs) minimize impacts to a less than significant level.	Ç	C	Ç	WQ-1 through 6
riydrology/water Quality	Finding: Less than significant impact with mitigation.	2	ON.	O.	WDK-1 through 7; PDF-9-1 through 9-9

### June 19, 2013 Item No. 9 Addendum to the SOCTIIP WAR HIPP Rocument No. 6 Tesoro Extension Project

Environmental Issue	Impacts Analysis and Findings for Preferred Alternative/A7C-FEC-M and Reference	Does Proposed Project Involve New or Substantially More Severe Impacts?	Any New Circumstances Involving New or Substantially More Severe Impacts?	Any New Information Requiring New Analysis or Verification?	Prior Environmental Document's Mitigation Measures Implemented or Addressing Impacts?
	Reference: SOCTIIP Final SEIR, Section 7.0, pages 7-23 and 7-24.				
	The Project would require a similar range of BMPs/PDFs and would also be in compliance with existing State standards for water quality under the NPDES program	Ps/PDFs and would also be in	compliance with existing St	ate standards for water quality	under the NPDES program.
ī	Impact: The OCTA oversees the County's circulation plan, known as the MPAH. The MPAH is reflected in the local General Plans of the individual cities and the County of Orange. Each jurisdiction is responsible for implementing the MPAH part of its General Plan Circulation Element within its				
Land Use/Planning	jurisdictional boundary. F/ETCA has no jurisdiction over land use, but will work with the County of Orange and OCTA to update the MPAH.	ON	ON	ON	ON
	Finding: Less than significant impact.				
	Reference: SOCTIIP Final SEIR, Section 7.0, pages 7-5.				
	The Tesoro Extension Project is now consistent with the alignment shown on the MPAH. The Ranch Plan accounts for development of the Project and no land use conflicts would occur. The proposed refinements would not result in a significant impact related to any conflict with an applicable land use plan, policy, or regulation. The Project would not require the acquisition of any existing homes or businesses. Mitigation within the Final SEIR would remain applicable to the Tesoro Extension Project.	t with the alignment shown on swould not result in a significan xisting homes or businesses.	the MPAH. The Ranch Plant impact related to any confliction within the Final SE	roject is now consistent with the alignment shown on the MPAH. The Ranch Plan accounts for development of the Project and no land use ne proposed refinements would not result in a significant impact related to any conflict with an applicable land use plan, policy, or regulation. The the accuristion of any existing homes or businesses. Mitigation within the Final SEIR would remain applicable to the Tesoro Extension Project.	the Project and no land use an, policy, or regulation. The ne Tesoro Extension Project.
	Impact: The A7C-FEC-M alignment between Oso Parkway and Cow Camp Road would not affect mineral resources.	Č	Ş	S	V.
Mineral Resources	Finding: Less than significant	2	2	2	
	The Project site is not located within an area of known mineral resources, either of regional or local value	known mineral resources, eith	er of regional or local value.		
	Impact: A7C-FEC-M would not result in significant short-term or long-term noise				
	mitigation measures. The Final SEIR				
Noise	determined that construction impacts would	Q	CN	CN	N-1 through 8;
	be less than significant with adherence to	2	2	?	NC-1
	he temporary and no nighttime construction				
	would occur. On a long-term basis, the Final				
	SEIR determined that A7C-FEC-M would not				

# June 19, 2013 Item No. 9 Addendum to the SOCTIIP HANNING POCUMENT No. 6 Tesoro Extension Project

Environmental Issue	Impacts Analysis and Findings for Preferred Alternative/A7C-FEC-M and Reference	Does Proposed Project Involve New or Substantially More Severe Impacts?	Any New Circumstances Involving New or Substantially More Severe Impacts?	Any New Information Requiring New Analysis or Verification?	Prior Environmental Document's Mitigation Measures Implemented or Addressing Impacts?
	result in significant impacts as there would be no exceedance of Community Noise Equivalent Level (CNEL) criteria.				
	Finding: Less than significant with mitigation.  Reference: SOCTIIP Final SEIR, Section 7.0, pages 7-12.				
	Construction noise due to activities within the corridor are expected to be similar since the construction methodology associated with the Project would be substantially the same (e.g., similar design, topography, geologic conditions, and equipment). On an operational basis, background conditions and traffic volumes identified in the Final SEIR have not substantially changed. The proposed Project is not expected to result in design or operational changes that would result in additional stationary or roadway noise that would substantially after conclusions within the Final SEIR.	ridor are expected to be similar conditions, and equipment). C posed Project is not expected clusions within the Final SEIR.	since the construction methr On an operational basis, bac to result in design or opera	odology associated with the Proje kground conditions and traffic visional changes that would resu	ect would be substantially the olumes identified in the Final alt in additional stationary or
	Impact: A7C-FEC-M could potentially contribute to impacts relating to facilitating or supporting growth.				
	Finding: The facilitated growth, in and of itself, is not an adverse impact.	ON	ON	NO	YES
Population/Housing	Reference: SOCTIIP Final SEIR, Section 6.0. pages 6-23 and 6-24.				
	The Project's growth-potential effects would occur within the overall distribution and intensity of development approved by the County under the proposed RMV plan. RMV's plans show circulation elements with and without an extension of the SR 241 Toll Road and the development areas in the land use plan do not shift, intensify or change under the with and without scenario. The buildout of RMV would occur with or without the Project, and The Ranch Plan's growth inducing effects have been previously analyzed within the EIR prepared for the RMV Ranch Plan that was certified by the County in 2004. Other opportunities for future growth within the Project area beyond the RMV are limited. As such, the Project would not result in growth inducing impacts. Additionally, the Project would not result in the loss of existing housing or displacement of residents.	ur within the overall distribution without an extension of the SF ne buildout of RMV would occur the RMV Ranch Plan that was Project would not result in grα	n and intensity of developm R 241 Toll Road and the dev Ir with or without the Projec certified by the County in 2l owth inducing impacts. Add	ent approved by the County un- relopment areas in the land use t, and The Ranch Plan's growth 304. Other opportunities for futt ditionally, the Project would not	der the proposed RMV plan. plan do not shift, intensify or ninducing effects have been ure growth within the Project result in the loss of existing
	Impact: The A7C-FEC-M alignment between Oso Parkway and Cow Camp Road would not significantly affect public services.				
Public Services	Finding: Less than significant with mitigation.	ON	ON	ON	PS-1 through 9; -13
	Reference: SOCTIIP Final SEIR, Section 7.0, pages 7-46.				
	t anticip spected	itial growth inducement. Thus, or the Project is expected to result need regional access for emen	demand for fire protection, la It in beneficial impacts in reg pency vehicles.	ated to result in substantial growth inducement. Thus, demand for fire protection, law enforcement, schools, recreational services, or other public to increase. Generally, the Project is expected to result in beneficial impacts in regards to fire protection and law enforcement, since the Project products in containing enhanced regional access for emergency vehicles.	tional services, or other public nforcement, since the Project

June 19, 2013
Item No. 9
Addendum to the SOCTIIP PROPITION RO. 6
Tesoro Extension Project

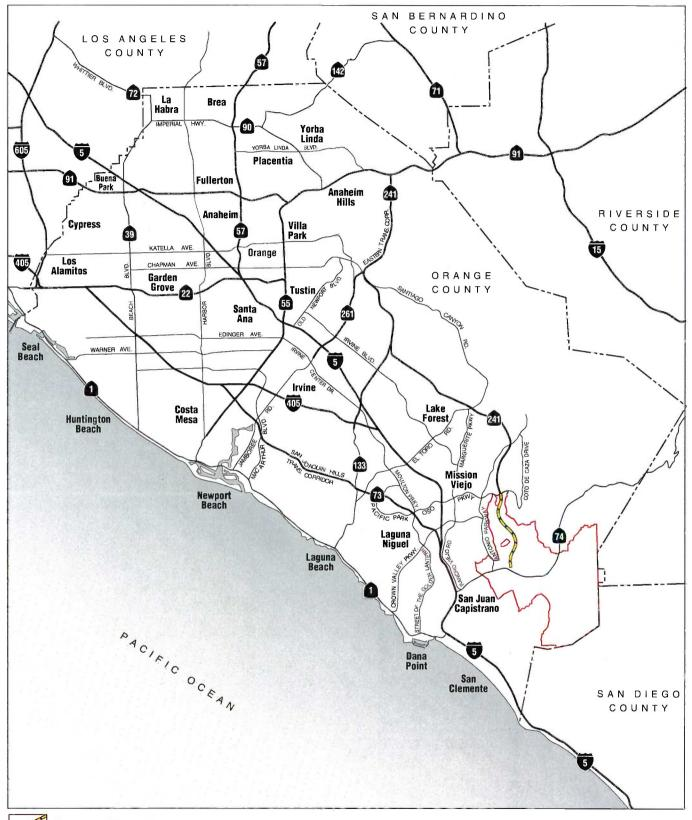
Environmental Issue	Impacts Analysis and Findings for Preferred Alternative/A7C-FEC-M and Reference	Does Proposed Project Involve New or Substantially More Severe Impacts?	Any New Circumstances Involving New or Substantially More Severe Impacts?	Any New Information Requiring New Analysis or Verification?	Prior Environmental Document's Mitigation Measures Implemented or Addressing Impacts?
	Impact: A7C-FEC-M would significantly impact recreational resources. However, these resources are outside of the Tesoro Extension Project alignment, south of Cow Camp Road (e.g., within The Donna O'Neill Land Conservancy or recreational areas along the coast). Thus, the Final SEIR did not identify any significant effects to recreational resources for A7C-FEC-M between Oso Parkway and Cow Camp Road.	ON	ON	ON	R-5
Recreation	Finding: Significant and unavoidable impact.  Reference: SOCTIIP Final SEIR, Section 7.0, pages 7.48.				
	The proposed Project would not result in additional impacts to recreation beyond those identified in the Final SEIR. There are no public or private parks, recreational facilities, or wildlife refuges that would be directly impacted by the Project. Although Tesoro High School is located adjacent to the Project alignment and is equipped with sports fields, a swimming pool, and gymnasium, this facility is not considered accessible to the general public. The Project would not result in any adverse impacts related to these facilities on the Tesoro High School campus. In addition, recreational facilities associated with buildout of the RMV would not be affected by the Project. The Ranch Plan was approved at a General Plan or conceptual level plan, with development areas shown as "bubbles" with no grading plan or placement of residential units or buildings. Development on the Ranch will not occur without additional, more detailed planning through an Area Plan process with the County of Orange. The future Area Plans can site development away from the Tesoro Extension Project while staying within the development bubbles. Thus, no conflicts with The Ranch Plan would occur under the proposed Project, and no impacts to proposed recreational facilities would occur.	and impacts to recreation beyry impacted by the Project. Althrown this facility is not considered as mpus. In addition, recreational conceptual level plan, with devertoccur without additional, more Tesoro Extension Project while cts to proposed recreational facts to proposed recreational facts.	and those identified in the Fi bugh Tesoro High School is I cessible to the general public facilities associated with bu- alopment areas shown as "bi a detailed planning through a s staying within the developricilities would occur.	nal SEIR. There are no public ocated adjacent to the Project a: The Project would not result in ildout of the RMV would not be ubbles" with no grading plan or an Area Plan process with the Chent bubbles. Thus, no conflict	or private parks, recreational lignment and is equipped with n any adverse impacts related affected by the Project. The placement of residential units county of Orange. The future is with The Ranch Plan would
	Impact: A7C-FEC-M would not significantly impact tollway, highway, or arterial operations.				
	Finding: Less than significant impact with mitigation.	ON	ON	O <sub>N</sub>	CT-1
Transportation/Traffic	Reference: SQCTIIP Final SEIR, Section 7.0, pages 7-4.				
	A potential Project impact could occur at the intersection of Antonio Parkway/La Pata Avenue and Ortega Highway. Mitigation has been incorporated into the Project that would consist of the reconfiguration of the eastbound approach to the intersection to provide one through lane, a shared through/right-turn lane, and a separate right turn would consist of the reconfiguration of the eastbound approach to the intersection to provide one through lane, a shared through/right-turn lane, and a separate right turn	rsection of Antonio Parkway/Le ound approach to the intersecti	a Pata Avenue and Ortega Hi on to provide one through lai	ighway. Mitigation has been inc ne, a shared through/right-turn l	corporated into the Project that lane, and a separate right turn
	lane. Upon implementation of this mitgation measure, impacts related to the Tesoro Extension Project would be less train significant. Mitgation for emporary construction impacts (i.e., preparation of a CTMP) would remain applicable to reduce traffic impacts during the construction process. Similar to A7C-FEC-M, a number of heartfining and a facts would also proving the Project. These baneficial effects inclinde: 1) peak bount traffic reductions on 1-5: 2) alimination or reduction in deficiencies in the	neasure, impacts related to tr P) would remain applicable to re act. These beneficial effects inc	ne Tesoro Extension Project educe traffic impacts during t illide: 1) neak hour traffic red	tr would be less than signification be construction process. Similar inclines on I-5: 2) elimination or n	int. Mingation for temporary in to A7C-FEC-M, a number of reduction in deficiencies in the
	Antonio Parkway and Ortega Highway arterial corridors; and 3) improved local and regional accessibility, resulting in reduced vehicle miles and vehicle hours traveled.	orridors; and 3) improved local	and regional accessibility, re	esulting in reduced vehicle mile	is and vehicle hours traveled.

June 19, 2013
Item No. 9
Addendum to the SOCTIIP WRATING Rocument No. 6
Tesoro Extension Project

Environmental Issue	Impacts Analysis and Findings for Preferred Alternative/A7C-FEC-M and Reference	Does Proposed Project Involve New or Substantially More Severe Impacts?	Any New Circumstances Involving New or Substantially More Severe Impacts?	Any New Information Requiring New Analysis or Verification?	Prior Environmental Document's Mitigation Measures Implemented or Addressing Imp cts?
	Impact: No significant impacts to utilities and services systems would occur with implementation of recommended mitigation.				
Utilities/Service Systems	Finding: Less than significant impact with mitigation.	ON	ON	ON	U-1; U-2
	Reference: SOCTIIP Final SEIR, Section 7.0, pages 7-46.				
	During construction, any existing utilities which may be impacted would be relocated or protected in place. In consultation with utility providers, some obsolete utility formers of the required of the requi	may be impacted would be rel	ocated or protected in place	. In consultation with utility pro-	viders, some obsolete utility
	lacinies may be removed at the request of the provider. Otherwises that are not removed of removed with de projected in place during construction.	Jovider. Utilities trial are not i	elitoved of relocated will be	protected in place during consi	ruction.

JuSuppozimp Document No. 4 Item No. 9

Supporting Document No. 6



No. of the last of

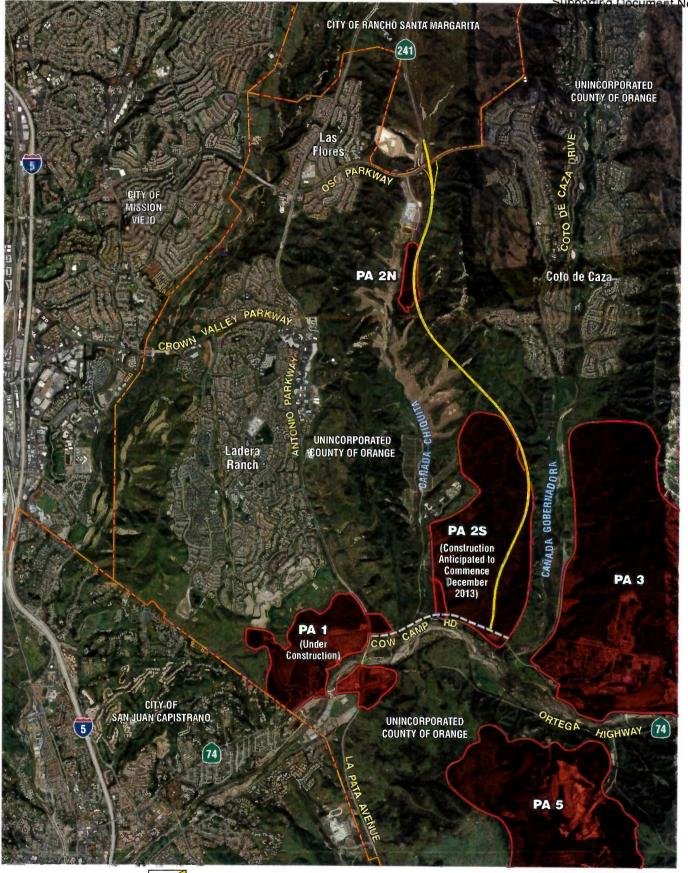
Proposed Extension



Rancho Mission Viejo Boundary



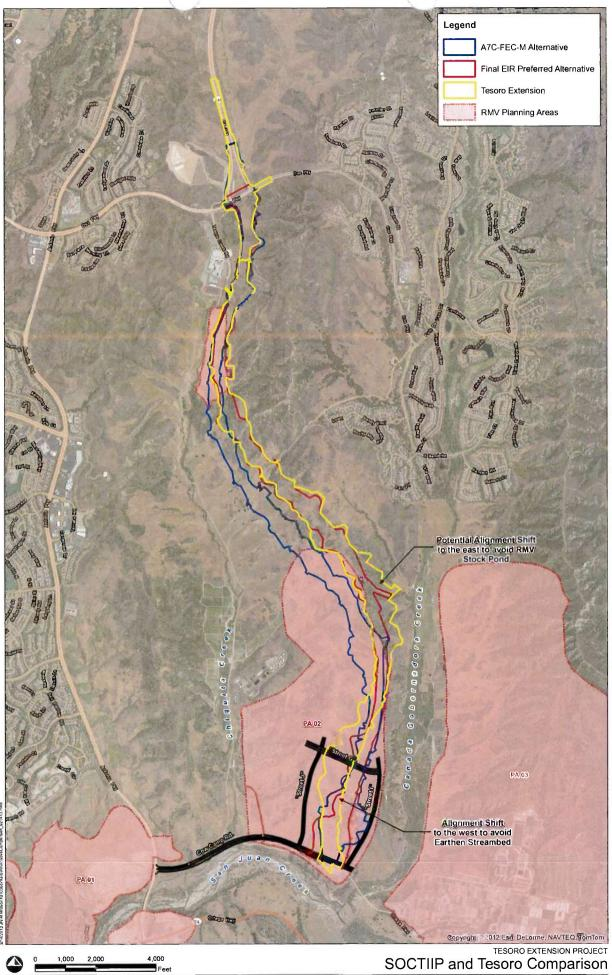
Regional Vicinity
CEQA ADDENDUM







TESORO EXTENSION PROJECT
Site Vicinity Map
CEQA ADDENDUM





2 miles

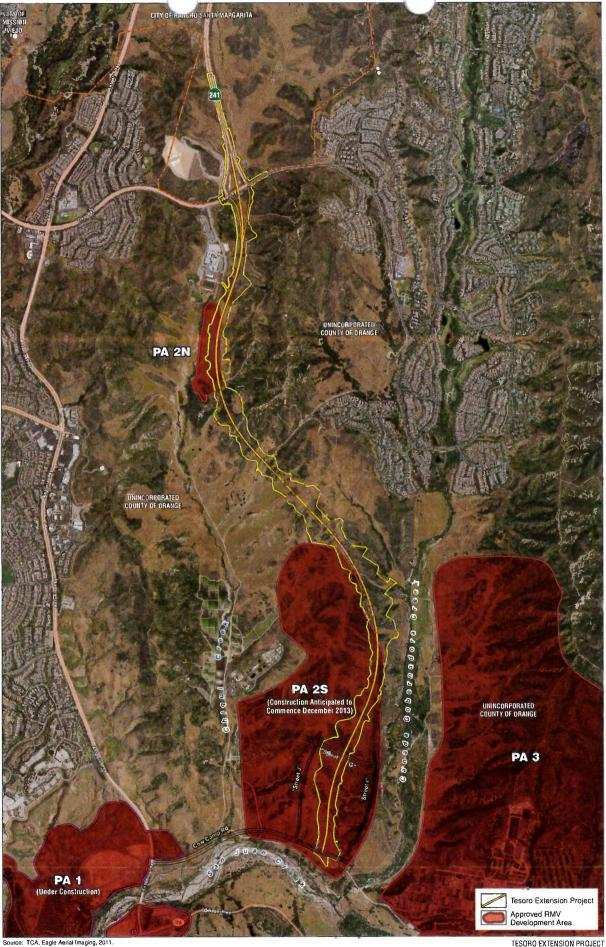
TESORO EXTENSION PROJECT

Future Alignment Alternatives

CEQA ADDENDUM

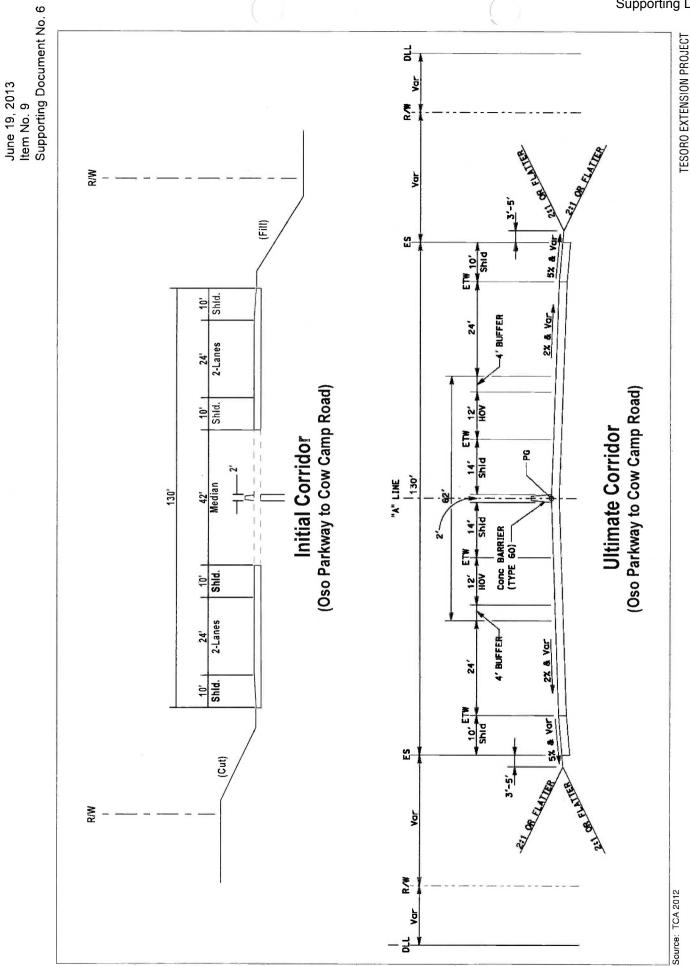
March 16, 2015

June 19, 2013 Item No. 9
Supporting Document No. 4



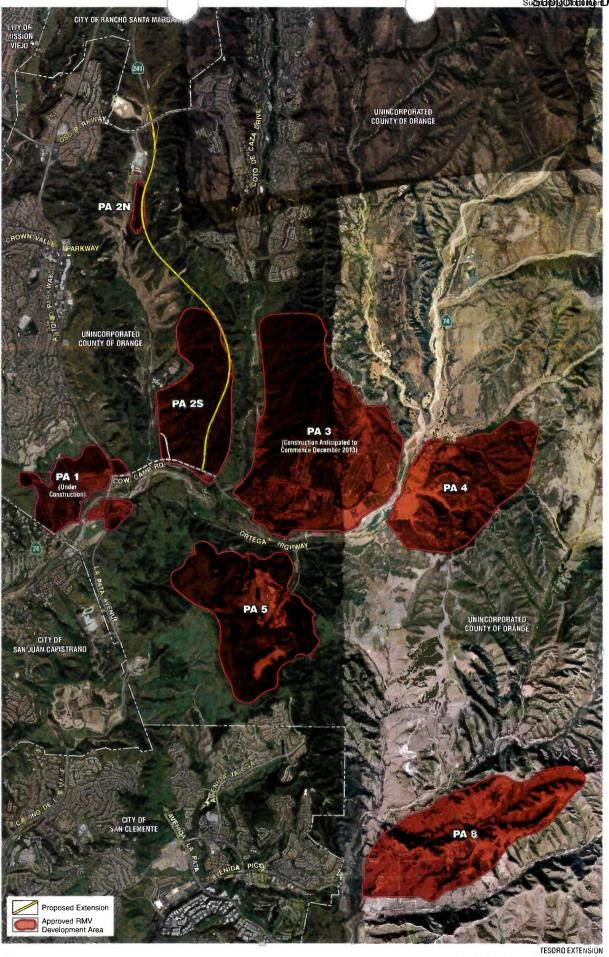
TESORO EXTENSION PROJECT
Proposed Project
GEGA ADDENDUM
Figure 5

not to scale 2/13/13 JN 129895-18793 MAS



March 16, 2015

June 19, 2013 Item No. 9 Subupporting Document No. 4



not to scale

RMV Planning Areas

March 16, 2015 Item No. 9

Ju ชิยที่ คือสีพีว์ Document No. 4 Item No. 9

Supporting Document No. 6

# APPENDIX A APPLICABLE MITIGATION MEASURES/COMMITMENTS/CONDITIONS

#### Appendix A

### State Route 241 Tesoro Extension Project Applicable Mitigation Measures/Commitments/Conditions

Addendum to the Final SOCTIIP
Subsequent Environmental Impact Report

This Appendix includes all applicable mitigation measures and commitments from the SOCTIIP Final SEIR, and the Tesoro Extension Section 1602 Streambed Alteration Agreement and anticipated Waste Discharge Requirement (WDR) permit. It should be noted that the WDR is not final, so the anticipated conditions (WDR-1 through WDR-7) could change and will be revised, if necessary, to reflect the final approvals. Where mitigation measures/commitments/ conditions have been revised as shown in this table, the revisions generally reflect tailoring the measure to current conditions within and around the footprint and the Project design; no revisions shown on this table change the effectiveness of the mitigation measure.

Mitigation Measures/Commitments/Conditions		
NO.	DESCRIPTION OF COMMITMENT	COMMITMENT SOURCE
Agriculture		.,
	(This measure has been revised from its original form in the Final SEIR to address the Tesoro Extension Project).	
AG-1	During final design, and in coordination with RMV and its agricultural leaseholders, the contractor will finalize the realignments of access roads on the ranch to provide cattle and equipment crossings to minimize impediments to cattle movement and routine agricultural operations and normal business activities.	2006 SOCTIIP FSEIR, Section 4.3.4.3
	(This measure has been revised from its original form in the Final SEIR to address the Tesoro Extension Project).	
AGC-1	Prior to the start of any construction activity, written notification will be provided to agricultural property owners or leaseholders immediately adjacent to the disturbance limits for the SOCTHP build Alternative <u>Project</u> . The notification is to indicate the intent to begin construction, including an estimated date for the start of construction. This notification shall be provided at least three, but no more than 12, months prior to the start of construction activity.	2006 SOCTIIP FSEIR, Section 4.3.4.4
Air Quality		
AQ-1	During construction, contractor specifications shall incorporate directions to contractors to control fugitive dust. Fugitive dust shall be controlled by regular watering, paving construction roads, or other dust preventive measures, as defined in SCAQMD Rule 403. After clearing, grading, earth moving or excavation the following activities will be performed by the construction contractor:  a. Seeding and watering will be performed until viable vegetation cover is in place in inactive areas.	2006 SOCTIIP FSEIR, Section 4.7.4.2
	b. Soil binders will be spread.     c. Areas will be wet down sufficiently to form a crust on the surface. Repeated soakings will be performed as necessary to maintain this crust.     d. Reduce speeds to 10 to 15 mph in construction zones on unpaved areas.	SCAQMD Rule 403
AQ-2	During construction, measures contained in Tables 1 and 2 of SCAQMD Rule 403 will be implemented by the construction contractor. Control of particulate emissions from construction activities is best controlled through the requirements contained in SCAQMD's Rule 403, Tables 1 and 2. This potentially results in a much higher reduction of particulate emissions than if the air monitoring option contained in Rule 403 was employed.  [The air monitoring option requires monitoring around the project site, and as long as pollutant levels do not exceed threshold limits, no pollutant emission reduction measures are employed. The measure would be triggered prior to the initiation of grading.]	2006 SOCTIIP FSEIR, Section 4.7.4.2
AQ-3	During construction, the contractor shall be responsible for sweeping all public streets adjacent to the project site once a day if visible soil materials are carried to adjacent streets (recommend water sweepers with reclaimed water). This condition would apply to those areas where construction traffic leaves the project site and travels onto public roadways.	SCAQMD Rule 403 2006 SOCTIIP FSEIR, Section 4.7.4.2 SCAQMD Rule 403
AQ-4	During construction, the contractor shall be responsible for installing wheel washers where vehicles enter and exit unpaved roads onto paved roads, or wash trucks and any equipment leaving the site each trip.	2006 SOCTIIP FSEIR, Section 4.7.4.2
AQ-5	During final design, contractor specifications shall require that contractors implement the following measures:  - Use low emission mobile construction equipment.  - Maintain construction equipment engines by keeping them tuned.	SCAQMD Rule 403  2006 SOCTIIP FSEIR, Section 4.7.4.2
	- Use low sulfur fuel for stationary construction equipment. This is required by SCAQMD Rules 431.1 and 431.2.	SCAQMD Rule 403

# State Route 241 Tesoro Extension Project Applicable Mitigation Measures/Commitments/Conditions

Mitigation Measures/Commitments/Conditions		
NO.	DESCRIPTION OF COMMITMENT	COMMITMENT SOURCE
	<ul> <li>Utilize existing power sources (i.e., power poles) when feasible. This measure would minimize the use of higher polluting gas or diesel generators.</li> <li>Configure construction parking to minimize traffic interference.</li> <li>Minimize obstruction of through-traffic lanes. When feasible, construction should be planned so that lane closures on existing streets are kept to a minimum.</li> <li>Develop a traffic plan to minimize traffic flow interference from construction activities (the plan may include advance public notice of routing, use of public transportation and satellite parking areas with a shuttle service).</li> <li>Include in construction grading plans a statement that work crews shut off equipment when not in use.</li> <li>Support and encourage ridesharing and transit incentives for the construction crew.</li> </ul>	
AQ-6	During construction, any material deposited onto paved roads due to a major storm event must be removed within 72 hours of the event by the contractor. Additional time is allowed for mudslides or similar events that block traffic over the material. In the event of road closures due to mudslides or other overwhelming accumulations of material, public access should be restricted until all the material is removed.	2006 SOCTIIP FSEIR, Section 4.7.4.2 SCAQMD Rule 403
AQ-7	During construction, the contractor shall be responsible for implementing a control measure which specifies three "preventive" and one "mitigative" control option(s) that would be mandatory of all unpaved road connections with paved public roads. The four mandatory control options include:  - Paving the last 100 feet from an unpaved roadway connection with a paved road.  - Chemical stabilization of the last 100 feet from an unpaved roadway connection with a paved road at sufficient frequency and concentration to maintain a stabilized surface at all times.  - Installation of dirt removal devices (e.g., tire cleaning device, grizzlies, etc.)  - Cleaning of public paved road surface at any time visible track-out occurs.	2006 SOCTIIP FSEIR, Section 4.7.4.3
rchaeolog	ical Resources	
AR-1	Prior to the start of construction activity, a qualified archaeologist shall be retained by the F/ETCA or other implementing agency/agencies to perform subsurface test level investigation and surface collection for all archaeological sites that have not had formal determinations of eligibility for listing on the NRHP. The test level report evaluating the site shall include a discussion of significance (scientific data potential), integrity (location, physical characteristics, and condition), mitigation recommendations, and cost estimates. Final mitigation shall be carried out based on the report recommendations, input by FHWA and SHPO, and a determination as to the site's disposition by the F/ETCA with concurrence of the FHWA.  Possible recommendations made by a qualified archaeologist include, but are not limited to, preservation, data recovery, or no mitigation necessary. In addition, F/ETCA or other implementing agency/agencies shall retain a qualified Native American monitor to be present during the evaluation excavations for sites within the project area. Preference will be given to experienced Native American monitors who are members of the local tribal groups identified as having cultural ties to the study area.	2006 SOCTIIP FSEIR, Section 4.16.4.2
AR-2	(This measure has been revised from its original form in the Final SEIR to address the Tesoro Extension Project).  In conjunction with the final design, the F/ETCA or other implementing agency/agencies shall retain a qualified archaeologist to complete a suitable historic property treatment plan for all eligible cultural resources that will be impacted by the SOCTIIP Project. A final report of the data recovery operation shall be submitted to the F/ETCA, Caltrans, and FHWA prior to any grading in the archaeological site areas. In addition, F/ETCA or other implementing agency/agencies shall retain a qualified Native American monitor to be present during the treatment program for sites within the project area. Preference will be given to experienced Native American monitors who are members of the local tribal groups identified as having cultural ties to the study area.	2006 SOCTIIP FSEIR, Section 4.16.4.2
AR-3	(This measure has been revised from its original form in the Final SEIR to address the Tesoro Extension Project).  Prior to the start of construction activity, the F/ETCA or other implementing agency/agencies shall retain a qualified archaeologist. The archaeologist shall establish procedures (monitoring plan) for archaeological resource surveillance, procedures for temporarily halting or redirecting work to permit the sampling, identification, and evaluation of the cultural resources, as appropriate. Environmentally Sensitive Areas (ESAs) will be established and protected through fencing or other means prior to construction. The archaeologist shall also be present at the pre-grading conference to explain the established procedures based on a preapproved monitoring plan. If additional or unexpected archaeological resources are discovered, a qualified archaeologist shall determine	2006 SOCTIIP FSEIR, Section 4.16.4.2

# State Route 241 Tesoro Extension Project Applicable Mitigation Measures/Commitments/Conditions

Mitigation Measures/Commitments/Conditions		
NO.	DESCRIPTION OF COMMITMENT	COMMITMENT SOURCE
	appropriate actions, in cooperation with the F/ETCA, for testing and/or data recovery. The archaeologist shall submit a follow-up report to the F/ETCA that shall include the period of inspection, an analysis of any artifacts found, the results of any testing or data recovery, and the present repository of the artifacts. In addition, F/ETCA or other implementing agency/agencies shall retain a qualified Native American monitor to be present during ground-disturbing construction activities within the project area. Preference will be given to experienced Native American monitors who are members of the local tribal groups identified as having cultural ties to the study area.	
esthetics		
AS-1	(This measure has been revised from its original form in the Final SEIR to address the Tesoro Extension Project).  Adjacent landforms affected shall be re-contoured to a 2:1 slope or as determined appropriate through geotechnical investigation to provide a smooth and gradual transition between modified landforms and existing grade and to minimize the appearance of manufactured grading. Use of cribtype retaining walls in place of slopes shall be minimized, except where necessary to provide greater landform diversity, reduce fill slopes, minimize long, flat slope surfaces or potentially salvage rock outcroppings. In areas where sensitive habitat is not prevalent, the top and toe of the slope edges shall be rounded to reduce the angular effects of manufactured grading. The top of slopes where the surface breaks the horizon or ridgeline shall be undulated to avoid a straight edge along the skyline. For slopes greater than 20 m (65.6 feet), Terrace drains shall be used to break up slope surfaces. The F/ETCA shall prepare Aesthetic Design Guidelines for the project, similar to the guidelines for the San Joaquin Hills Transportation Corridor and the Foothill/Eastern Transportation Corridor. It is not possible to provide these guidelines at this stage of the project. The guidelines will be developed during final design of a preferred Alternative. The Design Guidelines shall specifically address grading, berm design, slopes, benches and the incorporation of sound and retaining walls. These Guidelines will be used in conjunction with the Landscape Design Guidelines described in measure AS-2 to minimize the visual impacts of the build Alternatives.	2006 SOCTIIP FSEIR, Section 4.18.4.2
AS-2	The F/ETCA shall prepare Landscape Design Guidelines that will specify plant species that will either be seeded or planted on all exposed areas such that these areas will blend with the surrounding vegetated areas. Native vegetation shall be placed in appropriate locations and densities to fit into the natural setting. Landscaping with varied height and species diversity shall be used and material selection, location of native plant materials and sculptured grading shall emulate the adjacent natural setting. Terrace drains shall be screened with periodic placement of native plant materials in a random manner to help blend these drainage facilities into the slope and not unintentionally emphasize these facilities. The Landscape Design Guidelines will include the locations of the shrubs and/or vining species, where appropriate, at the base of soundwalls to blend these structures as much as possible with the surrounding areas. All landscaping treatments and materials shall be consistent with the Landscape Design Guidelines.	2006 SOCTIIP FSEIR, Section 4.18.4.2
AS-3	Lighting per Caltrans policies and procedures as set forth in the Caltrans Traffic Manual shall be installed by the F/ETCA along the corridor. Lighting shall be such that Partial Interchange Lighting (PIL) with two electroliers at each interchange ramp, positioned per Caltrans standards, is provided. Additional and/or supplemental lighting shall be provided where necessary for safety. Toll collection plazas and their adjacent roadways shall be continuously lit. The mainline corridor shall not be continuously lit.	2006 SOCTIIP FSEIR, Section 4.18.4.2
AS-4	(This measure has been revised from its original form in the Final SEIR to address the Tesoro Extension Project).  In conjunction with operation of the corridor Alternatives, light shall be applied as effectively as possible by the F/ETCA, minimizing both the glare of any light source and the spillover of light onto areas outside of the corridor right-of-way. The vertical or horizontal illuminance from roadway lighting sources shall not illuminate any surface outside of the right-of-way greater than 1/10 of the road's average horizontal illuminance. On the segment through The Donna O'Neill Conservancy, there shall be no illumination of any surface in The Conservancy outside the right-of-way of the SOCTHP Alternative due to roadway lighting sources installed by the F/ETCA.	2006 SOCTIIP FSEIR, Section 4.18.4.2
onstructio		
CT-1	A Construction Traffic Management Plan (CTMP) will be developed during final design by the F/ETCA. The CTMP will include, but not be limited, to:  - Identification of designated haul routes in consultation with the affected local jurisdictions.  - Limiting construction truck and haul traffic to designated routes only.  - Public information and promotional activities including distribution of newsletters, brochures, 24-	2006 SOCTIIP FSEIR, Section 3.6.1

### Appendix A

# State Route 241 Tesoro Extension Project Applicable Mitigation Measures/Commitments/Conditions

Mitigation Measures/Commitments/Conditions		
NO.	DESCRIPTION OF COMMITMENT	COMMITMENT SOURCE
	hour information hot line and press releases. The F/ETCA will coordinate with businesses adjacent to the construction areas and prepare plans for improving carpooling, transit and other shared ride services.  - The use of fast track construction techniques to speed construction times.  - Construction scheduling (start/stop times, major materials deliveries, export hauling, etc.) should be scheduled to avoid AM and PM peak traffic periods on adjacent streets to the extent feasible, so that the majority of construction related traffic occurs outside of peak commuting times. Identification of alternative routes and routes across the construction areas for emergency and school vehicles developed in coordination with the affected agencies.  - Changeable message boards and alternative route signs should be used.  - Identification of additional traffic enforcement (increased patrols), as needed to ensure public safety in the vicinity of construction areas and detour routes.  - Coordination and implementation of improved/modified signal timing and synchronization at intersections near the construction area and along routes adversely affected by construction traffic.  - Installation of visual barriers or paddle screens around construction areas to help reduce "rubbernecking" by travelers.  - Coordinate with Caltrans and local agencies to ensure that signage for haul routes, detour routes and public information is consistent.	
arth Reso	urces	
G-1	Prior to final design a design level geotechnical report will be prepared. This report will document potential soil-related constraints and hazards such as slope instability, settlement, liquefaction or related secondary seismic impacts that may be present. Acceptance of the report will be subject to approval by the F/ETCA and other agencies that may have jurisdiction. A minimum factor of safety of 1.5 shall be used to determine the final slope configuration. The report shall also include:  - Evaluation of potentially expansive soils and recommendations regarding construction procedures and/or design criteria to minimize the effect of these soils on the development of the corridor.  The design level geotechnical studies will identify potentially liquefiable areas and provide	2006 SOCTIIP FSEIR, Section 3.6.1
G-2	recommendations for mitigation. Any areas that require mitigation would be within the disturbed areas, and no additional impacts would result.  In conjunction with final design, it will be demonstrated that side slopes shall be designed and graded so that the potential for surface erosion of the engineered fill is not increased from natural	2006 SOCTIIP FSEIR, Section 4.20.4
G-3	conditions.  In conjunction with construction activity, native vegetation with good soil-binding characteristics and low water requirements will be planted on engineered slopes to reduce erosion and slope instability.	2006 SOCTIIP FSEIR, Section 4.20.4
G-4	A quality assurance/quality control plan will be maintained during construction. This will include observing, monitoring and testing by a geotechnical engineer and/or geologist during construction to confirm that geotechnical/geologic recommendations are fulfilled, or if different site conditions are encountered, appropriate changes are made to accommodate such issues.	2006 SOCTIIP FSEIR, Section 4.20.4
G-5	A detailed review will be made to locate all groundwater wells within the project footprint. Any groundwater wells that occur within the project footprint will be abandoned properly during project construction. As may be required, (i.e., for active wells), the water supply provided by the well will be replaced. Replacement water may be provided by a variety of means, such as installing a new well or a connection to municipal supply.	2006 SOCTIIP FSEIR, Section 4.20.4
azardous	Materials	
HM-1	Groundwater testing for the presence of pesticides, nitrates, metals and petroleum hydrocarbons will be required by the Regional Water Quality Control Board (RWQCB) prior to construction in all areas where excavation may extend into groundwater based on final design criteria. All wastewater generated during construction will need all applicable requirements of the RWQCB prior to disposal.	2006 SOCTIIP FSEIR, Section 4.17.4.2
HM-2	(This measure has been revised from its original form in the Final SEIR to address the Tesoro Extension Project).  In areas immediately adjacent to existing roads proposed for construction (arterials), soil samples will be collected and analyzed for lead concentrations during final design, consistent with "Lead Testing Recommendations for Districts with Aerially Deposited Lead (ADL) Variance" (Caltrans 2001), "Invoking the Aerially Deposited Lead Variance" (Caltrans, no date), DTSC "Variance 00-H-VAR 07", and Standard Special Provision SSP 19-900, S5-740. If lead-affected soil is found, the results/conclusions will be included in the Site Investigation Report, the Standard Special Provisions (SSP) and the Material Information Handout (MIH). The SSP and MIH will be incorporated in design specifications and will include measures to safeguard public health before and during construction.	2006 SOCTIIP FSEIR, Section 4.17.4.2

### Appendix A

# State Route 241 Tesoro Extension Project Applicable Mitigation Measures/Commitments/Conditions

NO.	DESCRIPTION OF COMMITMENT	COMMITMENT SOURCE
	Depending on the concentrations and volumes encountered, excavation and disposal of lead-impacted soil may be required. If such excavation is indicated, procedures for handling and disposal will be included in the design specifications. Soil contaminated with ADL will be removed and disposed of, in concurrence with the variance issued to the California Department of Transportation (Caltrans) by the California Department of Toxic Substances Control (DTSC). This material may be reused for embankment fill, retaining wall backfill and/or capped with an appropriate amount of clean fill material. Depending on the concentrations and volumes encountered, excavation and disposal of lead-impacted soil may be required. If such excavation is indicated, procedures for handling and disposal will be included in the design specifications. Soil contaminated with ADL will be removed and disposed of, in concurrence with the variance issued to the California Department of Transportation (Caltrans) by the California Department of Toxic Substances Control (DTSC). This	
	material may be reused for embankment fill, retaining wall backfill and/or capped with an appropriate amount of clean fill material.  Specifically, DTSC granted Caltrans a variance in 2000 to allow for the use of some lead contaminated soils for fill and backfill during construction of freeway improvements, provided that Caltrans' handling and use of those soils are consistent with the conditions, limitation and requirements described in that variance. A copy of that variance is available for review at the Caltrans District 12 office. This variance is valid through September 22, 2005 per Caltrans and will need to be renewed. It is anticipated that all of the lead contaminated soil in Project the SOCTHP study area affected by the Alternatives would be used during the construction of the proposed project. Although there is not expected to be the need to remove and dispose of any lead contaminated soil off site during construction, any excess contaminated soil would be disposed of consistent with all applicable federal, state and local regulations.	
HM-5	Consistent with the requirements of the South Coast Air Quality Management District (SCAQMD), asbestos sampling and notification will be implemented prior to any demolition or renovation of existing bridges, road structures or buildings. All asbestos containing building waste materials will be properly handled and disposed of consistent with all applicable federal, state and local regulations. Formal notification to SCAQMD will be made at least 10 days before any demolition work, regardless of whether or not asbestos is known to be present.	2006 SOCTIIP FSEIR, Section 4.17.4.2
НМ-6	If any existing thermoplastic or painted traffic stripes on existing roads are proposed for removal, testing of those stripes will be performed prior to construction to assess the level of lead and chromium. The testing will identify specific actions that will be implemented to safely remove and dispose of these stripes. It is also possible that some components of bridges or other highway infrastructure may include asbestos-containing materials (ACMs). Building materials in all structures slated for demolition will be surveyed for asbestos content before demolition begins and any materials found to be ACMs will be removed (abated) before demolition, as described in measure HM-5.	2006 SOCTIIP FSEIR, Section 4.17.4.2
HM-7	All construction activities will be required to comply with existing federal, state and local regulations regarding the handling, use, storage and disposal of hazardous materials, including specific regulations on response in the event of accidental release as determined by a qualified Biologist.	2006 SOCTIIP FSEIR, Section 4.17.4.2
HM-8	If leakage or damage from existing utilities is identified during construction, appropriate containment and remedial measures will be implemented, as necessary, in consultation with the affected utility provider and in compliance with existing local, state and federal regulations.	2006 SOCTIIP FSEIR, Section 4.17.4.2
HM-9	During final design, an updated regulatory database report will be obtained and regulatory records for identified sites of concern, such as leaking underground storage tank locations, will be reviewed. The intent of obtaining and reviewing this updated information will be to evaluate changes in, or the progress of, ongoing monitoring and remediation activities at those properties within or immediately adjacent to the disturbance limits for the selected Alternative. The results of this additional database and records review will be used in developing the final construction plans and schedules.  Depending on the location, nature, concentrations and potential risk of chemically affected soil	2006 SOCTIIP FSEIR, Section 4.17.4.2
HM-10	identified prior to and/or grading activities, remedial measures, consistent with the measures provided here, may be necessary to minimize impacts to the environment and the public associated with changes in the updated status of identified sites of concern.  The removal of underground storage tanks, if any are affected, will be coordinated by the facility tenant or property owner (which could be the current owner, the F/ETCA, Caltrans or the applicable local jurisdiction), and regulatory closure would be directed and approved by the applicable local oversight regulatory agency. These local oversight regulatory agencies may include the Orange	2006 SOCTIIP FSEIR, Section 4.17.4.2

# State Route 241 Tesoro Extension Project Applicable Mitigation Measures/Commitments/Conditions

Mitigation Measures/Commitments/Conditions		
NO.	DESCRIPTION OF COMMITMENT	COMMITMENT SOURCE
	will include monitoring the progress of UST closure activities through periodically updating the regulatory database review.	
	(This measure has been revised from its original form in the Final SEIR to address the Tesoro Extension Project).	
HM-18	If previously unknown hazardous materials or objects that could contain hazardous materials (such as an undocumented underground storage tank) are discovered during construction, construction personnel will notify F/ETCA immediately and implement measures to control and characterize the materials encountered, including notification of hazardous materials emergency response personnel as appropriate. Characterization of the possible hazardous materials will be similar to the provisions of HM-12. The construction contractor will provide for this contingency in the Health and Safety Plan for the project.	2006 SOCTIIP FSEIR, Section 4.17.4.2
oise	,	
	(This measure has been revised from its original form in the Final SEIR to address the Tesoro Extension Project).	
N-1	During construction, the construction contractor will be responsible for limiting hours of construction in a manner consistent with the Orange County Noise Ordinance. This Ordinance prohibits construction and grading activities during the hours of 8:00 PM and 7:00 AM on weekdays and Saturdays, or at any time on Sunday or a Federal holiday in circumstances where the ordinance noise standards may otherwise be exceeded. The impact analysis indicates that the restriction of construction hours would typically occur when pile driving is within 850 m (2,800 ft) of noise sensitive land uses, heavy grading occurs within 1,500 m (5,000 ft) of noise sensitive land uses, and when general construction occurs within 275 m (900 ft) of noise sensitive land uses. However, these distances are only a guide due to the large variation in construction activities. In all cases, compliance with the Orange County Noise Ordinance and/or any applicable City Noise Ordinance is the critical requirement.	2006 SOCTUD ESCID
	However, there may be a potential need to conduct nighttime pile driving during construction, of corridor Alternatives that have a direct connection with I-5 and the Alternatives which widen I-5. Where proposed pile driving for I-5 requires a lane closure, it is anticipated that this work will need to be performed at night to minimize associated traffic congestion. Nighttime pile driving will only be allowed on review of the construction plans for the Project-the corridor Alternatives by the F/ETCA for the other Alternatives by the implementing agency to confirm that appropriate noise attenuation measures are in place, including appropriate notification of the public.	2006 SOCTIIP FSEIR Section 4.6.4.1
	Any project construction activities planned between 7:00 PM and 7:00 AM on MCB Camp Pendleton will require approval from the F/ETCA in consultation with the Commanding General of Camp Pendleton. For any portion of this project that may be constructed on MCB Camp Pendleton in San Diego County (outside the area of jurisdiction of the Orange County Noise Ordinance or outside the area of jurisdiction of San Clemente's Noise Ordinance), approval of the planned hours of construction, including any need to perform nighttime pile driving, will rest solely with the Commanding General of Camp Pendleton.	
N-2	During construction activities, the construction contractor will ensure that the construction vehicles and equipment shall be maintained properly in tune as required by local ordinances. Additionally, each internal combustion engine used on the job shall be equipped with a "residential" or "hospital" grade muffler.	2006 SOCTIIP FSEIR Section 4.6.4.1
N-3	(This measure has been revised from its original form in the Final SEIR to address the Tesoro Extension Project).  Prior to construction activities in the vicinity of any school, the construction contractor shall be responsible for developing an agreement with Fallbrook Union Elementary School District, Camp Pendleton and private school operators, as appropriate, that would mitigate construction noise levels in classrooms and playfields at the affected schools to an agreed to construction noise performance standard. Each agreement shall be completed prior to the initiation of any grading on construction within 600 m (2,000 ft) of the school grounds. Examples of noise mitigation options include construction of temporary soundwalls, and limitation of some of the noisiest construction	2006 SOCTIIP FSEIR Section 4.6.4.1
N-4	activities to periods when the schools are closed (e.g., the summer for the two public schools).  Prior to construction activities, the construction contractor shall establish haul routes that avoid passing through or adjacent to residential and school areas to the extent feasible. In general, truck routes should be directed away from residential areas and onto the I-5 to minimize the construction truck intrusion. If haul routes must pass through residential areas, haul route traffic should be limited	2006 SOCTIIP FSEIR. Section 4.6.4.1

# State Route 241 Tesoro Extension Project Applicable Mitigation Measures/Commitments/Conditions

Mitigation Measures/Commitments/Conditions		
NO.	DESCRIPTION OF COMMITMENT	COMMITMENT SOURCE
	to daytime hours (7 AM to 8 PM). The haul routes will be developed in conjunction with the applicable local jurisdictions.	
	(This measure has been revised from its original form in the Final SEIR to address the Tesoro Extension Project).  During final design of the selected Alternative, Project the F/ETCA or the implementing agency/agencies will prepare a final noise analysis based on the detailed and finalized design	
N-7	developed during final design for the selected Alternative Project. Feasibility considerations for each sound barrier must meet FHWA/Caltrans criteria including a minimum of 5 dB of noise reduction at the impacted receiver. Additional feasibility considerations are (1) topography, (2) access requirements for driveways, ramps, etc; (3) the presence of cross streets, (4) other noise sources in the area and (5) safety considerations. The TCA or the implementing agency/agencies will finalize noise mitigation requirements for the selected Alternative and coordinate design with the local agency. As appropriate, the Final Noise Assessment Technical Report and the sound barrier/berm height recommended in the Final Noise Assessment Technical Report will serve as a guideline in determining the final barrier height requirements. Other pertinent information from the Final Noise Assessment Technical Report will be incorporated into final design as appropriate.	2006 SOCTIIP FSEIR Section 4.6.4.1
	The Final Noise Assessment Technical Report will provide specific recommendations that will then be incorporated into the Construction documentation (i.e. final design) for building purposes.  (This measure has been revised from its original form in the Final SEIR to address the Tesoro	
	Extension Project).  During construction, the F/ETCA or the implementing agency/agencies shall implement permanent sound barriers, including walls, berms or combinations of walls and berms. The sound barrier	
PDF-6-1	and/or supplemental bern must provide a minimum of 5 dB of noise reduction at the impacted receiver as refined during final design. The locations of these proposed sound barrier/berms are shown on Figures by Alternative in Appendix K. The construction contractor will be responsible for constructing the sound barrier/berm for the selected Alternative and as refined during final design. The design and specifications of the sound walls, shown on Figures 5.2-79 through 5.2-82 (Appendix H of the EIS/SEIR), on MCB Camp Pendleton shall be approved by the Commanding General of Camp Pendleton.	2006 SOCTIIP FSEIR Section 4.6.4.1
NC-1	During final design, the F/ETCA shall determine the reasonableness of soundwall/berm placement and consider the life cycle of the sound barrier, the potential environmental impact of the mitigation, opinions of impacted residents, input from the public and local agencies, and social, economic and environmental factors consistent with the FHWA/Caltrans feasibility criteria.	2006 SOCTIIP FSEIR Section 4.6.4.3
aleontolog	ical Resources	
P-1	Prior to the start of any earthmoving activity, an Orange County Certified (OCC) Paleontologist will be retained to conduct pre-grading salvage of any significant exposed fossils identified by the OCC Paleontologist prior to any heavy equipment activity in a particular area. Paleontological monitoring of brush removal shall be performed by a qualified paleontologist, under the supervision of an OCC Paleontologist, to locate and salvage additional significant fossil remains not previously visible. The OCC Paleontologist shall prepare a paleontological technical report that includes methodology, results, and an inventory list of significant fossils recovered.	2006 SOCTIIP FSEIR, Section 4.23.4.2
P-2	Prior to the start of any earthmoving activity, an OCC Paleontologist shall be retained to establish procedures, following these mitigation guidelines set forth in this Paleontological Resources Technical Report, for paleontological resource monitoring by qualified paleontological monitors during grading, and procedures for temporarily halting or redirecting work to permit the sampling, identification and evaluation of the fossils as appropriate. The OCC Paleontologist shall also establish emergency procedures applicable to the discovery of unanticipated significant paleontological resources (e.g. large specimens or significant concentrations of specimens as determined by the OCC Paleontologist). The OCC Paleontologist shall be present at the pregrading conference to explain the established procedures to the construction contractors.	2006 SOCTIIP FSEIR, Section 4.23.4.2
	During all construction activities which involve soil disturbance, the following activities will be conducted:  a. An Orange County Certified Paleontologist will be retained to supervise monitoring of	
P-3	construction excavations and to produce a mitigation plan for the proposed project. Paleontological monitoring will include inspection of exposed rock units and microscopic examination of matrix to determine if fossils are present. The monitor will have authority to temporarily divert grading away from exposed fossils in order to recover the fossil specimens.	2006 SOCTIIP FSEIR, Section 4.23.4.2

### Appendix A

# State Route 241 Tesoro Extension Project Applicable Mitigation Measures/Commitments/Conditions

NO.	DESCRIPTION OF COMMITMENT	COMMITMENT SOURCE
	b. If microfossils are present, the monitor will collect matrix for processing. In order to expedite removal of fossiliferous matrix, the monitor may request heavy machinery assistance to move large quantities of matrix out of the path of construction to designated stockpile areas. Testing of stockpiles will consist of screen washing small samples (approximately 90 kilograms, or 200 pounds) to determine if significant fossils are present. Productive tests will result in screen washing of additional matrix from the stockpiles to a maximum of 2,700 kg (6,000 lbs) per locality to ensure recovery of a scientifically significant sample.	
	c. Younger Quaternary Alluvium, San Onofre Breccia and Quaternary Landslide Deposits have a low or indeterminate paleontological sensitivity level, and will be spot-checked in a periodic basis to insure that older underlying sediments are not being penetrated and fossils are not being exposed. All earth-moving in the Williams Formation, Silverado Formation, Santiago Formation, Sespe Formation, Vaqueros Formation, Sespe/Vaqueros Undifferentiated, Topanga Formation, Monterey Formation, Capistrano Formation, Niguel Formation, Older Quaternary Alluvium and Quaternary Marine and Non-Marine Terrace Deposits will be monitored full-time. The moderate to high paleontological sensitivity of these formations requires a maximum effort to recover fossils.	
	d. The Orange County Certified Paleontologist will prepare monthly progress reports to be filed with the client and the lead agencies.	
	e. Recovered fossils will be prepared to the point of curation, identified by qualified experts, listed in a database to allow analysis, and deposited in a designated repository such as a County of Orange facility, which shall have the first right-of-refusal of the collection, or the Natural History Museum of Los Angeles County or San Diego Natural History Museum.	
	f. At each fossil locality, field data forms will record the locality, stratigraphic columns will be measured and appropriate scientific samples submitted for analysis.	
	g. The Orange County Certified Paleontologist will prepare a final mitigation report to be filed with the client, the lead agencies, and the repository.	
blic Serv		
	(This measure has been revised from its original form in the Final SEIR to address the Tesoro Extension Project).	
PS-1	During final design, the F/ETCA will refine the design to the extent feasible based on engineering judgment and design standards to avoid or minimize the temporary use during construction and the permanent acquisition of land currently occupied by public services and utilities. In the event that the temporary use or permanent acquisition of this property cannot be avoided through design refinements, other mitigation measures identified for the compensation of temporary and permanent use of public services and utilities property will apply to the build Alternatives <i>Project</i> .	2006 SOCTIIP FSEIR, Section 4.24.4.2
	(This measure has been revised from its original form in the Final SEIR to address the Tesoro Extension Project).	
PS-2	During construction, in areas subject to wildland fires as determined by the OCFA, or the MCB Camp Pendleton Fire Department for areas on MCB Camp Pendleton, the contractor will be required to install signs around construction sites warning of high fire risk and of area closings during the high fire season as declared by OCFA or the MCB Camp Pendleton Fire Department	2006 SOCTIIP FSEIR, Section 4.24.4.2
	(This measure has been revised from its original form in the Final SEIR to address the Tesoro Extension Project).	
PS-3	During operation of the Corridor Caltrans will install signs along the new or improved road segments in areas subject to wildland fires as determined by the OCFA, or the MCB Camp Pendleton Fire Department for areas on MCB Camp Pendleton, warning of high fire risk and of area closings during the high fire season declared by OCFA and the MCB Camp Pendleton Fire Department.	2006 SOCTIIP FSEIR, Section 4.24.4.2
PS-4	Emergency call boxes will be installed along the road in undeveloped areas of high and extreme fire hazard, consistent with existing OCFA, Orange County Transportation Authority, Caltrans, F/ETCA and/or local jurisdiction, as appropriate, policies on emergency call boxes.	2006 SOCTIIP FSEIR, Section 4.24.4.2
PS-5	(This measure has been revised from its original form in the Final SEIR to address the Tesoro Extension alignment).	2006 SOCTIIP FSEIR,

# State Route 241 Tesoro Extension Project Applicable Mitigation Measures/Commitments/Conditions

-		
NO.	DESCRIPTION OF COMMITMENT	COMMITMENT SOURCE
	for areas on MCB Camp Pendleton.	-
	(This measure has been revised from its original form in the Final SEIR to address the Tesoro Extension Project).	
PS-6	During final design, the long term preservation/provision of access to the existing fire road grid for the OCFA, and the MCB Camp Pendleton Fire Department for areas on MCB Camp Pendleton, will be incorporated in the facility design, in consultation with the OCFA and the MCB Camp Pendleton Fire Department.	2006 SOCTIIP FSEIR, Section 4.24.4.2
	(This measure has been revised from its original form in the Final SEIR to address the Tesoro Extension Project).	2006 SOCTIIP FSEIR,
PS-7	During construction, the contractor will implement fuel modification techniques as required by the OCFA, and the MCB Camp Pendleton Fire Department in areas on MCB Camp Pendleton, in areas of fire hazard as determined by the OCFA and the MCB Camp Pendleton Fire Department.	Section 4.24.4.2
	(This measure has been revised from its original form in the Final SEIR to address the Tesoro Extension Project).	
PS-8	During final design, the F/ETCA, Caltrans and/or the City of San Clemente, as appropriate, will coordinate the addition of OPTICON or other traffic pre-emption devices as used in the City of San Clemente with the City's traffic engineer. These devices will be provided at impacted intersections, as identified in the Traffic Technical Report, to reduce impacts to fire, medical emergency and law enforcement response times.	2006 SOCTIIP FSEIR, Section 4.24.4.2
PS-9	During construction the F/ETCA will require the contractor to coordinate all temporary ramp closures and detour plans with fire, emergency medical and law enforcement providers to minimize temporary delays in response times.	2006 SOCTIIP FSEIR, Section 4.24.4.2
	(This measure has been revised from its original form in the Final SEIR to address the Tesoro	
PS-13	Extension Project).  Prior to construction of a build Alternative which if the Project will generate excess fill, the contractor will be required to offer fill for use in other development projects or to area landfills as daily cover.  Land filling of excess soil and rock material will be considered the option of last resort.	2006 SOCTIIP FSEIR, Section 4.24.4.2
ecreation	Resources	
R-5	During final design, the F/ETCA will provide for crossings of planned lateral Class I and existing and planned Class II bicycle trails, as well as hiking and equestrian trails at master planned locations across the road alignments. These trail crossings will be designed and constructed according to the standards of Caltrans and the applicable local jurisdictions. Final design will include directions to contractors related to minimizing potential disruptions to existing bicycle, riding and hiking trails during construction, as feasible.	2006 SOCTIIP FSEIR, Section 4.5.4
ocioecono	mics	
	(This measure has been revised from its original form in the Final SEIR to address the Tesoro Extension Project).	·
SE-1	During final design, the F/ETCA will refine the design to the extent feasible based on engineering judgment and design standards to avoid or minimize the permanent acquisition of land currently occupied by residential and non-residential users. In the event that the temporary use or permanent acquisition of this property cannot be avoided through design refinements, other mitigation measures identified for the compensation of temporary and permanent use of residential and non-residential property will apply to the build Alternatives <i>Project</i> .	2006 SOCTIIP FSEIR, Section 4.4.4
hreatened	and Endangered Species	37 Day 12 33
TE-1 WV-1 WW-1	Prior to construction, the F/ETCA shall designate a Project Biologist responsible for overseeing biological monitoring, regulatory compliance, and restoration activities associated with construction of the selected alternative in accordance with the adopted mitigation measures and applicable law.	2006 SOCTIIP FSEIR Section 4.12.4
TE-2 WV-2 WW-2	During final design of the project, the Project Biologist shall review the design plans and make recommendations for avoidance and minimization of sensitive biological resources. The F/ETCA Environmental and Engineering Staff shall determine the implementation of those recommendations.	2006 SOCTIIP FSEIR Section 4.12.4
TE-3 WW-3	(This measure has been revised from its original form in the Final SEIR to address the Tesoro Extension Project).	2006 SOCTIIP FSEIR Section 4.12.4

### Appendix A

# State Route 241 Tesoro Extension Project Applicable Mitigation Measures/Commitments/Conditions

NO.	DESCRIPTION OF COMMITMENT	COMMITMENT SOURCE
	A Biological Resources Management Plan (BRMP) shall be prepared prior to construction. The BRMP shall provide specific design and implementation features of the biological resources mitigation measures outlined in the resource agency approval documents. Issues to be discussed in the BRMP shall include, but are not limited to, resource avoidance, minimization, and restoration guidelines, performance standards, maintenance criteria, and monitoring requirements. The Draft BRMP shall be submitted to the USFWS, NMFS, CDFG, USACOE, RWQCB, FHWA and Caltrans for review to the extent required by permit by such agencies. The primary goals of the BRMP are to ensure that (1) the long-term perpetuation of the existing diversity of habitats in the project area and adjacent urban interface zones and minimize offsite or indirect effects; (2) the project is not likely to jeopardize the continued existence of any federally listed or state-listed endangered or threatened species; and (3) impacts to endangered and threatened species are minimized and mitigated to the maximum extent practicable. The BRMP shall contain at a minimum specific construction monitoring programs for thread-leaved brodiaea, arroyo toad, southwestern willow flycatcher, coastal California gnatacher, and least Bell's vireo. and Pacific pocket mouse.	
TE-4 WV-5	During grading activities and construction operations, the Project Biologist shall prepare a monthly biological monitoring letter report summarizing site visits, documenting adherence or violations of required habitat avoidance measures, and listing any necessary remedial measures. The report shall be submitted to the F/ETCA and/or other implementing resource agencies.  (This measure has been revised from its original form in the Final SEIR to address the Tesoro	2006 SOCTIIP FSEIR Section 4.12.4
TE-5	Extension Project).  Chain-link, wire mesh with metal poles, or similar fencing of at least 2.1 m (seven ft) in height will be erected on both sides of the selected alternative from the underpass entrance to a distance of at least 1.0 km (0.62 mile) along the corridor to "funnel" wildlife to the underpass area and to minimize wildlife attempts to cross the roadway surface. Fence height up to three m (10 ft) in height will be used in areas deemed appropriate by the Project Biologist, F/ETCA, USFWS, FHWA and Caltrans. In addition, in areas known to support the arroyo toad, a permanent mesh fonce shall be installed at the base of the chain-link fence for at least 1.0 km (0.62 mile) to keep the toads from entering onto the roadway surface.  The width and the height of the wildlife bridges specified in this mitigation measure are those provided by Caltrans as minimum standards. This approach is appropriate and such detail can be provided during further discussions for final design of the Project and only for the selected project.  To demonstrate the success of this approach, the F/ETCA has monitored seven wildlife undercrossings during the fall and spring of each year since 1999. The wildlife undercrossings are along the Foothill and Eastern Transportation Corridors and consist of bridges as well as large diameter culverts. Methods used to document the presence and diversity of wildlife using the undercrossings include scent stations, spotlight surveys, general scat surveys, and direct observations. The data have shown that there is a considerable amount of wildlife within the study area using the undercrossings. The wildlife observed using the undercrossings includes mountain lions, bobcats, coyotes, gray foxes, and mule deer. This usage demonstrates the overall success of the undercrossings in allowing wildlife continued movement throughout the region. In summary, preliminary results indicate that wildlife is continuing to use the undercrossings along the Toll Roads.  (This measure has been revised from its origin	2006 SOCTIIP FSEIR Section 4.12.4
TE-6	(Inis measure has been revised from its original form in the Final SEIR to address the Tesoro Extension Project).  Prior to construction of the-selected alternative <u>Project</u> , focused sensitive plant species surveys shall be conducted to determine the distribution of sensitive plants within the impact area of the selected alternative so appropriate avoidance, and seed collection and salvage measures for thread-leaved brodiaea can be implemented. This measure will ensure that the biologist obtains the current onsite conditions, just prior to construction, to maximize avoidance. Surveys shall be conducted from March through June which is the blooming period for this species. Locations of thread-leaved brodiaea species shall be mapped and shown on construction drawings and identified as ESAs. During final design, temporary access roads will be sited with the approval of the Project Biologist so as to avoid or minimize impacts to sensitive plant populations.	2006 SOCTIIP FSEIR Section 4.12.4
TE-7	(This measure has been revised from its original form in the Final SEIR to address the Tesoro Extension Project).  a. Prior to construction (e.g., clearing, grubbing or grading), focused surveys for the thread-leaved	2006 SOCTIIP FSEIR Section 4.12.4

# State Route 241 Tesoro Extension Project Applicable Mitigation Measures/Commitments/Conditions

Mitigation Measures/Commitments/Conditions		
NO.	DESCRIPTION OF COMMITMENT	COMMITMENT SOURCE
	through June). The locations of plants identified within the disturbance limits shall be recorded with a Global Positioning System (GPS) unit with sub-meter accuracy. The soils containing thread-leaved brodiaea shall be tested to determine soil texture, and organic matter, and transported to a native plant nursery for germination and propagation.  b. Prior to construction, soil containing thread-leaved brodiaea corms within the impact area-shall be collected from the specific locations where thread-leaved brodiaea plants were observed the prior spring by personnel experienced in the salvage of corms. Areas of soil 0.6 m by one m by 0.6 m (two ft by three ft by two ft) deep or one m by 1.3 m by 0.6 m (three ft by four ft by two ft) deep shall be collected and transported for placement in an appropriate translocation site selected by the Project Biologist. The translocation site shall be located in a conservation area within an open space dedication area within the region and shall have similar soils, aspect, slope, and hydrology to the donor site (i.e., the site from which thread-leaved brodiaea corns were collected).  c. Relocation success will be monitored for <i>ten</i> five-years. The number of relocated plants that will emerge in any one year is variable and will depend on seasonal rainfall. Relocation will be considered successful when 10 percent of the relocated population emerges and sets viable seed in any monitoring year. The success criteria may vary as determined by the Project Biologist in consultation with botanists and USFWS staff with recent experience in brodiaea transplantation methodologies in the region.	
TE-10	(This measure has been revised from its original form in the Final SEIR to address only upland habitat for this species, since the Tesoro Extension Project will not impact breeding [riparian] habitat for this species, since the Tesoro Extension Project will not impact breeding [riparian] habitat for this species).  An Arroyo Toad Resource Management Plan (ATRMP) will be prepared and will comply with the requirements of Section 7(a)(2) of the Federal Endangered Species Act. The ATRMP will be incorporated into the BRMP, and action items identified in the plan will be implemented by F/ETCA and monitored by the Project Biologist. The plan shall include measures detailing how the impact area will be surrounded with a silt fence in areas adjacent to areas known to support the arroyo toad. The locations of areas known to support arroyo toads shall be identified in the ATRMP and on the ESA maps. enclosure, and how arroyo toads will be removed and relocated from the construction impact area during the breeding season (when they are detectable by vocalizations) and placed in suitable habitat either upstream or downstream of the selected alternative during construction.  The ATRMP will identify areas pre-construction surveys adjacent to and within the Project. of collection, suitable areas for temporary housing, and restoration guidelines to be in place prior to release of toads to their original location. The plan shall be submitted to the USFWS to the extent required by such agency. The locations of areas known to support arroyo toads shall be identified in the ATRMP and on the ESA maps to comply with the requirements of the biological opinion.	2006 SOCTIIP FSEIR Section 4.12.4
TE-11	(This measure has been revised from its original form in the Final SEIR to address only upland habitat for this species, since the Tesoro Extension Project will not impact breeding [riparian] habitat for this species).  Prior to initiating any ground-disturbing activities in occupied/suitable habitats, or habitats proximal to suitable or occupied habitats for arroyo toad, in upland areas in the vicinity or adjacent to occupied habitat, exclusionary fencing shall be installed around on the perimeter of the construction area closest to the creek supporting this species. Fencing or screening approximately 60 cm (two ft) in height (30 cm [one ft] of which will be buried below the surface) shall be installed to prevent arroyo toads from entering the area after the onset of construction. The fencing will be installed at least 14 days prior to the initiation of work and must be made of a material appropriate to preclude any arroyo toads from entering the construction area. Fencing will be removed each winter during construction and at the end of project construction. Vehicle use will be restricted within areas known to support populations of the arroyo toad that are shown on the ESA maps. Fencing will remain in place during construction and will be allowed to be removed at the end of Project construction or when focused surveys have determined that the species does not occur within one mile of the proposed impact area.	2006 SOCTIIP FSEIR Section 4.12.4
TE-12	(This measure has been revised from its original form in the Final SEIR to address only upland habitat for this species, since the Tesoro Extension Project will not impact breeding [riparian] habitat for this species).  The Project Biologist shall conduct three focused arroyo toad surveys within the fenced construction	2006 SOCTIIP FSEIR Section 4.12.4

# State Route 241 Tesoro Extension Project Applicable Mitigation Measures/Commitments/Conditions

Mitigation Measures/Commitments/Conditions		
NO.	DESCRIPTION OF COMMITMENT	COMMITMENT SOURCE
	site for arroyo toads a minimum of 14 nights prior to initiating project construction. If climatic conditions are not appropriate for arroyo toad movement during the surveys, the Project Biologist may attempt to illicit a response from the arroyo toads, during nights with temperatures of 13°C (55°F) or greater, by spraying the project area with water to simulate a rain event. During construction, arroyo toads surveys will be performed a minimum of once per week and on all nights where the combination of rain/humidity and temperature would increase the movement of arroyo toads.	
	If arroyo toads are <u>incidentally</u> found within the construction side of the exclusionary fencing, arroyo toads will be removed by the Project Biologist and relocated from the construction impact area and placed in suitable habitat either upstream or downstream of the construction area as outlined in the Arroyo Toad Resource Management Plan.	
TE-13	The Contractor shall locate staging areas for construction equipment outside of areas within the jurisdiction of the USACOE or CDFG known to support arroyo toad to minimize impacts to sandy creek benches that may provide aestivating habitat for the arroyo toad to avoid taking any individuals.	2006 SOCTIIP FSEIR Section 4.12.4
	(This measure has been revised from its original form in the Final SEIR to address only upland habitat for this species, since the Tesoro Extension Project will not impact breeding [riparian] habitat for this species).	
TE-14	When conducting construction and/or other ground-disturbing activities in arroyo toad-occupied habitats or in adjacent upland areas proximal to known arroyo toad habitats, the Contractor shall cover all grubbing spoils or other grading debris with plastic sheeting to prevent arroyo toads from opportunistically burrowing in these exposed and friable soil piles. This sheeting must be placed on the soil piles before sunset and shall remain on (during nighttime hours) for the duration of the construction/ground disturbing activities. The areas where these measures must be implemented shall be determined by the Project Biologist in coordination with the USFWS. If the sheeting does not remain in place due to unforeseen circumstances, (inclement weather or other disturbances) a biologist will monitor the soil piles for the arroyo toad. Any arroyo toads found within the soil piles will be removed and relocated as outlined in the Arroyo Toad Resource Management Plan.	1
E-15	(This measure has been revised from its original form in the Final SEIR to address only upland habitat for this species, since the Tesoro Extension Project will not impact breeding [riparian] habitat for this species).	2006 SOCTIIP FSEIR
E-15	The Contractor shall not drive upon construction roads or other roads/surfaces within 300 feet of adjacent to arroyo toad occupied habitat after sunset. If the site must be accessed, a biologist permitted to handle arroyo toad must be present in the vehicle to identify any individuals on the road and the vehicle shall not exceed a speed of 16 km per hour (10 miles per hour) within these areas.	Section 4.12.4
<sup>-</sup> E-18	(This measure has been revised from its original form in the Final SEIR to address the Tesoro Extension Project).  To minimize and offset adverse effects of the selected alternative <u>Project</u> on the coastal California gnatcatcher, habitat suitable for this species (as determined by the Project Biologist) shall be grubbed from the project footprint area from September to February if feasible (generally outside the breeding season for these species). The Project Biologist shall survey the suitable habitat within the areas to be grubbed one day prior to any vegetation disturbance to determine the location and numbers of coastal California gnatcatchers. The Project Biologist will be on-site and present during all suitable habitat clearing and removal activities to minimize the potential for individual coastal California gnatcatchers to be wounded or killed during the clearing of habitat.	2006 SOCTIIP FSEIR Section 4.12.4
TE-19	If grubbing activities are unavoidable during the coastal California gnatcatcher breeding season, which is between February and August, the following measures will be implemented:  Surveys by the Project Biologist will be conducted a minimum of three times on separate days after the initiation of the nesting season to determine the presence of coastal California gnatcatchers, nest building activities, egg incubation activities, or brood rearing activities. These surveys will be conducted within the week prior to the initiation of brushing, grading, or other construction activities. One survey will be conducted the day immediately prior to the initiation of work. The USFWS will be notified in writing seven days prior to the initiation of surveys.	2006 SOCTIIP FSEIR Section 4.12.4
	If no nest(s), nesting behavior, or brood rearing activities are detected, work may commence. Prior to and during work activities, the Project Biologist will locate any individual coastal California	

# State Route 241 Tesoro Extension Project Applicable Mitigation Measures/Commitments/Conditions

Mitigation Measures/Commitments/Conditions		
NO.	DESCRIPTION OF COMMITMENT	COMMITMENT SOURCE
,	gnatcatchers on-site and direct operators to begin in an area away from the birds. The pattern of brushing/grubbing activities will be designed to optimize opportunities for flushed birds to be directed towards the open space areas in the vicinity of the impact area.	
	During construction, no activity will occur within approximately 150 m (500 ft) of active nests.	
	(This measure has been revised from its original form in the Final SEIR to address the Tesoro Extension Project).	
TE-20	To minimize and offset adverse effects of the selected alternative <u>Project</u> on the least Bell's vireo, suitable habitat for this species, as determined by the Project Biologist, shall be grubbed from the impact area from 16 September to 14 March (generally outside the breeding season for this species). , if feasible.	2006 SOCTIP FSEIR Section 4.12.4
	If grubbing activities between 15 March and 15 September (generally within the breeding season for the least Bell's vireo) are unavoidable, the following contingency measures will be implemented:	
TE-21	a. Surveys by the Project Biologist will be conducted a minimum of three times on separate days after the initiation of the nesting season to determine the presence of least Bells' vireos, nest building activities, egg incubation activities, or brood rearing activities, These surveys will be conducted within the week prior to the initiation of brushing, grading, or other construction activities. One survey will be conducted the day immediately prior to the imitation of work. The USFWS will be notified in writing prior to the initiation of surveys.	2006 SOCTIIP FSEIR Section 4.12.4
	b. If no nest(s), nesting behavior, or brood rearing activities are detected, work may commence. Prior to and during work activities, the Project Biologist will locate any individual least Bell's vireos on-site and direct operators to begin in an area away from the birds. The pattern of brushing/grubbing activities will be designed to optimize opportunities for flushed birds to be directed towards the open space areas in the vicinity of the impact area.	
201 -	c. During construction, no activity will occur within approximately 150 m (500 ft) of active nests.	
	a. To minimize indirect disturbance of nesting least Bell's vireos, the Contractor will not engage in any construction activities within 61 m (200 ft) of occupied least Bell's vireo habitat between the hours of 0600 and 1100 every day during the peak nesting period of 1 April to 15 July of any given calendar year if said construction activities result in noise readings greater than 60 dBA measured at the edge of the territory of the vireo in the area.	
TE-22	b. For construction, temporary or permanent noise barriers may be installed under the direction of the Project Biologist and USFWS to reduce noise levels. The Project Biologist shall be responsible for monitoring the noise level.	2006 SOCTIIP FSEIR Section 4.12.4
	c. The Project Biologist shall be responsible for all noise monitoring reports which shall include, at a minimum, (1) baseline noise measurements at known least Bell's vireo nesting sites within riparian communities within the impacts area, prior to construction, (2) the effect construction noise has on nesting pairs in the vicinity of construction, (3) baseline noise measurements at known nesting adjacent to the alignment, prior to traffic, and (4) the effect traffic noise has on nesting pairs in the vicinity of the selected alignment. These reports will be submitted to the F/ETCA or other implementing agencies.	
5.4	(This measure has been revised from its original form in the Final SEIR to address the Tesoro Extension Project).	
E-25 IV-11	To partially mitigate impacts, the F/ETCA has identified additional habitat preservation and restoration activities in the Upper Chiquita Canyon Conservation Area. The Upper Chiquita Canyon Conservation Area consists of approximately 478.7 hectares (1,182 acres) created by the F/ETCA to mitigate biological impacts resulting from construction of the FTC N and other projects. Of these 478.7 hectares (1,182 acres), 327 credits have been set aside as a mitigation bank for future project impacts. The Conservation Area was originally under substantial threat for development and the resources within the Area have been conserved, but otherwise would have been lost or substantially degraded. In addition, the Upper Chiquita Canyon Conservation Area provides opportunities for preservation activities consisting of additional habitat for oak woodland and	2006 SOCTIIP FSEIR Section 4.12.4
	sensitive plant species.	

# State Route 241 Tesoro Extension Project Applicable Mitigation Measures/Commitments/Conditions

Mitigation Measures/Commitments/Conditions		
NO.	DESCRIPTION OF COMMITMENT	COMMITMENT SOURCE
	oak woodland, non-wetland drainages, coastal sage scrub, coastal sage scrub/native perennial grassland ecotone, and native perennial grassland habitats. These opportunities for preservation and restoration activities would also serve to mitigate impacts on sensitive plants for the SOCTHP Alternatives <u>Project</u> .	
	a. Impacts to scrub communities (and all sub-types thereof except floodplain sage scrub) shall be mitigated through the use of scrub mitigation credits in the Upper Chiquita Canyon Conservation Easement area and additional preservation (if necessary). The Upper Chiquita Canyon Conservation Easement area currently contains 327 mitigation credits approved by the USFWS and CDFG. The scrub areas impacted by the <i>Project</i> selected alternative will be mitigated by a combination of roadway slope revegetation and habitat credits at a to hectare ratio of 2.54:1 for a total of 227 habitat credits at Upper Chiquita Canyon Conservation Easement and 69.23 acres of roadway slope revegetation 0.40 ha impact or one two and a half Upper Chiquita Canyon Conservation Easement mitigation credit for every 1.0 ac lost).	
	b. Any additional scrub areas restored within the Upper Chiquita Canyon Conservation Easement area may be added to the credit total, with the approval of the USFWS, and applied to the mitigation ratio accordingly. The F/ETCA and the USFWS shall determine the criteria for the establishment of the new credits for the restored areas pursuant to the Upper Chiquita Canyon Conservation Bank Agreement which was entered into with the USFWS and the CDFG.	
	c. Any scrub areas that are impacted by the selected alignment and that have not been mitigated by the use of the Upper Chiquita Canyon Conservation Easement mitigation credits (i.e., impact area exceeds mitigation credits available) shall be mitigated through preservation <i>or revegetation at a ratio of</i> 2.5:1 mitigation to impact ratio 1:1 (0.4 ha [ene ac] for every 0.4 ha [ene ac] lost), or other mitigation requirement that is necessary to meet the regulatory standards of an applicable state or federal regulatory program.] depending on the quality of the habitat impacted.	
	Impacts to native grasslands shall be mitigated at a 1:1 ratio through either preservation or restoration in designated open space (e.g., Upper Chiquita Canyon Conservation Easement). Should restoration be proposed, the restoration areas shall be located in areas deemed appropriate by the project biologist for native grassland restoration. Restoration areas shall occur within dedicated open space areas including, but not limited to, the Upper Chiquita Canyon Conservation Easement area. The restoration program for native grassland areas shall be included in the BRMP and shall include the following measures.  - Site analysis for appropriate soils.  - Site preparation specifications based on site analysis, including but not limited to grading, and weeding.  - Specifications for plant and seed material appropriate to the locality of the mitigation site and the timing of restoration activities.  - Specifications for site maintenance to establish the habitats, including but not limited to weeding and temporary irrigation.	
E-26 /V-12	Restoration areas shall be considered successful at five years if the following standards are achieved:  - The site does not require substantial maintenance for at least two consecutive years during the monitoring period.  - The site must exhibit evidence of natural recruitment of native species, including plant reproduction and/or setting of seeds.  - Soil at the site exhibits a level of beneficial arbuscular mycorrhizal fungi that is comparable to an	2006 SOCTIIP FSEIR Section 4.12.4
	appropriate reference site, as demonstrated through soil infestivity potential.  - Absolute percent cover of native species is comparable to the absolute cover of native species at an appropriate reference site within an 80 percent confidence limit.  - An index of species diversity of the restored and/or created habitat areas is statistically comparable to an appropriate reference site within an 80 percent confidence limit.  Monitoring shall be conducted for five years (or less if site meets success criteria as designated	
	above earlier) to ensure successful establishment of native grassland vegetation within the restored areas. If success standards are not met, remedial measures, hydroseeding, or introduction of container stock shall be implemented as directed by the Project Biologist.  (This measure has been revised from its original form in the Final SEIR to address the Tesoro	
E-27 ∕V-38	Extension Project).  Impacts to floodplain sage scrub, riparian herb, and other sub-types within the Vernal Pools, Seeps,	2006 SOCTIIP FSEIR Section 4.12.4

### Appendix A

# State Route 241 Tesoro Extension Project Applicable Mitigation Measures/Commitments/Conditions

Mitigation Measures/Commitments/Conditions		
NO.	DESCRIPTION OF COMMITMENT	COMMITMENT SOURCE
	and Wet Meadows and Marsh plant communities shall be mitigated at a 1:1 ratio or other ratio that compensates for functions and values. Mitigation shall consist of creating the above mentioned community types in the approximate proportions in which they currently exist within the impact area or as otherwise required by the resource agencies. Creation areas shall occur within dedicated open space areas including, but not limited to, the Upper Chiquita Canyon Conservation Easement area. The creation program for the above areas shall be included in the BRMP and shall include the following measures.	
	<ul> <li>Site analysis for appropriate soils and hydrology.</li> <li>Site preparation specifications based on site analysis, including but not limited to grading, and weeding.</li> <li>Soil and plant material salvage from impact areas, as appropriate to the timing of impact and restoration as well as the location of restoration sites.</li> </ul>	
	<ul> <li>Specifications for plant and seed material appropriate to the locality of the mitigation site.</li> <li>Specifications for site maintenance to establish the habitats, including but not limited to weeding and temporary irrigation.</li> </ul>	
	Creation areas shall be considered successful if the following standards are achieved: The site does not require substantial maintenance for at least two consecutive years during the monitoring period.  - The site must exhibit evidence of natural recruitment of native species, including plant	
	reproduction and/or setting of seeds.  - Absolute percent cover of native species is comparable to the absolute cover of native species at an appropriate reference site within an 80 percent confidence limit.  - An index of species diversity of the restored and/or created habitat areas is statistically comparable to an appropriate reference site within an 80 percent confidence limit.	
	Monitoring shall be conducted for five years (or less if success criteria are met as designated above earlier) to ensure successful establishment of hydrophytic vegetation within the restored/created areas by wetland species. If success standards are not met, remedial measures, seeding, or introduction of container stock shall be implemented as directed by the Project Biologist.	
	Impacts to riparian scrub, woodland, and forest communities (as defined in Section 5.0 of the NES) shall be mitigated by mitigation of such communities at a 1:1 ratio or other ratio that compensates for functions and values. Mitigation areas shall occur within dedicated open space areas including, but not limited to, the Upper Chiquita Canyon Conservation Easement area as determined by the Project Biologist. The restoration program shall be detailed with the BRMP.	
	Prior to restoration of these communities, hydrological testing and monitoring of the creation site shall be conducted to determine that sufficient hydrology exists to support the community. If necessary, a temporary irrigation program shall be incorporated into the mitigation design to ensure successful establishment of the community.	
E-28 V-39	The following performance standards shall apply for the restoration of these areas (except for southern coast live oak riparian forest). Restoration shall be considered successful if:  - The site does not require substantial maintenance for at least two consecutive years during the monitoring period.  - The site must exhibit evidence of natural recruitment of native species, including plant reproduction and/or setting of seeds.	2006 SOCTIIP FSEIR Section 4.12.4
	<ul> <li>Absolute percent cover of native upper and mid canopy species is 70 percent in forest scrub communities and five percent in woodland communities.</li> <li>An index of species diversity of the restored areas is statistically comparable to an appropriate reference site within an 80 percent confidence limit.</li> </ul>	00000114.12.4
	For southern coast live oak riparian forest, the following standards shall apply:  - The site does not require substantial maintenance and meets the success criteria established for this community for at least two consecutive years during the monitoring period.  - The site must exhibit evidence of natural recruitment of native species, including plant reproduction and/or setting of seeds.  - Absolute percent cover of native upper and mid canopy species is 50 percent, with five percent	
	Advisible percent cover of native upper and mid canopy species is 50 percent, with five percent cover from oak trees.      An index of species diversity of the restored areas is statistically comparable to an appropriate reference site within an 80 percent confidence limit.	

# State Route 241 Tesoro Extension Project Applicable Mitigation Measures/Commitments/Conditions

Mitigation Measures/Commitments/Conditions		
NO.	DESCRIPTION OF COMMITMENT	COMMITMENT SOURCE
	Monitoring shall be conducted for a minimum of five ten years to ensure successful establishment of the restored areas. If success standards are not met, remedial measures including introduction of additional container stock and adjusting of irrigation shall be implemented as directed by the Project Biologist.	
ΓE-29 ΛV-40	Impacts to open water shall be mitigated at a 1:1 ratio by the creation of wetlands and impounded features to be incorporated into the herbaceous riparian habitat. The open water mitigation areas shall be located at a site determined by the Project Biologist to have hydrology sufficient to support the desired open water feature. Appropriate hydrological and soils testing shall be performed to ensure that the created open water area function properly. Creation of open water areas shall be maintained as part of the herbaceous riparian habitat restoration.	2006 SOCTIIP FSEIR Section 4.12.4
	Flycatcher Avoidance Measure #1.	
TE-SWF-1	To avoid adverse effects on the southwestern willow flycatcher, suitable habitat for this species, as determined by the Project Biologist, shall be grubbed from the impact area from 16 September to 14 March (generally outside the breeding season for this species).	Tesoro BA (November 2012), Section 4.5.3.
	Flycatcher Avoidance Measure #2.	
TE-SWF-2	If grubbing activities between 15 March and 15 September (generally within the breeding season for the southwestern willow flycatcher) are unavoidable, the following contingency measures will be implemented:  a) Surveys by the Project Biologist will be conducted a minimum of three times on separate days after the initiation of the nesting season to determine the presence of southwestern willow flycatcher, nest building activities, egg incubation activities, or brood rearing activities. These surveys will be conducted within the week prior to the initiation of brushing, grading, or other construction activities. One survey will be conducted the day immediately prior to the initiation of work. The USFWS will be notified in writing prior to the initiation of surveys. b) If no nest(s), nesting behavior, or brood rearing activities are detected, work may commence. Prior to and during work activities, the Project Biologist will locate any individual southwestern willow flycatchers on-site and direct operators to begin in an area away from the birds. The pattern of brushing/grubbing activities will be designed to optimize opportunities for flushed birds to be directed towards the open space areas in the vicinity of the impact area. c) During construction, no activity will occur within approximately 150 meters (500 feet) of active nests.	Tesoro BA (November 2012), Section 4.5.3.
TE-SWF-3	Flycatcher Avoidance Measure #3.  To minimize indirect disturbance of nesting southwestern willow flycatchers, the Contractor will not engage in any construction activities within 200 feet of occupied southwestern willow flycatcher habitat between the hours of 0600 and 1100 every day during the peak nesting period of 1 April to 15 July of any given calendar year if said construction activities result in noise readings greater than 60 dBA measured at the edge of the territory of the southwestern willow flycatcher in the area.  a) For construction, temporary or permanent noise barriers may be installed under the direction of the Project Biologist and USFWS to reduce noise levels. The Project Biologist shall be responsible for monitoring the noise level.  b) The Project Biologist shall be responsible for all noise monitoring reports which shall include, at a minimum, (1) baseline noise measurements at southwestern willow flycatcher nesting sites within riparian communities within the impacts area, prior to construction, (2) the effect construction noise has on nesting pairs in the vicinity of construction, (3) baseline noise measurements at known nesting adjacent to the alignment, prior to traffic, and (4) the effect traffic noise has on nesting pairs in the vicinity of the selected alignment. These reports will be submitted to the F/ETCA or other implementing agencies.	Tesoro BA (November 2012), Section 4.5.3.
Utilities		
	(This measure has been revised from its original form in the Final SEIR to address the Tesoro Extension Project).	
U-1	As early as possible during final design, the F/ETCA will consult with each utility provider/owner to avoid or reduce potential impacts on existing and planned utilities through design refinements. Should impacts be unavoidable, all affected facilities shall be relocated or protected in place prior to, during or after construction, as appropriate, and in accordance with the methods and designs approved by the affected utility provider/owner. For utilities located on MCB Camp Pendleton, as	2006 SOCTIIP FSEIR Section 4.24.4.2.

### Appendix A

# State Route 241 Tesoro Extension Project Applicable Mitigation Measures/Commitments/Conditions

Mitigation Measures/Commitments/Conditions		
NO.	DESCRIPTION OF COMMITMENT	COMMITMENT SOURCE
	early as possible the F/ETCA will consult with and receive approval from the Marine Corps on any utility relocations or realignments prior to discussing the proposed activities with utility providers.	
U-2	(This measure has been revised from its original form in the Final SEIR to address the Tesoro Extension Project).  Consistent with requirements of the Uniform Relocation Assistance and Real Property Acquisition Policies Act of 1970, the F/ETCA will negotiate with utility providers whose facilities will be temporary used, relocated, and/or permanently acquired to determine appropriate action and/or compensation to mitigate for the temporary use, relocation and/or permanent acquisition of their property-easement rights.	2006 SOCTIIP FSEIR Section 4.24.4.2.
Water Qua	lity	
WQ-1	The F/ETCA will preserve to the extent feasible existing vegetation at areas on the construction site where either no construction activity is planned or where it will occur at a later date. The vegetation will be preserved according to the California Storm Water BMPs Municipal Handbook (1993) as listed in the RMP.	2006 SOCTIIP FSEIR Section 4.9.6.2.
WQ-2	(This measure has been revised from its original form in the Final SEIR to address the Tesoro Extension Project).  The F/ETCA will implement construction site BMPs as appropriate, during construction of the proposed projectSOCTHP Alternatives. These BMPs are described in the California Best Management Practice Handbooks for Construction (March 20031993, revision pending), Caltrans, SWMP and Storm Water Quality Handbooks. BMP categories include measures for temporary sediment control, temporary soil stabilization, scheduling, preservation of existing vegetation, conveyance controls, wind control, temporary stream crossings and waste management as well as many other measures which may be implemented during construction of a highway project.  These measures are consistent with requirements set forth under the California State Water Resources Control Board (SWRCB) Order No. 99-08-DWQ, National Pollutant Discharge Elimination System (NPDES) General Permit No. CAS000002 (General Construction Permit (NPDES General Permit for Storm Water Discharges Associated with Construction and Land Disturbance activities Order No. 2009-0009-DWQ, NPDES No. CAS 000002), which governs storm water and non-storm water discharges during construction activities, as well as with those requirements set forth in the Caltrans Permit Order No. 99 - 06 - DWQ (CAS 000003). These BMPs are directed at reducing storm runoff pollutants and eliminating non-storm water discharges.	2006 SOCTIIP FSEIR Section 4.9.6.2.
WQ-3	Prior to start of soil-disturbing activity at the project site, a Notice of Intent (NOI) and Storm Water Pollution Prevention Plan (SWPPP) will be prepared in accordance with and to partially fulfill the General Construction Permit. The SWPPP will be prepared per the SWPPP and Water Pollution Control Program (WPCP) Preparation Manual, (Storm Water Quality Handbooks, November 2000.) The SWPPP will meet the applicable provisions of Sections 301 and 402 of the CWA by requiring controls of pollutant discharges that utilize best available technology (BAT) which is economically achievable and best conventional pollutant control technology (BCT) to reduce pollutants. The SWPPP will be implemented concurrently with commencement of the soil-disturbing activity. The SWPPP will need to be certified in accordance with the signatory requirements of the General Construction Permit.	2006 SOCTIIP FSEIR Section 4.9.6.2.
WQ-4	(This measure has been revised from its original form in the Final SEIR to address the Tesoro Extension Project).  Emergency planning for highway spills will be addressed by both operational and structural BMPs. The F/ETCA will take primary responsibility for spill clean-up and contingencies during construction and operation of the project, though coordination with other agencies will be necessary.  Operational BMPs include immediate emergency notification through 911 during a spill event. After emergency notification, the following notifications will occur:  - The local fire department and the Orange County Fire Authority will then be notified, and emergency actions (road closures, medical evacuation, cleanup of hazardous materials, etc.) will be taken; if the spill occurs on or affects MCB Camp Pendleton, these authorities will be notified.  - If the spill is above the Reportable Quantity (RQ), the State Office of Emergency Services (800.852.7550) will be contacted and a control number provided. The National Response Center (800.424.8802) will be contacted to comply with Comprehensive Environmental Response, Compensation and Liability Act (CERCLA) requirements. The California Hazardous Material Incident Reporting System (CHMIRS) (916.427.4287) will be notified (assuming the spill volume is more than four liters (two gallons)) and appropriate forms filled out.	2006 SOCTIIP FSEIR Section 4.9.6.2.

# State Route 241 Tesoro Extension Project Applicable Mitigation Measures/Commitments/Conditions

Mitigation Measures/Commitments/Conditions		
NO.	DESCRIPTION OF COMMITMENT	COMMITMENT SOURCE
	Structural BMPs consist of mechanisms within water quality BMPs to prevent large spills from reaching watercourses. These BMPs could consist primarily of operation valves at outlet works (e.g., from basins) that could be closed in an emergency. In this event, cleanup of hazardous materials and pollutants will be required within the basins to remove contaminated materials.	
WQ-5	When an alternative is selected for implementation an Operations, Maintenance and Monitoring Plan will be developed in consultation with the appropriate agencies, i.e. Caltrans. Maintenance objectives for project BMPs will be addressed and formalized in the Operation, Maintenance and Monitoring Plan. Caltrans will monitor the BMPs to ensure maintenance objectives are being met. Details of the monitoring will comply with Caltrans Storm Water Policy and requirements of the 401 Certification with Caltrans as the holder of the statewide permit for state highways.	2006 SOCTIIP FSEIR Section 4.9.6.2.
	(This measure has been revised from its original form in the Final SEIR to address the Tesoro Extension Project).	
WQ-6	For the Corridor Alternatives <u>Project</u> , the F/ETCA will monitor Caltrans' maintenance of the BMPs for five years to assure compliance with maintenance criteria and schedules. The F/ETCA will provide annual reports to the Regional Water Quality Control Boards documenting the maintenance of the BMPs.	2006 SOCTIIP FSEIR Section 4.9.6.2.
WV-4 WW-5 CDFG-21	During grading activities and/or construction operations, the Project Biologist shall conduct monitoring within and adjacent to sensitive habitats including installation of protective devices (silt fencing, sandbags, fencing, etc.), installation and/or removal of creek crossing fill, construction of access roads, vegetation removal, column installation, false work installation and removal, and other associated construction activities, as deemed appropriate by the Project Biologist.	2006 SOCTIIP FSEIR Section 4.11.4.
VV-6	Prior to the commencement of grading activities or other activities involving vegetation/habitat removal, the Project Biologist shall attend preconstruction meetings with construction foremen, bridge engineers, and the F/ETCA to confirm that all environmental conditions are discussed. Monthly, or on an as needed basis, new construction personnel shall complete an educational program. Issues to be covered will include, but are not limited to, environmental measures for avoiding impacts to sensitive biological resources, ESAs, waste disposal, vehicle transportation routes, seasonal restrictions, fueling/maintenance restrictions, and other relevant topics.	2006 SOCTIIP FSEIR Section 4.11.4.
<b>∧</b> ∨-7	In conjunction with final design, the Project Biologist shall work closely with the Contractor to develop native plant palettes for revegetation areas adjacent to the roadway that abut natural open space and will be implemented by the Contractor. Final landscape design plans, which will be approved by the F/ETCA, shall reflect the following and shall be incorporated into the BRMP:  - The landscaping along the corridor in open space (non-urban) areas shall be a mix of native, non-invasive, drought tolerant plant species from the scrub, grassland, and chaparral communities. All plants used shall comply with federal, state, and county laws requiring inspection of infestation. The vendor shall provide certification of inspection from the County of Orange and/or San Diego department of agriculture. The Project Biologist shall also inspect all plants before accepting delivery.  - The landscaping community type installed shall be consistent with the plant communities that occur in the vicinity of the intended landscape area.  - Seeds, cuttings, and potted plants shall be collected from local plant material as appropriate, supplemented by material from native plant nurseries. The seed vendor shall furnish certification that the seed has been tested for purity by a certified seed laboratory and does not contain seed of any non-native, invasive species.  - Native California plant species found in the project area shall be used. Invasive, noxious weed, or non-native species identified on the State of California List of Noxious Weed Species or the California Exotic Pest Plant Council Exotic Pest Plants (CalEPPC) of Greatest Ecological Concern in California List shall not be used in landscaping along open space areas.  - All mulches used shall be free of invasive species seed.  - Landscape areas shall be subject to maintenance during plant establishment (i.e., non-native species removal) that will be directed by the Project Biologist. However, the landscape areas shall not be subject to performance standards and will not be	2006 SOCTIIP FSEIR Section 4.11.4.

### Appendix A

# State Route 241 Tesoro Extension Project Applicable Mitigation Measures/Commitments/Conditions

area. This is due to the limited number of indigenous plant species included within the Orange County Fire Authority Fuel Modification Plant List.  In conjunction with the development of final plans and specifications for construction, or other	COMMITMENT SOURCE
County Fire Authority Fuel Modification Plant List.  In conjunction with the development of final plans and specifications for construction, or other	-
activities involving vegetation/habitat removal, the Project Biologist shall review and approve the contractor's map of all sensitive habitats (Environmentally Sensitive Areas) within 152.4 meters (500 feet) of the grading limits on the grading plans. The ESA maps shall be prepared by the construction contractor's qualified biologist and approved by the F/ETCA. All ESAs to be avoided and performance standards established by the resource agencies shall be clearly noted on the grading, construction, and landscape plans. Additionally, the landscape plans shall indicate that plant materials be local southern Orange County natives.	2006 SOCTIIP FSEIR Section 4.11.4.
construction access, parking, or storage of equipment or materials will be permitted within marked ESAs or other jurisdictional areas; (2) to the maximum extent practicable, construction access points shall be limited in proximity to protected habitat; (3) waste, dirt, and trash shall not be deposited on protected habitat; (4) vehicle transportation routes shall be confined to the narrowest practicable area in areas adjacent to marked, protected habitats during construction/operations activities, (5) no construction personnel shall be permitted access to these areas except for the purpose of invasive species removal without the Project Biologist's approval, and (6) disposal of	2006 SOCTIIP FSEIR Section 4.11.4.
Prior to the commencement of grading activities or other activities involving vegetation/habitat removal, the Project Biologist shall field verify that protective fencing (t bar/yellow rope and silt fencing when construction is upslope from sensitive habitat) has been installed along the disturbance limits. Additionally, the Project Biologist shall verify that all other Caltrans procedures for ESAs, identified and mapped on grading plans, have been installed by the construction contractor. These protective fencings shall be field verified by the Project Biologist on a regular basis.	2006 SOCTIIP FSEIR Section 4.11.4.
replacing, creating, restoring, or preserving (1) 0.4047 ha (one ac) of the identified resource for every 0.4047 ha (one ac) of the applicable resource impacted by the project, or (2) such other mitigation requirement that is necessary to meet the regulatory standards of an applicable state or federal regulatory program. Preservation and restoration areas shall occur within dedicated open space areas including, but not limited to, the Upper Chiquita Canyon Conservation Easement area as determined by the Project Biologist.  b. The restoration program shall be detailed with the BRMP. Prior to restoration of these communities, hydrological testing and monitoring of the creation site shall be conducted to determine that sufficient hydrology exists to support the community. If necessary, a temporary irrigation program shall be incorporated into the mitigation design to ensure successful establishment of the community. The RMP will address issues of detention and settlement basin design for mitigation requirements in relation to water quality.  The following performance standards shall apply for the restoration of elderberry woodland areas. Restoration shall be considered successful if:  The site does not require substantial maintenance for at least two consecutive years during the monitoring period.  The site must exhibit evidence of natural recruitment of native species, including plant reproduction and/or setting of seeds.  Absolute percent cover of native upper and mid canopy species is 70 percent.  An index of species diversity of the restored areas is statistically comparable to an appropriate reference site within an 80 percent confidence limit.  For coast live oak woodland, the following standards shall apply:  The site does not require substantial maintenance and meets the success criteria established for this community for at least two consecutive years during the monitoring period.  The site must exhibit evidence of natural recruitment of native species, including plant	2006 SOCTIIP FSEIR Section 4.11.4.
<ul> <li>Absolute percent cover of native upper and mid canopy species is 50 percent, with five percent cover from oak trees.</li> <li>An index of species diversity of the restored areas is statistically comparable to an appropriate reference site within an 80 percent confidence limit.</li> </ul>	
	(500 feet) of the grading limits on the grading plans. The ESA maps shall be prepared by the construction contractor's qualified biologist and approved by the FFETCA. All ESAs to be avoided and performance standards established by the resource agencies shall be clearly noted on the grading, construction, and landscape plans. Additionally, the landscape plans shall indicate that plant materials be local southern Orange County natives.  Caltrans procedures shall be followed for the protection of ESAs. These procedures are: (1) no construction access, parking, or storage of equipment or materials will be permitted within marked ESAs or other jurisdictional areas; (2) to the maximum extent practicable, construction access points shall be limited in proximity to protected habitat; (3) waste, dirt, and trash shall not be deposited on protected habitat; (3) waste, dirt, and trash shall not be deposited on protected habitat; (4) vehicle transportation routes shall be confined to the narrowest practicable area in areas adjacent to marked, protected habitats during construction/operations activities, (5) no construction personnel shall be permettled access to these areas except for the purpose of invasive species removal without the Project Biologist's approval, and (6) disposal of trash adjacent to ESAs shall be removed/emptied on a daily basis.  Prior to the commencement of grading activities or other activities involving vegetation/habitat removal, the Project Biologist shall field verify that protective fencing (t barlyellow rope and silt fencing when construction is upslope from sensitive habitat) has been installed along the disturbance limits. Additionally, the Project Biologist shall everify that all other Caltrans procedures for ESAs, identified and mapped on grading plans, have been installed by the construction contractor. These protective fencings shall be field verified by the Project Biologist on a regular basis.  a. FI/ETCA will mitigate impacts to coast live oak and elderberry woodland communities by repl

### Appendix A

# State Route 241 Tesoro Extension Project Applicable Mitigation Measures/Commitments/Conditions

NO.	DESCRIPTION OF COMMITMENT	COMMITMENT SOURCE
	successful establishment of the restored areas. If success standards are not met, remedial measures including introduction of additional seed and/or container stock and adjusting of irrigation shall be implemented as directed by the Project Biologist.	
WV-14	In conjunction with construction activity, the Contractor shall control dust accumulation on natural vegetation at the source of disturbance by standard dust control measures (Mestre Greve Associates 2003).	2006 SOCTIIP FSEIR Section 4.11.4.
/V-15	Prior to final design of the selected alternative, the Project Biologist shall ensure that the location of the proposed wildlife bridges and culvert identified in the NES will provide adequate travel capabilities, contain adequate vegetation cover, have adequate daylight, and have appropriate fencing to encourage animals to use these underpasses. Upon selection of and refinement to, the selected alternative, smaller culverts and bridges that will be necessary to provide drainage and/or avoid impacts to jurisdictional areas shall also be designed, at the direction of the Project Biologist, to promote local and regional wildlife movement.	2006 SOCTIIP FSEIR Section 4.11.4.
	Prior to, or in conjunction with, the permit of application and/or process, Caltrans (Environmental and Maintenance) and resource agencies are to be given an opportunity for review and approval of the design of wildlife movement bridges, undercrossings, and culverts.  The width and the height of the wildlife bridges specified in this mitigation measure are those	
WV-16	provided by Caltrans as minimum standards. This approach is appropriate and such detail can be provided during further discussions and only for the selected project. To demonstrate the success of this approach, the F/ETCA has monitored seven wildlife undercrossings during the fall and spring of each year since 1999. The wildlife undercrossings are along the Foothill and Eastern Transportation Corridors and consist of bridges as well as large diameter culverts.	-
	Methods used to document the presence and diversity of wildlife using the undercrossings include scent stations, spotlight surveys, general scat surveys, and direct observations. The data have shown that there is a considerable amount of wildlife within the study area using the undercrossings. The wildlife observed using the undercrossings includes mountain lions, bobcats, coyotes, gray foxes, and mule deer. This usage demonstrates the overall success of the undercrossings in allowing wildlife continued movement throughout the region. In summary, preliminary results indicate that wildlife is continuing to use the undercrossings along the Toll Roads.	
	a . Wildlife bridges and culverts shall be designed to provide approaching animals a clear view of the habitat or horizon on the opposite site of the structure. The minimum width at the base of the wildlife bridge or culvert shall be six m (20 ft). The minimum vertical clearance shall be 5.2 m (17 ft) from the floor of the bridge/culvert to the bottom of the structure. No artificial lighting shall be installed or used in or around the bridge/culvert, unless otherwise required to meet Caltrans approval. The ground surface of the wildlife bridges and culverts shall be constructed with a slope ratio of 1:1.5 (V:H).	2006 SOCTIIP FSEIR Section 4.11.4.
	b. Dirt or natural vegetation substrates, rather than concrete or other human-made material, will be placed along the bottom of the bridges or culverts as reasonably feasible.	
	c. Vegetation naturally occurring on the side slopes to the entrances to the underpass will not be removed, to the extent feasible. Where natural vegetation at underpass entrances does not occur, is minimal, or has been removed as a result of bridge or culvert construction, vegetation shall be planted along the slopes that match the closest intact native vegetation. Low-lying shrubs and/or small trees native to the area will be planted to encourage wildlife use of the underpass.	
	d. The appropriate vegetation-type and quantity will be determined by the Project Biologist during construction of the underpass and will consist, at a minimum, of appropriate large shrubs and trees that will achieve at least 1.5 m (five ft) in height at maturity. The replanting will occur during the final stages of underpass construction or immediately following construction in the appropriate season for planting. The planting of vegetation at bridges over drainages shall be compatible with flood control requirements.	
	e. Materials such as rip-rap will not be used in or around the underpass entrances unless required by hydrology/hydraulic conditions.	
WV-17	Prior to operation of the corridor, chain-link, wire mesh with metal poles, or similar fencing of at least 2.1 m (seven ft) in height will be erected on both sides of the selected alternative from the underpass entrance to a distance of at least 1.0 km (0.62 mile) along the corridor to "funnel" wildlife	2006 SOCTIIP FSEIR Section 4.11.4.

### Appendix A

# State Route 241 Tesoro Extension Project Applicable Mitigation Measures/Commitments/Conditions

Mitigation Measures/Commitments/Conditions		
NO.	DESCRIPTION OF COMMITMENT	COMMITMENT SOURCE
	to the underpass area and to minimize wildlife attempts to cross the roadway surface. Fence height up to three m (10 ft) in height will be used in areas deemed appropriate by the project biologist, F/ETCA, USFWS, FHWA and Caltrans.	
	Wildlife fencing adjacent (100 m/328 ft) to wildlife movement underpasses will be inspected semiannually to identify and repair any gaps or tears in the fence caused by erosion, storm events, vandalism, burrowing animals, or other means that could allow wildlife access onto the roadway surface.F/ETCA will be responsible for the wildlife fencing for the first three years of completing the corridor, with Caltrans assuming responsibility thereafter.	
VV-18	Prior to operation of the corridor, road signs indicating the potential for deer and mountain lion movement shall be installed where indicated by the Project Biologist, due to the potential for wildlife to circumvent the wildlife fencing.	2006 SOCTIIP FSEIR Section 4.11.4.
WV-19	(This measure has been revised from its original form in the Final SEIR to address the Tesoro Extension Project).  All bridges and culverts in the final design plan will be monitored for a period of three years to document the effectiveness of use. Target species to be evaluated shall be determined by the Regulatory permits, including: USFWS, USACOE and CDFG, specific to each bridge and culvert. Wildlife movement studies will be conducted at each underpass twice each year for at least eight weeks during the periods between March and May and between September and November. The studies will begin during the first full time period (beginning with March or September) occurring after the opening of the corridor. Reports will be prepared and submitted to the F/ETCA annually. Based on results of surveys, recommendations to enhance wildlife use of underpasses shall be provided as appropriate (i.e., fencing modification, vegetation enhancement, or clearing, etc.).	2006 SOCTIIP FSEIR Section 4.11.4.
VV-20	In conjunction with final design, the F/ETCA shall incorporate low-light design features, where feasible, adjacent to the following sensitive wildlife habitats: bridges or culverts within wildlife corridors, and scrub, riparian, and woodland communities. One or more of the following design options shall be used, if feasible, recognizing the constraints of roadway lighting requirements: (1) low-intensity street lamps, (2) low-elevation light poles, or (3) shielding by internal silvering of the globes or external opaque reflectors. Design features shall meet Caltrans approval.	2006 SOCTIIP FSEIR Section 4.11.4.
<b>V</b> V-22	(This measure has been revised from its original form in the Final SEIR to address the Tesoro Extension Project).  Prior to construction of the selected alternative <u>Project</u> , focused sensitive plant species surveys shall be conducted to determine the distribution of sensitive plants within the impact area of the selected alternative so appropriate avoidance (for all sensitive plant species), and seed collection and salvage measures (for Coulter's saltbush, intermediate mariposa lily, southern tarplant, and many-stemmed dudleya) can be implemented. This measure will ensure that the biologist obtains the current onsite conditions, just prior to construction, to maximize avoidance. Surveys shall be conducted during the appropriate time of year (i.e., during the flowering period for each species). Locations of sensitive plant species shall be mapped and shown on construction drawings and identified as ESAs. During final design, temporary access roads will be sited with the approval of the Project Biologist so as to avoid or minimize impacts to sensitive plant populations.	2006 SOCTIIP FSEIR Section 4.11.4.
<b>VV-23</b>	<ul> <li>a. During the spring prior to grubbing or grading (or as determined by the Project Biologist), the limits of individual populations of Coulter's saltbush to be impacted shall be flagged and individual plants shall be marked with pin flags to facilitate the locating of individual plants after flowering. Prior to construction, seeds shall be collected from Coulter's saltbush plants from approximately June through October from ripened seed heads, for later propagation, by personnel experienced in collection of native seed and native plant propagation. This seed shall be stored by a certified seed bank. An appropriate site within the upper Chiquita Canyon Conservation Area or other area shall be identified for the seeding of this species by the Project Biologist. The site shall have similar soils, slope, aspect, and microhabitat characteristics as the site with occupied Coulter's saltbush to support this species.</li> <li>b. Prior to construction, 75 percent of the Coulter's saltbush plants within the area to be impacted shall be translocated to an appropriate site within the Upper Chiquita Canyon Conservation Area or within an appropriate open space dedication area within the region. Prior to the salvage operation, the number of Coulter's saltbush plants to be relocated shall be determined by the Project Biologist. The site can be the same or a different site than is used for the distribution of seed, but shall have similar soils, slope, aspect, and microhabitat characteristics as the site with occupied Coulter's saltbush. A bulldozer or loader shall be used to remove the top 30 cm (one ft) of soil, including all</li> </ul>	2006 SOCTIIP FSEIR Section 4.11.4.

### Appendix A

# State Route 241 Tesoro Extension Project Applicable Mitigation Measures/Commitments/Conditions

Project Biologist shall coordinate all salvaging and relocation effort so that these operations occur in the appropriate season for maximum success.  c. Re-establishment of Coulter's saltbush will be monitored for five years. The survival of relocated plants will be recorded each year. Relocation will be considered successful when the survivorship of the relocated plants has stabilized with a 50 percent survival rate, and establishment of seedlings from the seeded material is documented.  a. Intermediate mariposa lily seed shall be collected from populations to be impacted. Prior to grubbing or grading (or as otherwise determined by the Project Biologist), the limits of individual populations to be impacted shall be flagged and individual plants shall be marked with pin flags to facilitate locating individual plants after flowering. Seed shall be collected in late July or early August from ripened seed heads, for later propagation or hand seeding, by personnel experienced	
plants will be recorded each year. Relocation will be considered successful when the survivorship of the relocated plants has stabilized with a 50 percent survival rate, and establishment of seedlings from the seeded material is documented.  a. Intermediate mariposa lily seed shall be collected from populations to be impacted. Prior to grubbing or grading (or as otherwise determined by the Project Biologist), the limits of individual populations to be impacted shall be flagged and individual plants shall be marked with pin flags to facilitate locating individual plants after flowering. Seed shall be collected in late July or early	
grubbing or grading (or as otherwise determined by the Project Biologist), the limits of individual populations to be impacted shall be flagged and individual plants shall be marked with pin flags to facilitate locating individual plants after flowering. Seed shall be collected in late July or early	
in the collection of native seed and native plant propagation.	
b. Seed collection shall be conducted during two successive years and the following three-year program shall be implemented to ensure the likelihood of success. Propagated mariposa lilies typically exhibit a germination rate of 80 percent; this percentage shall be used to determine the number of seeds to be collected to ensure production of the same number of plants as shall be impacted by construction. The propagated plants shall be grown for two years to allow the bulbs to reach optimal size prior to transplantation. The remaining seed not used for propagation from the first year of seed collection shall be divided in half with one-half hand broadcast during the first year and the remaining one-half hand broadcast the following year.	2006 SOCTIIP FSEIR Section 4.11.4.
c. The propagated plants shall be introduced (over the three-year program), using at least a 2:1 ratio, into appropriate habitat in open space dedication areas, or as directed by the Project Biologist. Seeding shall occur in similar areas. Site selection shall be based on the presence of suitable habitat as determined by the Project Biologist. Bulbs from the propagated plants shall be planted at the end of the second growing season. The same program shall be followed for seed collected during the second year. Planting of bulbs and hand broadcasting of seed shall be performed in September or October.	TOLIN Section 4.11.4.
d. Re-establishment of intermediate mariposa lily will be monitored for three years following initial planting of the propagated plants and seeding. The survival of the plants will be recorded each year. Establishment of the population will be considered successful when the survivorship of the relocated plants has stabilized with a minimum 10 percent flowering in any one year of the monitoring period and establishment of seedlings from the seeded material is documented.	
a. Areas determined to have appropriate hydrology and soil chemistry (salinity) shall be reseeded with seed collected from populations of southern tarplant. Southern tarplant is restricted to saline, vernally mesic areas, often along the margins of estuaries or areas of high salinity. The Project Biologist shall identify candidate areas within open space areas that exhibit suitable conditions for introduction of the tarplant.	
b. For one year prior to construction as feasible, the F/ETCA shall have southern tarplant seed collected by personnel experienced in collection of native seeds. Seed collection shall be conducted during successive years from September through December. One-half of the first years' collected seed shall be hand broadcast at the reintroduction site with the remaining one-half stored in appropriate conditions for introduction the following year. Seed collected during the second season shall be stored for potential later use in the event that success standards are not met following the seeding during years one and two.	2006 SOCTIIP
c. Because southern tarplant is an annual species, population numbers are expected to naturally fluctuate from year to year depending upon environmental conditions. Reseeded areas shall be monitored for three years following the initial seeding. Establishment shall be considered successful if plant densities during any of the three years of monitoring are comparable to densities of the impacted populations based on sampling quadrants. If established populations do not achieve comparable densities of impacted populations, additional reintroduction sites shall be identified and stored seed, obtained during the collection period, shall be introduced into additional sites over a two-year period (as in the initial reintroduction program described above).	FSEIR Section 4.11.4.
	program shall be implemented to ensure the likelihood of success. Propagated marīposa lilies typically exhibit a germination rate of 80 percent; this percentage shall be used to determine the number of seeds to be collected to ensure production of the same number of plants as shall be impacted by construction. The propagated plants shall be grown for two years to allow the bubls to reach optimal size prior to transplantation. The remaining seed not used for propagation from the first year of seed collection shall be divided in half with one-half hand broadcast during the first year and the remaining one-half hand broadcast the following year.  c. The propagated plants shall be introduced (over the three-year program), using at least a 2:1 ratio, into appropriate habitat in open space dedication areas, or as directed by the Project Biologist. Seeding shall occur in similar areas. Site selection shall be based on the presence of suitable habitat as determined by the Project Biologist. Bulbs from the propagated plants shall be planted at the end of the second growing season. The same program shall be followed for seed collected during the second year. Planting of bulbs and hand broadcasting of seed shall be performed in September or October.  d. Re-establishment of intermediate mariposa lily will be monitored for three years following initial planting of the propagated plants and seeding. The survival of the plants will be recorded each year. Establishment of the population will be considered successful when the survivorship of the relocated plants has stabilized with a minimum 10 percent flowering in any one year of the monitoring period and establishment of seedlings from the seeded material is documented.  a. Areas determined to have appropriate hydrology and soil chemistry (salinity) shall be reseeded with seed collected from populations of southern tarplant. Southern tarplant is restricted to saline, vernally mesic areas, often along the margins of estuaries or areas of high salinity. The Project Biologist sh

# State Route 241 Tesoro Extension Project Applicable Mitigation Measures/Commitments/Conditions

Mitigation Measures/Commitments/Conditions		
NO.	DESCRIPTION OF COMMITMENT	COMMITMENT SOURCE
•	have not reached the density threshold following the addition of supplemental sites, further remedial measures shall be implemented as determined appropriate by the Project Biologist.	
	a. Many-stemmed dudleya caudexes and seed shall be collected from populations to be impacted. Prior to grubbing or grading (or as otherwise determined by the Project Biologist), the limits of individual populations to be impacted shall be flagged and groups of plants shall be marked with pin flags to facilitate the locating of individual plants after flowering. Seed shall be collected in late July or early August from ripened seed heads, for later propagation or hand seeding, by personnel experienced in the collection of native seed and native plant propagation. Twenty-five percent of the seeds collected will be stored with Rancho Santa Ana Botanical Gardens (RSABG) by their standard agreement. The remainder of the seed will be used to establish the dudleya population as described below.	
VV-26	b. Caudexes shall be harvested for later planting, using appropriate screens or mesh and shall be conducted by individuals experienced in the salvage of many-stemmed dudleya. Where possible, caudexes will be salvaged by removing soil blocks containing marked dudleya. Both seed and collected caudexes shall be replanted and established at an appropriate site within an open space dedication area at the direction of the Project Biologist.	2006 SOCTIIP FSEIR Section 4.11.4.
	c. Monitoring of the established populations shall be conducted for three years. The propagated caudexes shall be introduced (over the three-year program), using at least a 1:1 ratio. Establishment shall be considered successful if planted/seeded populations total 75 percent of the impacted populations and the population demonstrates recruitment of seedlings. If planted/seeded populations do not achieve 75 percent of the impacted populations, additional collection of seed shall be performed and additional caudexes will be propagated. If planted/seeded populations do not achieve 75 percent thresholds, further remedial measures shall be implemented as recommended by the Project Biologist.	
VV-27	Before entering or leaving the construction site, all construction equipment shall be inspected for evidence of invasive species and/or their seeds. Should any plants and/or seeds be detected, the equipment will be washed to ensure no invasive species and/or their seeds will be brought into or removed from the site.	2006 SOCTIIP FSEIR Section 4.11.4.
WV-28	Prior to construction, substantial populations of invasive plant species identified on the State of California List of Noxious Weed Species and the California Exotic Pest Plant Council Exotic Pest Plants (CalEPPC) of Greatest Ecological Concern in California List adjacent to the grading limits shall be mapped.	2006 SOCTIIP FSEIR Section 4.11.4.
WV-29	(This measure has been revised from its original form in the Final SEIR to address the Tesoro Extension Project).  The Project Biologist shall prepare an invasive species management program to be incorporated into the BRMP. The program shall discuss the invasive species within landscaping and mitigation areas to be eradicated or controlled and eradication methods, which may include mowing, hand removal, or herbicide application. Removal of invasive plant species on the State of California List of Noxious Weed Species with Pest Rating A shall be required, at the direction of the Project Biologist. Eradication, containment, or control of all invasive plant species on the State of California List of Noxious Weed Species with Pest Rating B shall be at the discretion of the Project Biologist. The program shall also address invasive species identified in the California Exotic Pest Plant Council Exotic Pest Plants of Greatest Ecological Concern in California List and methods for their control.	2006 SOCTIIP FSEIR Section 4.11,4.
	The potential for contribution of funds to such programs as the Arundo Removal Program to assist with removal of giant reed or other species from riparian habitats such as San Juan Creek shall also be addressed. The program shall also discuss monitoring of the landscaped and mitigation areas to ensure invasive species are properly controlled or eradicated. The maintenance of the mitigation sites along the corridor will be under the supervision of the Project Biologist (Executive Order 13112, Feb. 3, 1999).	
<b>∿∨-3</b> 0	Before and during construction (as appropriate), the Project Biologist shall conduct focused nocturnal and diumal surveys within suitable habitat between February and May (a minimum of one week prior to the onset of construction) to determine the presence or absence of the western spadefoot toad in the impact area. Any western spadefoot toads found within the impact area will be relocated outside the construction area by the Project Biologist. In areas where western spadefoot toads were found, fencing or screening approximately 1.5 m (five ft) in height (with one m (three ft) buried below the surface) will be installed to prevent western spadefoot toads from entering the area after the onset of construction.	2006 SOCTIIP FSEIR Section 4.11.4.

# State Route 241 Tesoro Extension Project Applicable Mitigation Measures/Commitments/Conditions

Mitigation Measures/Commitments/Conditions		
NO.	DESCRIPTION OF COMMITMENT	COMMITMENT SOURCE
WV-31	Before and during construction (as appropriate), the Project Biologist shall conduct focused nocturnal and diurnal surveys within suitable habitat between February and May to determine the presence or absence of the southwestern pond turtle in the impact area. Southwestern pond turtles observed prior to and during construction within and adjacent to the project footprint will be relocated outside of the construction area either upstream or downstream from the selected alternative by the Project Biologist. In areas where Southwestern pond turtles are found, fencing or screening approximately 1.5m (five ft) in height (with 0.2m [0.5 ft] buried below the surface) will be installed to prevent southwestern pond turtles from entering the area after the onset of construction. Fencing/screening will remain in place from June through August. "southwestern pond turtles removed from the construction area will be relocated in such a way that the exclusions fences will not isolate any animals from the aquatic parts of their habitat."	2006 SOCTIIP FSEIR Section 4.11.4.
WV-32	(This measure has been revised from its original form in the Final SEIR to address the Tesoro Extension Project).  During grading activities, two-striped garter snakes observed within and adjacent to the impact area will be relocated outside of the construction area either upstream or downstream of the Project selected alternative by the Project Biologist.	2006 SOCTIIP FSEIR Section 4.11.4.
WV-33	(This measure has been revised from its original form in the Final SEIR to address the Tesoro Extension Project).  To minimize and offset adverse effects of the selected alternative <u>Project</u> on the San Diego cactus wren, suitable habitat for this species (as determined by the Project Biologist) shall be grubbed from the project footprint area from September to February if feasible (generally outside the breeding season for this species). The Project Biologist shall survey the suitable habitat within the areas to be grubbed one day prior to any vegetation disturbance to determine the location and numbers of San Diego cactus wrens. The Project Biologist will be on-site and present during all suitable habitat clearing and removal activities to minimize the potential for individual San Diego cactus wrens to be wounded or killed during the clearing of habitat.	2006 SOCTIIP FSEIR Section 4.11.4.
WV-34	If grubbing activities between February and August (generally within the breeding season for San Diego cactus wren) are unavoidable, the following measures will be implemented:  a. Surveys by the Project Biologist will be conducted a minimum of three times on separate days after the initiation of the nesting season to determine the presence of San Diego cactus wrens, nest building activities, egg incubation activities, or brood rearing activities. These surveys will be conducted within the week prior to the initiation of brushing, grading, or other construction activities. One survey will be conducted the day immediately prior to the initiation of work. The USFWS will be notified in writing seven days prior to the initiation of surveys.  b. If no nest(s), nesting behavior, or brood rearing activities are detected, work may commence. Prior to and during work activities, the Project Biologist will locate any individual San Diego cactus wrens on-site and direct operators to begin in an area away from the birds. The pattern of brushing/grubbing activities will be designed to optimize opportunities for flushed birds to be directed towards the open space areas in the vicinity of the impact area.  c. During construction, no activity will occur within approximately 150 m (500 ft) of active nests.	2006 SOCTIIP FSEIR Section 4.11.4.
<b>∧</b> ∨-35	Prior to construction activity, the Project Biologist shall survey the construction limits for the presence of occupied raptor nests and nest burrows (for burrowing owls). Occupied raptor nests/burrows shall be mapped on the construction plans by the Project Biologist. The Project Biologist will visit the nest/burrow site at the beginning of the nesting season to verify the use of the nests/burrows for that particular year. If nesting activity begins at any nest site, then the active nest/burrow(s) will be protected as an ESA until nesting activity has ended to ensure compliance with Section 3503.5 of the CDFG Code. To protect any active nest/burrow sites, the following restrictions on construction are required between February and June (or until nests are no longer active as determined by the Project Biologist): (1) clearing limits will be established a minimum of approximately 150 m (500 ft) in any direction from raptor nests/burrows (or as otherwise determined by the Project Biologist); and (2) access and surveying will not be allowed within approximately 300 m (900 ft) of nests/burrows (or as otherwise determined by the Project Biologist).	2006 SOCTIIP FSEIR Section 4.11.4.
WV-36	Prior to construction activity, the Project Biologist shall survey the construction limits for the presence of occupied breeding coyote, bobcat, or mountain lion dens. In the event that an occupied breeding coyote, bobcat, or mountain lion den is located within the impact area, then grading and construction operations shall be redirected temporarily around the den for a distance of approximately 150 m (500 ft) or as otherwise determined by the Project Biologist. The dens shall be resurveyed by the Project Biologist within the last month of the breeding seasons of these	2006 SOCTIIP FSEIR Section 4.11.4.

### Appendix A

# State Route 241 Tesoro Extension Project Applicable Mitigation Measures/Commitments/Conditions

	Mitigation Measures/Commitments/Conditions	
NO.	DESCRIPTION OF COMMITMENT	COMMITMENT SOURCE
	species to verify completion of the breeding cycle. Dens shall be removed during the non-breeding season only.	
WV-37	During the spring and summer (May through August) prior to the habitat removal, a qualified bat biologist shall survey all potential roosting habitat proposed for removal by the proposed construction. If a roost is found, the animals will be evicted and the resource sealed or removed so the bats cannot return and would be forced to find alternative roost sites. Tree removal shall be conducted between September and November to avoid hibernating bats (December through February) and maternity season (May through August) if feasible.	2006 SOCTIIP FSEIR Section 4.11.4.
Naters of t	the U.S. and Wetlands	
WW-6	Final design and construction shall restore the perennial river and stream channels and ephemeral drainages and washes to their original contours upon completion of construction where feasible, with the exclusion of areas of permanent impact.	2006 SOCTIIP FSEIR, Section 4.10.5.1
WW-7	(This measure has been revised from its original form in the Final SEIR to address the Tesoro Extension Project).  During all construction activities, the Contractor shall ensure that construction equipment or vehicles shall not be stored in areas defined as ESAs, including areas within the jurisdiction of the USACOE and/or CDFG. There shall be no fueling, lubrication, storage, or maintenance of construction equipment within 46 meters (150 feet) of CDFG or USACOE-jurisdictional areas. Construction equipment staging/storage shall be located in previously disturbed or non-native areas to the maximum extent possible.	2006 SOCTIIP FSEIR, Section 4.10.5.1
WW-8	During all construction activities, the Contractor shall ensure that no waste material shall be discharged to any CDFG or USACOE jurisdictional areas. Spoil sites shall not be located within any CDFG or USACOE jurisdictional areas, or in areas where it could be washed into any surface water body.	2006 SOCTIIP FSEIR, Section 4.10.5.1
WW-9	Prior to final design, the Contractor shall prepare the final construction Runoff Management Plan (RMP). The plan shall address the final location of facilities to route and detain corridor runoff for the purpose of maintaining peak flows and flow velocities downstream of the Alignment at existing rates and preventing project pollutants from reaching improved and unimproved downstream drainages. County of Orange Best Management Practices (BMPs) will be included in these runoff facilities of the Alternatives as determined appropriate by the Design Engineer. The final RMP will contain provisions for changes to the plan (e.g., alternative mechanisms, plant materials) if necessary during project design and/or construction phases to achieve the stated goals and performance standards at an equal or greater level.  The RMP will address issues of detention and settlement basin design for mitigation requirements in relation to water quality. The plan shall be submitted to the Regional Water Quality Control Board (RWQCB), Caltrans, and the Orange County Environmental Management Agency (OCEMA) Environmental Planning Division for review and comment. (RMP, Psomas 2003.)	2006 SOCTIIP FSEIR, Section 4.10.5.1
WW-10	(This measure has been revised from its original form in the Final SEIR to address the Tesoro Extension Project).  The Contractor shall locate staging areas for construction equipment outside of areas in the jurisdiction of the USACOE or CDFG to minimize impacts to sandy creek benches.	2006 SOCTIIP FSEIR, Section 4.10.5.1
WW-11	(This measure has been revised from its original form in the Final SEIR to address the Tesoro Extension Project).  Prior to final design, the F/ETCA shall prepare a jurisdictional delineation documenting the Waters of the U.S. and wetlands, CDFG, and GCC-jurisdictional impacts for the selected alternative.  Prior to final design, the F/ETCA shall prepare a functional assessment of the wetland mitigation plan according to the tenets of the USACOE Regulatory Guidance Letter 02 2 to assure that the functions and values have been replaced and that no net loss of waters and wetland values occur. Habitat replacement guidelines shall be developed to identify and quantify habitats that will be removed along with the locations where habitats will be restored or relocated to ensure no net loss.	2006 SOCTIIP FSEIR, Section 4.10.5.1
CDFG - 16	00 Streambed Alteration Agreement Conditions	
CDFG-1	The agreed work includes activities associated with the Project Location and Project Description that is provided above. Specific work areas and mitigation measures are described on/in the plans and documents submitted by the Operator, including the Final Natural Environmental Study for the South Orange County Transportation Infrastructure Improvement Project (P&D Consultants, Inc., December 2003), Jurisdictional Determination and Wetlands Delineation Technical Assessment for	2008 SAA 1600-2006-0182-R5, Page 3 Extension and Amendment 1 of Lake or SAA

### Item No. 9 Supporting Document No.

### Appendix A

# State Route 241 Tesoro Extension Project Applicable Mitigation Measures/Commitments/Conditions

	Mitigation Measures/Commitments/Conditions			
NO.	NO.			
	Impacts Associated With The South Orange County T	COMMITMENT SOURC		
	Impacts Associated With The South Orange County Transportation Infrastructure Improvement Project (Glenn Lukos Associates, Inc., rev. April 6, 2005) and Addendum thereto (Glenn Lukos Associates, Inc., September 26,2005), and the Notification Package for the Southern Orange County Transportation Infrastructure Improvement Project (A7-FEC-M Alternative), and shall be implemented as proposed unless directed differently by this Agreement.  The Operator's project supervisors. Copies of the Agreement shall be readily available to all times during positions.	Notification No. 1600-2006 0182-R5 SOCTIIP (9-20- 2012)		
CDFG-2	Operator's project supervisors. Copies of the Agreement to all contractors, subcontractors, and the all times during periods of active work and must be presented to any Department personnel, or personnel from another agency, upon demand.	2008 SAA 1600-2006-0182-R5, Page Extension and Amendment 1 of Lake or SAA Notification No. 1600-2006-		
	The Operator shall notify the Department, in writing, at least five (5) days prior to initiation of	0182-R5 SOCTUP (9-20-		
CDFG-3	construction (project) activities and at least five (5) days prior to initiation of activities. Notification shall be sent to the Department's South Coast Office at the address above, ATTN: Streambed Alteration Program - SAA # 1600-2006-0182-R5.	2008 SAA 1600-2006-0182-R5, Page		
	(This measure has been revised from its original form in the Final SEIR to address the Tesoro  The Operator shall get in a company to the control of the con	Extension and Amendment 1 of Lake or SAA Notification No. 1600-2006- 0182-R5 SOCTIIP (9-20- 2012)		
CDFG-4	acres consist of 0.20 acre alkali meadow, 0.23 acre arroyo willow forest, 11.88 acres coast live oak scrub, 0.18 acre southern arroyo willow riparian herb, 1.51 acres southern willow woodland, and 2.71 acres unvegetated-streambed. Temporary impacts to 14.61 acres for 14.61 acres on 14.61 ac	2008 SAA 1600-2006-0182-R5, Page 4 Extension and Amendment 1 of Lake or SAA		
	The Project will mitigate using the raitos provided, but the Project has less impacts the Mitigation for areas of powers.	Notification No. 1600-2006- 0182-R5 SOCTIIP (9-20- 2012)		
	2.71 acres riparian habitat.  The Operator shall mitigate the permanent impacts to 0.20 acre alkali meadow and 1.05 acres habitat and the creation, restoration, and/or enhancement of 1.25 acres riparian habitat.  The Operator shall mitigate the permanent impacts to 0.20 acre alkali meadow and 1.05 acres habitat and the creation, restoration, and/or enhancement of 1.25 acres riparian habitat.  The Operator shall mitigate the permanent impacts to 3.96 acres mulefat scrub and 1.51 acres riparian scrub and the creation, restoration, and/or enhancement of 5.47 acres riparian scrub and the creation, restoration, and/or enhancement of 5.47 acres riparian scrub.  The Operator shall mitigate the permanent impacts to 0.41 acre willow forest at a replacement-to-restoration, and/or enhancement of 0.41 acre willow riparian habitat and the creation, and/or enhancement of 0.82 acre willow riparian habitat.  The Operator shall mitigate the permanent impacts to 1.36 acres sycamore riparian woodland at a replacement-to-impact ratio of 3:1 through the creation of 1.36 acres sycamore riparian habitat and the creation, restoration, and/or enhancement of 2.72 acres sycamore riparian habitat.  The Operator shall mitigate the permanent impacts to 1.36 acres sycamore riparian habitat and the creation, restoration, and/or enhancement of 2.72 acres sycamore riparian habitat.	2008 SAA 1600-2006-0182-R5, Page 4 Extension and Amendment 1 of Lake or SAA Notification No. 1600-2006- 0182-R5 SOCTIIP (9-20- 2012)		
-G-6 f	habitat.  Mitigation for areas of temporary disturbance - The Operator shall mitigate the temporary impacts to 0.03 acre unvegetated stream at a replacement-to-impact ratio of 1:1 through the restoration of reshwater marsh at a replacement-to-impact ratio of 2:1 through the restoration of the restoration of 1.1 through the restoration of 1.2 through the restoration of 1.3 through the 1.3 through through the 1.3 through through the 1.3 through through the 1.3 through through the 1.3 through through through through the 1.3 through through through through through through through through t	2008 SAA 1600-2006-0182-R5, Page 4 Extension and Amendment		
	1 decision of the temporary impacts to 6.69 acres willow rinarian forces and habitat. The	of Lake or SAA lotification No. 1600-2006-		

Item No. 9
Supporting Document No.

### Appendix A

# State Route 241 Tesoro Extension Project Applicable Mitigation Measures/Commitments/Conditions

	Mitigation Measures/Commitments/Conditions	
NO.	DESCRIPTION OF COMMITMENT	COMMITMENT SOURCE
	sycamore riparian woodland at a replacement-to-impact ratio of 3:1 through the restoration of temporarily impacted areas and the creation, restoration, and/or enhancement of 28.32 acres of riparian forest/woodland. Restoration of temporary impacts shall include restoring stream morphology to pre-construction conditions where impacts occur and revegetating impacted areas with an appropriate native plant palette.	0182-R5 SOCTIIP (9-20- 2012)
CDFG-7	The Operator shall mitigate at a minimum 5:1 ratio for impacts beyond those authorized in this Agreement. In the event that additional mitigation is required, the type of mitigation shall be determined by the Department and may include creation, restoration, enhancement and/or preservation.	2008 SAA 1600-2006-0182-R5, Page Extension and Amendment 1 of Lake or SAA Notification No. 1600-2006-
CDFG-8	The Operator shall submit a Draft Revegetation/Mitigation Plan for Department review at least one year (365 days) prior to project initiation. The Draft Revegetation/Mitigation plan shall be prepared by persons with expertise in southern California ecosystems and native plant revegetation techniques. The plan shall include, at a minimum: (a) the location of the mitigation site; (b) the plant species to be used, container sizes, and seeding rates; (c) a schematic depicting the mitigation area; (d) planting schedule; (e) a description of the irrigation methodology; (f) measures to control exotic vegetation on site; (g) specific success criteria; (h) a detailed monitoring program; (i) responsible for meeting the success criteria not be met; and 0) identification of the party perpetuity. The Operator shall receive Department approval of the Revegetation/Mitigation Plan	0182-R5 SOCTIIP (9-20- 2012)  2008 SAA 1600-2006-0182-R5, Page 5  Extension and Amendment 1 of Lake or SAA Notification No. 1600-2006- 0182-R5 SOCTIIP (9-20- 2012)
CDFG-9	The Final Revegetation/Mitigation plan shall also be designed to identify and meet the objectives of the successful establishment and long-term survival of riparian oak woodland habitat. The plan should address the introduction of additional shade-adapted native understory species after the first five years of oak tree establishment. Associated understory and early-successional native species must be maintained and monitored along with trees to achieve viable habitat and adequately the riparian oak woodland habitat shall be monitored for a minimum of 10 years and shall meet the All mitigation shall be installed by the interval of the process criteria as described in this Agreement.	2008 SAA 1600-2006-0182-R5, Page 5 Extension and Amendment 1 of Lake or SAA Notification No. 1600-2006-
CDFG-10	the mitigation will require an amendment to this Agreement and may result in the application of higher mitigation ratios than currently required by this Agreement to offset the additional temporal loss of habitat function.  (The following replaces original Condition 10 above:)  10. Mitigation for permanent impacts, consisting of creation, restoration and enhancement, shall begin at project initiation with site preparation and one or more seasons of exotic species control, initiation.  Mitigation for temporary impacts, consisting of restoration and enhancement, shall be complete no more than two years after	0182-R5 SOCTIIP (9-20-2012)  2008 SAA 1600-2006-0182-R5, Page 5  Extension and Amendment 1 of Lake or SAA Notification No. 1600-2006- 0182-R5 SOCTIIP (9-20-2012)
DFG-11	season. Should be done between October 1 and April 30 to take advantage of the winter rainy	2008 SAA 1600-2006-0182-R5, Page 5 Extension and Amendment 1 of Lake or SAA Notification No. 1600-2006-
. 0 /2	The Operator shall submit a report to the Department, within 45 days after completion of site preparation and planting, acknowledging the completion of the installation phase of the mitigation and documenting its as-built status. The report shall include a plan or map diagram showing the Photographs frame that the final as-built locations of plantings, irrigation, and other installation to the photographs frame that the final as-built locations of plantings, irrigation, and other installation to the property of the prope	20182-R5 SOCTIIP (9-20-2012) 20180-R5 SAA 600-2006-0182-R5, Page 5 Extension and Amendment

### Appendix A

# State Route 241 Tesoro Extension Project Applicable Mitigation Measures/Commitments/Conditions

	Mitigation Measures/Commitments/Conditions		
NO.	DESCRIPTION OF COMMITMENT	COMMITMENT SOURCE	
	conditions.	Notification No. 1600-2006- 0182-R5 SOCTIIP (9-20- 2012)	
CDFG-13	To ensure a successful revegetation effort, all plants shall be monitored and maintained for five years, with the exception of coast live oak riparian habitat which shall be monitored and maintained for 10 years, as necessary to achieve a minimum of 100% survival the first year and 80% survival thereafter and/or 75% cover of native woody perennials after 3 years and 90% cover of native woody perennials at the end of the 5th year and thereafter. If the survival and cover requirements have not been met, the Operator is responsible for replacement planting to achieve these requirements. Replacement plants shall be monitored with the same survival and growth requirements for 5 years (10 years for coast live oak riparian habitat) after planting. All oak trees shall be monitored for survival annually in years 1 through 5, and in years 7 and 10. Any tree that does not survive shall be replaced in-kind. Replacement trees/plants shall be monitored with the same survival and growth requirements for 10 years after planting.  At the completion of the monitoring period, the mitigation site shall have received NO supplemental irrigation for the two consecutive years prior to the completion of the monitoring period, nonnative plants shall not make up more than 5% of the entire cover of the site, no more than 5% of the site shall consist of bare ground and the site shall be free of invasive exotic plant species such as tamarisk.	2008 SAA 1600-2006-0182-R5, Page 5 Extension and Amendment 1 of Lake or SAA Notification No. 1600-2006- 0182-R5 SOCTIIP (9-20- 2012)	
CDFG-14	The Operator shall have a qualified biologist conduct semiannual surveys of the mitigation area to document the bird, wildlife, and fish use of the site. The surveys shall be conducted in the spring and fall of each year, and at appropriate times of the day. The surveys shall be initiated two years after the revegetation has occurred and shall continue until the monitoring of the mitigation site is completed or a minimum of 5 years. Semiannual summary reports may be submitted to the Department along with, and/or as a component of, the annual monitoring report.	2008 SAA 1600-2006-0182-R5, Page 6 Extension and Amendment 1 of Lake or SAA Notification No. 1600-2006- 0182-R5 SOCTIIP (9-20- 2012)	
CDFG-15	An annual report shall be submitted to the Department by January 1 of each year for 5 years (with an additional report at years 7 and 10 for coast live oak riparian habitat) after the restoration/planting. This report shall include:  (a) the survival, % cover, and height of both tree and shrub species; (b) the number by species of plants replaced; (c) an overview of the revegetation effort; (d) the method used to assess these parameters; and (e) photos from designated photo stations.	2008 SAA 1600-2006-0182-R5, Page 6 Extension and Amendment 1 of Lake or SAA Notification No. 1600-2006- 0182-R5 SOCTIIP (9-20- 2012)	
CDFG-16	The Operator shall not be released from these maintenance and monitoring obligations until such time as the Operator has requested and received written concurrence from the Department that the success criteria have been met.	2008 SAA 1600-2006-0182-R5, Page 6 Extension and Amendment 1 of Lake or SAA Notification No. 1600-2006- 0182-R5 SOCTIIP (9-20- 2012)	
CDFG-17	A security (e.g. an irrevocable letter of credit, pledge savings account or CD) for the amount of complete restoration shall be submitted to the department prior to initiation of construction activities. This amount shall be based on a cost estimate which shall be submitted to the Department for approval at least one year (365 days) prior to project initiation. The security shall be approved by the Department's legal advisors prior to its execution, and shall allow the Department at its sole discretion to recover funds immediately if the Department determines there has been a default. The legal advisors can be contacted at (916) 654-3821.	2008 SAA 1600-2006-0182-R5, Page 6 Extension and Amendment 1 of Lake or SAA Notification No. 1600-2006- 0182-R5 SOCTIIP (9-20- 2012)	
CDFG-18	The Operator shall not remove vegetation within the stream from January 1 to September 15 to avoid impacts to nesting birds. However, the Operator may remove vegetation during this time if a qualified biologist (as determined by a combination of academic training and professional experience in biological sciences and related resource management activities) conducts a survey for nesting birds within three days prior to the vegetation removal, and ensures no nesting birds shall be impacted by the project. These surveys shall include the areas within 500 feet of the edge of the proposed impact area(s). If active nests are found, a minimum 200-foot (500 feet for raptors) fence barrier shall be erected around the nest site. No habitat removal or any other work shall occur within the fenced nest zone even if the nest continues active beyond September 15. No work shall	2012)  2008 SAA  1600-2006-0182-R5, Page 6  Extension and Amendment  1 of Lake or SAA  Notification No. 1600-2006- 0182-R5 SOCTIIP (9-20- 2012)	

#### Appendix A

# State Route 241 Tesoro Extension Project Applicable Mitigation Measures/Commitments/Conditions

	Mitigation Measures/Commitments/Conditions		
NO.	DESCRIPTION OF COMMITMENT	COMMITMENT SOURCE	
	occur within the fenced zone until the young have fledged and are no longer being fed by the parents. The Operator shall submit the mapped survey results to the Department for review and approval prior to vegetation removal to ensure full avoidance measures are in place.	*	
CDFG-19	The Operator shall not work within the channel of any stream where native fish do/may occur from October 15 to June 15.	2008 SAA 1600-2006-0182-R5, Page 6 Extension and Amendment 1 of Lake or SAA Notification No. 1600-2006- 0182-R5 SOCTIIP (9-20-	
CDFG-20	The Operator shall use temporary construction fencing to identify the agreed limits of disturbance within the stream and adjacent habitat.	2012) 2008 SAA 1600-2006-0182-R5, Page 6 Extension and Amendment 1 of Lake or SAA Notification No. 1600-2006- 0182-R5 SOCTIIP (9-20- 2012)	
CDFG-22	The Operator shall restore the perennial river and stream channels and ephemeral drainages and washes to their original contours upon completion of construction where feasible, with the exclusion of areas of permanent impact.	2008 SAA 1600-2006-0182-R5, Page 7 Extension and Amendment 1 of Lake or SAA Notification No. 1600-2006- 0182-R5 SOCTIIP (9-20- 2012)	
CDFG-23	The Operator shall not return non-native fish, amphibians, or turtles captured during surveys or project activities to the stream.	2008 SAA 1600-2006-0182-R5, Page 7 Extension and Amendment 1 of Lake or SAA Notification No. 1600-2006- 0182-R5 SOCTIIP (9-20- 2012)	
CDFG-24	This Agreement does not authorize take, incidental or otherwise, of any protected species. For the purpose of this Agreement, "protected species" means the following: a species fully protected under state law; a species listed under the California Endangered Species Act (Fish & Game Code § 2050 et seq.) and/or Federal Endangered Species Act (16 U.S.C. § 1531 et seq.); a species identified by the Department as a species of special concern; or any other species for which take is prohibited under state or federal law. No direct or indirect impacts shall occur to any protected species, except as authorized by a Natural Community Conservation Plan or one or more individual permits that authorize such take.	2008 SAA 1600-2006-0182-R5, Page 7 Extension and Amendment 1 of Lake or SAA Notification No. 1600-2006- 0182-R5 SOCTIIP (9-20- 2012)	
CDFG-25	Within one year before project initiation, the Operator shall have a qualified biologist survey the proposed work area to verify the presence or absence of protected species. The results of these surveys shall be provided to the Department, along with copies of all field notes, prior to the initiation of work. The survey technique shall be approved by the Department in writing and the researcher shall have the required permits. The Operator shall have a qualified biologist onsite daily to ensure no impacts occur to protected species. If any protected species could be impacted by the work proposed, the Operator shall obtain the required state and federal threatened and endangered species permits prior to the initiation of project activities.	2008 SAA 1600-2006-0182-R5, Page 7 Extension and Amendment 1 of Lake or SAA Notification No. 1600-2006- 0182-R5 SOCTIIP (9-20- 2012)	
CDFG-26	If a protected species is found in the proposed work area, or is in a location which could be impacted by the work proposed, the Operator shall submit a plan to the Department for review and approval to avoid impacts to this species.	2008 SAA 1600-2006-0182-R5, Page 1 Extension and Amendment 1 of Lake or SAA Notification No. 1600-2006- 0182-R5 SOCTIIP (9-20- 2012)	
CDFG-27	If the work requires that a protected species be removed, disturbed or otherwise impacted, the Operator shall obtain the appropriate state and federal endangered species permits.	2008 SAA 1600-2006-0182-R5, Page 7	

### Appendix A

# State Route 241 Tesoro Extension Project Applicable Mitigation Measures/Commitments/Conditions

	Mitigation Measures/Commitments/Conditions	
NO.	DESCRIPTION OF COMMITMENT	COMMITMENT SOURCE
		Extension and Amendment 1 of Lake or SAA Notification No. 1600-2006- 0182-R5 SOCTIIP (9-20- 2012)
CDFG-28	All submittals required by this Agreement shall be sent to the Department's South Coast Office at the above address:  ATTN: Streambed Alteration Program - SAA #1600-2006-0182-R5, unless directed differently by this Agreement.	2008 SAA 1600-2006-0182-R5, Page 7 Extension and Amendment 1 of Lake or SAA Notification No. 1600-2006- 0182-R5 SOCTIIP (9-20- 2012)
CDFG-29	All Department approvals of plans or documents required by this Agreement shall be in writing, unless specified otherwise.	2008 SAA 1600-2006-0182-R5, Page 7 Extension and Amendment 1 of Lake or SAA Notification No. 1600-2006- 0182-R5 SOCTIIP (9-20- 2012)
CDFG-31	The Operator shall provide the Department with a copy of the final construction Runoff Management Plan (RMP) prior to initiation of project activities. The plan shall address the final location of facilities to route and detain corridor runoff for the purpose of maintaining peak flows and flow velocities downstream of the Alignment at existing rates and preventing project pollutants from reaching improved and unimproved downstream drainages. The final RMP shall contain provisions for changes to the plan if necessary during project design and/or construction phases to achieve the stated goals and performance standards at an equal or greater level. The RMP will address issues of detention and settlement basin design for mitigation requirements in relation to water quality.	2008 SAA 1600-2006-0182-R5, Page 8 Extension and Amendment 1 of Lake or SAA Notification No. 1600-2006- 0182-R5 SOCTIIP (9-20- 2012)
CDFG-32	The Operator shall provide the Department with a copy of the Storm Water Pollution Prevention Plan (SWPPP) prior to initiation of project activities.	2008 SAA 1600-2006-0182-R5, Page 8 Extension and Amendment 1 of Lake or SAA Notification No. 1600-2006- 0182-R5 SOCTIIP (9-20- 2012)
CDFG-33	The Operator shall provide the Department with a detailed construction schedule prior to initiation of project activities. The schedule shall identify the approximate beginning and completion date for each activity within the stream zone. The names, phone numbers, cellular phone numbers, pager numbers of key personnel shall be included in this notification.	2008 SAA 1600-2006-0182-R5, Page 8 Extension and Amendment 1 of Lake or SAA Notification No. 1600-2006- 0182-R5 SOCTIIP (9-20- 2012)
CDFG-34	Any equipment or vehicles driven and/or operated within or adjacent to the stream shall be checked and maintained daily, to prevent leaks of materials that, if introduced to water, could be deleterious to aquatic life.	2008 SAA 1600-2006-0182-R5, Page 8 Extension and Amendment 1 of Lake or SAA Notification No. 1600-2006- 0182-R5 SOCTIIP (9-20- 2012)
CDFG-35	Stationary equipment such as cranes, motors, pumps, generators, and welders located within or adjacent to the stream shall be positioned over drip pans.	2008 SAA 1600-2006-0182-R5, Page 8 Extension and Amendment 1 of Lake or SAA Notification No. 1600-2006- 0182-R5 SOCTIIP (9-20-
CDFG-36	The clean-up of all spills shall begin immediately after the spill occurs. The Department shall be	2012) 2008 SAA

### Appendix A

# State Route 241 Tesoro Extension Project Applicable Mitigation Measures/Commitments/Conditions

	Mitigation Measures/Commitments/Conditions		
NO.	DESCRIPTION OF COMMITMENT	COMMITMENT SOURCE	
	notified immediately by the Operator of any spills and shall be consulted regarding clean-up procedures.	1600-2006-0182-R5, Page 9	
		Extension and Amendment 1 of Lake or SAA Notification No. 1600-2006- 0182-R5 SOCTIIP (9-20- 2012)	
CDFG-37	If operations require moving of equipment across a flowing stream, such operations shall be conducted without increasing stream turbidity. For repeated crossings, the operator shall install a bridge, culvert, or rock-fill crossing as specified in comments below, and approved by the Department prior to placement.	2008 SAA 1600-2006-0182-R5, Page 9 Extension and Amendment	
		1 of Lake or SAA Notification No. 1600-2006- 0182-R5 SOCTIIP (9-20- 2012)	
CDFG-38	Areas of disturbed soils with slopes toward a stream or lake shall be stabilized to reduce erosion potential. Planting, seeding and mulching is conditionally acceptable. Where suitable vegetation cannot reasonably expected to become established, non-erodible materials shall be used for such stabilization. Any installation of non-erodible materials not described in the original project	2008 SAA 1600-2006-0182-R5, Page 9 Extension and Amendment	
	description shall be coordinated with the Department. Coordination may include the negotiation of additional Agreement provisions for this activity.	1 of Lake or SAA Notification No. 1600-2006- 0182-R5 SOCTIIP (9-20- 2012)	
CDFG-39	Any temporary dam or other artificial obstruction constructed shall only be built from materials such as clean gravel which will cause little or no siltation, and shall be approved by the Department prior to construction. Upon completion of the project and after all flowing water in the area is clear of turbidity, the gravel along with the trapped sediment shall be removed from the stream.	2008 SAA 1600-2006-0182-R5, Page 9	
	torbidity, the graver along with the trapped Sediment Shall be removed from the Stream.	Extension and Amendment 1 of Lake or SAA Notification No. 1600-2006- 0182-R5 SOCTIIP (9-20- 2012)	
CDFG-40	During the design phase for each proposed culvert crossing, the Operator shall consider the use of a bridge or open-bottom culvert, where practicable. Where a proposed culvert is replaced by a bridge or open-bottom culvert, the Department shall consider a reduction in the mitigation obligation.	2008 SAA 1600-2006-0182-R5, Page 9	
	Congación.	Extension and Amendment 1 of Lake or SAA Notification No. 1600-2006- 0182-R5 SOCTIIP (9-20- 2012)	
	The Operator shall provide the Department with engineering design plans for each culvert or bridge crossing no fewer than 90 days prior to initiation of construction of that crossing. The Operator shall receive Department approval of the plans prior to initiation of construction of that crossing.	2008 SAA 1600-2006-0182-R5, Page 9	
CDFG-41		Extension and Amendment 1 of Lake or SAA Notification No. 1600-2006- 0182-R5 SOCTIIP (9-20- 2012)	
	The Operator shall provide the Department with a copy of the applicable Caltrans Fish Passage Design Forms, or shall provide the Department with the information required in the Forms in an equivalent format, for each culvert crossing prior to or concurrent with the submittal of engineering	2008 SAA 1600-2006-0182-R5, Page 9	
CDFG-42	design plans.	Extension and Amendment 1 of Lake or SAA Notification No. 1600-2006- 0182-R5 SOCTIIP (9-20- 2012)	
CDFG-43	The Operator shall ensure that each culvert crossing is designed, installed, and maintained in accordance with the Culvert Criteria for Fish Passage (Department of Fish and Game, May 2002), Guidelines for Salmonid Passage at Stream Crossings (National Marine Fisheries Service, September 2001), and Fish Passage Design for Road Crossings (Caltrans, May 2007).	2008 SAA 1600-2006-0182-R5, Page 9 Extension and Amendment	
	,	1 of Lake or SAA Notification No. 1600-2006- 0182-R5 SOCTIIP (9-20-	

# State Route 241 Tesoro Extension Project Applicable Mitigation Measures/Commitments/Conditions

NO.	DESCRIPTION OF COMMITMENT	COMMITMENT SOURCE
		2012)
CDFG-44	In designing each culvert crossing, the Operator shall choose the "Stream Simulation Design Option", as described in the above-referenced fish passage guidelines, where practicable. If the Operator chooses a different design option, the Operator shall submit to the Department information sufficient to support their decision, including an evaluation of the suitability of the area to support native fish and a survey of species present, prior to or concurrent with the submittal of engineering design plans. The Operator shall receive Department approval prior to initiation of construction of the crossing.	2008 SAA 1600-2006-0182-R5, Page 9 Extension and Amendment 1 of Lake or SAA Notification No. 1600-2006- 0182-R5 SOCTIIP (9-20- 2012)
CDFG-45	Any structure/culvert placed within a stream where fish do/may occur shall be designed, constructed and maintained such that it does not constitute a barrier to upstream or downstream movement of aquatic life, or cause an avoidance reaction by fish that impedes their upstream or downstream movement. This includes but is not limited to the supply of water at an appropriate depth, temperature, and velocity to facilitate upstream and downstream fish migration. If any aspect of the proposed project results in a long term reduction in fish movement, the operator shall be responsible for all future activities and expenditures necessary (as determined by the Department) to secure passage of fish across the structure.	2008 SAA 1600-2006-0182-R5, Page 9 Extension and Amendment 1 of Lake or SAA Notification No. 1600-2006- 0182-R5 SOCTIIP (9-20- 2012)
CDFG-46	The use of grouted rock shall be minimized to the extent practicable.	2008 SAA 1600-2006-0182-R5, Page 10 Extension and Amendment 1 of Lake or SAA Notification No. 1600-2006- 0182-R5 SOCTIIP (9-20- 2012)
CDFG-47	This Agreement does not authorize the use of gabions within the stream channel.	2008 SAA 1600-2006-0182-R5, Page 10 Extension and Amendment 1 of Lake or SAA Notification No. 1600-2006- 0182-R5 SOCTIIP (9-20- 2012)
CDFG-48	Plans for design of concrete sills and other features that could potentially impede fish migrations shall be approved by the Department.	2008 SAA 1600-2006-0182-R5, Page 10 Extension and Amendment 1 of Lake or SAA Notification No. 1600-2006- 0182-R5 SOCTIIP (9-20- 2012)
CDFG-49	Storm drains lines/culverts shall be adequately sized to carry peak storm flows for the drainage to one outfall structure. The storm drain lines/culverts and the outfall structure shall be properly aligned within the stream and otherwise engineered, installed and maintained, to assure resistance to washout, and to erosion of the stream bed, stream banks and/or fill. Water velocity shall be dissipated at the outfall, to reduce erosion.	2008 SAA 1600-2006-0182-R5, Page 10 Extension and Amendment 1 of Lake or SAA Notification No. 1600-2006- 0182-R5 SOCTIIP (9-20- 2012)
CDFG-50	Work must be performed in isolation from the flowing stream. When work in a flowing stream is unavoidable, the stream flow shall be diverted around the work area by a barrier, temporary culvert, new channel, or other means approved by the Department. Location of the upstream and downstream diversion points shall be approved by the Department. The Operator shall provide the Department with a draft water diversion plan no fewer than 90 days prior to project initiation for review and approval. The Operator shall receive Department approval prior to initiation of construction of the diversion.	2008 SAA 1600-2006-0182-R5, Page 10 Extension and Amendment 1 of Lake or SAA Notification No. 1600-2006- 0182-R5 SOCTIIP (9-20- 2012)

Supporting Document No. 6

### Appendix A

### State Route 241 **Tesoro Extension Project Applicable Mitigation Measures/Commitments/Conditions**

Addendum to the Final SOCTIIP Subsequent Environmental Impact Report

# Mitigation Measures/Commitments/Conditions NO. **DESCRIPTION OF COMMITMENT** COMMITMENT SOURCE

NO.	DESCRIPTION OF COMMITTMENT	COMMITMENT SOURCE
CDFG-51	Flow diversions shall be done in a manner that shall prevent pollution and/or siltation and which shall provide flows to downstream reaches. Flows to downstream reaches shall be provided during all times that the natural flow would have supported aquatic life. Said flows shall be sufficient quality and quantity, and of appropriate temperature to support fish and other aquatic life both above and below the diversion. Diversions shall be engineered, installed, and maintained to assure resistance to washout and erosion of the streambed and banks. Normal flows shall be restored to the effected stream immediately upon completion of work at that location.	2008 SAA 1600-2006-0182-R5, Page 10 Extension and Amendment 1 of Lake or SAA Notification No. 1600-2006- 0182-R5 SOCTIIP (9-20- 2012)
CDFG-52	Pump intakes placed in stream/lake water shall be fitted with mesh screens to protect fish and amphibians from injury or death.	2008 SAA 1600-2006-0182-R5, Page 10 Extension and Amendment 1 of Lake or SAA Notification No. 1600-2006-
CDFG-53	The Operator/Contractor shall check daily for stranded aquatic life as the water level in the dewatering area drops. All reasonable efforts shall be made to capture and move all stranded aquatic life observed in the dewatered areas. Capture methods may include fish landing nets, dip nets, buckets and by hand. Captured aquatic life shall be released immediately in the closest body of water adjacent to the work site. This condition does not allow for the take or disturbance of any state or federally listed species, or state listed species of special concern.	0182-R5 SOCTIIP (9-20- 2012) 2008 SAA 1600-2006-0182-R5, Page 10 Extension and Amendment 1 of Lake or SAA Notification No. 1600-2006- 0182-R5 SOCTIIP (9-20- 2012)
CDFG-54	Preparation shall be made so that runoff from steep, erodible surfaces will be diverted into stable areas with little erosion potential. Frequent water checks shall be placed on dirt roads, cat tracks, or other work trails to control erosion.	2008 SAA 1600-2006-0182-R5, Page 10 Extension and Amendment 1 of Lake or SAA Notification No. 1600-2006- 0182-R5 SOCTIIP (9-20- 2012)
CDFG-55	Water containing mud, silt or other pollutants from aggregate washing or other activities shall not be allowed to enter a flowing stream or placed in locations that may be subjected to high storm flows.	2008 SAA 1600-2006-0182-R5, Page 10 Extension and Amendment 1 of Lake or SAA Notification No. 1600-2006- 0182-R5 SOCTIIP (9-20- 2012)
CDFG-56	Precautions to minimize turbidity/siltation shall be taken into account during project planning and implementation. This may require that the work site be isolated and for the construction of silt catchment basins, so that silt, or other deleterious materials are not allowed to pass to downstream reaches. The placement of any structure or materials in the stream for this purpose, not included in the original project description, shall be coordinated with the Department. Coordination shall include the negotiation of additional Agreement provisions.	2008 SAA 1600-2006-0182-R5, Page 11 Extension and Amendment 1 of Lake or SAA Notification No. 1600-2006- 0182-R5 SOCTIIP (9-20- 2012)
CDFG-57	Upon Department determination that turbidity/siltation levels resulting from project related activities constitute a threat to aquatic life, activities associated with the turbidity/siltation, shall be halted until effective Department approved control devices are installed, or abatement procedures are initiated.	2008 SAA 1600-2006-0182-R5, Page 11 Extension and Amendment 1 of Lake or SAA Notification No. 1600-2006- 0182-R5 SOCTIIP (9-20-

Supporting Document No. 6

### Appendix A

# State Route 241 Tesoro Extension Project Applicable Mitigation Measures/Commitments/Conditions

Addendum to the Final SOCTIIP Subsequent Environmental Impact Report

Mitigation Measures/Commitments/Conditions				
NO.	DESCRIPTION OF COMMITMENT	COMMITMENT SOURCE		
		2012)		
	Staging/storage areas for equipment and materials shall be located outside of the stream.	2008 SAA 1600-2006-0182-R5, Page 11		
CDFG-58		Extension and Amendment 1 of Lake or SAA Notification No. 1600-2006- 0182-R5 SOCTIIP (9-20- 2012)		
	Structures and associated materials not designed to withstand high seasonal flows shall be removed to areas above the high water mark before such flows occur.	2008 SAA 1600-2006-0182-R5, Page 11		
CDFG-59		Extension and Amendment 1 of Lake or SAA Notification No. 1600-2006- 0182-R5 SOCTIIP (9-20- 2012)		
	No debris, soil, silt, sand, bark, slash, sawdust, rubbish, construction waste, cement or concrete or washings thereof, asphalt, paint, oil or other petroleum products, or any other substances/materials associated with any project-related activity shall be allowed to contaminate the soil and/or enter into or be placed where they may be washed by rainfall or runoff into a stream or lake. Any of these	2008 SAA 1600-2006-0182-R5, Page 11		
CDFG-60	substances/materials, placed within or where they may enter a stream or lake, by the Operator or any party working under contract, or with the permission of the Operator, shall be removed immediately upon observation of their presence. When operations are completed, any excess materials or debris shall be removed from the work area.	Extension and Amendment 1 of Lake or SAA Notification No. 1600-2006- 0182-R5 SOCTIIP (9-20-		
	No rubbish shall be deposited within 150 feet of the high water mark of any stream or lake.	2012) 2008 SAA 1600-2006-0182-R5, Page 11		
CDFG-61		Extension and Amendment 1 of Lake or SAA Notification No. 1600-2006- 0182-R5 SOCTIIP (9-20- 2012)		
	The Operator shall comply with all litter and pollution laws. All contractors, subcontractors, and employees shall also obey these laws and it shall be the responsibility of the Operator to ensure compliance.	2008 SAA 1600-2006-0182-R5, Page 11		
CDFG-62		Extension and Amendment 1 of Lake or SAA Notification No. 1600-2006- 0182-R5 SOCTIIP (9-20- 2012)		
	No equipment maintenance shall be done within or near any stream/lake where petroleum products or other pollutants from the equipment may enter these areas under any flow.	2008 SAA 1600-2006-0182-R5, Page 11		
CDFG-63		Extension and Amendment 1 of Lake or SAA Notification No. 1600-2006- 0182-R5 SOCTIIP (9-20- 2012)		
CDFG-A1	The Operator shall be allowed to proceed with project activities in phases as long as any pre-impact requirements for submittal of deliverables have been satisfied for that portion of the project where impacts are to occur (e.g., Revegetation/Mitigation Plan, financial security, biological survey results, Biological Resources Management Plan, Runoff Management Plan, Storm Water Pollution Prevention Plan, detailed construction schedule, engineering design plans, Caltrans Fish Passage Design Forms, water diversions plans, etc. As set forth in Conditions 8, 17, 25, 30, 31, 32, 33, 41, 42, 44, and 50, of this Agreement). The Operator shall receive written approval from the	Extension and Amendment 1 of Lake or SAA Notification No. 1600-2006- 0182-R5 SOCTIIP (9-20- 2012).		

# State Route 241 Tesoro Extension Project Applicable Mitigation Measures/Commitments/Conditions

Addendum to the Final SOCTIIP
Subsequent Environmental Impact Report

Mitigation Measures/Commitments/Conditions					
NO.	DESCRIPTION OF COMMITMENT	COMMITMENT SOURCE			
	Department prior to initiating each phase.				
CDFG-A2	The mitigation obligations described in the Agreement for impacts resulting from the project (Conditions 5 through 16) may be met in phases, if the project is constructed in phases. Prior to initiation of impacts for each phase, the Operator shall provide the Department with a detailed accounting of the anticipated impacts for that phase of the project, including acreage, linear feet, habitat type, and the permanent versus temporary nature of the impacts, sub-totaled by drainage. The Operator shall mitigate at the ratios established by Conditions 5 and 6 of the Agreement. For each phase of the project, mitigation-related deadlines in the Agreement that are linked to the initiation or completion of project activities shall be based on the timing of that phase of the project.	Extension and Amendment 1 of Lake or SAA Notification No. 1600-2006- 0182-R5 SOCTIIP (9-20- 2012).			
USFWS Bio	logical Opinion Conditions				
FWS-1a	1a. Because it is anticipated that the toll road construction will not begin for several years and population numbers are anticipated to fluctuate, preconstruction protocol surveys for gnatcatcher and vireo will be conducted within 1-year of project vegetation clearing/grading activities to monitor and report on the number of birds within the action area at the time of project impacts.  (This measure has been revised from its original form in the 2008 BO to address the Tesoro	2008 USFWS Biological Opinion FWS-OR/MCBCP- 08B0352/08F0487 Terms & Conditions 1a			
FWS-1b	F/ETCA will staff a monitoring biologist(s) approved by the Agencies to ensure compliance with all avoidance/minimization measures during initial vegetation clearing/grubbing and project construction (Appendix 1; Measures WV-2, 3). The biologist(s) must be knowledgeable of the biology and ecology of the listed species addressed in this biological opinion (i.e., tidewater-geby, arroyo toad, coastal California gnatcatcher, least Bell's vireo, and Pacific pocket mouse FHWA will submit the biologist's name, address, telephone number, résumé, at least three references (i.e., the names and contact information of people who are familiar with the relevant qualifications of the proposed biologist), and work schedule on the project to the CFWO for approval at least 7 days prior to initiating work. The biological monitor(s) shall have the authority to halt/suspend all associated project activities which may be in violation of the terms and conditions of the biological opinion, or to avoid or minimize the unanticipated incidental take of listed species, for as long as necessary to resolve the situation through consultation with this office.  2b) For the arroyo toad, the Biological Resources Management Plan and the Arroyo Toad Resource	2008 USFWS Biological Opinion FWS-OR/MCBCP- 08B0352/08F0487 Terms & Conditions 1b			
FWS-2b	Management Plan (described in Appendix 1, Measure TE10) shall include, at minimum, the following:  i. Surveys shall be conducted in accordance with the approved Service protocol.  ii. Capture methods shall follow commonly accepted techniques for amphibian field sampling, including: capture by hand, dip-netting, scooping up by container, and pitfall trapping.  iii. Amplexing pairs of toads shall not be captured, handled, or disturbed.  iv. Toads exhibiting signs of physiological distress shall be immediately released at the relocation site.  v. Toads shall be maintained until release in a manner that optimizes their survival.  vi. Toads that are to be measured and released shall be handled in an expedient manner with minimal harm.  vii. If the take limit associated with construction is reached (i.e., if more than 25 toads are captured within the project footprint during pre-project trapping), construction-related activities with the potential to affect toads will immediately cease, and the CFWO will be contacted. If the take threshold related to capture and release or road mortality is exceeded, the CFWO will be contacted	2008 USFWS Biological Opinion FWS-OR/MCBCP- 08B0352/08F0487 Terms & Conditions 2b			
FWS-3a	immediately to determine if additional conservation measures are required.  3a) Inspect the toad barrier at minimum twice annually with one inspection taking place prior to the typical onset of the rainy season and make any necessary repairs.	2008 USFWS Biological Opinion FWS-OR/MCBCP- 08B0352/08F0487 Terms 8 Conditions 3a			
FWS-3b	3b) Implement a monitoring program to track the take of toads from vehicle strikes along the roadway for a period of 5 years following opening of the toll road. This program shall be subject to review and approval by the Service.	2008 USFWS Biological Opinion FWS-OR/MCBCP- 08B0352/08F0487 Terms & Conditions 3b			

Supporting Document No. 6

### Appendix A

# State Route 241 Tesoro Extension Project Applicable Mitigation Measures/Commitments/Conditions

Addendum to the Final SOCTIIP
Subsequent Environmental Impact Report

Mitigation Measures/Commitments/Conditions					
NO.	DESCRIPTION OF COMMITMENT	COMMITMENT SOURCE			
	(This measure has been revised from its original form in the 2008 BO to address the Tesoro Extension Project).				
FWS-4a	To minimize the potential effects of increased fire frequency associated with the toll road, the Biological Resources Management Plan will include a plan to maintain habitat suitability following fires resulting from construction and operation of the toll road (a post-fire plan). The post-fire plan will primarily address potential effects to gnatcatcher associated with burning of coastal sage scrub, but will also address potential effects of fire on habitat for arroyo toad, least Bell's vireo, and Pacific pecket mouse. The plan will include removal of non-native invasive plant species following a fire, erosion control measures, and, if necessary, reseeding and replanting with plants of local genetic stock. The plan will be developed and implemented in close coordination with the CFWO and the property owners most likely to be affected by toll roads (MCBCP and Rancho Mission Viejo). The plan will also estimate costs and identify a funding source for post-fire habitat restoration activities.	2008 USFWS Biological Opinion FWS-OR/MCBCP- 08B0352/08F0487 Terms 8 Conditions 4a			
Caltrans - I	Natural Environment Study Conditions				
NES-12	(Included for informational purposes only. Substantially similar to and implemented by WW-7).  During all construction activities, the contractor shall ensure that construction equipment or vehicles shall not be stored within areas defined as Environmentally Sensitive Areas (ESAs), including areas within the jurisdiction of the ACOE and/or CDFG. There shall be no fueling, lubrication, storage, or maintenance of construction equipment within 46 m (150 ft) of CDFG or ACOE jurisdictional areas.	2003 Final Natural Environment Study for the SOCTIIP Project			
NES-13	(Included for informational purposes only. Substantially similar to and implemented by WW-8).  During all construction activities, the Contractor shall ensure that no waste material shall be discharged to any CDFG or USACOE jurisdictional areas. Spoil sites shall not be located within any CDFG or USACOE jurisdictional areas, or in areas where it could be washed into any surface water body.	2003 Final Natural Environment Study for the SOCTIIP Project			
Project Des	ign Features				
PDF-2-1	Retaining walls will be provided in some locations along the alignments. Retaining walls can be used to minimize or reduce the amount of grading in areas with substantial topography, or to minimize or reduce right-of-way takes in developed areas. The specific locations of retaining walls will be refined in final design.	2006 SOCTIIP FSEIR, Section 2.5.1.7			
PDF-6-1	This measure has been revised from its original form in the Final SEIR to address the Tesoro Extension Project).  Sound walls to reduce noise impacts on adjacent sensitive land uses under the corridor Alternatives Project will be provided consistent with FHWA, Caltrans, and local noise standards. The locations of the noise walls included in the corridor Alternatives are shown on detailed maps in Appendix K. Some of these noise walls will be outside the disturbance limits and rights of way for the corridor Alternatives. Those noise walls would be adjacent to existing sensitive land uses to maximize the noise reduction benefits of these walls for the adjacent sensitive uses.  Those walls would be constructed on the affected property, with the permission of the property owner, and would become the property of that property owner. The disturbance limits for these walls would be limited to the area directly adjacent to the walls. The construction access to these wall locations would be from the property owner's access (driveway) from the nearest public road and not from the disturbance limits for the Project build Alternatives. The noise walls for the SOCTIIP build Alternatives, including walls outside the disturbance limits, are shown on the detailed maps in Appendix K.	2006 SOCTIIP FSEIR, Section 2.5.1.7			
PDF-9-1	If changes in velocity or volume of runoff, the sediment load or other hydraulic changes due to encroachment, crossings, or realignment result in an increased potential for downstream effects in channels, design features to prevent adverse effects are included in the alternatives. These will include one or more of the following (or similar features):  - Modifications to channel lining materials (both natural and man-made), including vegetation, geotextile mats, rock, and riprap.  - Energy dissipation devices at culvert outlets.  - Smoothing the transition between culvert outlets/headwalls/wingwalls and channels to reduce turbulence and scour.  - Incorporating retention or detention facilities into designs to reduce peak discharges, volumes, and erosive flow.	2006 SOCTIIP FSEIR, Section 2.5.1.7			
PDF-9-2	The F/ETCA will implement concentrated flow conveyance systems to intercept and divert surface flows, and convey and discharge concentrated flows with a minimum of soil erosion, both on-site	2006 SOCTIIP FSEIR, Section 2.5.1.7			

# State Route 241 Tesoro Extension Project Applicable Mitigation Measures/Commitments/Conditions

Addendum to the Final SOCTIIP Subsequent Environmental Impact Report

Mitigation Measures/Commitments/Conditions					
NO.	DESCRIPTION OF COMMITMENT	COMMITMENT SOURCE			
	and off-site where applicable. Ditches, berms, dikes and swales will be used to intercept and direct surface runoff to an overside drain or stabilized watercourse.				
PDF-9-3	The F/ETCA will use surface protection to minimize erosion from completed, disturbed surfaces. Surface protection includes but is not limited to vegetative cover or hard surfacing such as concrete, rock, or rock and mortar.	2006 SOCTIIP FSEIR, Section 2.5.1.7			
PDF-9-4	This measure has been revised from its original form in the Final SEIR to address the Tesoro Extension Project).  The F/ETCA will implement EDBs on the SOCTIIP build Alternative to temporarily detain water on the site and allow sediment and particulates to settle out. EDBs will be maintained, monitored and documented per RWQCB and Caltrans requirements and conform to the guidelines set forth in the SWMP. The siting of EDBs requires that sufficient head is available such that water stored in the basin does not cause a backwater condition in the storm drain system, which would limit its capacity. Additionally, high groundwater must be no higher than the bottom elevation of the basin; otherwise, the basin would not drain completely. The siting process also required consideration of sensitive environmental constraints. The EDBs were sited to avoid those areas as well.	2006 SOCTIIP FSEIR, Section 2.5.1.7			
PDF-9-5	The F/ETCA will use surface protection to minimize erosion from completed, disturbed surfaces. Surface protection includes but is not limited to vegetative cover or hard surfacing such as concrete, rock, or rock and mortar.				
PDF-9-6	The F/ETCA will use biofiltration swales and strips, as shown in the RMP, where applicable and in association with EDBs to convey low flow. One of the primary limitations of using bioswales is that they must be used on slopes less than two percent. Due to the terrain and the design of the Alternatives there were very few locations where they could be applied. Bioswales will be maintained, monitored and documented per RWQCB and Caltrans requirements and will conform to guidelines set forth in the SWMP.  This measure has been revised from its original form in the Final SEIR to address the Tesoro	2006 SOCTIIP FSEIR, Section 2.5.1.7			
PDF-9-7a	Extension Project).  The build Alternatives <u>Project</u> includes Best Management Practices (BMPs) to control the flow of roadway runoff and treat, to the maximum extent practicable (MEP), roadway runoff before it leaves the project site and enters existing water courses or storm drain facilities. PDFs for the SOCTIIP build Alternatives include BMPs such as extended detention basins (EDBs) and grassy swales. The disturbance and right-of-way limits for the build Alternatives, shown on the detailed maps in Appendix A, include areas for EDBs and other BMPs.	2006 SOCTIIP FSEIR, Section 2.5.1.7			
PDF-9-7b	The PDFs consist of both pollution prevention BMPs and treatment BMPs. Pollution prevention BMPs are used to address design phase elements, construction, and spill mitigation. Treatment BMPs are used in the design to meet regulatory water quality requirements at specific locations. Both pollution prevention and treatment BMPs are included in the build Alternatives to the MEP. Most of the treatment BMPs, such as EDBs, are designed with a safety factor such that they will function in conditions beyond those prescribed by Caltrans National Pollutant Discharge Elimination System (NPDES) permit.	2006 SOCTIIP FSEIR, Section 2.5.1.7			
PDF-9-8	Prior to completion of final design, F/ETCA [Contractor] shall obtain approval of the hydrologic methodology and parameters to be analyzed in the Final Hydrologic Technical Report and incorporated into the Final Location Hydraulic Study from affected jurisdictional agencies.	2006 SOCTIIP FSEIR, Section 2.5.1.7			
PDF-9-9	Final design will include refinements to ensure that the bridges will be constructed to span the 100- year floodplain without raising the 100-year base floodplain water surface elevation more than 0.3 meter (1.0 foot), or otherwise causing adverse changes in the extent of the floodplain or the potential for erosion.	2006 SOCTIIP FSEIR, Section 2.5.1.7			
PDF-11-1	This measure has been revised from its original form in the Final SEIR to address the Tesoro Extension Project).  Bridges for Wildlife Crossings under the Corridor Alternatives Project. As described earlier in Section 2.5.1.5, the corridor Alternatives Project includes bridge structures that would provide opportunities for wildlife to cross the corridor alignments. These wildlife crossings are intended to link together areas of suitable wildlife habitat that would otherwise be separated by the corridor alignments. Wildlife crossings are shown on the detailed maps in Appendix A and on Figure 4.11-6 later in this EIS/SEIR. Section 4.11 (Affected Environment, Impacts and Mitigation Measures Related to Wildlife, Fisheries and Vegetation) provides additional discussion regarding wildlife and wildlife corridors in the study area and how wildlife movements are accommodated by the bridges in the corridor Alternatives.	2006 SOCTIIP FSEIR, Section 2.5.1.7			
PDF-11-2	Utility relocation will be conducted in a manner that is consistent with the operational protocols established in SDG&E's Subregional NCCP, including measures that address general behavior for	2006 SOCTIIP FSEIR, Section 2.5.1.7			

# State Route 241 Tesoro Extension Project Applicable Mitigation Measures/Commitments/Conditions

Addendum to the Final SOCTIIP
Subsequent Environmental Impact Report

NO.	DESCRIPTION OF COMMITMENT	COMMITMENT SOURCE	
	all field personnel, pre-activity studies and survey work, maintenance, repair and construction of facilities, and construction and maintenance of access roads.		
	This measure has been revised from its original form in the Final SEIR to address the Tesoro		
	Extension Project).		
PDF-18-1	The corridor Alternatives <u>Project</u> will include pole-mounted lighting at the toll plazas, ramps, and other locations as required by Caltrans standards. Lighting in areas away from the toll plazas, ramps, and other locations as required by Caltrans standards will be minimized to avoid unnecessary light effects in more rural areas adjacent to the corridor. In addition, all lighting along the corridors will be shielded and directed to focus the light on the corridor and its facilities to minimize light leakage outside the corridor limits.	2006 SOCTIIP FSEIR, Section 2.5.1.7	
	This measure has been revised from its original form in the Final SEIR to address the Tesoro Extension Project).		
PDF-18.2	The corridor Alternatives <u>Project</u> will include landscaping for unpaved areas within the corridor rights-of-way. Landscaping will focus on native plant species, particularly in areas adjacent to undeveloped land with native plant species. In addition, the landscaping will include design components and plant materials intended to reduce the visual impacts of the corridor alternatives <u>Project</u> on adjacent sensitive uses. Section 4.18 (Affected Environment, Impacts and Mitigation Measures Related to Visual Resources) provides additional discussion of the use of native plant materials and other landscaping to soften views of the corridor.	2006 SOCTIIP FSEIR, Section 2.5.1.7	
PDF-TR1	Prior to opening of the Tesoro Extension Project, the F/ETCA shall reconfigure the eastbound approach of the intersection of La Pata Avenue and Ortega Highway. The reconfiguration shall provide one through lane, a shared through/right-turn lane, and a separate right-turn lane.	Feb 2013 Addendum	
San Diego I	RWQCB - Waste Discharge Requirements Compensatory Mitigation <sup>1</sup>		
WDR-1	A. Duty to Comply. The Discharger shall retain responsibility for providing compensatory mitigation for the Project as required in this Order and shall direct any agreement(s) to obtain compensatory mitigation services.	Tentative Waste Discharge Requirements No. R9-2013 0007, Section VII.	
WDR-2	B. Compensatory Mitigation Plan. The Discharger shall implement compensatory mitigation as detailed in the Habitat Mitigation and Monitoring Plan for the Tesoro Extension Project, prepared by NewFields, October 2012 (and any subsequent versions reviewed and approved by the San Diego Water Board) at the general locations described in Attachment C of this Order.	Tentative Waste Discharge Requirements No. R9-2013 0007, Section VII.	
WDR-3	<ul> <li>C. Updated Compensatory Management Plan Development. The Discharger shall prepare and submit a finalized and updated Habitat Mitigation and Monitoring Plan (HMMP) no later June 14, 2013 and prior to the start of Project construction. The finalized and updated HMMP shall contain the following elements to the satisfaction of the San Diego Water Board:</li> <li>1. A description of the legal arrangements and instruments for financial assurance, protection, and management that will be used to ensure the long term protection of the compensatory mitigation sites in perpetuity.</li> <li>2. A description of the interim and long-term management and reporting plans for the compensatory mitigation sites.</li> <li>At a minimum, this shall include:</li> <li>a. A description and schedule of maintenance, after initial construction, to support achievement of performance standards and maintenance for any other purpose.</li> <li>b. A detailed long-term plan that specifies how the site will be used, how the site will be maintained, who will be responsible for the work, and a schedule for all activities.</li> <li>c. Management measures needed to ensure long-term sustainability after performance standards have been achieved; the responsible party; and long-term financing mechanisms; as well as the conditions that will trigger certain maintenance needs or management activities. Compensatory mitigation sites shall be designed to be self-sustaining when mature to the maximum degree practicable.</li> <li>3. A description of the factors considered during the site selection process. This should include consideration of watershed needs, and the practicability of accomplishing ecologically self-sustaining aquatic resource restoration, establishment, enhancement, and/or preservation at the compensatory mitigation site.</li> </ul>	Tentative Waste Discharge Requirements No. R9-2013 0007, Section VII.	

<sup>&</sup>lt;sup>1</sup> WDR-1 through WDR-7 will be updated to reflect the Final Waste Requirement Permit.

# State Route 241 Tesoro Extension Project Applicable Mitigation Measures/Commitments/Conditions

Addendum to the Final SOCTIIP Subsequent Environmental Impact Report

Mitigation Measures/Commitments/Conditions				
NO.	DESCRIPTION OF COMMITMENT	COMMITMENT SOURCE		
	4. A map of suitable scale and description to identify the ecological characteristics of the compensatory mitigation sites and how that replaces the functions and services of the Project impact sites. This may include descriptions of historical and existing plant communities, historical and existing hydrology, soil conditions, and other site characteristics appropriate to the type of water body proposed as mitigation.	:-		
	5. A description of the amount and form of financial assurance (e.g. performance bonds, escrow accounts, casualty insurance, letters of credit, legislative appropriations for government sponsored projects, or other appropriate instruments) to be provided, including a brief explanation of the rationale for this determination.			
	6. Detailed written specifications and work descriptions for the development of the compensatory mitigation sites, including at a minimum, timing, sources of water (include proof of pertinent water right(s), if applicable), methods for establishing desired plant communities, and erosion control measures.			
	A description and schedule of maintenance requirements to ensure the continued viability of the aquatic resources once initial construction is completed.			
	8. A description of ecologically based, and measureable, performance standards that will be used to determine whether the compensatory mitigation objectives are being met.			
	9. A description of the factors or parameters that will be monitored to determine whether the compensatory mitigation is on track to meet performance standards and whether adaptive management is needed. A schedule for monitoring and reporting must be included.			
	<ul> <li>10. A description of how the compensatory mitigation sites will be managed, in perpetuity after performance standards have been achieved, to ensure the long-term sustainability of the resource. The description shall identify the long-term finance mechanisms and the party responsible for long-term management.</li> <li>11. An adaptive management plan that includes a management strategy to address unforeseen changes in site conditions or other components of the compensatory mitigation sites. The adaptive</li> </ul>			
	management plan should be of sufficient detail to guide decisions for revising the compensatory mitigation plans and implementing corrective measures as necessary to address both foreseeable and unforeseen circumstances.			
VDR-4	D. Temporary Project Impacts. The Discharger must restore areas of temporary disturbance which could result in a discharge or a threatened discharge to waters of the United States and/or State. Restoration must include grading of disturbed areas to pre-project contours and revegetation with native species. The Discharger must implement all necessary BMPs to control erosion and runoff from areas associated with this project. The revegetation palette must not contain any plants listed on the California Invasive Plant Council Invasive Plant Inventory, which can be found online at <a href="http://www.calipc.org/ip/inventory/weedlist.php">http://www.calipc.org/ip/inventory/weedlist.php</a>	Tentative Waste Discharge Requirements No. R9-2013 0007, Section VII.		
	Follow-up applications shall be made, as needed, to cover bare spots and to maintain adequate soil protection.			
WDR-5	E. Timing of Compensatory Mitigation. The Discharger shall implement the compensatory mitigation projects in accordance with the tasks and schedule described below:			
	1. The construction of the compensatory mitigation projects must be completed no later than 12 months following the initial discharge of dredge or fill material into waters of the State. Delays in implementing mitigation must be compensated for by an increased mitigation implementation of 10 percent of the cumulative compensatory mitigation for each month of delay.	Tentative Waste Discharge Requirements No. R9-2013		
	2. If the Discharger is unable to implement the compensatory mitigation described in this Order within 12 months following the initial discharge, the Discharger will be in violation of this Order and subject to administrative civil liabilities under the California Water Code, section 13350.	0007, Section VII.		
	3. Within 6 months of the start of Project construction, the Discharger shall provide for adequate funding to purchase and maintain the compensatory mitigation sites to satisfy the compensatory mitigation requirements of the Project as described in the HMMP in perpetuity.			
VDR-6	F. Conservation Easement. The Discharger must comply with the following requirements:	Tentative Waste Discharge		

Supporting Document No. 6

## Appendix A

# State Route 241 Tesoro Extension Project Applicable Mitigation Measures/Commitments/Conditions

Addendum to the Final SOCTIIP
Subsequent Environmental Impact Report

	Mitigation Measures/Commitments/Conditions				
NO.	DESCRIPTION OF COMMITMENT	COMMITMENT SOURCE			
	The Discharger must provide a copy of the Conservation Easement for the compensatory mitigation sites to the San Diego Water Board no later than 6 months following issuance of this Order. The Conservation Easement Deed shall indicate the "Grantor" (property owner) and "Grantee" (holder) of the Conservation Easement.	Requirements No. R9-2013- 0007, Section VII.			
	2. For the purposes of independent review, the holder of the Conservation Easement shall not be the Discharger. The Discharger shall provide sufficient funds to the holder of the Conservation Easement to allow the holder to monitor the compensatory mitigation sites in perpetuity and to ensure compliance with the conservation easement and report to the agencies. Funds shall be provided by the Discharger to the holder no later than 18 months of issuance of this Order.				
	3. The Conservation Easement must ensure that the property for compensatory mitigation will be retained in perpetuity and maintained without future development or encroachment on the site or activities which could otherwise reduce the functions and values of the site for the variety of beneficial uses of waters of the State that it supports. The Conservation Easement or other appropriate legal limitation must prohibit, without exception, all residential, commercial, industrial, institutional, and transportation development, and any other infrastructure development that would not maintain or enhance the wetland functions and values of the site. Other infrastructure development to be prohibited includes, but is not limited to, additional utility lines, maintenance roads, and areas of maintained landscaping for recreation.				
	4. The Conservation Easement must provide the Assessor's Parcel Numbers for all the properties in the compensatory mitigation sites.				
	5. Endowment funding for the interim and long-term management of the compensatory mitigation sites must meet the following requirements:  i The endowment holder shall not be the Discharger.  ii The Discharger must provide the San Diego Water Board with proof of full funding for the endowment fund for the interim and long-term management of the compensatory mitigation sites in accordance with the HMMP no later than 6 months of issuance of this Order.				
WDR-7	G. Letter of Credit. The Discharger must comply with the following requirements to use a letter of credit as a form of financial assurance:  1. No later than 6 months of issuance of this Order, the Discharger shall provide the San Diego Water Board an irrevocable letter of credit in an amount determined by the San Diego Water Board to be sufficient for the value of (1) the acquisition of sites in the land required for compensatory mitigation, (2) the estimated amount of the endowment fund, and (3) the estimated amount of the conservation easement endowment. The Discharger shall prepare a draft letter of credit and submit it to the San Diego Water Board for its approval no later than 90 days following issuance of this Order. The letter of credit shall allow the San Diego Water Board to immediately draw on the letter of credit if the San Diego Water Board determines in its sole discretion that the Discharger has failed to meet its mitigation obligations.	Tentative Waste Discharge Requirements No. R9-2013- 0007, Section VII.			
	2. The Discharger's bank shall finalize and execute the letter of credit after the San Diego Water Board approves the draft letter of credit. 3. If the Discharger has not met its mitigation obligations within 60 days prior to the letter of credit's expiration date, the Discharger shall confirm with its bank that the expiration date will be extended. If the bank elects not to extend the expiration date, the Discharger shall establish a new letter of credit to replace the original letter of credit. The new letter of credit shall be subject to the San Diego Water Board's approval following the same procedure described in the requirements above. The Discharger shall maintain a letter of credit in place, as described above, until the Discharger has met its mitigation obligations.				



ATTORNEYS AT LAW

18101 Von Karman Avenue Suite 1800 Irvine, CA 92612 T 949.833.7800 F 949.833.7878

Robert D. Thornton rthornton@nossaman.com

Refer To File #: 060182-0162

March 29, 2013

Mr. Darren Bradford California Regional Water Quality Control Board, San Diego Region 9174 Sky Park Court, Suite 100 San Diego, CA 92123-4353

Re:

Foothill/Eastern Transportation Corridor Agency, Tesoro Extension (SR 241) Project, Orange County; Response to Questions for Written Response on Tentative Order No. R9-2013-0007

Dear Mr. Bradford

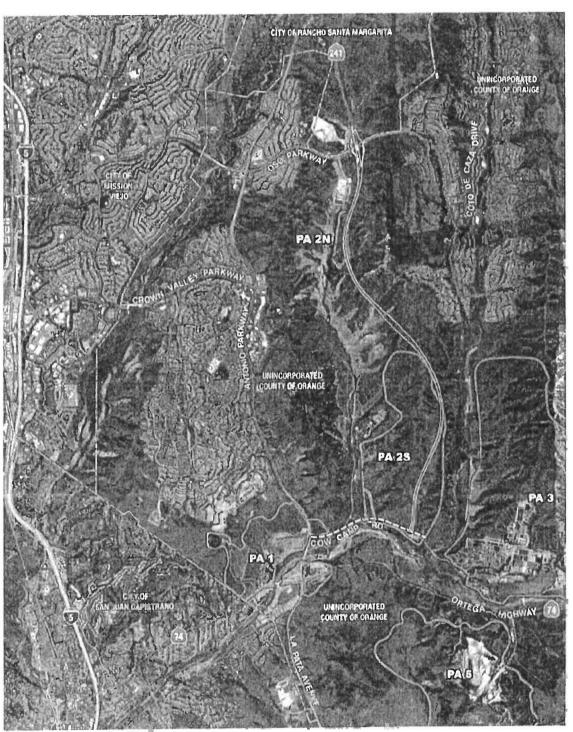
This letter provides the response of the Foothill/Eastern Transportation Corridor Agency ("F/ETCA") to the California Regional Water Quality Control Board, San Diego Region ("Water Board") Questions for Written Response on Tentative Order No. R9-2013-0007 dated March 15, 2013.

1. HOW DOES TCA DEFINE THE PROJECT FOR WHICH THE SAN DIEGO WATER BOARD IS BEING ASKED TO ISSUE WASTE DISCHARGE REQUIREMENTS? IS THAT DEFINITION OF THE PROJECT THE SAME FOR PURPOSES OF CEQA EVALUATION?

#### A. Answer.

F/ETCA defines the project for which the San Diego Water Board ("Water Board") is being asked to issue waste discharge requirements as the modification of the South Orange County Transportation Infrastructure Improvement Project ("SOCTIIP") to construct and operate a 5.5 mile extension of the existing State Route (SR) 241 and is referred to herein as the "Tesoro Extension". The Tesoro Extension extends existing SR 241 for 5.5 miles from Oso Parkway to Cow Camp Road in the vicinity of Ortega Highway (SR 74). The above definition is also the definition of the Project for the purposes of the California Environmental Quality Act ("CEQA"). Other details regarding the Tesoro Extension are included in the Addendum approved by the F/ETCA and previously provided to the Water Board.

For the convenience of the Water Board, the location of the Tesoro Extension is shown in Figure 1 on the following page (from information previously provided to the Water Board).





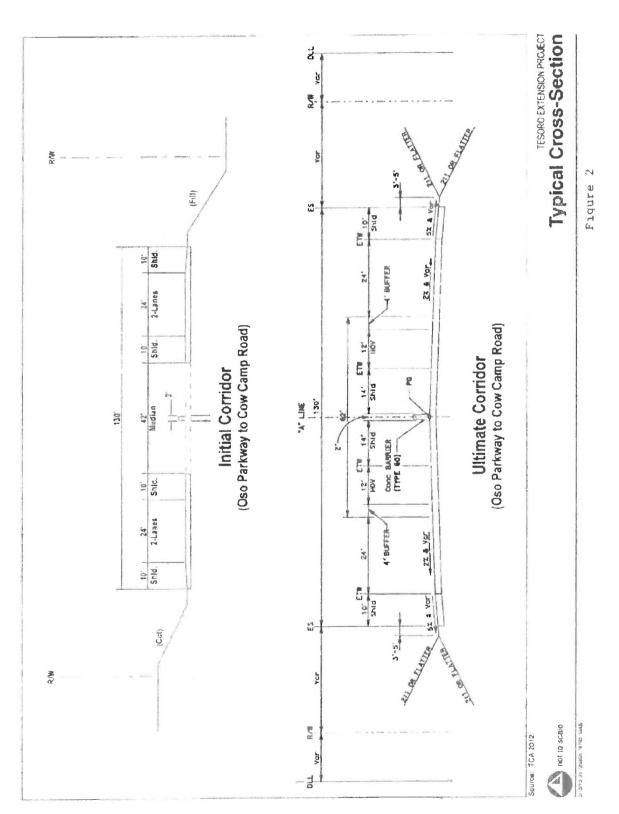


TESORO EXTENSION PROJECT
Site Vicinity Map

March 16, 2015 Item No. 9 Juga ponting Document No. 4 Item No. 9 Supporting Document No. 4

Mr. Darren Bradford California Regional Water Quality Control Board, San Diego Region March 29, 2013 Page 3

The Tesoro Extension includes four general-purpose travel lanes, two in each direction. The travel lanes will be twelve feet wide. The initial corridor will have a 130 foot width, including shoulders, climbing lanes and a 42 foot median as shown in the typical cross-section in Figure 2 on the following page.



March 16, 2015 Item No. 9 Jugan porting Document No. 4 Item No. 9 Supporting Document No. 4

Mr. Darren Bradford California Regional Water Quality Control Board, San Diego Region March 29, 2013 Page 5

The center median offers opportunities for future bus rapid transit, light rail, or additional lanes as traffic conditions warrant. SR 241 is a State Highway Route and is part of the State Highway System. The Project will be owned and operated by the California Department of Transportation upon opening of the roadway to traffic. The toll collection facilities will be operated by the F/ETCA. Further details of the Tesoro Extension were provided in TCA's application to the Water Board submitted August 10, 2012, and in the California Environmental Quality Act ("CEQA") Addendum, provided to the Water Board on February 15, 2013.

#### B. Discussion.

#### 1. Overview of CEQA Documents.

The Tesoro Extension is substantially the same as alignments previously evaluated between Oso Parkway and Ortega Highway in prior environmental documents. Four CEQA documents have been prepared evaluating the extension of SR 241:

- 1981 Environmental Impact Report 123. EIR 123 analyzed establishment of a transportation corridor at a programmatic level in the southeast portion of Orange County. The County of Orange certified EIR 123 and added the Foothill Transportation Corridor (now designated as SR 241) to the County Master Plan of Arterial Highways.
- 1991 TCA EIR No. 3 analyzed alignment alternatives for extensions of SR 241.
- 2006 The South Orange County Transportation Infrastructure Improvement Project ("SOCTIIP") Final Subsequent Environmental Impact Report ("FSEIR") described and analyzed extensions of SR 241 of varying lengths and connections, along with non-corridor alternatives such as widening the I-5 freeway.
- 2013 The Addendum to the 2006 FSEIR evaluates the Tesoro Extension's modifications to the SOCTIIP and whether the modifications proposed by the Tesoro Extension require the preparation of a subsequent or supplemental EIR. The Addendum concludes that the Tesoro Extension will *not* have any new significant impacts, or more severe significant impacts, that were not addressed in the 2006 SOCTIIP FSEIR and thus CEQA prohibits the F/ETCA and the Water Board from requiring the preparation of a subsequent or supplemental EIR.<sup>1</sup>

The Tesoro Extension is also addressed in other CEQA/National Environmental Policy Act (NEPA) documents, including the Southern Subregion HCP EIR/EIS certified by the County of Orange and approved by the U.S. Fish and Wildlife Service, and the Special Area

<sup>&</sup>lt;sup>1</sup> Pub. Resources Code, § 21166; Cal. Code Regs., tit. 14, § 15162 (hereinafter "Guidelines"). Unless otherwise noted, subsequent statutory citations are to the Public Resources Code § 21000 et seg.

March 16, 2015 Item No. 9 Juga 19 2013 Document No. 4 Item No. 9 Supporting Document No. 4

Mr. Darren Bradford California Regional Water Quality Control Board, San Diego Region March 29, 2013 Page 6

Management Plan Environmental Impact Statement approved by the U.S. Army Corps of Engineers<sup>2</sup>

#### 2. Tesoro Extension Objectives and Purpose and Need.

In the FSEIR for the SOCTIIP, the Project was described broadly to encompass a variety of transportation infrastructure improvements, including multiple variations that extended SR 241. The SOCTIIP Purpose and Need, which was adopted by the U.S. Army Corps of Engineers, the Environmental Protection Agency, the U.S. Fish and Wildlife Service and the Federal Highway Administration, is to "provide improvements to the transportation infrastructure system that would help alleviate future traffic congestion and accommodate the need for mobility, access, goods movement and future traffic demands on I-5 and the arterial network in the study area."

The SOCTIP alternatives evaluation process included alternatives that would extend SR 241 for varying distances and to varying termination points. Six of the alternatives did not extend to the I-5. These alternatives included variations with three terminating at Ortega Highway and three terminating in the vicinity of Avenida Pico in San Clemente.<sup>4</sup>

The alternatives evaluated in the SOCTIIP FSEIR included constructing the SOCTIIP in the configuration and substantially within the same alignment of the Tesoro Extension as well as other extensions of the SR 241 south of Ortega Highway.

The Addendum to the SOCTIIP FSEIR was submitted to the Water Board on February 15, 2013. The Addendum evaluates the changes to SOCTIIP proposed in the Tesoro Extension, and also evaluated the cumulative impacts of the potential future extension of the SR 241 to the I-5.<sup>5</sup>

3. The Tesoro Extension is a Modification of the SOCTIIP. Thus, Section 21166 and Guidelines Sections 15050(c) and 15062 Govern the Water Board's Consideration of the CEQA Issue.

The Tesoro Extension is a modification of the SOCTIIP described in the 2006 FSEIR. Therefore, section 21166 and Guidelines sections 15050(c) and 15162 govern the Water Board's review of the Tesoro Extension under CEQA. Guidelines section 15050(c) provides that the determination of the lead agency whether to prepare an EIR "shall be final and conclusive." Indeed, counsel to the project opponents conceded that CEQA section 21166 and Guidelines section 15050(c) governs in this circumstance.<sup>6</sup>

<sup>&</sup>lt;sup>2</sup> See Addendum to the SOCTIIP Final SEIR, Tesoro Extension Project (2003) pp. 1-1 - 1-5 (hereinafter "Addendum"). In these answers, we focus on the 2013 Addendum and the 2006 SOCTIIP FSEIR.

<sup>&</sup>lt;sup>3</sup> SOCTIIP FSEIR, Section 1.5.2, pp. 1-16.

<sup>&</sup>lt;sup>4</sup> See SOCTIIP FSEIR, Table 1.7-1, p. 1-23; **Ta**ble 1.7-2, p. 1-24.

<sup>&</sup>lt;sup>5</sup> See TCAs' February 20, 2013 letter to the Water Board which summarizes the manner in which cumulative impacts have been addressed.

Letter from Shute, Milhaly & Weinberger to Water Board dated February 25, 2013.

Section 21166 and a long line of cases interpreting this section make it clear that responsible agencies are *prohibited* from requiring the preparation of a supplemental or subsequent EIR unless the responsible agency finds that the changes to the project or changed circumstances will result in significant new environmental effects or an increase in the severity of significant effects identified in the EIR. Changes to a project or changes in circumstances are not sufficient to allow an agency to require a subsequent or supplemental EIR unless the changes also cause significant new impacts or a substantially more severe significant impact.

In *Melom v. City of Madera* (2012) 183 Cal.App.4th 41, a site plan for a shopping center was changed to reduce some retail spaces so the largest retail space could be increased to allow a supercenter store. The Court of Appeal upheld the City of Madera's use of an Addendum to document the finding that there were no new significant environmental effects. In *Fund for Environmental Defense v. County of Orange* (1988) 204 Cal.App.3d 1538, a new use permit was requested for changes to a medical research and laboratory complex, including changes in size, building pattern, water supply requirements and adjacent uses (a wilderness park had been expanded since the original EIR, and by the time the new use permit was sought, the wilderness park surrounded the research and laboratory complex). The Court of Appeal upheld the County's finding that none of the changes required major revisions in the original EIR.

Even substantial modifications to a project are not sufficient to authorize an agency to require a subsequent or supplemental EIR where the lead agency previously certified an EIR and then evaluated the project modifications in an addendum. <sup>13</sup> In *Mani Brothers Real Estate Group, supra*, 153 Cal.App.4th at pages 1398-1403, the court held that substantial evidence supported the agency's determination that changes to a project were considered *modifications* to a project and did not constitute a new project. The agency had approved an office/hotel/retail project with 2.7 million square feet in five buildings. <sup>14</sup> The original project was delayed after the 1989 EIR, and the applicant requested a change to residential development in

<sup>&</sup>lt;sup>7</sup> See, e.g., Bowman v City of Petaluma (1986) 185 Cal.App.3d 1065; Fund for Envt'l Defense v County of Orange (1988) 204 Cal.App.3d 1538; San Diego Navy Broadway Complex Coalition v City of San Diego (2010) 185 Cal.App.4th 924; Melom v. City of Madera (2010) 183 Cal.App.4th 41; Moss v. County of Humboldt (2008) 162 Cal.App.4th 1041; Citizens for a Megaplex-Free Alameda v. City of Alameda (2007) 149 Cal.App.4th 91; River Valley Preservation Project v. Metropolitan Transit Dev. Bd. (1995) 37 Cal.App.4th 154; County of Santa Clara v. Redev. Agency (1993) 18 Cal.App.4th 1008; Temecula Band of Luiseño Mission Indians v Rancho Cal. Water Dist. (1996) 43 Cal.App.4th 425; Snarled Traffic Obstructs Progress v. City & County of San Francisco (1999) 74 Cal.App.4th 793; see also 2 Kostka & Zischke, Practice Under the California Environmental Quality Act (Cont.Ed.Bar. 2012) §§ 19.2, 19.42.

<sup>&</sup>lt;sup>8</sup> See 2 Kosta & Zischke, Practice Under the California Environmental Quality Act (Cont.Ed.Bar. 2012) § 19.2 and cases cited therein.

<sup>&</sup>lt;sup>9</sup> City of Madera, supra, 183 Cal.App.4th at p. 44.

<sup>&</sup>lt;sup>10</sup> *Id.* at pp. 47-51.

Fund for Environmental Defense, supra, 204 Cal.App.3d at pp. 1542-1543.

<sup>&</sup>lt;sup>12</sup> Id. at pp. 1552-1553.

<sup>&</sup>lt;sup>13</sup> See, e.g., *Mani Brothers Real Estate Group v. City of Los Angeles* (2007) 153 Cal.App.4th 1385.

<sup>&</sup>lt;sup>14</sup> *Id.* at p. 1389.

March 16, 2015
Item No. 9
Justing Document No. 4
Item No. 9
Supporting Document No. 4

Mr. Darren Bradford California Regional Water Quality Control Board, San Diego Region March 29, 2013 Page 8

2004.<sup>15</sup> The agency prepared an Addendum to the EIR to address the change in use, finding that even though the square footage would increase to over 3.2 million square feet, the impacts would be reduced because the lower traffic generation rates for residential use would cause fewer impacts.<sup>16</sup>

The Court emphasized that CEQA focuses solely on "the potential environmental impacts of a project" and, in particular, "where there is a previously certified EIR, changes in the size, ownership, nature, character, etc., of a project are of no consequence in and of themselves. Such factors are meaningful *only* to the extent they affect the environmental impacts of a project."<sup>17</sup>

The Court noted that *Save Our Neighborhood v. Lishman* (2006) 140 Cal.App.4th 1288, did not compel a different result because:

Save Our Neighborhood, however, involved an addendum to a previously certified negative declaration and not, as here, an addendum to a previously certified EIR. That is significant because an addendum is only appropriate to a previously certified negative declaration where "minor technical changes or additions are necessary" (Guidelines, § 15164, subd. (b)) and, as noted before and contrary to the contention of Mani Brothers, this limitation does not apply where the addendum is to a previously certified EIR. (Guidelines, § 15164, subd. (a).) Because in the present case the 2005 Addendum was to the FEIR previously certified for the project, not a previously certified negative declaration, Save Our Neighborhood is distinguishable and inapplicable. <sup>18</sup>

The relevant facts regarding the Tesoro Extension are indistinguishable from those of *Mani Brothers Real Estate Group, supra*, 153 Cal.App.4th 1385. The F/ETCA certified the FSEIR for the SOCTIIP followed by the Addendum evaluating the modifications to the SOCTIIP. The Addendum to the FSEIR demonstrates that not only will the Tesoro Extension *not* have any new significant impacts, it will reduce the impacts of the Preferred Alternative evaluated in the FSEIR between Oso Parkway and Cow Camp Road. The Tesoro Extension alignment is substantially the same as alignments previously evaluated between Oso Parkway and Ortega Highway. Compared to the Preferred Alternative evaluated in the SOCTIIP FSEIR, the Tesoro Extension changes the prior folded diamond interchange at Cow Camp Road to a simpler T-intersection configuration and includes some shifts to minimize impacts to surface waters and avoid an existing reservoir used for Rancho Mission Viejo (RMV) ranch operations. The Tesoro Extension avoids impacts to Corps of Engineers jurisdictional wetlands and limits permanent impacts to waters of the state to 0.40 acre (four tenths of an acre).

<sup>&</sup>lt;sup>15</sup> *Id.* at p. 1391.

<sup>16</sup> Ibid.

<sup>&</sup>lt;sup>17</sup> *Id.* at p. 1401.

<sup>&</sup>lt;sup>18</sup> Mani Brothers Real Estate Group, supra, 153 Cal.App.4th at p. 1400.

March 16, 2015
Item No. 9
Juga porting Document No. 4
Item No. 9
Supporting Document No. 4

Mr. Darren Bradford California Regional Water Quality Control Board, San Diego Region March 29, 2013 Page 9

The Addendum determined that the changes to the Tesoro Extension would not result in significant individual or cumulative effects not discussed in the SOCTIIP FSEIR. In addition, impacts associated with the Tesoro Extension would not be more severe, new, or more severe in comparison to the analysis of the Preferred Alternative between Oso Parkway and Cow Camp Road in the SOCTIIP FSEIR. <sup>19</sup>

In addition, the Tesoro Extension modifications do not change any of the options studied for further extension of the SR 241 south of Ortega Highway. F/ETCA may in the future implement other extensions, and other agencies may implement other non-corridor transportation improvements as evaluated in the SOCTIIP FSEIR.

These facts demonstrate that the Tesoro Extension is a modification of the SOCTIIP. The majority of refinements made to the SOCTIIP alignment were made to reduce environmental impacts, consistent with the goals of CEQA. The Tesoro Extension disturbance limits are almost entirely within disturbance limits analyzed in the FSEIR as shown in Attachment A. The only areas that vary slightly from the previously evaluated footprint are: (1) the potential alignment shift to the east to avoid the RMV stock pond which is being made at the request of the landowner, and (2) at the southern end of the Tesoro Extension (around G Street), the alignment is proposed to shift slightly to the west, but this shift occurs entirely within the Ranch Plan PA 2, which is approved for development. The Addendum determined no significant impacts would result from either of these revisions.

The magnitude of the Tesoro Extension modifications to the SOCTIIP footprint are much less than the type of modifications cited by the court in *Mani Brothers Real Estate Group, supra*, 153 Cal.App.4th 1385, for which "courts have upheld the use of addenda and not required preparation of an SEIR," including projects where "the project's appearance had changed fairly dramatically, ... number of buildings increased, [or the] raising the elevation of a segment of a berm by a factor of two to three times the original height."<sup>20</sup>

The fact that it is not presently known whether or where an additional extension of the SR 241 south of Cow Camp Road might be implemented does not convert the Tesoro Extension into a new project under CEQA. The courts have established the focus of modifications to a project on the impacts of that modification, and the Tesoro Extension will not result in any new significant or substantially more severe impacts as a result of terminating at Cow Camp Road.

In their prior submissions to the Water Board the project opponents cited two cases where the courts held that the evidence indicated that the changes to the previously approved project *would* create new significant effects *not analyzed in the prior EIR*. In one case, the project was changed from a shopping center to a super-center including a Walmart.<sup>21</sup> The evidence indicated that the change from a traditional shopping center to a super-center with a Walmart would cause significant traffic and other impacts not evaluated in the prior EIR.<sup>22</sup> In

<sup>&</sup>lt;sup>19</sup> See Addendum, Section 3.0, 3-1; see also id., pp. 1-8 – 1-9 and 3-23 (specific findings).

<sup>&</sup>lt;sup>20</sup> Mani Brothers Real Estate Group, supra, 153 Cal.App.4th at p. 1399.

American Canyon Community United v. City of American Canyon (2006) 145 Cal.App.4<sup>th</sup>

<sup>&</sup>lt;sup>22</sup> *Id.* at p. 1078.

March 16, 2015 Item No. 9 Juga porting Document No. 4 Item No. 9 Supporting Document No. 4

Mr. Darren Bradford California Regional Water Quality Control Board, San Diego Region March 29, 2013 Page 10

contrast, the evidence before the Water Board here (the Addendum) documents that the Tesoro Extension Project will not result in a new significant effect or an increase in the severity of any significant effect identified in the FSER. Indeed, the Addendum documents that the Tesoro Extension Project will reduce the impacts identified in the FSEIR.

In the other case<sup>23</sup> cited by the project opponents, section 21166 and Guidelines section 15050 did not even apply. The court *was not* considering a change to a project evaluated in a prior EIR. Rather, the court determined that the EIR for the project violated CEQA on several grounds.<sup>24</sup>

The project opponents' attempted distinction of Santa Teresa City Action Group v. City of San Jose (2003) 114 Cal.App.4th 689 also fails. Santa Teresa, like the other section 21166 cases cited by the F/ETCA, stands for the proposition that CEQA does not require an agency to prepare additional CEQA documentation even in circumstances where the agency makes substantial changes to the project – unless the **changes** to the project will result in significant new environmental effects. Nothing in Santa Teresa suggests that section 21166 does not apply where the agency elects to proceed with only a portion of a project evaluated in the prior EIR.

## 4. The Water Board is Required to Assume that the FSEIR Complies with CEQA.

The project opponents have claimed that the Water Board may not rely on the FSEIR as the CEQA document for the Tesoro Extension. The opponents' claim is contrary to the express requirement of CEQA section 21167.3 that requires the Water Board to assume that the FSEIR complies with CEQA.

Section 21167.3 of CEQA states:

If an action or proceeding alleging that an [EIR] ... does not comply with [CEQA] is commenced ... pending final determination of the issue of such compliance, responsible agencies shall assume that the EIR ... does comply with [CEQA] .... 25

On March 23, 2006, the project opponents filed a petition for writ of mandate ("Petition") in the Superior Court of San Diego County challenging the certification of the FSEIR and other actions by the F/ETCA with regard to the extension of SR-241. Among other allegations, the Petition alleged that the FSEIR did not comply with CEQA.<sup>26</sup> The petitioners in the lawsuit

<sup>24</sup> *Id.* at pp. 75-79.

<sup>&</sup>lt;sup>23</sup> Communities for a Better Environment v. City of Richmond (2010) 184 Cal.App.4<sup>th</sup> 70.

Pub. Resources Code, § 21167.3, emphasis added; Guidelines, § 15233 ("If a lawsuit is filed challenging an EIR . . . for noncompliance with CEQA, responsible agencies shall act as if the EIR . . . complies with CEQA and continue to process the application for the project according to the time limits for responsible agency action [in the Permit Streamlining Act]").

<sup>&</sup>lt;sup>26</sup> California State Parks Foundation et. al. v. Foothill/Eastern Transportation Corridor Agency, Petition for Writ of Mandate, (San Diego Superior Court Nos. GIN051194 and GIN0513721.)

March 16, 2015 Item No. 9 Juga poorting Document No. 4 Item No. 9 Supporting Document No. 4

Mr. Darren Bradford California Regional Water Quality Control Board, San Diego Region March 29, 2013 Page 11

subsequently elected to enter into a settlement with the F/ETCA. Pursuant to the settlement, the parties agreed to stay the lawsuit pursuant to the Superior Court Rules and to dismiss the lawsuit without prejudice.

On January 12, 2011 the Superior Court of San Diego County entered the "Stipulated Order Approving Interim Settlement with Tolling Agreement ("Interim Settlement") and Dismissal Without Prejudice, and Retaining the Court's Jurisdiction to Set Aside Dismissal and Enforce Interim Settlement."<sup>27</sup> As provided in the Interim Settlement, the Court's Order effectuated a stay of the lawsuit. The Order provided that the "stay shall terminate and no longer be in effect upon the written request filed in Court by any Petitioner in either of the consolidated proceedings to set aside the dismissal and reinstate the proceedings."

As the Court of Appeal held in *City of Redding v. Shasta County Local Agency Formation Commission*, (1989) 209 Cal.App.3d 1169, the Legislature enacted section 21167.3 in order to avoid the kind of collateral attack on the validity of the FSEIR advanced here by the project opponents:

The evident intent of section 21167.3 is to expedite CEQA review where a lawsuit contesting CEQA documentation is pending by designating *one forum* for resolution of claims of unlawful documentation [*i.e.*, a negative declaration or EIR] and by requiring project review to proceed while the claims are resolved. *That forum is the court.*<sup>28</sup>

The Court of Appeal recognized the intent of the Legislature to preclude a collateral attack on the validity of CEQA documentation (whether it is a negative declaration or an EIR) in two forums. Having filed the lawsuit challenging the FSEIR, and having agreed to stay the litigation, the project opponents are now foreclosed from attacking the adequacy of the FSEIR before the Water Board.

Just as section 21167.3 barred the City of Redding from adjudicating the validity of the lead agency's negative declaration and from assuming the role of lead agency to prepare a subsequent or supplemental EIR, it also bars the Water Board from re-litigating the validity of the Final SEIR or assuming the lead agency role.<sup>29</sup>

Thus, in light of the Legislature's clear mandate in CEQA section 21167.3 and controlling case law, the Regional Board must assume the FSEIR complies with CEQA with regard to the Water Board's approval of the WDR.

We previously provided to the Water Board a copy of the Interim Settlement and the Stipulated Order regarding the Settlement Agreement.

<sup>&</sup>lt;sup>28</sup> City of Redding, supra, 209 Cal.App.3d at p. 1181, first emphasis in the original, second emphasis added.

See the discussion of CEQA lead agency requirements in the response to Question No. 3 below.

#### Phased Project Implementation is Common and Accepted CEQA Practice.

There is nothing unprecedented or unusual for a transportation agency to complete a CEQA analysis for a segment of a larger project while the precise location and design of subsequent segments has not yet been determined. The following are just a few of the many examples where agencies have analyzed a larger transportation project, and then decided to proceed with the construction of a phase or portion of the larger project before determining the alignment of future phases of the project.

Consider, for example, the California High-Speed Rail Project. The larger project is described as extending from San Francisco and Sacramento through Los Angeles and into San Diego. This project is being analyzed in a number of different environmental documents covering different segments of the project. Of particular interest here is the Merced to Fresno section. Along the Merced to Fresno section, there will be a triangular junction (also called a "wye") where the set of train guideways traveling east-west from San Francisco will branch off into two sets of train guideways, one set heading north to Modesto and the other heading south to Fresno. While the wye is to be located somewhere along the Merced to Fresno section of the project, the California High-Speed Rail Authority (Authority) certified an EIR/EIS for the Merced to Fresno section without determining its location.<sup>30</sup>

Even though the original project was proposed in segments, the wye issue was originally planned to be resolved within the Merced to Fresno section. But, once it realized that resolving the wye location would delay the remainder of the segment, the Authority determined it could properly postpone analysis of the wye to another segment's environmental document. The Authority deferred analysis of the wye and its location to a future environmental document related to a future separate project.<sup>31</sup>

Another example is provided by the Mid-City/Exposition Transit Corridor Light Rail Transit project (Expo line) in Los Angeles. The Los Angeles County Metropolitan Transportation Authority (Metro) undertook CEQA analysis for this project in two distinct segments. In its draft EIR/EIS, Metro considered a light rail transit system operating between downtown Los Angeles and Santa Monica. Because there was controversy regarding the selection of a project alternative west of Culver City, Metro elected to approve a light rail transit project extending from downtown Los Angeles to Culver City and to defer adoption of an alternative from Culver City to Santa Monica pending completion of additional CEQA studies. The Federal Transit Administration, in its Record of Decision issued in 2006, identified the Los

<sup>&</sup>lt;sup>30</sup> See Cal. High-Speed Rail Auth. *et al.*, Final California High-Speed Train Project Environmental Impact Report/Environmental Impact Statement and Final Section 4(f) Statement and Draft General Conformity Determination Merced to Fresno (April 2012) Section 2-23 ("This Merced to Fresno Section EIR/EIS does not analyze the...Wye.").

<sup>31</sup> *Id.* at pp. 2-23 – 2-24.

<sup>&</sup>lt;sup>32</sup> Los Angeles County Metropolitan Transportation Auth. *et al.*, Final Environmental Impact Statement/Environmental Impact Report for the Mid-City/Westside Transit Corridor Mid-City/Exposition LRT Project 2.3-4 (Sept. 2005).

March 16, 2015 Item No. 9 Juga poorting Document No. 4 Item No. 9 Supporting Document No. 4

Mr. Darren Bradford California Regional Water Quality Control Board, San Diego Region March 29, 2013 Page 13

Angeles to Culver City segment as "Phase 1" of the larger project.<sup>33</sup> After the approval of Phase 1, the lead agency, Metro, initiated the preparation of an environmental impact report evaluating alternatives for extending the light rail project from Culver City to Santa Monica.

These examples demonstrate that the process proposed by the F/ETCA is consistent with CEQA and general practices for constructing regional transportation projects.

2. WHAT FURTHER APPROVAL(S) DOES TCA INTEND TO MAKE PRIOR TO COMMENCING CONSTRUCTION OF THE TESORO EXTENSION 5.5 MILE TOLL ROAD? AT WHAT POINT IN THE PROCESS DOES TCA INTEND TO MAKE SUCH APPROVAL(S)? WILL PROJECT APPROVAL BE MADE BY THE TCA BOARD OF DIRECTORS OR CAN IT LEGALLY BE MADE BY THE PROJECT MANAGER OR OTHER EXECUTIVE STAFF?

#### A. Answer.

The F/ETCA Board will be required to make several additional discretionary approvals of the Tesoro Extension prior to commencing construction. The F/ETCA Board will be taking the following discretionary actions, among others, regarding the Tesoro Extension prior to commencing construction:

- Approval of conceptual design and engineering plans;
- Approval of preliminary design and engineering plans;
- Approval of final design and engineering plans;
- Approval of a financing plan and financing documents;
- Approval of construction contracts
- Issuance of notice to proceed with construction.

All of the above approvals will be made by the F/ETCA Board of Directors.

#### B. Discussion.

The process leading to the construction of the TCA projects starts with the regional transportation planning processes, including the Southern California Association of Governments Regional Transportation Plan and the Orange County Transportation Authority Master Plan of Arterial Highways. The regional transportation planning process, and the Tesoro Extension role and consistency in that process, is described in more detail in the answer to Water Board Question 4. F/ETCA implements projects that are on these regional transportation plans through a complex approval process that includes multiple steps. The general steps for that process are as follows:

<sup>&</sup>lt;sup>33</sup> Federal Transit Administration, Record of Decision Los Angeles Mid-City Westside Transit Corridor Mid-City/Exposition Corridor Light Rail Transit Project 23 (Feb. 2006).

- 1. Projects are first identified in regional transportation needs analysis studies. In the case of the SR 241, the County of Orange completed studies for regional transportation studies in southeastern Orange County in the 1970s.
- 2. Regional transportation projects are then evaluated for inclusion in the Orange County Master Plan of Arterial Highways and in the Southern California Regional Transportation Plan approved by the Southern California Association of Governments. In the case of SR 241, the County of Orange added SR 241 to the Master Plan of Arterial Highways in 1981 and the Southern California Association of Governments added SR 241 to the Regional Transportation Plan in 1989.
- 3. The F/ETCA Board considers on an annual basis what to include as part of its programmed Capital Improvement Plan.
- 4. The F/ETCA conducts CEQA analyses as the lead agency, and, if appropriate, NEPA environmental analyses with the appropriate federal lead agency. As described above, two EIRs have been previously certified by the F/ETCA Board concerning the extension of SR 241 south of Oso Parkway. The F/ETCA staff also approved the Addendum in pursuant to authority delegated by the F/ETCA Board These CEQA documents were in addition to the program level EIR certified by the County of Orange in 1981.
- 5. The F/ETCA Board approves engineering plans in sequential steps (conceptual, preliminary and final) and project costs are estimated.
- 6. The F/ETCA staff obtains necessary permits and other approvals to construct the project pursuant to authority delegated by the F/ETCA Board.
- 7. The F/ETCA Board approves financing plans and financing documents.
- 8. The F/ETCA Board approves construction contracts.
- 9. The F/ETCA Board acquires necessary right-of-way.
- 10. The F/ETCA Board authorizes commencement of construction, and construction is completed under the direction and supervision of the F/ETCA Board.
- 11. The F/ETCA Board transfers ownership of the project to the California Department of Transportation.
- 12. The project is opened to traffic.

Subsequent to the 2008 decision of the Secretary of Commerce regarding impacts of the SOCTIIP on coastal zone resources at the connection of SOCTIIP with

March 16, 2015 Item No. 9 Jusapporthig Document No. 4 Item No. 9 Supporting Document No. 4

Mr. Darren Bradford California Regional Water Quality Control Board, San Diego Region March 29, 2013 Page 15

Interstate-5, F/ETCA made a decision to pursue the Tesoro Extension as a modification of the SOCTIIP while deferring decisions regarding future extensions of SR 241 south of the Tesoro Extension. In October 2011, the F/ETCA Board authorized staff to develop conceptual engineering plans, complete environmental assessments and develop a financial strategy for the SR 241 extension from Oso Parkway to the vicinity of Ortega Highway. At that time, the Board also authorized F/ETCA staff to complete environmental analysis regarding the Tesoro Extension.<sup>34</sup>

On August 9, 2012, the F/ETCA Board authorized the TCA staff to obtain environmental clearances and permits from applicable resource agencies for the Tesoro Extension.<sup>35</sup> F/ETCA conducted an environmental analysis of the Tesoro Extension and determined that an Addendum to the SOCTIIP FSEIR was the appropriate CEQA document for the Tesoro Extension. This Addendum was prepared and approved by F/ETCA staff pursuant to the F/ETCA Boards authorizations described above.

3. WHAT ARE THE CONSEQUENCES FOR CEQA PURPOSES OF THE ADDENDUM PREPARED BY TCA IN FEBRUARY 2013 SINCE IT WAS PREPARED WITHOUT AN ASSOCIATED LEAD AGENCY PROJECT APPROVAL OR NOTICE OF DETERMINATION BEING FILED?

#### A. Answer.

The question is premised on incorrect assumptions regarding the applicable facts and the law. As provided in CEQA Guidelines section 15164(e), the F/ETCA prepared the Addendum to determine whether the modifications to the Preferred Project identified in the FSEIR as proposed by the F/ETCA and reflected in the Tesoro Extension would require the preparation of a subsequent or supplemental EIR. The F/ETCA prepared and approved the Addendum to be used by the F/ETCA Board and the Water Board, along with the 2006 SOCTIIP FSEIR, in the F/ETCA's discretionary approvals of the Tesoro Extension. CEQA does not require that a lead agency approve a project at the same time that the agency approves an addendum.

The findings and determinations of the F/ETCA in the Addendum are final and conclusive for the Water Board.<sup>36</sup> As discussed above, CEQA prohibits the Water Board from requiring the preparation of a subsequent or supplemental EIR where, as here, the modifications proposed by the Tesoro Extension do not have a significant new environmental effect or a substantially more severe significant effect.<sup>37</sup>

<sup>34</sup> Report No. 15, 2011F-033.

<sup>&</sup>lt;sup>35</sup> Report No. 14, 2012F-022.

<sup>&</sup>lt;sup>36</sup> Guidelines, § 15050, subd. (c).

<sup>&</sup>lt;sup>37</sup> See § 21166; Guidelines, §§ 15062, subd. (c), 15062.

#### B. Discussion.

1. F/ETCA Prepared the Addendum In Association with the F/ETCA's Evaluation of the Tesoro Project. Nothing in CEQA Requires the Lead Agency to Approve a Project at the Time That the Lead Agency Approves an Addendum.

The premise of the question is that the F/ETCA did not prepare the Addendum in association with the F/ETCA's evaluation to approve the Tesoro Extension. This premise is incorrect as a factual matter. As described, above, the F/ETCA Board will take a number of future discretionary approvals of the Tesoro Extension. The F/ETCA prepared the Addendum so that, prior to taking a discretionary approval, the F/ETCA could document whether the changes to the SOCTIIP proposed by the Tesoro Extension required the preparation of a subsequent or a supplemental EIR. Thus, the F/ETCA did in fact prepare the Addendum in association with contemplated discretionary approvals by the F/ETCA.

The premise of the question is also incorrect as a matter of law. Nothing in CEQA requires the lead agency to approve a project at the same time that the lead agency approves an addendum. Guidelines section 15164, subdivision (d), provides that the agency "shall consider the addendum . . . prior to making a decision on the project." The California courts have made it clear that it is appropriate for an agency to prepare an addendum before the agency determines whether changes to the project require the preparation of a subsequent or supplemental EIR. Thus, it is clear that a lead agency is not required to take an action approving a project when the lead agency approves an addendum.

2. The F/ETCA is the Lead Agency. The Water Board Is Not Authorized to be the Lead Agency for the Tesoro Extension.

Section 21067 defines the lead agency as "the public agency which has the principal responsibility for carrying out or approving a project which may have a significant effect on the environment." The Guidelines definition of lead agency adds that the lead agency will decide what type of document to prepare and "will cause the document to be prepared." The Guidelines also provide criteria for identifying the lead agency, stating that the public agency that will carry out a project shall be the lead agency. In *Planning and Conservation League v. Department of Water Resources* (2000) 83 Cal.App.4th 892, the court held that the appropriate lead agency is the one that has the principal responsibility to implement the project. The project at issue in the case was the amendment of the contracts between the California Department of Water Resources and the state water contractors governing the delivery of water from the State Water Project. In evaluating a challenge to one of the state water contractors

<sup>&</sup>lt;sup>38</sup> Guidelines, § 15164, subd. (d), emphasis added.

<sup>&</sup>lt;sup>39</sup> See *Bowman*, *supra*, 185 Cal.App.3d 1065; *Fund for Envt'l Defense, supra*, 204 Cal.App.3d 1538; *Melom, supra*, 183 Cal.App.4th 41; see also, 2 Kostka & Zischke, Practice Under the California Environmental Quality Act (Cont. Ed. Bar. 2012) § 19.42.

<sup>40</sup> Guidelines, § 15367.

<sup>41 83</sup> Cal App.4th at p. 906.

<sup>42</sup> *Id.* at pp. 900-903.

March 16, 2015 Item No. 9 Juga คือคีสิทิฐ์ Document No. 4 Item No. 9 Supporting Document No. 4

Mr. Darren Bradford California Regional Water Quality Control Board, San Diego Region March 29, 2013 Page 17

serving as the lead agency instead of the Department of Water Resources, the court highlighted the crucial role of the lead agency, stating "the lead agency plays a pivotal role in defining the scope of environmental review, lending its expertise in areas within its particular domain, and in ultimately recommending the most environmentally sound alternative." 43

Further, "so significant is the role of the lead agency that CEQA proscribes delegation.<sup>44</sup> Referencing the Department of Water Resources' "statutory responsibility to build, manage and operate" the State Water Project, the court found that the Department had the principal responsibility to implement the Monterey Agreement, and thus was the proper lead agency.<sup>45</sup>

F/ETCA is a joint powers authority formed pursuant to the Joint Exercise of Powers Act<sup>46</sup> and other provisions of state law<sup>47</sup> to plan, finance and construct a toll road system in Orange County. Thus, the F/ETCA is the agency with the authority and responsibility to carry out the SR 241 toll road in Orange County including the Tesoro Extension. The F/ETCA is the only agency that may act as lead agency for the Tesoro Extension under CEQA. Indeed, since its formation in 1986, the F/ETCA is the only agency to act as lead agency with regard to the SR 241. No other agency has the statutory responsibility to build, finance, manage and operate the toll road system in Orange County, therefore, no other agency may act as lead agency with regard to the SR 241.

F/ETCA complied with CEQA's procedural requirements for consulting with the Water Board as a responsible agency. F/ETCA sent the SOCTIIP FSEIR Notice of Preparation to the Water Board in 2001. A copy of the relevant documents is included in Attachment B. F/ETCA has taken various discretionary approvals of the extension of SR 241 since 1986. F/ETCA provided Information about the SOCTIIP and F/ETCA's status as Lead Agency to the Water Board through the Notice of Preparation, and the Water Board submitted a response to the Notice of Preparation. See Attachment C for the Water Board response to the Notice of Preparation.

#### 3. The Water Board is a Responsible Agency for the Tesoro Extension.

The Water Board is a responsible agency under CEQA because it has discretionary approval authority over the Waste Discharge Requirement Order. <sup>49</sup> As a responsible agency under CEQA, the Water Board's role is limited. It is "responsible for considering only the effects of those activities involved in a project which it is required by law to carry out or approve." Comments by responsible agencies "shall be limited to those project

<sup>43</sup> *Id.* at p. 904.

<sup>&</sup>lt;sup>44</sup> *Id.* at p. 907.

<sup>45</sup> *Id.* at pp. 906, 907.

<sup>46</sup> Gov. Code, § 6500 et seq.

<sup>&</sup>lt;sup>47</sup> Gov. Code § 66484.3.

<sup>&</sup>lt;sup>48</sup> Guidelines, §§ 15052, subd. (a)(3) and 15082.

<sup>&</sup>lt;sup>49</sup> Pub. Resources Code, § 21069; Guidelines, § 15381.

<sup>&</sup>lt;sup>50</sup> Pub. Resources Code, § 21002.1, subd. (d).

Supporting Document No. 4

Mr. Darren Bradford California Regional Water Quality Control Board, San Diego Region March 29, 2013 Page 18

activities which are within the agency's area of expertise or which are required to be . . . approved by the agency . . . . "51

CEQA and the CEQA Guidelines require the Regional Board to rely on the CEQA documentation approved by the F/ETCA. The determination of the lead agency of whether to prepare an EIR:

[S]hall be final and conclusive for all persons, including Responsible Agencies, unless:

- (1) The decision is successfully challenged as provided in Section 21167 of the Public Resources Code,
- (2) Circumstances or conditions changed as provided in Section 15162, or
- (3) A Responsible Agency becomes a Lead Agency under Section 15052. 52

None of those conditions are applicable here: the determination not to prepare a subsequent or supplemental EIR has not been successfully challenged in court, no circumstances or conditions have changed that require a subsequent or supplemental EIR (as documented in the Addendum), and the Water Board is not eligible to act as the lead agency for CEQA purposes.<sup>53</sup>

The Water Board is also not eligible to become the lead agency under Guidelines section 15052, which provides limited circumstances for a "shift" in the designation of lead agency. Each of those three circumstances are summarized below, along with an explanation as to why, here, such a shift in lead agency to the Water Board is not authorized under CEQA.

The first circumstance is where the lead agency did not prepare "any" environmental document for the project and the time for filing a CEQA lawsuit has expired. <sup>54</sup> This exception does not apply here since the TCA prepared two EIRs and an Addendum for the Tesoro Extension. As previously referenced, for the 2006 SOCTIIP Final SEIR, F/ETCA sent both a Notice of Preparation and the Draft SEIR to the Water Board for review. F/ETCA submitted the Addendum to the Water Board in February, 2013.

The second circumstance is where the lead agency prepared an environmental document, but *all* of the following conditions occur: (a) a subsequent EIR is required; (b) the lead agency has granted final approval for the project; and (c) the statute of limitations for filing a CEQA lawsuit has expired. <sup>55</sup> This exception does not apply here because the Addendum

<sup>&</sup>lt;sup>51</sup> Guidelines, § 15096, subd. (d); see also *id.*, § 15086, subd. (c) (same).

<sup>&</sup>lt;sup>52</sup> Guidelines, § 15050, subd. (c).

<sup>&</sup>lt;sup>53</sup> Guidelines, § 15052, subd. (a).

<sup>&</sup>lt;sup>54</sup> Guidelines, § 15052, subd. (a)(1).

<sup>&</sup>lt;sup>55</sup> Guidelines, § 15052, subd. (a)(2).

March 16, 2015
Item No. 9
Jugapporting Document No. 4
Item No. 9
Supporting Document No. 4

Mr. Darren Bradford California Regional Water Quality Control Board, San Diego Region March 29, 2013 Page 19

prepared for the Tesoro Extension documents that the Tesoro Extension will not result in a new significant impact, or more severe significant impacts, than were disclosed in the 2006 FSEIR. Thus, no subsequent EIR is required and CEQA prohibits the Water Board from requiring the preparation of a subsequent EIR.<sup>56</sup> As detailed above, the TCA has not issued a final approval of the Tesoro Extension.

The third circumstance is where the lead agency prepared inadequate environmental documents without consulting with the responsible agency by sending the responsible agency notice of the preparation of the EIR, and the time for filing a CEQA lawsuit against the lead agency has expired. F/ETCA sent the Notice of Preparation regarding the 2006 Draft SEIR to the Water Board. In addition, the time for filing challenges to the F/ETCA's approval of the Tesoro Extension has not expired. Therefore, this exception does not apply.

In conclusion, the Water Board cannot assume the role of lead agency since none of the conditions in CEQA Guidelines section 15052 have occurred. Furthermore, the Water Board does not have the authority to unilaterally assume lead agency status over the TCA's objection. <sup>56</sup>

## 4. EXPLAIN HOW THE TESORO EXTENSION 5.5 MILE TOLL ROAD CONSTRUCTION RELATES TO THE PROGRAM LAID OUT BY AB 32.

#### A. Answer.

The Tesoro Extension relates to the AB 32 program through consistency and compliance with plans adopted by the California Air Resources Board and the Southern California Association of Governments to implement AB 32 and related legislation governing greenhouse gas emissions.

#### B. Discussion.

#### 1. AB 32, SB 375 and SCAG's RTP/SCS.

AB 32, the Global Warming Solutions Act of 2006, established the objective of reducing greenhouse gas ("GHG") emissions in California to 1990 levels by 2020. AB 32 delegated to the California Air Resources Board ("CARB") the responsibility to develop regulations to achieve the GHG emission reduction objection. In the AB 32 Scoping Plan CARB adopted a set of control strategies for different industries and sectors to achieve the required GHG reduction. The AB 32 Scoping Plan identifies a 5 million metric ton reduction in GHG emissions reduction from regional transportation sources throughout the state. In addition, the AB 32 Scoping Plan identified other substantial GHG emissions reductions required to be achieved from California's motor vehicle emissions standards.

Pub. Resources Code, § 21166.

<sup>&</sup>lt;sup>57</sup> Guidelines, § 15052, subd. (a)(3).

<sup>&</sup>lt;sup>58</sup> Guidelines, § 15053, subd. (e).

<sup>&</sup>lt;sup>59</sup> Cal. Health & Safety Code, § 38550.

<sup>&</sup>lt;sup>60</sup> California Air Resources Board for the State of California, Climate Change Scoping Plan (2008), p. ES-5.

Subsequent to the enactment of SB 32, the Legislature adopted SB 375, the Sustainable Communities and Climate Protection Act of 2008, to establish detailed requirements for reducing regional transportation GHG emissions through the regional transportation planning process applicable to local, regional and state transportation project. CARB adopted regional GHG reduction targets for each Metropolitan Planning Organization ("MPO") in California (such as the Southern California Association of Governments – SCAG). Meeting the targets is to be demonstrated through the Sustainable Community Strategy (SCS) adopted by the MPO. The SCS is a GHG reduction plan that is coordinated with the Regional Transportation Plan prepared by the MPO and that is consistent with the regional housing needs that are also determined by the MPO.

The SCAG Region incorporated its SCS into the 2012-2035 RTP/SCS to insure consistency between the region's transportation plan and land use strategies to reduce GHG emissions from motor vehicles.

SB 375 allowed subregions within the SCAG Region to prepare their own Sustainable Community Strategies to and to be incorporated into the SCS adopted by the MPO.<sup>63</sup> The Orange County subregion, in which Tesoro Extension is located, prepared the Orange County SCS, based on OCTA's Long Range Transportation Plan 2035. The Orange County SCS included a package of 15 land use and transportation strategies that together reduce GHG emissions from motor vehicles to achieve Orange County's share of the SCAG GHG emission reduction targets.

SCAG's 2012-2035 RTP/SCS, which includes the Orange County SCS, not only met but exceeded the GHG reduction targets set by CARB pursuant to SB 375:

#### SCAG Region GHG Reduction Performance Per SB 375

Year	Target	Reduction Achieved
2020	8%	9%
2035	13%	16%

Source: SCAG 2012-2035 RTP/SCS, Adopting Resolution, April 2012.

The following discussion identifies specific locations within SCAG's regional RTP/SCS where the Tesoro Extension is assumed and modeled as part of the plan that reduces GHG emissions. These include the Tesoro Extension's role as part of the transportation network assumed and modeled in the RTP/SCS; a transportation project assumed in the development of the RTP/SCS regional growth forecast; and its consistency with RTP/SCS strategies for strategic highway system completion to reduce congestion and emissions.

The following discussion also identifies specific locations in the Orange County SCS, adopted as part of the regional RTP/SCS, that further describe the Tesoro Extension's

<sup>63</sup> Gov. Code, § 65080, subd. (b)(2)(B).

<sup>&</sup>lt;sup>61</sup> Gov. Code, § 65080.

Regional Council of the Southern California Association of Governments, 2012-2035 Regional Transportation Plan/Sustainable Communities Strategy (2012).

March 16, 2015 Item No. 9 Jusepsoathis Document No. 4 Item No. 9 Supporting Document No. 4

Mr. Darren Bradford California Regional Water Quality Control Board, San Diego Region March 29, 2013 Page 21

role in, and consistency with, the GHG emission reduction strategy for the Orange County subregion.

## 2. SCAG's RTP/SCS Transportation Modeling Assumptions for Tesoro Extension.

1

SCAG's 2012-2035 RTP/SCS, adopted in April 2012, includes the Tesoro Extension in its transportation network designed to reduce regional GHG emissions. The Tesoro Extension is included in project listing ORA052 from the 2013 Federal Transportation Improvement Program. SCAG has stated explicitly that the Tesoro Extension is included in ORA052. The Tesoro Extension has been part of ORA052 since I991 when it was added to the SCAG RTP. ORA052 is also included in the RTP/SCS Project List appendix of modeled project on page 65.<sup>64</sup>

See Regional Council of the Southern California Association of Governments, 2012-2035 Regional Transportation Plan/Sustainable Communities Strategy (2012), p. 65 <a href="http://rtpscs.scag.ca.gov/Documents/2012/final/f2012RTPSCS.pdf">http://rtpscs.scag.ca.gov/Documents/2012/final/f2012RTPSCS.pdf</a> (as of Mar. 29, 2013).

March 16, 2015 Item No. 9 Just of Porting Document No. 4 Item No. 9 Supporting Document No. 4

Mr. Darren Bradford California Regional Water Quality Control Board, San Diego Region March 29, 2013 Page 22



#### Project Sheet

## 2013 FTIP (FY 2012/2013 - FY 2017/2018) County Approved Cost in Thousands

	DRALGE	County: Orango		68 ENDAV: 8		Armerideteral	
MARKER	TCA						
System	9	Perceta	241			OFC Options	1/15/2013 1:21 PM
Mary A. R. Augusti	Ot	Carayeri Car	TCAT			379	Ban
bro HM	15 9	Au Hayri	SCAB			SCIALI Unitate	
Physic	Engineering/Plans,	Specifications and Es	Armates (PS&E)			Tra	
Program Code	CAN67 NEVY	VOH ON) YAVINDH	LANESI: NRS			ENT FOREI	ORADS2
Schoolson Dates	Stastona	Erstong	Como	etere Care		CTIPS ID	20930003057
PAFE		,	8/15/2	030		1A seed No	
probe at the			Carks	mer Category		Free Circ Type	FEIR
POW			TCM			Emy Doc Date	2/1/2006
conc			Outres	a Praject State		Year Amod	0
7.0				y Approved (as		(23:40 AM)	
Change Reason:	MINOR CHG			, -,			
Project Describing						Private Total Cost	1,415,992
		MF EA DIR BY 2013	AND LADDITIO	DNAL INF EA	DIR. PLS CLIM	ING & AUX LANES AS	
SCAOTCA HOU							
Kind Toda		Frank Year	E2463	NOW	EOH	Fund Cala-	
		2013/2014			7,119	7,110	
OF MOLERAFE TO A	LAE				2 119	7 110	
		2006/2006	5,000			5.000	
		2006/2007	20.000	35,000		55,000	
		2007/2006	10,060		90 900	90,000	
		2008/2009			100,000	100,000	
					8 000	8.000	
		2009/2010					
		2009/2010	6,443		• • • • • • • • • • • • • • • • • • • •	8,443	
			6,443 6,272	1,780			
		2010/2011		1.780 25.513	220,000	8,443	
		2010/2011 2011/2012	6.272			8,443 8,052	
		2010/2011 2011/2012 2012/2013	6.272 6.677		220,000	8,443 8,052 252,190	
		2010/2011 2011/2012 2012/2013 2013/2014	6.272 6.677		220,000 242,775	8,443 8,052 252,190 270,081	
		2010/2011 2011/2012 2012/2013 2013/2014 2014/2015	6.272 6.677		220,000 249,775 249,775	8,443 8,052 252,190 270,081 249,775	
		2010/2011 2011/2012 2012/2013 2012/2014 2014/2015 2015/2016	6.272 6.677		220,000 249,775 249,775 249,776	8,443 8,052 252,190 270,081 249,775 249,775	
		2010/2011 2011/2012 2012/2013 2013/2014 2014/2015 2015/2010 2017/2018	6.272 6.677		220,000 249,775 249,775 249,776 38,519	8,443 8,052 252,190 270,081 249,775 249,775 38,519	
P382AT& 155/25		2010/2011 2011/2012 2012/2013 2013/2014 2014/2015 2015/2016 2017/2018 2018/2019	6.272 6.677		220,000 249,775 249,775 249,775 38,519 38,519	8,443 8 052 252,190 270,081 249,775 249,775 38,519 38,519	

March 16, 2015 Item No. 9 Juga 1904 Mg Document No. 4 Item No. 9 Supporting Document No. 4

Mr. Darren Bradford California Regional Water Quality Control Board, San Diego Region March 29, 2013 Page 23

#### 3. SCAG's RTP/SCS Growth Assumptions Reflect Tesoro Extension.

The RTP/SCS regional growth forecast is based on the RTP/SCS transportation modeling network for Orange County, which includes the Tesoro Extension. The 2012 RTP/SCS regional growth forecast assumes population and employment growth served by the proposed Tesoro Extension, including Rancho Mission Viejo's Ranch Plan development of 14,000 housing units and 5 million square feet of commercial development.

The Orange County Projection 2010-Modified is Orange County's portion of the regional growth forecast. OCP-2010 Modified was developed by the Center for Demographic Research at Cal State University, Fullerton, in collaboration with the Orange County Council of Governments (OCCOG). SCAG adopted OCP-2010 Modified into the regional growth forecast. Both the SCAG regional growth forecast and OCP-2010 Modified assume construction of the Tesoro Extension.

By 2035, SCAG's Regional Growth Forecast/OCP-2010 Modified assumes that South Orange County population will grow by 27 percent and employment growth is estimated at 32 percent. A large portion of the growth is approved for the Ranch Plan area, parts of which are adjacent to the north and south ends of the Tesoro Extension. Growth in other parts of South Orange County represents the build-out of the remaining areas in accordance with adopted plans, consistent with the SCAG Sustainable Communities Strategy. The future growth pattern adjacent to the Tesoro Extension is depicted on Page 147 of the RTP/SCS in Exhibit 4.17.<sup>65</sup>

The table below presents the specific growth assumptions for the South Orange County area SCAG's regional growth forecast that contains OCP-2010 Modified.

See Regional Council of the Southern California Association of Governments, 2012-2035 Regional Transportation Plan/Sustainable Communities Strategy (2012), exh. 4.17 <a href="http://rtpscs.scag.ca.gov/Documents/2012/final/f2012RTPSCS.pdf">http://rtpscs.scag.ca.gov/Documents/2012/final/f2012RTPSCS.pdf</a> (as of Mar. 29, 2013).

# Existing and 2035 Demographic Data Project Contained in SCAG Regional Projections and OCP-2010 Modified

Jurisdiction/	OCP	OCP-2010		
Category	2010	2035	Growth	
City of San Juan Cap				
Housing	11,945	12,874	8%	
Population	34,649	37,838	9%	
Employment	13,787	15,833	15%	
City of Mission Viejo		,		
Housing	34,196	34,846	2%	
Population	93,390	97,039	4%	
Employment	37,310	38,813	4%	
City of San Clemente				
Housing	25,987	27,243	5%	
Population	63,620	68,297	7%	
Employment	22,569	26,592	18%	
Ladera (Unincorpora	ted)	1 1 1 1 1 1 1 1 1 1 1 1 1 1 1 1 1 1 1 1		
Housing	8,475	9,338	10%	
Population	25,777	29,197	13%	
Employment	3,926	4,134	5%	
Ranch Plan (Unincor	porated)			
Housing	0	14,000		
Population	0	44,355	**************************************	
Employment	0	16,748		
Total for Subarea				
Housing	80,603	98,301	22%	
Population	217,436	276,726	27%	
Employment	77,592	102,120	32%	

#### 4. SCAG's RTP/SCS Strategies Incorporate the Tesoro Extension.

The 2012 RTP/SCS includes transportation and land use strategies to reduce air emissions, including GHG emissions. These programs are designed to reduce congestion, increase access to public transportation, reduce and shorten trips, and enhance coordination between land use and transportation decisions. Specifically, the RTP/SCS includes the Tesoro extension in the following strategies:

1. <u>System Completion/Highways and Arterials</u>. Page 42 of the RTP/SCS calls for projects needed to complete the highway and arterial system necessary for access to jobs, education, healthcare and recreation:

"Highways and Local Arterials. The expansion of highways and local arterials has slowed down over the last decade. This has occurred in part due to increasing costs and environmental concerns. However, there are still critical gaps and congestion chokepoints in the network that hinder access to certain parts of the region. Locally developed county transportation plans have identified projects to close these gaps, eliminate congestion chokepoints and complete the system. They are included in the RTP/SCS."

SR 241 Improvements, which include the Tesoro Extension, are included in Table 2.2, Major Highway Completion Projects that were analyzed in the RTP/SCS modeling and regional criteria pollutant and greenhouse gas emissions analysis at <a href="http://rtpscs.scag.ca.gov/Documents/2012/final/f2012RTPSCS.pdf">http://rtpscs.scag.ca.gov/Documents/2012/final/f2012RTPSCS.pdf</a>, page 42.

The Tesoro Extension is also depicted on Exhibit 2.1 as a toll project assumed in the transportation and greenhouse gas emission modeling for the TP/SCS: <a href="http://rtpscs.scag.ca.gov/Documents/2012/final/f2012RTPSCS.pdf">http://rtpscs.scag.ca.gov/Documents/2012/final/f2012RTPSCS.pdf</a>, page 45.

2. <u>Priced Transportation System.</u> The Orange County toll roads pioneered the concept of priced transportation in the SCAG region. The Tesoro Extension is a priced facility that will implement the Orange County toll system, and provide interoperability with new priced HOT lanes and Express Lanes in the region as envisioned in the RTP/SCS as a means of cutting congestion and attendant emissions, as the following two citations illustrate:

Transportation investments that support the integrated RTP/SCS that achieves SB 375 GHG reduction targets include "Toll Facilities -- closure of critical gaps in the highway network to provide access to all parts of the region."

http://rtpscs.scag.ca.gov/Documents/2012/final/f2012RTPSCS.pdf, page 6.

"[R]ecent planning efforts have focused on enhanced system management, including integration of pricing to better utilize existing capacity and to offer users greater travel time reliability and choices. Express/HOT lanes that are appropriately priced

March 16, 2015 Item No. 9 Juse คริงศ์เท่ง Document No. 4 Item No. 9 Supporting Document No. 4

Mr. Darren Bradford California Regional Water Quality Control Board, San Diego Region March 29, 2013 Page 26

can outperform non-priced lanes in terms of throughput, especially during congested periods. Moreover, revenue generated from priced lanes can be used to deliver the needed capacity provided by the Express/HOT lanes sooner and to support complementary transit investments."

http://rtpscs.scag.ca.gov/Documents/2012/final/f2012RTPSCS.pdf, page 56.

3. <u>Increased Transit Access</u>. The median of the Tesoro Extension is reserved for future transit use (such as dedicated bus lanes or for rail). Further, the Tesoro Extension will be available for express bus routes as of the opening date. In this regard, the Tesoro Extension supports the RTP/SCS transportation strategies related to increased transit access as a means of reducing GHG emissions:

"Expand the use of transit modes in our subregions such as BRT, rail, limited-stop service, and point –to-point express services utilizing the HOV and HOT lane networks [i.e., congestion-managed, priced transportation facilities such as the Tesoro Extension]."

http://rtpscs.scag.ca.gov/Documents/2012/final/f2012RTPSCS.pdf, page 154.

"Encourage transit providers to increase frequency and span of service in TOD/HQTA and along targeted corridors where costeffective and where there is latent demand for transit usage."

http://rtpscs.scag.ca.gov/Documents/2012/final/f2012RTPSCS.pdf, page 154.

4. Regional Open Space. Tesoro Extension supports the RTP/SCS strategy of setting aside regional open space to reduce GHG emissions. The regional open space strategy is designed to keep the region more compact and more efficiently served by the transportation system, thus reducing trips, VMT and congestion. The strategy also provides open space GHG sequestration. The Tesoro Extension, as part of Orange County's toll road system, contributes to permanent open space dedication mitigation measures already in place in South Orange County. A total of 2,200 acres of open space have been permanently protected as toll road mitigation.<sup>66</sup>

See Regional Council of the Southern California Association of Governments, 2012-2035 Regional Transportation Plan/Sustainable Communities Strategy (2012), p. 153 <a href="http://rtpscs.scag.ca.gov/Documents/2012/final/f2012RTPSCS.pdf">http://rtpscs.scag.ca.gov/Documents/2012/final/f2012RTPSCS.pdf</a> (as of Mar. 29, 2013); Regional Council of the Southern Association of Governments, 2012-2034 Regional Transportation Plan/Sustainable Communities Strategy, Subregional Sustainable Communities Strategies Appendix, Orange County Subregional SCS, pp. 247-249 <a href="http://rtpscs.scag.ca.gov/Documents/2012/final/SR/2012fRTP\_SubregionalSustainableCommunitiesStrategies.pdf">http://rtpscs.scag.ca.gov/Documents/2012/final/SR/2012fRTP\_SubregionalSustainableCommunitiesStrategies.pdf</a> (as of Mar. 29, 2013.)

#### 5. Tesoro Extension in the Orange County SCS.

The Tesoro Extension is part of the SCS transportation network and land use strategy to reduce GHG emissions at the local level, as well as at the regional level. SB 375 allowed subregions within the SCAG region to prepared their own SCS plans and strategies for reducing GHG emissions. The Orange County Transportation Authority (OCTA) and Orange County Council of Governments (OCCOG), acting on behalf of the Orange County subregion, prepared a detailed Orange County SCS. The Orange County SCS was adopted as part of the regional RTP/SCS, and is included in its entirety as an appendix to the RTP/SCS.

#### 6. Consistency with Orange County SCS Strategies.

The Tesoro Extension is consistent with, and included in, all applicable Orange County SCS strategies:

"Increase regional accessibility in order to reduce vehicle miles traveled."

The Tesoro Extension increases accessibility to and from South Orange County, and results in reduced vehicle miles traveled, as documented in the traffic study.

"Support natural land restoration and conservation and/or protection offering significant carbon mitigation potential via both sequestration and avoidance of increased emissions due to land conversion."

The Tesoro Extension, as part of the Orange County toll road system, has already contributed to dedication of 2,200 acres of open space as toll road mitigation that provides carbon sequestration benefits and prevents land conversion in strategic areas. The TCA also contributed substantial funds to endow the management of the 38,000 acre wildlife habitat reserve established pursuant to the Orange County Central-Coastal Natural Community Conservation Plan and Habitat Conservation Plan approved by the U.S. Fish and Wildlife Service and the California Department of Fish and Wildlife. The Orange County SCS further details TCA's open space program on page 252, and key open space project are described on page 278. TCA open space mitigation areas are mapped in Figure 62, page 289.

"Eliminate bottlenecks and reduce delay on freeways, toll roads and arterials."

The Tesoro Extension is a tolled facility that will be priced to achieve free-flow conditions that avoid GHG emissions that spike up due to congestion and idling.

"Continue existing, and explore expansion of, highway pricing strategies."

As a priced highway facility, the Tesoro Extension directly supports this SCS strategy. The Orange County SCS discussion on page 252 identifies SR 241 Improvements, which include the Tesoro Extension, as an example of this strategy. Further, Figure 45 (page

March 16, 2015 Item No. 9 Ju**se ps**o**মিনি** Document No. 4 Item No. 9 Supporting Document No. 4

Mr. Darren Bradford California Regional Water Quality Control Board, San Diego Region March 29, 2013 Page 28

253) shows the Tesoro Extension as part of committed toll improvements along the SR 241 corridor. The discussion on page 263 clarifies that completion of SR 241, which includes the Tesoro Extension, is included in the SCS:

"Planned future toll projects in Orange County include the Foothill Transportation Corridor South project [which includes the Tesoro Extension]...When completed, the southern portion for State Route 241 would enhance the network by adding 105 new tolled lane-miles . . .

"Further, TCA is planning to convert its operations to all-electronic tolling, eliminating any potential congestion at toll booths due to cash transactions. This streamlining program will result in further GHG emission reduction associated with congestion."

"Improve transit modes through enhanced service frequency, convenience, and choices."

The median of the Tesoro Extension is reserved for future transit uses. In addition, the Extension can accommodate express bus service. On page 260, the Orange County SCS specifically calls for exploration of additional express bus routes for inter-county and intra-county service. On page 263, the Orange County SCS states:

"In addition, TCA's public toll roads can accommodate and facilitate additional future intra-county and inter-county express bus service. The Toll Roads access major future employment growth concentrations in Irvine, Anaheim, Orange and south Orange County, where express bus service may be viable."

"Implement near term (Transportation Improvement Program and Measure M2 Early Capital Action Plan) and long-term (LRTP 2035 Preferred Plan) transportation improvements to provide mobility choices and sustainable transportation options."

The Tesoro Extension is included as Project Number ORA052 in OCTA's Transportation Improvement Program. The project listing is the same as included under section B, above.

SCAG RTP/SCS Appendix, Orange County SCS, Page 210, Sustainability Strategies. <a href="http://rtpscs.scag.ca.gov/Documents/2012/final/SR/2012fRTP">http://rtpscs.scag.ca.gov/Documents/2012/final/SR/2012fRTP</a> SubregionalSustainableCommunitiesStrategies.pdf

March 16, 2015 Item No. 9 Jusepporting Document No. 4 Item No. 9 Supporting Document No. 4

Mr. Darren Bradford California Regional Water Quality Control Board, San Diego Region March 29, 2013 Page 29

In addition, the Tesoro Extension is depicted on Figure 24, page 230, which shows significant housing growth to achieve regional housing needs immediately adjacent to the Extension by 2035. Figures 32 and 33 (pages 235 and 236) chart robust job growth in areas served by the Tesoro Extension by 2020 and 2035.

Very truly yours,

Robert D. Thornton of Nossaman LLP

### RDT/Imb

cc: Catherine George Hagan, San Diego Water Board David Gibson, San Diego Water Board Kelly Dorsey, San Diego Water Board Valarie McFall, TCA

March 16, 2015
Item No. 9
Jusepporting Document No. 4
Item No. 9
Supporting Document No. 4

# **ATTACHMENT A**



March 16, 2015 Item No. 9 Juga porting Document No. 4 Item No. 9 Supporting Document No. 4

# **ATTACHMENT B**

Son Jouque Maricy

Cocura ing Toel contenscing 391 Cocurany



Foom#/Edition Could's Apailos

Chairnian, Sutor, Wilthiaw Mission Virtja

TRANSPORTATION CORRIDOR AGENCIES

Date: June 7, 2001

To: Interested Parties

Subject: Notice of Preparation of a Draft Subsequent Environmental Impact Report

The Foothill/Eastern Transportation Corridor Agency (TCA) is preparing a Subsequent Environmental Impact Report for proposed transportation improvements in southern Orange County and northern San Diego County. The proposed transportation improvements being reviewed are three toll read corridor extensions, arterial roadway improvements and widening of the Interstate 5. These transportation improvements and the potential impacts are described in more detail in the attached Notice of Preparation (NOP).

The NOP is being sent to you based on your interest in the project or proximity to potentially impacted project areas. The NOP is required under the California Environmental Quality Act (CEQA) and provides a description of the proposed project, the probable environmental effects of the project and where written comments on the project can be sent. This NOP is also being sent to federal, state and local agencies and cities for their review and comment.

We welcome any input you may have regarding the project and the various environmental resource areas that may be affected. In accordance with CEQA, comments will need to be submitted to the TCA within 30 days of receipt of this NOP.

Sincerely,

Macie Cleary-Milan

Deputy Director, Environmental and Planning

WOILER D. KRAURENT L'AMPRIMEURING UNICH

March 16, 2015 Item No. 9 Juga คู่ คือ สิโทใช้ Document No. 4 Item No. 9 Supporting Document No. 4

# VERIFICATION (C.C.P. 446 AND 2015.5)

STA	ATE OF CALIFORNIA, COUNTY OF ORANGE I have read the foregoing
intigg og til edgage	and know its
	contents. CHECK APPLICABLE PARAGRAPHS
re-referen	I am a party to this action. The matters stated in the foregoing document are true of my own knowledge, except as to those matters which are stated on information and belief, and as to those matters, I believe them to be true.  I am an officer a partner of of
	a party to this action, and am authorized to make this verification for and on its behalf, and I make this verification for that
	reason. I am informed and believe and on that ground allege that the matters stated in the foregoing document are true. The matters stated in the foregoing document are true of my own knowledge, except as to those matters which are stated on information and belief, and as to those matters, I believe them to be true.  I am one of the attorneys for
	party to this action. Such party is absent from the county of aforesaid where such attorneys have their offices, and I make this verification for and on behalf of that party for that reason. I am informed and believe and on that ground allege that the matters stated in the foregoing document are true.
yaasi e miigigaan	Executed on (date), at, California.
	I declare under penalty of perjury under the laws of the State of California that the foregoing is true and correct.
	Type or Print Name Signature
	PROOF OF SERVICE
STA	ATE OF CALIFORNIA, COUNTY OF ORANGE  Lam employed in the County of Orange
	On (date) 6/7/01 ,**  served the foregoing document described as Notice of Preparation
	on prop. owners, interested parties, etc. in this action by placing the true copies thereof enclosed in sealed envelopes addressed as stated on the attached mailing list: by placing the original a true copy thereof enclosed in sealed envelopes addressed as follows:
K.	BY MAIL
	*I deposited such envelope in the mail at **I take 50.00 ** A0.00 ** California.  The envelope was mailed with postage thereon fully prepaid.  As follows: I am "readily familiar" with the firm's practice of collection and processing correspondence for mailing.  Under that practice, it would be deposited with the U.S. Postal Service on that same day, with postage thereon fully
elektron system e	prepaid at, California in the ordinary course of business. I am aware that on motion of the party served, service is presumed invalid if postal cancellation date or postage meter date is more than one day after date of deposit for mailing in affidavit.
nigo amo in in	Executed on (date) 6/7/01 , at declare under penalty of perjury under the laws of the State of California that the above is true and correct.
	Type or Print Name  Josie Pimentel  Signature
(BY	MAIL, SIGNATURE MUST BE OF PERSON DEPOSITING ENVELOPE IN MAIL SLOT, BOX OR BAG) R PERSONAL SERVICE, SIGNATURE MUST BE THAT OF MESSENGER)
	(R1/98) OC-967

March 16, 2015 Item No. 9

Jusepporting Document No. 4 Item No. 9 Supporting Document No. 4

-3.2.N.D.2.Fr. COMPLICATION	Ethorn where is about supplied and	4 05 - 1865 - 1816
■ Complete Items 1, 2, and 3	Aso complete A. Received by (Please Print Cle	erly) B. Date of Delivery
item 4 if Restricted Delivery  Print your name and address		2 6-15-21
so-that-we-can-return-the-ci		
Attach this card to the back		☐ Agent ☐ Addressee
or on the front if space per	D. Is delivery address different fro	
Article Addressed to:	If YES, enter delivery address	below: No
		the second secon
7000 1670 0011 127	9585	
Richard Baker California Dept. o	conservation	
5815 Corporate Ave	Ste 200	
Cypress, CA 90630-	747 □XCertified Mail □ Expres	ss Mail
		n Recaipt for Merchandise
	Insured Mail C.O.D  4. Restricted Delivery? (Extra Fe	
O Article Number (Complete		e) 🔲 Yes
Article Number (Copy from serv	e label)	
PS Form 3811, July 1999	Damastic Return Receipt	102595-00-M-0952
		102000-00 ## 0002
1		
SENDER: COMPLETE THIS	ECTION COMPLETE THIS SECTION ON	DELIVERY
■ Complete Items 1, 2, and 3.		erty) B_Date of Delivery
item 4 if Restricted Dallvery Print your name and addres	desired.	(0/15)
so that we can return the ca		
Attach this card to the back or on the front if space per		Agent Addressee
	D. Is delivery address different fro	
1. Article Addressed to:	If YES, enter delivery address	below: No No
7000 1570 0011 1070	D750	
7000 1570 0011 1279 San Diego Regional	vater Quality Control Board	
9771 Clairemont Mes	Blvd [	· · · · · · · · · · · · · · · · · · ·
San Diego, CA 92124	3. Service Type	
	☐ Certified Mail ☐ Expres	
	☐ Registered ☐ Return ☐ Insured Mail ☐ C.O.D	n Receipt for Merchandise
	4. Restricted Delivery? (Extra Fe	99) 🔲 Yas
2. Article Number (Copy from serv	e (abel)	
1		
PS Form 3811, July 1999	Domestic Return Receipt	102595-00-M-0952
ž.		1
}		+1
SENDER: COMPLETE THIS	ECTION COMPLETE THIS SECTION ON	DELIVERY
AND THE STATE OF T	THE REPORT OF THE PARTY OF THE	
Complete items 1, 2, and 3.		ariy) B. Date of Delivery
■ Print your name and address	on the reverse	
so that we can return the ca  ———————————————————————————————————	to you.	☐ Agent
or on the front if space penn	s.	A CA Addressee
1. Article Addressed to:	D. Is delivery address officery for If YES, enter delivery agdress	
	8	
7000 1670 0011 128		5 ) [ ]
Mr. John Sibley Director	500	139
County of Orange,	ublic Facilities & Resources	H
PO Box 4048 Santa Ana, CA 9270	3. Service Type  3. Service Type  ☐ Certifled Mail ☐ Expres	es Mail
CONTRACTOR SELV		Receipt for Merchandise
	☐ Insured Mail ☐ C.O.D.	
	4. Restricted Delivery? (Extra Fee	e) 🗀 Yes
2. Article Number (Copy from service)	Jabel)	
PS Form 3811, July 1999	Domestic Return Receipt	102595-00-M-0952
		ſ

March 16, 2015 Item No. 9 Jusepho ຂ້າກ່ຽງDocument No. 4 Item No. 9 Supporting Document No. 4

# **ATTACHMENT C**

# California Regional Water Quality Control Board Orting Document No. 4

San Diego Region

Internet Address: http://www.swrcb.ca.gov/~rwqcb9/ 9771 Clairemont Mesa Boulevard, Suite A, San Diego, California 92124-1324 Phone (858) 467-2952 • FAX (858) 571-6972

June 14, 2001

Foothill-Eastern Transportation Corridor Agencies 125 Pacifica, Suite 100 Irvine, CA 92618-3304 Page 1 g 6

ATTN: Macie Cleary-Milan

Subject: South Orange County Transportation Infrastructure Improvement Project

Dear Ms. Cleary-Milan,

We have received the subject documents and offer the following comments. We are also providing some additional information regarding the possible regulatory requirements for the subject project since this information has not been selected to be project-specific. Some of the information might not apply to this project.

We would like to see the following questions/concerns addressed in your Environmental Impact Report regarding the subject project:

- a) Would the proposed project create a potentially significant adverse environmental impact to drainage patterns or the rate, or quantity of surface water and runoff?
- b) Would the proposed project result in discharges into surface waters during or following construction, or in any way lead to a significant alteration of surface water quality including, but not limited to temperature, dissolved oxygen, turbidity or other typical urban storm water pollutants (e.g., metals, pathogens, synthetics, organics, sediment, nutrients, oxygen demanding substances.)?
- c) Would the proposed project have a potentially significant adverse impact to groundwater flow though the atteration of pressure head (water table level) within the aquifer or though the interception of groundwater flow via cuts or excavation?
- d) Would the proposed project result in the loss or degradation of any beneficial uses that have been designated for the water bodies that will be directly or indirectly affected by the project?
- e) What mitigation measures are being proposed to eliminate or compensate for the adverse effects identified in (a) through (d) above?

March 16, 2015
Item No. 9
Justeptsonzionts Document No. 4
Item No. 9
Supporting Document No. 4

Paszgl

## **Permits**

There are six potential permits or approvals that might be needed from the Regional Quality Control Board during the life of a project. Additional information on these permits is provided to assist you in determining the permits that may be required for the proposed project; as well as to encourage project design modifications that may assist in obtaining all needed permits from the RWQCB or SWRCB.

During the construction and development phases of a project, the project could be subject to any one or more of four types of RWQCB permits or approvals. These include; (1) the Statewide National Pollutant Discharge Elimination System (NPDES) General Construction Activity Storm Water Permit, (2) the Clean Water Act 401 water quality Certification, (3) General Dewatering Permit, and (4) Dredging Permit. Upon completion of construction, and throughout the project's operational life, the project may be also subject to one or both of the following two types of RWQCB permits: (1) NPDES permit for any point source discharge of wastes to surface waters; and (2) State Waste Discharge Requirements (WDRs) for any waste discharge to land. Examples of discharges to land requiring WDRs include landfills, reclaimed water discharges from sewage treatment plants for irrigation purposes, sand and gravel operations, and animal confinement facilities.

Water quality degradation is regulated by the Federal National Pollutant Discharge Elimination System (NPDES) Program, established by the Clean Water Act, which controls and reduces pollutants to water bodies from point and non-point discharges. In California, the program is administered by the California Regional Water Quality Control Boards. The Regional Board issues NPDES permits for discharges to water bodies in the San Diego area, including Municipal (area- or county-wide) Storm Water Discharge Permits.

#### Construction SWPPP

Projects disturbing more than five acres of land during construction must be covered under the State NPDES General Permit for Discharges of Storm Water Associated with Construction Activity. This can be accomplished by filing a Notice of Intent (NOI). The project sponsor must propose and implement control measures that are consistent with this State Construction Storm Water General Permit, and with recommendations and policies of the local agency and the RWQCB.

Industrial SWPPP



Supporting Document No. 4

Pag 3016

Projects that include facilities with discharges of Storm Water Associated with Industrial Activity must be covered under the State NPDES General Permit for Discharges of Storm Water Associated with Industrial Activity. This may be accomplished by filling a Notice of Intent. The project sponsor must propose control measures that are consistent with this, and with recommendations and policies of the local agency and the RWQCB. In a few cases, the project sponsor may apply for (or the RWQCB may require) issuance of an individual (industry- or facility-specific) permit.

# Municipal SWPPP

The RWQCB's San Diego Urban Runoff Municipal Permit requires San Diego area municipalities to develop and implement Storm Water Management Plans (SWMPs) The SWMPs must include a program for implementing new development and construction site storm water quality controls. The objective of this component is to ensure that appropriate measures to control pollutants from new development are: considered during the planning phase, before construction begins; implemented during the construction phase; and maintained after construction, throughout the life of the project.

### Water Quality Certification

The RWQCB must certify that any permit issued by the U.S. Army Corps of Engineers pursuant to Section 404 of the Clean Water Act (covering, dredging, or filling of wetlands) complies with state water quality standards. Section 401 Water Quality Certification, or waiver, is necessary for all 404 Nationwide Permits, reporting and non-reporting, as well as individual permits.

Wetlands enhance water quality through such natural functions as flood and erosion control, stream bank stabilization, and filtration and purification of contaminants. Wetlands also provide critical habitats for hundreds of species of fish, birds, and other wildlife; offer open space; and provide many recreational opportunities. Adverse Water quality impacts can occur in wetlands from construction of structures in waterways, dredging, filling, and, otherwise altering the drainage to wetlands.

All projects must be evaluated for the presence of jurisdictional wetlands. Destruction or impact to wetlands should be avoided. Water quality certification may be denied based on significant adverse impacts to "Waters of the State." The goals of the California Wetlands Conservation Policy, include ensuring "no overall net loss and achieving a long-term net gain in the quantity, quality, and permanence of wetlands acreage and values." In the event wetland loss is unavoidable, mitigation will be preferably in-kind and on-site, with no net destruction of habitat value. Mitigation will preferably be completed prior to, or at least simultaneous to, the filling or other loss of existing wetlands.

Successful mitigation projects are complex tasks and difficult to achieve. This issue will be strongly considered during agency review of any proposed wetland fill. Wetland features or ponds created as mitigation for the loss of existing "jurisdictional wetlands" or "waters of the United States" cannot be used as storm water treatment controls.

CEQA requires monitoring of all mitigation efforts as a condition of project approval. Although monitoring programs are not required to be included in environmental documents, it is helpful to know what sort of mitigation monitoring the applicant intends to implement, and who will be accountable for seeing that any proposed mitigation's are successfully executed.



Item No. 9
Supporting Document No. 4

Pag 4glo

# Project/ Site Planning

Evidence of filing for a NOI and development of a SWPPP should be a condition of development plan approval by all municipalities. Implementation of the SWPPP should be enforced during construction via appropriate options such as citations, stop work orders, or withholding occupancy permits. Impacts identified should be avoided and minimized by developing and implementing the following.

The project should minimize impacts from project development by incorporating appropriate site planning concepts. This should be accomplished by designing and proposing site planning options as early in the project planning phases as possible. Appropriate site planning concepts to include, but are not limited to the following:

- Phase construction to limit areas and periods of impact.
- Minimize directly connected impervious areas.
- Preserve natural topography, existing drainage courses and existing vegetation.
- Locate construction and structures as far as possible from streams, wetlands, drainage areas, etc.
- Reduce paved area through cluster development, narrower streets, use of porous pavement and/or retaining natural surfaces.
- Minimize the use of gutters and curbs that concentrate and direct runoff to impermeable surfaces.
- Use existing vegetation and create new vegetated areas to promote infiltration.
- Design and lay out communities to reduce reliance on cars.
- Include, green areas for people to, walk their pets, thereby reducing build-up of bacteria, worms, viruses, nutrients, etc. in impermeable areas, or institute ordinances requiring owners to collect pets' excrement.
- Incorporate low-maintenance landscaping.
- Design and lay out streets and storm drain systems to facilitate easy maintenance and cleaning.
- Consider the need for runoff collection and treatment systems.
- Label storm drains to discourage dumping of pollutants into them.





# Construction-Phase Management

# **Erosion Prevention**

The project should minimize erosion and control sediment during and after construction. This should be done by developing and implementing an erosion control plan, or equivalent plan. This plan should be included in the SWPPP. The plan should specify all control measures that will be used or which are anticipated to be used, including, but not limited to, the following:

- Limit access routes and stabilize access points.
- Stabilize denuded areas as soon as possible with seeding, mulching, or other effective methods.
- Protect adjacent properties with vegetative buffer strips, sediment barriers, or other effective methods.
- Delineate clearing limits, easements, setbacks, sensitive areas, vegetation and drainage courses by marking them in the field.
- Stabilize and prevent erosion from temporary conveyance channels and outlets.
- Use sediment controls and filtration to remove sediment from water generated by dewatering or collected on-site during construction. For large sites, stormwater settling basins will often be necessary.
- Schedule grading for the dry season (May-Sept.)

# Chemical and Waste Management

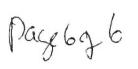
The project should minimize impacts from chemicals and wastes used or generated during construction. This should be done by developing and implementing a plan or set of control measures. The plan or control measures should be included in the Storm Water Pollution Prevention Plan. The plan should specify all control measures that will be used or which are anticipated to be used, including, but not limited to, the following:

- Designate specific areas of the site, away from streams or storm drain inlets, for storage, preparation, and disposal of building materials, chemical products, and wastes.
- Store stockpiled materials and wastes under a roof or plastic sheeting.
- Store containers of paint, chemicals, solvents, and other hazardous materials stored in containers under cover during rainy periods.

Justeppporting3Document No. 4

Item No. 9 Supporting Document No. 4







- Berm around storage areas to prevent contact with runoff.
- Cover open Dumpsters securely with plastic sheeting, a tarp, or other cover during rainy periods.
- Designate specific areas of the site, away from streams or storm drain inlets, for auto and equipment parking and for routine vehicle and equipment maintenance.
- Routinely maintain all vehicles and heavy equipment to avoid leaks.
- Perform major maintenance, repair, and vehicle and equipment washing off-site, or in designated and controlled areas on-site.
- Collect used motor oil, radiator coolant or other fluids with drip pans or drop cloths. Store and label spent fluids carefully prior to recycling or proper disposal.
- Sweep up spilled dry materials (cement, mortar, fertilizers, etc.) immediately—do not use water to wash them away.
- Clean up liquid spills on paved or impermeable surfaces using "dry" cleanup methods (e.g., absorbent materials, cat litter, rags) and dispose of cleanup materials properly.
- Clean up spills on dirt areas by digging up and properly disposing of the soil.
- Keep paint removal wastes, fresh concrete, cement mortars, cleared vegetation, and demolition wastes out of gutters, streams, and storm drains by using proper containment and disposal.

We appreciate the opportunity to comment on the subject environmental document and look forward to your response. If you have any questions regarding our concerns or questions, please do not hesitate to contact me at (858) 467-2705 or at <a href="mailto:lemop@rb9.swrcb.ca.gov">lemop@rb9.swrcb.ca.gov</a>.

Sincerely.

Paul Lemons

- 1	
1	STATE OF CALIFORNIA
2	REGIONAL WATER QUALITY CONTROL BOARD
3	SAN DIEGO REGION
4	
5	
6	In the matter of:
7	State of California Regional Water Quality Control
8	Board San Diego Region Meeting Notice and Agenda
9	Legal Advisory Committee
10	
11	
12	COSTA MESA CITY HALL CITY COUNCIL CHAMBERS
13	77 FAIR DRIVE COSTA MESA, CALIFORNIA
14	COSTA MESA, CARIFORNIA
15	
16	REPORTER'S PARTIAL TRANSCRIPT OF PROCEEDINGS
17	ITEM NO. 8, WATER DISCHARGE REQUIREMENTS: FOOTHILL/EASTERN TRANSPORTATION, CORRIDOR AGENCY TESORO
18	(SR 241) EXTENSION, ORANGE COUNTY WEDNESDAY, MARCH 13, 2013
19	9:00 A.M.
20	
21	
22	Reported by: Sonia Renee Smith, RPR, CRR, CSR #11512
23	CALIFORNIA REPORTING, LLC
24	52 LONGWOOD DRIVE/SAN RAFAEL, CA 94901 PHONE. 415-457-4417/FAX. 415-454-5626
25	CALIFORNIAREPORTING@SBCGLOBAL.NET/CALIFORNIAREPORTING.COM

Г		
1	APPEARANCES:	
2		
3	BOARD MEMBERS PRESENT:	
4	Tomas Morales, Chairman	
5	1	
6	Eric Anderson Sharon Kalemkiarian	
7		
8	EXECUTIVE STAFF:	
9	David Gibson, Executive Officer James Smith, Assistant Executive Officer	
LO	Chris Witte, Executive Assistant	
L1	STATE BOARD MEMBER LIAISON:	
L2	Frances Spivy-Weber	
L3		
4	STATE BOARD STAFF COUNSEL:	
L5	Catherine Hagan, Esq.	
16	NORTHERN WATERSHED UNIT:	
L7	1 1 1	
18	Darren Bradford, Environmental Scientist-C	
19	TRANSPORTATION CORRIDOR AGENCY:	
20	Valerie Hall, Director of Environmental Services	
21	Paul Bob, Engineering Manager Robert Thornton, Esq.	
22		
23		
24	-000-	
25		

#### 1 APPEARANCES: (CON'T) 2 PUBLIC FORUM NONGOVERNMENT ORGANIZATIONS 3 4 The following people registered support for the project: 5 Jim Adams, Building and Construction Trades Mary Adams, Local 652, Santa Ana Jancee Aellia, resident of San Clemente 6 Milly Alfidi 7 Sam Allevato, City of San Juan Capistrano Beth Apodaca, resident of San Clemente 8 Hamid Bahadori, American Automobile Association Mike Balsamo, Orange County Building Industry 9 Association Lisa Bartlett, City of Dana Point Pat Bates, 5th District County of Orange 10 Tony Beall, City of Rancho Santa Margarita 11 Brent Beasley, Roofers Local #220 Chris Betancourt, Local #89 12 Jim Bieber, resident of San Clemente Darren Blume, Flatiron Construction Company 13 Mark Bodenhamer, San Juan Capistrano Chamber of Commerce Jeff Bott 14 Daryl Brandt, Bricklayers Local #4 Scott Brown, Division Chief, OCFA 15 Wendy Bucknum, Professional Community Management 16 Mike Burke, RBF/SC Chamber Board Member Bill Campbell, Former Supervisor, Villa Park Denise Casad, Women in Transportation Seminar 17 Duane Cave, SOCE Coalition Carolyn Cavecche, OC Tax 18 Don Chadd, TCWD/SAMLARC HOA 19 Ross Chun, City of Aliso Viejo Doug Clark, IUOE #12 Mike Conte, resident of Rancho Santa Margarita 20 Darin Chidsey, Southern California Association of 21 Governments (First Name Unknown) Danielos, Local #89 Bill Davis, Southern California Contractors 22 Association 23 Ray Diaz, Operating Engineers (First Name Unknown) Enriquez, Local #89 Gabino Enriquez, Laborers Union 24 Adrian Esparza, Local #652 25 Celso (Last Name Unknown), Local #89 Jim Evert, City of San Clemente

PUBLIC FORUM NONGOVERNMENT ORGANIZATIONS  The following people registered support for the project:     Jack Feller, City of Oceanside     Samantha Fitzgerald     Luis Fonseca, Local #652     Brad Fowler, Director of Public Works, City of Dana Point     Emily France, The Gas Company     Richard Gardner, resident of Capo Beach     Roger Gaubel, SMWD     John Gauthier, RWAN #220     Chuck Gibson, Santa Margarita Water District     Kevin Gilhooley, Southern California Association of     Governments     Jesus Gonzalez, Local #89     Fernando Guzman, Local 652     Josh Haskins, Economic Coalition     Jose Hernandez, Local 652     Peter Herzog, City of Lake Forest     Rush Hill, City of Newport Beach     Sherry Hodges, resident of San Clemente     Joaquin Itaro, Local #89     Heather Johnson, Dana Point Chamber of Commerce     April Josephson, resident of Santa Margarita     Lucille Kring, City of Orange     Steve LaMotte, Assemblywoman Diane Harkey's Office,     San Juan Capistrano     Michael Latham     Dave Leckness, City of Mission Viejo     Ernesto Lemus, Local #652     Josef Francisco Lozal, Hocal #89     David Lowe, Director of Design and Construction,     Transportation Corridor Agencies     Sercio Machado, Local #89     Hector Madrigal, Construction Laborer     Pablo Maldonado, Local #652     Doug Mangione, 1BBW     Tom Margo, Former TCA CEO     Wes May, Engineering Contractors Association     Penny Maynard, resident of Dana Point		
The following people registered support for the project:     Jack Feller, City of Oceanside     Samantha Fitzgerald     Luis Fonseca, Local #652     Brad Fowler, Director of Public Works, City of Dana Point     Emily France, The Gas Company     Richard Gardner, resident of Capo Beach     Roger Gaubel, SMWD     John Gauthier, RWAN #220     Chuck Gibson, Santa Margarita Water District     Kevin Gilhooley, Southern California Association of     Governments     Jesus Gonzalez, Local #89     Fernando Guzman, Local 652     Josh Haskins, Economic Coalition     Jose Hernandez, Local 552     Peter Herzog, City of Lake Forest     Rush Hill, City of Newport Beach     Sherry Hodges, resident of Encinitas     Cindy Holmes, resident of San Clemente     Joaquin Itaro, Local #89     Heather Johnson, Dana Point Chamber of Commerce     April Josephson, resident of Santa Margarita     Lucille Kring, City of Orange     Steve LaMotte, Assemblywoman Diane Harkey's Office,     San Juan Capistrano     Michael Latham     Dave Leckness, City of Mission Viejo     Ernesto Lemus, Local #652     Brian Lochrie     William Lochrie, resident of Orange     Juan Carlos Navarro Lopez, Local #652     Victor Lopez, Local 652     Josef Francisco Lozal, Local #89     David Lowe, Director of Design and Construction,     Transportation Corridor Agencies     Sercio Machado, Local #89     Hector Madrigal, Construction Laborer     Pablo Maldonado, Local #89     Hector Margo, Former TCA CEO     Wes May, Engineering Contractors Association	1	APPEARANCES: (CON'T)
The following people registered support for the project:     Jack Feller, City of Oceanside     Samantha Fitzgerald     Luis Fonseca, Local #652     Brad Fowler, Director of Public Works, City of Dana Point     Emily France, The Gas Company     Richard Gardner, resident of Capo Beach     Roger Gaubel, SMWD     John Gauthier, RWAN #220     Chuck Gibson, Santa Margarita Water District     Kevin Gilhooley, Southern California Association of     Governments     Jesus Gonzalez, Local #89     Fernando Guzman, Local 652     Josh Haskins, Economic Coalition     Jose Hernandez, Local 552     Peter Herzog, City of Lake Forest     Rush Hill, City of Newport Beach     Sherry Hodges, resident of Encinitas     Cindy Holmes, resident of San Clemente     Joaquin Itaro, Local #89     Heather Johnson, Dana Point Chamber of Commerce     April Josephson, resident of Santa Margarita     Lucille Kring, City of Orange     Steve LaMotte, Assemblywoman Diane Harkey's Office,     San Juan Capistrano     Michael Latham     Dave Leckness, City of Mission Viejo     Ernesto Lemus, Local #652     Brian Lochrie     William Lochrie, resident of Orange     Juan Carlos Navarro Lopez, Local #652     Victor Lopez, Local 652     Josef Francisco Lozal, Local #89     David Lowe, Director of Design and Construction,     Transportation Corridor Agencies     Sercio Machado, Local #89     Hector Madrigal, Construction Laborer     Pablo Maldonado, Local #89     Hector Margo, Former TCA CEO     Wes May, Engineering Contractors Association	2	
The following people registered support for the project:     Jack Feller, City of Oceanside     Samantha Fitzgerald     Luis Fonseca, Local #652     Brad Fowler, Director of Public Works, City of Dana Point     Emily France, The Gas Company     Richard Gardner, resident of Capo Beach     Roger Gaubel, SMWD     John Gauthier, RWAN #220     Chuck Gibson, Santa Margarita Water District     Kevin Gilhooley, Southern California Association of Governments     Jesus Gonzalez, Local #89     Fernande Guzman, Local 652     Josh Haskins, Economic Coalition     Jose Hernandez, Local 652     Peter Herzog, City of Lake Forest     Rush Hill, City of Newport Beach     Sherry Hodges, resident of San Clemente     Joaquin Itaro, Local #89     Heather Johnson, Dana Point Chamber of Commerce     April Josephson, resident of Santa Margarita     Lucille Kring, City of Orange     Steve LaMotte, Assemblywoman Diane Harkey's Office,     San Juan Capistrano     Michael Latham     Dave Leckness, City of Mission Viejo     Ernesto Lemus, Local #652     Brian Lochrie     William Lochrie, resident of Orange     Juan Carlos Navarro Lopez, Local #652     Josef Francisco Lozal, Local #89     David Lowe, Director of Design and Construction,     Transportation Corridor Agencies     Sercio Machado, Local #89     Hector Madrigal, Construction Laborer     Pablo Maldonado, Local #852     Doug Mangione, ISEW     Tom Margo, Former TCA CEO     Wes May, Engineering Contractors Association	-	PUBLIC FORUM NONGOVERNMENT ORGANIZATIONS
Jack Feller, City of Oceanside Samantha Fitzgerald Luis Fonseca, Local #652 Brad Fowler, Director of Public Works, City of Dana Point Emily France, The Gas Company Richard Gardner, resident of Capo Beach Roger Gaubel, SMWD John Gauthier, RWAN #220 Chuck Gibson, Santa Margarita Water District Kevin Gilhooley, Southern California Association of Governments Jesus Gonzalez, Local #89 Fernando Guzman, Local 652 Josh Haskins, Economic Coalition Jose Hernandez, Local 652 Peter Herzog, City of Lake Forest Rush Hill, City of Newport Beach Sherry Hodges, resident of Encinitas Cindy Holmes, resident of San Clemente Joaquin Itaro, Local #89 Heather Johnson, Dana Point Chamber of Commerce April Josephson, resident of Santa Margarita Lucille Kring, City of Orange Steve LaMotte, Assemblywoman Diane Harkey's Office, San Juan Capistrano Michael Latham Dave Leckness, City of Mission Viejo Ernesto Lemus, Local #652 Brian Lochrie William Lochrie, resident of Orange Juan Carlos Navarro Lopez, Local #652 Victor Lopez, Local 652 Josef Francisco Lozal, Local #89 David Lowe, Director of Design and Construction, Transportation Corridor Agencies Sercio Machado, Local #89 Hector Madrigal, Construction Laborer Pablo Maldonado, Local #652 Doug Mangione, IBEW Tom Margo, Former TCA CEO Wes May, Engineering Contractors Association	3	
Samantha Fitzgerald Luis Fonseca, Local #652 Brad Fowler, Director of Public Works, City of Dana Point Emily France, The Gas Company Richard Gardner, resident of Capo Beach Roger Gaubel, SMWD John Gauthier, RWAN #220 Chuck Gibson, Santa Margarita Water District Kevin Gilhooley, Southern California Association of Governments Jesus Gonzalez, Local #89 Fernando Guzman, Local 652 Josh Haskins, Economic Coalition Jose Hernandez, Local 652 Peter Herzog, City of Lake Forest Rush Hill, City of Newport Beach Sherry Hodges, resident of Encinitas Cindy Holmes, resident of San Clemente Joaquin Itaro, Local #89 Heather Johnson, Dana Point Chamber of Commerce April Josephson, resident of Sant Amrgarita Lucille Kring, City of Orange Steve LaMotte, Assemblywoman Diane Harkey's Office, San Juan Capistrano Michael Latham Dave Leckness, City of Mission Viejo Ernesto Lemus, Local #652 Brian Lochrie William Lochrie, resident of Orange Juan Carlos Navarro Lopez, Local #652 Victor Lopez, Local 652 Josef Francisco Lozal, Local #89 David Lowe, Director of Design and Construction, Transportation Corridor Agencies Sercio Machado, Local #89 Hector Madrigal, Construction Laborer Pablo Maldonado, Local #89 Tom Margo, Former TCA CEO Wes May, Engineering Contractors Association	4	
Brad Fowler, Director of Public Works, City of Dana Point Emily France, The Gas Company Richard Gardner, resident of Capo Beach Roger Gaubel, SMWD John Gauthier, RWAN #220 Chuck Gibson, Santa Margarita Water District Kevin Gilhooley, Southern California Association of Governments Jesus Gonzalez, Local #89 Fernando Guzman, Local 652 Josh Haskins, Economic Coalition Jose Hernandez, Local 652 Peter Herzog, City of Lake Forest Rush Hill, City of Newport Beach Sherry Hodges, resident of Encinitas Cindy Holmes, resident of Encinitas Cindy Holmes, resident of San Clemente Joaquin Itaro, Local #89 Heather Johnson, Dana Point Chamber of Commerce April Josephson, resident of Santa Margarita Lucille Kring, City of Orange Steve LaMotte, Assemblywoman Diane Harkey's Office, San Juan Capistrano Michael Latham Dave Leckness, City of Mission Viejo Ernesto Lemus, Local #652 Brian Lochrie William Lochrie, resident of Orange Juan Carlos Navarro Lopez, Local #652 Victor Lopez, Local 652 Josef Francisco Lozal, Local #89 David Lowe, Director of Design and Construction, Transportation Corridor Agencies Sercio Machado, Local #89 Hector Madrigal, Construction Laborer Pablo Maldonado, Local #652 Doug Mangione, IBEW Tom Margo, Former TCA CEO Wes May, Engineering Contractors Association	5	Samantha Fitzgerald
Emily France, The Gas Company Richard Gardner, resident of Capo Beach Roger Gaubel, SMWD John Gauthier, RWAN #220  Chuck Gibson, Santa Margarita Water District Kevin Gilhooley, Southern California Association of Governments Jesus Gonzalez, Local #89  Fernando Guzman, Local 652 Josh Haskins, Economic Coalition Jose Hernandez, Local 652 Peter Herzog, City of Lake Forest Rush Hill, City of Newport Beach Sherry Hodges, resident of Encinitas Cindy Holmes, resident of San Clemente Joaquin Itaro, Local #89  Heather Johnson, Dana Point Chamber of Commerce April Josephson, resident of Santa Margarita Lucille Kring, City of Orange Steve LaMotte, Assemblywoman Diane Harkey's Office, San Juan Capistrano Michael Latham Dave Leckness, City of Mission Viejo Ernesto Lemus, Local #652 Brian Lochrie William Lochrie, resident of Orange Juan Carlos Navarro Lopez, Local #652 Victor Lopez, Local 652 Josef Francisco Lozal, Local #89 David Lowe, Director of Design and Construction, Transportation Corridor Agencies Sercio Machado, Local #89 Hector Madrigal, Construction Laborer Pablo Maldonado, Local #652 Doug Mangione, IBEW Tom Margo, Former TCA CEO Wes May, Engineering Contractors Association	6	Brad Fowler, Director of Public Works, City of Dana
Roger Gaubel, SMWD John Gauthier, RWAN #220 Chuck Gibson, Santa Margarita Water District Kevin Gilhooley, Southern California Association of Governments Jesus Gonzalez, Local #89 Fernando Guzman, Local 652 Josh Haskins, Economic Coalition Jose Hernandez, Local 652 Peter Herzog, City of Lake Forest Rush Hill, City of Newport Beach Sherry Hodges, resident of Encinitas Cindy Holmes, resident of San Clemente Joaquin Itaro, Local #89 Heather Johnson, Dana Point Chamber of Commerce April Josephson, resident of Santa Margarita Lucille Kring, City of Orange Steve LaMotte, Assemblywoman Diane Harkey's Office, San Juan Capistrano Michael Latham Dave Leckness, City of Mission Viejo Ernesto Lemus, Local #652 Brian Lochrie William Lochrie, resident of Orange Juan Carlos Navarro Lopez, Local #652 Victor Lopez, Local 652 Josef Francisco Lozal, Local #89 David Lowe, Director of Design and Construction, Transportation Corridor Agencies Sercio Machado, Local #89 Hector Madrigal, Construction Laborer Pablo Maldonado, Local #652 Doug Mangione, IBEW Tom Margo, Former TCA CEO Wes May, Engineering Contractors Association	7	Emily France, The Gas Company
Chuck Gibson, Santa Margarita Water District Kevin Gilhooley, Southern California Association of Governments Jesus Gonzalez, Local #89 Fernando Guzman, Local 652 Josh Haskins, Economic Coalition Jose Hernandez, Local 652 Peter Herzog, City of Lake Forest Rush Hill, City of Newport Beach Sherry Hodges, resident of Encinitas Cindy Holmes, resident of San Clemente Joaquin Itaro, Local #89 Heather Johnson, Dana Point Chamber of Commerce April Josephson, resident of Santa Margarita Lucille Kring, City of Orange Steve LaMotte, Assemblywoman Diane Harkey's Office, San Juan Capistrano Michael Latham Dave Leckness, City of Mission Viejo Ernesto Lemus, Local #652 Brian Lochrie William Lochrie, resident of Orange Juan Carlos Navarro Lopez, Local #652 Victor Lopez, Local 652 Josef Francisco Lozal, Local #89 David Lowe, Director of Design and Construction, Transportation Corridor Agencies Sercio Machado, Local #89 Hector Madrigal, Construction Laborer Pablo Maldonado, Local #652 Doug Mangione, IBEW Tom Margo, Former TCA CEO Wes May, Engineering Contractors Association	8	Roger Gaubel, SMWD
Jesus Gonzalez, Local #89  Fernando Guzman, Local 652 Josh Haskins, Economic Coalition  Jose Hernandez, Local 652 Peter Herzog, City of Lake Forest Rush Hill, City of Newport Beach Sherry Hodges, resident of Encinitas  Cindy Holmes, resident of San Clemente Joaquin Itaro, Local #89  Heather Johnson, Dana Point Chamber of Commerce April Josephson, resident of Santa Margarita  Lucille Kring, City of Orange Steve LaMotte, Assemblywoman Diane Harkey's Office, San Juan Capistrano Michael Latham  Dave Leckness, City of Mission Viejo Ernesto Lemus, Local #652  Brian Lochrie William Lochrie, resident of Orange Juan Carlos Navarro Lopez, Local #652 Victor Lopez, Local 652  Josef Francisco Lozal, Local #89 David Lowe, Director of Design and Construction, Transportation Corridor Agencies Sercio Machado, Local #89 Hector Madrigal, Construction Laborer Pablo Maldonado, Local #652 Doug Mangione, IBEW Tom Margo, Former TCA CEO Wes May, Engineering Contractors Association	9	Chuck Gibson, Santa Margarita Water District
Jesus Gonzalez, Local #89 Fernando Guzman, Local 652 Josh Haskins, Economic Coalition  Jose Hernandez, Local 652 Peter Herzog, City of Lake Forest  Rush Hill, City of Newport Beach Sherry Hodges, resident of Encinitas  Cindy Holmes, resident of San Clemente Joaquin Itaro, Local #89 Heather Johnson, Dana Point Chamber of Commerce April Josephson, resident of Santa Margarita  Lucille Kring, City of Orange Steve LaMotte, Assemblywoman Diane Harkey's Office, San Juan Capistrano Michael Latham  Dave Leckness, City of Mission Viejo Ernesto Lemus, Local #652 Brian Lochrie William Lochrie, resident of Orange Juan Carlos Navarro Lopez, Local #652 Victor Lopez, Local 652 Josef Francisco Lozal, Local #89 David Lowe, Director of Design and Construction, Transportation Corridor Agencies Sercio Machado, Local #89 Hector Madrigal, Construction Laborer Pablo Maldonado, Local #652 Doug Mangione, IBEW Tom Margo, Former TCA CEO Wes May, Engineering Contractors Association	1.0	
Josh Haskins, Economic Coalition Jose Hernandez, Local 652 Peter Herzog, City of Lake Forest Rush Hill, City of Newport Beach Sherry Hodges, resident of Encinitas Cindy Holmes, resident of San Clemente Joaquin Itaro, Local #89 Heather Johnson, Dana Point Chamber of Commerce April Josephson, resident of Santa Margarita Lucille Kring, City of Orange Steve LaMotte, Assemblywoman Diane Harkey's Office, San Juan Capistrano Michael Latham Dave Leckness, City of Mission Viejo Ernesto Lemus, Local #652 Brian Lochrie William Lochrie, resident of Orange Juan Carlos Navarro Lopez, Local #652 Victor Lopez, Local 652 Josef Francisco Lozal, Local #89 David Lowe, Director of Design and Construction, Transportation Corridor Agencies Sercio Machado, Local #89 Hector Madrigal, Construction Laborer Pablo Maldonado, Local #652 Doug Mangione, IBEW Tom Margo, Former TCA CEO Wes May, Engineering Contractors Association	10	
Josh Haskins, Economic Coalition  Jose Hernandez, Local 652 Peter Herzog, City of Lake Forest  Rush Hill, City of Newport Beach Sherry Hodges, resident of Encinitas  Cindy Holmes, resident of San Clemente Joaquin Itaro, Local #89  Heather Johnson, Dana Point Chamber of Commerce April Josephson, resident of Santa Margarita  Lucille Kring, City of Orange Steve LaMotte, Assemblywoman Diane Harkey's Office,  San Juan Capistrano Michael Latham  Dave Leckness, City of Mission Viejo Ernesto Lemus, Local #652  Brian Lochrie William Lochrie, resident of Orange Juan Carlos Navarro Lopez, Local #652 Victor Lopez, Local 652  Josef Francisco Lozal, Local #89 David Lowe, Director of Design and Construction, Transportation Corridor Agencies Sercio Machado, Local #89 Hector Madrigal, Construction Laborer Pablo Maldonado, Local #652  Doug Mangione, IBEW Tom Margo, Former TCA CEO  Wes May, Engineering Contractors Association	11	
Jose Hernandez, Local 652 Peter Herzog, City of Lake Forest Rush Hill, City of Newport Beach Sherry Hodges, resident of Encinitas Cindy Holmes, resident of San Clemente Joaquin Itaro, Local #89 Heather Johnson, Dana Point Chamber of Commerce April Josephson, resident of Santa Margarita Lucille Kring, City of Orange Steve LaMotte, Assemblywoman Diane Harkey's Office, San Juan Capistrano Michael Latham Dave Leckness, City of Mission Viejo Ernesto Lemus, Local #652 Brian Lochrie William Lochrie, resident of Orange Juan Carlos Navarro Lopez, Local #652 Victor Lopez, Local 652 Victor Lopez, Local 652 Josef Francisco Lozal, Local #89 David Lowe, Director of Design and Construction, Transportation Corridor Agencies Sercio Machado, Local #89 Hector Madrigal, Construction Laborer Pablo Maldonado, Local #652 Doug Mangione, IBEW Tom Margo, Former TCA CEO Wes May, Engineering Contractors Association		·
Peter Herzog, City of Lake Forest Rush Hill, City of Newport Beach Sherry Hodges, resident of Encinitas Cindy Holmes, resident of San Clemente Joaquin Itaro, Local #89 Heather Johnson, Dana Point Chamber of Commerce April Josephson, resident of Santa Margarita Lucille Kring, City of Orange Steve LaMotte, Assemblywoman Diane Harkey's Office, San Juan Capistrano Michael Latham Dave Leckness, City of Mission Viejo Ernesto Lemus, Local #652 Brian Lochrie William Lochrie, resident of Orange Juan Carlos Navarro Lopez, Local #652 Victor Lopez, Local 652 Josef Francisco Lozal, Local #89 David Lowe, Director of Design and Construction, Transportation Corridor Agencies Sercio Machado, Local #89 Hector Madrigal, Construction Laborer Pablo Maldonado, Local #89 Local #89 Tom Margo, Former TCA CEO Wes May, Engineering Contractors Association	12	
Rush Hill, City of Newport Beach Sherry Hodges, resident of Encinitas  Cindy Holmes, resident of San Clemente Joaquin Itaro, Local #89  Heather Johnson, Dana Point Chamber of Commerce April Josephson, resident of Santa Margarita  Lucille Kring, City of Orange Steve LaMotte, Assemblywoman Diane Harkey's Office,  San Juan Capistrano Michael Latham  Bave Leckness, City of Mission Viejo Ernesto Lemus, Local #652  Brian Lochrie William Lochrie, resident of Orange Juan Carlos Navarro Lopez, Local #652  Victor Lopez, Local 652  Josef Francisco Lozal, Local #89 David Lowe, Director of Design and Construction, Transportation Corridor Agencies Sercio Machado, Local #89  Hector Madrigal, Construction Laborer Pablo Maldonado, Local #652  Doug Mangione, IBEW Tom Margo, Former TCA CEO Wes May, Engineering Contractors Association		
Sherry Hodges, resident of Encinitas Cindy Holmes, resident of San Clemente Joaquin Itaro, Local #89 Heather Johnson, Dana Point Chamber of Commerce April Josephson, resident of Santa Margarita Lucille Kring, City of Orange Steve LaMotte, Assemblywoman Diane Harkey's Office, San Juan Capistrano Michael Latham Dave Leckness, City of Mission Viejo Ernesto Lemus, Local #652 Brian Lochrie William Lochrie, resident of Orange Juan Carlos Navarro Lopez, Local #652 Victor Lopez, Local 652 Josef Francisco Lozal, Local #89 David Lowe, Director of Design and Construction, Transportation Corridor Agencies Sercio Machado, Local #89 Hector Madrigal, Construction Laborer Pablo Maldonado, Local #652 Doug Mangione, IBEW Tom Margo, Former TCA CEO Wes May, Engineering Contractors Association	13	
Cindy Holmes, resident of San Clemente Joaquin Itaro, Local #89  Heather Johnson, Dana Point Chamber of Commerce April Josephson, resident of Santa Margarita  Lucille Kring, City of Orange Steve LaMotte, Assemblywoman Diane Harkey's Office,  San Juan Capistrano Michael Latham  Dave Leckness, City of Mission Viejo Ernesto Lemus, Local #652  Brian Lochrie William Lochrie, resident of Orange Juan Carlos Navarro Lopez, Local #652  Victor Lopez, Local 652  Josef Francisco Lozal, Local #89 David Lowe, Director of Design and Construction,  Transportation Corridor Agencies Sercio Machado, Local #89  Hector Madrigal, Construction Laborer Pablo Maldonado, Local #652  Doug Mangione, IBEW Tom Margo, Former TCA CEO Wes May, Engineering Contractors Association		
Heather Johnson, Dana Point Chamber of Commerce April Josephson, resident of Santa Margarita Lucille Kring, City of Orange Steve LaMotte, Assemblywoman Diane Harkey's Office, San Juan Capistrano Michael Latham Dave Leckness, City of Mission Viejo Ernesto Lemus, Local #652 Brian Lochrie William Lochrie, resident of Orange Juan Carlos Navarro Lopez, Local #652 Victor Lopez, Local 652 Josef Francisco Lozal, Local #89 David Lowe, Director of Design and Construction, Transportation Corridor Agencies Sercio Machado, Local #89 Hector Madrigal, Construction Laborer Pablo Maldonado, Local #89 Doug Mangione, IBEW Tom Margo, Former TCA CEO Wes May, Engineering Contractors Association	14	Cindy Holmes, resident of San Clemente
April Josephson, resident of Santa Margarita Lucille Kring, City of Orange Steve LaMotte, Assemblywoman Diane Harkey's Office, San Juan Capistrano Michael Latham  Dave Leckness, City of Mission Viejo Ernesto Lemus, Local #652  Brian Lochrie William Lochrie, resident of Orange Juan Carlos Navarro Lopez, Local #652  Victor Lopez, Local 652  Josef Francisco Lozal, Local #89 David Lowe, Director of Design and Construction, Transportation Corridor Agencies Sercio Machado, Local #89  Hector Madrigal, Construction Laborer Pablo Maldonado, Local #652  Doug Mangione, IBEW Tom Margo, Former TCA CEO Wes May, Engineering Contractors Association		Joaquin Itaro, Local #89
Lucille Kring, City of Orange Steve LaMotte, Assemblywoman Diane Harkey's Office, San Juan Capistrano Michael Latham  Dave Leckness, City of Mission Viejo Ernesto Lemus, Local #652  Brian Lochrie William Lochrie, resident of Orange Juan Carlos Navarro Lopez, Local #652 Victor Lopez, Local 652  Josef Francisco Lozal, Local #89 David Lowe, Director of Design and Construction, Transportation Corridor Agencies Sercio Machado, Local #89  Hector Madrigal, Construction Laborer Pablo Maldonado, Local #652  Doug Mangione, IBEW Tom Margo, Former TCA CEO Wes May, Engineering Contractors Association	15	Heather Johnson, Dana Point Chamber of Commerce
Steve LaMotte, Assemblywoman Diane Harkey's Office, San Juan Capistrano Michael Latham  Dave Leckness, City of Mission Viejo Ernesto Lemus, Local #652  Brian Lochrie William Lochrie, resident of Orange Juan Carlos Navarro Lopez, Local #652  Victor Lopez, Local 652  Josef Francisco Lozal, Local #89 David Lowe, Director of Design and Construction, Transportation Corridor Agencies Sercio Machado, Local #89  Hector Madrigal, Construction Laborer Pablo Maldonado, Local #652  Doug Mangione, IBEW Tom Margo, Former TCA CEO Wes May, Engineering Contractors Association		April Josephson, resident of Santa Margarita
San Juan Capistrano Michael Latham  Dave Leckness, City of Mission Viejo Ernesto Lemus, Local #652  Brian Lochrie William Lochrie, resident of Orange Juan Carlos Navarro Lopez, Local #652 Victor Lopez, Local 652  Josef Francisco Lozal, Local #89 David Lowe, Director of Design and Construction, Transportation Corridor Agencies Sercio Machado, Local #89  Hector Madrigal, Construction Laborer Pablo Maldonado, Local #652  Doug Mangione, IBEW Tom Margo, Former TCA CEO  Wes May, Engineering Contractors Association	16	Lucille Kring, City of Orange
Michael Latham  Dave Leckness, City of Mission Viejo Ernesto Lemus, Local #652  Brian Lochrie William Lochrie, resident of Orange Juan Carlos Navarro Lopez, Local #652 Victor Lopez, Local 652  Josef Francisco Lozal, Local #89 David Lowe, Director of Design and Construction, Transportation Corridor Agencies Sercio Machado, Local #89  Hector Madrigal, Construction Laborer Pablo Maldonado, Local #652  Doug Mangione, IBEW Tom Margo, Former TCA CEO  Wes May, Engineering Contractors Association		Steve LaMotte, Assemblywoman Diane Harkey's Office,
Dave Leckness, City of Mission Viejo Ernesto Lemus, Local #652  Brian Lochrie William Lochrie, resident of Orange Juan Carlos Navarro Lopez, Local #652 Victor Lopez, Local 652  Josef Francisco Lozal, Local #89 David Lowe, Director of Design and Construction, Transportation Corridor Agencies Sercio Machado, Local #89  Hector Madrigal, Construction Laborer Pablo Maldonado, Local #652  Doug Mangione, IBEW Tom Margo, Former TCA CEO  Wes May, Engineering Contractors Association	17	San Juan Capistrano
Ernesto Lemus, Local #652  Brian Lochrie William Lochrie, resident of Orange  Juan Carlos Navarro Lopez, Local #652 Victor Lopez, Local 652  Josef Francisco Lozal, Local #89 David Lowe, Director of Design and Construction,  Transportation Corridor Agencies Sercio Machado, Local #89  Hector Madrigal, Construction Laborer Pablo Maldonado, Local #652  Doug Mangione, IBEW Tom Margo, Former TCA CEO  Wes May, Engineering Contractors Association		
Brian Lochrie William Lochrie, resident of Orange Juan Carlos Navarro Lopez, Local #652 Victor Lopez, Local 652 Josef Francisco Lozal, Local #89 David Lowe, Director of Design and Construction, Transportation Corridor Agencies Sercio Machado, Local #89 Hector Madrigal, Construction Laborer Pablo Maldonado, Local #652 Doug Mangione, IBEW Tom Margo, Former TCA CEO Wes May, Engineering Contractors Association	18	
William Lochrie, resident of Orange  Juan Carlos Navarro Lopez, Local #652  Victor Lopez, Local 652  Josef Francisco Lozal, Local #89  David Lowe, Director of Design and Construction,  Transportation Corridor Agencies  Sercio Machado, Local #89  Hector Madrigal, Construction Laborer  Pablo Maldonado, Local #652  Doug Mangione, IBEW  Tom Margo, Former TCA CEO  Wes May, Engineering Contractors Association		
Juan Carlos Navarro Lopez, Local #652 Victor Lopez, Local 652 Josef Francisco Lozal, Local #89 David Lowe, Director of Design and Construction, Transportation Corridor Agencies Sercio Machado, Local #89 Hector Madrigal, Construction Laborer Pablo Maldonado, Local #652 Doug Mangione, IBEW Tom Margo, Former TCA CEO Wes May, Engineering Contractors Association	19	
Victor Lopez, Local 652  Josef Francisco Lozal, Local #89 David Lowe, Director of Design and Construction, Transportation Corridor Agencies Sercio Machado, Local #89  Hector Madrigal, Construction Laborer Pablo Maldonado, Local #652  Doug Mangione, IBEW Tom Margo, Former TCA CEO  Wes May, Engineering Contractors Association	20	
Josef Francisco Lozal, Local #89 David Lowe, Director of Design and Construction, Transportation Corridor Agencies Sercio Machado, Local #89 Hector Madrigal, Construction Laborer Pablo Maldonado, Local #652 Doug Mangione, IBEW Tom Margo, Former TCA CEO Wes May, Engineering Contractors Association	20	
David Lowe, Director of Design and Construction, Transportation Corridor Agencies Sercio Machado, Local #89 Hector Madrigal, Construction Laborer Pablo Maldonado, Local #652 Doug Mangione, IBEW Tom Margo, Former TCA CEO Wes May, Engineering Contractors Association	21	
Transportation Corridor Agencies Sercio Machado, Local #89 Hector Madrigal, Construction Laborer Pablo Maldonado, Local #652 Doug Mangione, IBEW Tom Margo, Former TCA CEO Wes May, Engineering Contractors Association		
Hector Madrigal, Construction Laborer Pablo Maldonado, Local #652 Doug Mangione, IBEW Tom Margo, Former TCA CEO Wes May, Engineering Contractors Association	22	
Pablo Maldonado, Local #652  Doug Mangione, IBEW  Tom Margo, Former TCA CEO  Wes May, Engineering Contractors Association		_
Pablo Maldonado, Local #652  Doug Mangione, IBEW  Tom Margo, Former TCA CEO  Wes May, Engineering Contractors Association	23	
Tom Margo, Former TCA CEO  Wes May, Engineering Contractors Association		Pablo Maldonado, Local #652
Wes May, Engineering Contractors Association	24	Doug Mangione, IBEW
		Tom Margo, Former TCA CEO
Penny Maynard, resident of Dana Point	25	
	1	Penny Maynard, resident of Dana Point

#### 1 APPEARANCES: (CON'T) 2 PUBLIC FORUM NONGOVERNMENT ORGANIZATIONS 3 The following people registered support for the project: 4 5 Hector Mayorch, Local #89 Ben Medina, Friendly Fix-IT 6 Abraham Mieda, IBEW Local #441 Robert Ming, City of Laguna Niquel 7 Carl Morgan, San Diego North EDC Debbie Newman, Laguna Niquel Chamber of Commerce 8 Todd Nicholson, Mission Hospital, for CEO McFarlane David Nydegger, Oceanside Chamber of Commerce 9 Dennis O'Connor, Orange County Association of Realtors 10 Ted Owen, Carlsbad Chamber of Commerce Jerry Pabbruwee, Sukut Construction 11 Martin Paine, Senator Mimi Walters' Office, Laguna Hills 12 Mike Pino, IUOE Local #12 Chuck Puckett, City of Tustin Oscar Ramirez, Local #89 13 Lisa Ramsey, CalTrans District 12 Tom Rath, Flatiron Construction Company 14 Rhonda Reardon, City of Mission Viejo 15 Antonio Reyes, Local #89 Manuel Rodriguez, Local #89 16 Robert Ruiz, IUNA Local #652 Jeff Ruvalcava, Cement Masons 500 17 Phil Salerno, Cement Masons Alfonso Sanchez, Local #652 Schott Scheffel, City of Dana Point 18 Phil Schwartze, Former Mayor of San Juan Capistrano 19 Mark Schwing, City of Yorba Linda Sam Simms, Jacob Engineering 20 Dave Simpson, Orange County Transportation Authority 21 Suzanne Singh, Rancho Santa Margarita Chamber of 22 Mary Anne Skorpanich, Manager, Orange County Watersheds 23 Kristin Slocum, Mobility 21 Jose Salaria, Former Assemblyman, 69th District 24 Curt Stanley, SOCE Coalition Bryan Starr, Orange County Business Council 25 Dave Stefandides, Orange County Association of Realtors

### 1 APPEARANCES: (CON'T) 2 PUBLIC FORUM NONGOVERNMENT ORGANIZATIONS 3 The following people registered support for the project: 4 5 Robert Strunk, Local 89 Joel Thurmacht, IOUE Local #12 6 Roberto Varquels, Local #89 Richard Vasquez, IBEW Local #441 7 Michael Walker Meq Waters, Waters and Company 8 Mark Wyland, Senator 38th District 9 The following people registered opposition to the project: 10 Danny Adami (phonetic), Esq., Senior Attorney 11 Natural Resources Council and Director of NRDC 12 South California Resources Project Mark Babski, resident of South Orange County Julianne Bradford, resident of Oceanside 13 Guinevare Breeding Craig Cadwallader, Surfrider Foundation, South Bay 14 Chapter Paul Carlton, Sierra Club 15 Julia Chunn-Heer, Surfrider 16 Jerry Collamar, resident of San Clemente Bill Deck, Sierra Club 17 Penny Elia, Sierra Club Denise Erkeneff, resident of Dana Point Rick Surfrider, Director, South Coast Water 18 District 19 Sarah Falden (phonetic), Vice President Program for the California State Parks Foundation 20 Michael Fipps (phonetic), Esq., Staff Attorney Endangered Habitat League 21 Robert Franklin, Huntington Beach Surfrider Chapter Paul Gracey, Sierra Club Graham Hamilton, Chairman, Surfrider Los Angeles 22 Chapter Chris Hardwick, Aloha Kai Research Foundation 23 Ray Heinstra (phonetic), Associate Director of 24 Orange County Coast Keeper Patricia Holloway, resident of San Clemente 25 Bill Holmes, Sierra Club

# 1 APPEARANCES: (CON'T) 2 PUBLIC FORUM NONGOVERNMENT ORGANIZATIONS 3 The following people registered opposition to the project: 4 5 Drew Irby, Board Member Trout Unlimited South Coast Chapter Ryan Johnson, Staff Accountant, Surfrider 6 Foundation 7 Dale Kewitz, resident of San Clemente Mohamedali Mukadam, Accountant, Surfrider 8 Foundation Andy Paulson (phonetic), Principal Geomologist 9 (phonetic) Robin Pozniakoff, resident of Laguna Beach Goeff Rizzie, resident of Anaheim 10 Stephanie Seka (phonetic), Surfrider Foundation 11 California Policy Manager Robert Siebert, resident of Orange 12 Jack Skinner, resident of Newport Beach Nancy Skinner, resident of Newport Beach 13 Dan Sylbern (phonetic), the Nature Habitats League Teresa Tiff, resident of Dana Point 14 Bill White, Esq., CEQA Dan Young, Trout Unlimited 15 16 -000-17 18 19 20 21 22 23 24 25

		8
1	INDEX	
2	Dama	
3	Page Proceedings Opening Remarks 9	
4	Adjournment 306	
5	Certificate of Reporter 307	
6		,
7		ì
8		
9		
10		
11		
12		
13		:
14		
15		
16		
17		
18		
19		
20		
21		
22		
23		2
24		
25		
1		

#### PROCEEDINGS

WEDNESDAY, MARCH 13, 2013

9:28 A.M.

(Heretofore noted, for the record, proceedings were recorded prior to but not requested to be transcribed.)

### AGENDA: ITEM NO. 8

CHAIRMAN MR. MORALES: Now, the next item is probably what most of you are here for. That's Item No. 8. We're, in a second, going to take a short break to kind of tally up our speaker request cards and figure out what we're going to do about those proceedings. But before going into that, I did want to make certain to the extent that folks may not know, on Friday, we issued an order of proceedings. And I'll get into this in a little more detail.

But there will not be any final action or a vote taken at today's hearing. And the -- in short, the reasons are the issues that were raised by both sides in the past few week weeks, primarily relating to CEQA. But today we are going to go forward and take all the testimony and public participation on the other issues. And -- uh -- we are looking forward to that. But we are going to have certain procedures in place, given that a number of folks that -- that we have here. And do our best to -- to accommodate everyone.

1 So, we're going to take a five-minute break. 2 Please do not leave and expect that it's going to be a ten-minute break, because it will be five minutes. 3 4 you. 5 THE PUBLIC EN MASSE: (Laughter) . 6 7 (Heretofore, five-minute break commenced 8 9:30 a.m. Proceedings resumed 9:39 a.m.) 9 CHAIRMAN MR. MORALES: Come to order. 10 Now, I understand that -- that the folks 11 outside are having a -- a bit of a hard time hearing us. So -- I'll ask -- I will do my best to speak into the 12 13 microphone. And I'd ask that our presenters and -- and our 14 board, if we have a question, try and -- and do the same, so that the folks outside are able to hear almost as well as 15 16 those of you there are inside. 17 We are now moving on to Item No. 8. And this 18 is with respect to the State Route 241 Extension -- sort of 19 extensive to something -- (inaudible) -- called. So, this is 20 the time and the place for the public hearing on a tentative 21 order, No. R9-2013-007. And it is in relation to waste 22 discharge requirements for the Foothill/Eastern 23 Transportation Corridor Agency. And, specifically, with 24 respect to the 241 Tesoro Extension Project. 25 The purpose of this hearing is for the board

1 to hear testimony and comments about the tentative order. 2 The first staff, to the applicant, TCA and from those 3 affected by or interested in the proposed permit and issues that concern the permit. And, on this past Friday, we issued 4 an order of proceedings setting forth the order of 5 6 proceedings for this side and allocating blocks of time. 7 That may be modified somewhat, in part, by agreement between 8 the -- the TCA and the NGOs. Because I believe there were some travel issues for NGO folks, due to the -- the fire. 9 10 So, the TCA may -- it will likely go first, after our staff. 11 Now, we've also established a time certain for elected officials to speak. And that's at 1:00 p.m., for any 12 elected officials that want to address the Board. 13 14 out that notice. We have received comment cards. the extent any of the -- the comment cards list elected 15 officials, we have tried to segregate those and -- and hope 16 to hear from those folks. 18 Okay. Now, I wanted to repeat, again, that 19 there will be no final action on this tentative order, at this meeting. It will occur at a future board meeting. And 20 21 we will notify all interested persons and -- uh -- you know, publicly notice, once that meeting is set. I can fairly 22 confidently let you know that it will not be next month. 23 24 Because we've got two days of very full 25 proceedings, already, on another major item. But it will be

at some point after that. Hopefully, soon, after that. But we will let you all know.

Now, we have a -- a large crowd today. And we've received comment cards. Thank you for submitting those. After we hear from staff, the TCA and the coalition will begin taking comments from the members of the public. We may do that before the elected officials. And it may begin after the elected officials.

If we do begin with more comments, before, we will take a break at 1:00 o'clock to hear from the elected officials. We're going to hear from as many of you as possible, today. But we've got, roughly, 200 comment cards, so far. And we'll get more, during the day.

And while we typically allow three minutes, per comment, that's not gonna be possible today, simply due to the volume. We do have signups for position sheets outside. So, if you are interested in stating your position, there are a couple of ways of going about it so that it is in the record. One is by putting your name and stating the position that you -- that you take, on those sheets. We will look at them all.

The other -- what we'd like you to make is, if there are any of you that have come and are in agreement with fellow speakers and you want to get together -- because, say there are ten of you and you all agree wholeheartedly on a

```
1
    position, you can get together. One person can speak and
 2
    say, "I'm speaking on behalf of the following ten
 3
    individuals." And that will extend the amount of time that
    we give you to present. That will have to be adjusted, of
 5
    course. But the way things stand, given the total number
    we've got, you'll have, roughly, a minute and a half to --
 6
 7
    and -- to speak publicly, which isn't a whole lot of time.
 8
    So, the -- to the extent you can coordinate amongst and
 9
    between yourselves to minimize the number of public speakers,
    the more we'll actually be able to hear from you all
10
11
    individually. Okay?
12
                   Now, we will have staff going outside, once we
13
    figure out who all of our public speakers are going to be.
    And they will advise the next ten speakers, in order, with --
14
15
    (inaudible). So, if you are outside, you will know in
    advance of when your time to speak is. So, that will be
16
17
    helpful, in not having folks crowd in and thinking they need
18
    to to make sure they don't miss they're opportunity to speak.
19
              So, at this point, we're going to begin our
    presentations. But, before hearing from staff, I want to
20
    address any preliminary matters. Are there are any board
21
    members that will either need to make disclosures concerning
22
    -- (inaudible).
23
24
              BOARD MEMBER (MR. ABARBANEL): (Raise of hand).
25
              CHAIRMAN MR. MORALES: Dr. Abarbanel.
```

```
BOARD MEMBER (MR. ABARBANEL): I'd like to disclose
 1
    that I am -- am a member of the Sierra Club, which has
 2
    submitted along with other people, commentary -- (inaudible).
 3
               CHAIRMAN MR. MORALES: Yes.
 5
               BOARD MEMBER (MR. ANDERSON): I also have a
    disclosure. I was on the board of Flamingo (phonetic) --
 6
 7
    (inaudible) -- force. And I worked extensively with
    Endangered Habitat League on the acquisition of 70 acres
 8
    known as "Bridges 7 from LaNar (phonetic) for Conversation."
 9
10
    I did not receive any income on this. It is unrelated to
11
    this item.
12
              CHAIRMAN MR. MORALES: Thank you, Mr. Anderson.
13
              STATE BOARD STAFF COUNSEL (MS. HAGAN):
14
    Mr. Chairman?
15
              CHAIRMAN MR. MORALES: Yes, ma'am.
              STATE BOARD STAFF COUNSEL (MS. HAGAN): May I ask
16
    both of the board members to confirm, assuming it's their
17
18
    belief, that they can be fair and impartial and consider only
    the facts in the record when making a decision on this
19
20
    matter?
21
              BOARD MEMBER (MR. ANDERSON): Yes.
22
              BOARD MEMBER (MR. ABARBANEL): Yes.
23
              CHAIRMAN MR. MORALES: Thank you.
24
                   And with that, I'd like to request that the
25
    Water Board Staff come up to make its presentation.
```

1 (Pause in Proceedings 9:47 a.m.) 2 3 CHAIRMAN MR. MORALES: And, again -- not "again." 4 5 Thanks for telling me. 6 But, before we do begin, remember the 7 proceedings are being transcribed. Some of us have the 8 tendency to speak very quickly. So, for the sake of our 9 court reporter, let's not try to rush too much. It's going to be a long day (nod of the head). 10 11 NORTHERN WATERSHED UNIT (MR. BRADFORD): (Nod of the head). 12 13 Good morning, Mr. Chairman and members of the board. My name is Darren Bradford. I'm an environmental 14 15 scientist for the Northern Watershed Unit. I'm here to 16 introduce Item No. 8, Waste Discharge Requirements 17 No. R9-2013-0007, for the Tesoro Extension (State Route 241) Project. 18 19 Your agenda package includes a revised tentative order, timely submitted comments, response to 20 21 comments report, along with other supporting documents. 22 would like to introduce the team working on development of 23 the tentative order. In addition to myself, there is my supervisor, Kelly Dorsey, senior engineering geologist; David 25 Barker, supervising engineer in charge of surface waters

branch; and Tony Felix, water resource control engineer. 1 At this time, I would like to enter the San 2 Diego Water Board files, regarding the Tesoro Extension 3 Project, into the record for this proceeding. 4 5 The project is an extension of the existing 6 State Route 241 of approximately five and a half miles and is 7 located north of Highway 74 and east of Interstate 5. As you can see, on the map before you, the project is located in 8 this general area. Highway -- (indicating) it will run into 9 10 Cow Camp Road, which will go to Ortega Highway 74. 11 you, it will go into the Highway 5. It goes up. And -- show you where we are. It's in Costa Mesa (indicating). 12 13 The Tesoro Extension Project, shown here 14 (indicating). It's not shown there (whispering). 15 The Tesoro Extension Project, shown here, in yellow (indicating), extends from Oso Parkway to the proposed 16 17 Cow Camp Road, shown here in black (indicating), with 18 possible future off ramps here, at G Street. As you can see, 19 on the left, there's Chiquita Creek (indicating). And on the 20 right of the proposed road is Gobernadora Creek (indicating). 21 Both tributaries to San Juan Creek. 22 The purpose of the Tesoro Extension Project 23 is to provide improvements to the South Orange County 24 transportation infrastructure designed to reduce existing and 25 future traffic congestion on the I-5 freeway and the arterial

network in South Orange County. The area shown here, in red,
are included in the Rancho Mission Viejo Ranch Plan

Development, portions of it which are currently under
construction.

Extension Project includes areas for grading, remedial grading and construction disturbance. In addition to the paved road, associated bridges and interchanges, the construction area includes access roads, areas for material storage, utility relocations and the construction of Best Management Practices also known as BMPs.

The Tesoro Extension Project includes four general purpose travel lanes, two in each direction. Center median is from Oso Parkway to Cow Camp Road is proposed to be revegetated with a native seed mix and will include drainage infrastructure similar to the median shown in this example, which is the exist- (sic) -- which is an existing section of State Route 241.

The median offers future opportunities for bus rapid transit, light rail or additional lanes as traffic conditions warrant. Once construction is complete, CalTrans will assume ownership and maintenance responsibilities for the toll road and the Discharger will be the toll facilities operator. We are currently processing a 401 application for the Cow Camp Road Project. It is anticipated Cow Camp Road

will be constructed by Rancho Mission Viejo and the County of Orange prior to or concurrent with the construction of the Tesoro Extension Project.

This figure shows all of the downstream water bodies, from the impact site to the Pacific Ocean. The Tesoro Extension Project is located, here, adjacent to the Chiquita and Gobernadora Creeks (indicating).

We show the existing portion of 241 and where the project may go through. These creeks are tributary to San Juan Creek, shown here (indicating). The water bodies shown in -- shown here, in red, are the Clean Water Act 303(d) list of impaired water bodies. Lower San Juan Creek is -- is impaired for various constituents, including toxicity, nutrients, DDE and Selenium. The mouth of San Juan Creek, at the Pacific Ocean, is impaired due to bacteria (indicating), as shown here in this area.

The construction of road projects may threaten beneficial uses on-site and down the stream. Road projects increase impervious surfaces and reduce the amount of natural brown surfaces over which percolation of rainfall and other surface water can occur, which increases peak storm water runoff, flow rates and volume. Water quality issues associated with the road project can be detrimental to receiving waters, unless properly designed to incorporate BMPs to control pollutants from storm water and non-storm

1 water discharges, as well as to mitigate impacts from the 2 discharge of fill to waters of the State. 3 The issuance of the Waste Discharge 4 Requirements is necessary to ensure adequate design and implementation of BMPs, appropriate mitigation measures and 5 protection of water quality. 6 7 The existing State Route 241 is a toll road 8 facility owned and op- (sic) -- maintained by CalTrans, with 9 the Discharger operating the toll collection facilities. 10 State Route -- State Route 241 currently extends for 11 approximately 25 miles within the eastern portion of Orange 12 County. It was built in five segments and ends at Oso Parkway. 13 14 Previously, the Discharger proposed a larger 15 16-mile project from Oso Parkway to I-5, near San Onofre. 16 The 16-mile route is shown here in pink and dashed purple 17 lines. All the way from Oso Parkway, which is about right 18 there (indicating). And then all the way down to I-5. 19 The tentative order only applies to the northern most five and a half miles shown here with the solid 20 21 pink line (indicating). That the Tesoro Extension Project 22 shown there in pink. 23 Now, I would like to say a few words about the 24 history of State Route 241. In 2,008, the California Coastal 25 Commission objected to the Discharger's preferred 16-mile

1 route, under the Federal Coastal Zone Management Act, on the grounds that the toll road was not consistent with the 2 3 State's Coastal Zone Management Program. The commission also found that the Discharger had not provided sufficient 4 information to determine whether the project was consistent 5 with policies related to water quality, wetlands, 6 7 archeological resources and greenhouse gas emissions. The 8 Discharger appealed the Coastal Commission's objection to the 9 Department of Commerce, triggering an administrative review 10 process that involved written briefs and arguments by the 11 parties, input from interested federal agencies, tens of 12 thousands of written comments from the public and a day long 13 public hearing in San Diego County.

The Department upheld the Costal Commission's decision. However, they did not limit the Discharger from pursuing another route for its proposed toll road, as long as it is consistent with the Coastal Zone Management Program.

14

15

16

17

18

19

20

21

2.2

23

24

25

The majority of the key issues regarding the tentative order are related to whether the board should consider the potential impacts of the entire 16-mile reach of the proposed toll road during its consideration of the tentative order. The Discharger maintains that the five and a half mile Tesoro Extension Project has independent utility and is needed, even without construction of the entire toll road project south of Cow Camp Road. At this time, the San

Diego Water Board has not received any application for further extension of State Route 241.

This table shows im- (sic) -- (coughing) excuse me.

This table shows the impacts to waters of the State associated with the project. Permanent impacts to waters of the State consist of the placement of fill and construction of project facilities within approximately .40 acres, which includes 5,200 and nin- (sic) -- 97 linear feet of surface waters of the State. Of the .40 acre of impacted waters, .20 acres is wetlands. Temporary construction impacts consist of approximately .24 acres and 1,819 linear feet. All temporary impacted areas associated with the Tesoro Extension Project will be restored to pre-project conditions.

I would like to point out that all of these impacts are to non-federal state -- waters of the State. The United States Army Corps of Engineers determined that the project activities, as proposed, are not within waters of the United States and, therefore, the project is not subject to Army Corps jurisdiction under Section 404 of the Clean Water Act. Therefore, a Clean Water Act Section 401 Certification for the project is not required from the San Diego Water Board. The project is, however, subject to regulation under Water Code Section 13260, which requires that persons

proposing to discharge waste to waters of the State must apply for and obtain Waste Discharge Requirements from the Water Board in order to lawfully discharge. The tentative order serves as individual waste discharge requirements for the project, related discharges of fill to waters of the State.

Under the State's Regulatory Program, the proposed project shall avoid and minimize adverse impacts to the aquatic environment to the maximum extent practicable. For una- (sic) -- for unavoidable impacts, the project must provide for replacement of exees- (sic) -- existing beneficial uses through compensatory mitigation to offset the loss of wetland and aquatic resource functions caused by the project. Compensatory mitigation refers to the restoration, establishment, enhancement or, in certain circumstances, preservation of wetlands, streams or other aquatic resources.

permanent impacts to waters of the State. To compensate for permanent impacts to waters of the State, the tentative order requires 20.31 acres of establishment, restoration and enhancement of aquatic resources. This includes approximately 10,000 linear feet of mitigation. In addition, the tentative order requires 13.55 acres of upland buffer restoration. This amount of mitigation acreage is

substantially higher than what's typically required for similar projects.

At a minimum, 4.05 acres of wetlands will be established, which represents a mitigation ratio of over 15 to 1 for wetland impacts. By comparison, mitigation ratios for similar projects are typically around 3 to 1. The mitigation ensures no net loss and overall net gain of wetland acreage, which is required by the "no net loss" policy. Given the comprehensive approach and large mitigation ratios, it is anticipated that the proposed mitigation will adequately compensate for impacts to water from the State associated with the discharge of fill material.

Compensatory mitigation for permanent impacts to waters of the State is proposed within Chiquita Canyon.

The picture before you shows the general location of the two proposed mitigation areas, outlined by black dashed lines.

Mitigation Area A, (indicating) shown here, near Tesoro High School. And Mitigation Area B, (indicating) right there.

You can also see in the slide, a current -- a current section of State Route 241, which ends at Oso Parkway. And you'll -- uh -- and the proposed Tesoro Pro- (sic) -- uh -- Extension Project will go right through, approximately, here (indicating).

Mitigation Area A is a 15-acre area, adjacent

```
1
    to Tesoro High School, located along Chiquita Creek and one
 2
    of its tributaries. Wet meadow, mule fat scrub and southern
    willow woodland will be established and enhanced in this
 3
    area. Mitigation Area B is an 18.86 acre area within the
 4
    Upper Chiquita Canyon Conservation Area, which is the
 5
    headwaters of Chiquita Creek. 10,300 and 25 linear feet of
 6
 7
    ephemeral drainage will be established and restored.
 8
    Mitigation Area B will also include establishment of Southern
 9
    Sycamore Riparian, restoration of Live Oak and Elderberry
10
    Habitat and over 13 acres of perennial grassland buffer.
              CHAIRMAN MR. MORALES: Okay.
11
12
              BOARD MEMBER (MR. ANDERSON): You mind if we ask
13
    you a question?
14
              NORTHERN WATERSHED UNIT (MR. BRADFORD): Sure.
15
              BOARD MEMBER (MR. ANDERSON):
                                            Is that any
    different, in the "B," that was within the conservation area?
16
17
              NORTHERN WATERSHED UNIT (MR. BRADFORD): "B" is in
18
    the conservation area.
19
              BOARD MEMBER (MR. ANDERSON): Yeah. And it kind of
20
    looks like it's already established. How would you think
21
    these -- (inaudible)?
22
              NORTHERN WATERSHED UNIT (MR. BRADFORD): Uh-h-h --
23
    the conservation area?
24
              BOARD MEMBER (MR. ANDERSON): No.
                                                 The -- uh --
25
    this -- the wetland where -- that you said establish and
```

```
1
    restore -- (interrupted)
 2
              NORTHERN WATERSHED UNIT (MR. BRADFORD): There's a
 3
    conservation easement. And it's part of the conservation
 4
    area. But the establishment is actually creating waters.
 5
    So, right now, it's a -- it's a meadow that's being grazed by
 6
    cows and stuff. And they'll go in and create -- create water
 7
    habitat -- (interrupted)
 8
              BOARD MEMBER (MR. ANDERSON): So -- so, the
 9
    conservation area kinda owns them. It's, like, this is a
    mitigation bank where they're current --
10
11
              NORTHERN WATERSHED UNIT (MR. BRADFORD): Not
12
    technically a bank. It's like a housing conservation
    easement -- (mumbled). But it has discharge alone --
13
    (mumbled) -- current.
14
15
              BOARD MEMBER (MR. ANDERSON): Thank you, Mr. --
    (mumbled).
16
17
              CHAIRMAN MR. MORALES: Now, Mr. Bradford, I must
   now say can you speak a little more into the microphone for
18
19
    the folks outside? Appreciate the presentation. I don't
20
   want them to miss it.
21
              NORTHERN WATERSHED UNIT (MR. BRADFORD): Okay.
22
   Okay. Thank you.
23
                   Next, I would like to discuss three key
24
   requirements of the tentative order: construction storm water
25
   BMPs, post-construction BMPs and mitigation monitoring and
```

reporting. First, are "construction storm water BMPs." 1 2 Construction activities associated with the proposed 3 discharges of fill may threaten beneficial uses on-site and The Discharger must apply for and obtain 4 downstream. 5 coverage under the Statewide Construction Storm Water Permit requires the Discharger to develop and 6 implement a storm water pollution prevention plan to control 7 storm water and norm- (sic) -- non-storm water discharges and 8 prevent spills. 9 1.0 Second are post-construction storm water BMPs. 11 The tentative order require the Discharger to incorporate and 12 implement BMPs to control storm water discharges that can -that occur after construction of the project. 1.3 The Tesoro 14 Extension Project includes the construction of new pavement 15 that adds approximately 100 acres of impervious surfaces. 16 previously discussed, the addition of impervious surfaces 17 increases the peak storm runoff flow rate and volume. 18 mitigate these impacts, the Discharger must implement their 19 Runoff Management Plan and ensure that project post-20 construction BMPs meet applicable requirements in the 21 CalTrans Statewide Storm Water NPDES permit; South Orange 22 County Draft Hydromodification Plan; and the Draft Model Water Quality Management Plan. 23 24 Finally, the tentative order requires a final 25 Habitat Mitigation and Monitoring Plan be submitted by June

14, 2,013. The final mitigation plan will be released for 1 public review and comment before the mitigation plan is 2 3 approved by the San Diego Water Board. Based on comments received, the Executive Officer will determine if there is a 5 need for a board hearing to consider approval of the Mitigation Plan. Mitigation site monitoring and reporting 6 will be required, annually, for a minimum of five years or 7 8 until all long-term performance measures -- measures 9 identified in the mitigation plan have been met. Long-term 10 maintenance is required beyond the minimum five-year mitigation and monitoring program. The Discharger will be 11 responsible for managing the mitigation sites, in perpetuity, 12 13 to ensure the long-term sustainability of the resources. The tentative order was released for public 14 15 review and comments on January 17th of this year. 16 response to a request for an extension of the comment period, the deadline for submission of comments was extended from 17 February 18th to February 25th. Additionally, after 18 19 consultation with the Board Chair, late written comments was 20 received by March 1st, 2,013, were added to the administrative record. You can see, on this table, the 21

and -- and did not include specific or substantive comments

breakdown of letters in support and against the project.

majority of the comment letters submitted are from letters

25 regarding the tentative order.

22

23

Over 700 timely submitted comments regarding the tentative order were received from the Discharger, various stakeholders, elected officials, organizations and several hundred private citizens. General and technical comments received by February 25th, 2,002- -- (sic) -- -13, are addressed in the Response to Comments Report included in the supplemental agenda package.

Responses to CEQA comments have not been included in the Response To Comments Report because they are

Responses to CEQA comments have not been included in the Response To Comments Report, because they are still being evaluated. Over 1500 comment letters was -- were received from February 25th, 2,013 to March 1st, 2,013. We have received approximately 4,000 additional comment letters, since March 1st. These have not been admitted to the administrative record, at this time.

Included in your agenda package is the revised tentative order, supporting -- supporting Document No. 17.

The tentative order has been revised to address some of the substantive comments received by the first comment due day.

Additionally, we anticipate more changes will be made to the CEQA portion of the tentative order once our evaluation is complete.

The key issues raised in comment letters reviewed to date are: Compliance with CEQA, Post-Construction Best Management Practices and Compensatory Litigation. And I will discuss each key issue, individually.

Next slide.

1

4

5

6

8

9

10

11

12

13

14

15

16

17

18

19

20

21

22

23

24

25

2 The Save San Onofre Coalition, a broad based 3 coalition of environmental nongovernmental organizations claims that the Discharger failed to submit a valid final CEQA document that the San Diego Board can rely on in considering the adoption of the tentative order. 7 Discharger arques, in rebuttal to the coalition's claims, that the final subsequent Environmental Impact Report certified by the Discharger complies with CEQA and meets all requirements for the San Diego Water Board to adopt the tentative order. The Discharger also argues that the recent addendum to the final SEIR further documents that the Tesoro Extension Project will not have any significant impacts beyond those evaluated in the final SEIR. At this time. staff and counsel need additional time to evaluate CEOA comments and compliance; prepare responses to the CEQA issues; and draft revised or additional findings as appropriate for inclusion in the tentative order. The Discharger suggested language to clarify that the design of Post-Construction Best Management Practices must meet CalTrans standards and not the standards in the South Orange County Draft Hydromodification Plan and Draft Model Water Quality Management Plan. The Environmental Habitats League expressed concerns that the project will limit the transports of coarse

grain sediment to receiving waters. Water Board staff have 1 reviewed these issues and determined that Post-Construction 2 3 BMPs must be designed to comply with both Statewide CalTrans Storm Water Permit and the South Orange County 4 Hydromodification Plan and Model Water Quality Management 5 Compliance with these standards will included 7 consideration of the project's effect on coarse grain 8 sediment transport and design standards that will meet applicable coarse grain sediment transport requirements. 9 10 Comments were received regarding the need for 11 public review of the Final Habitat Mitigation and Monitoring 12 Plan, as well as adequacy. In order to address these 13 concerns, the revised tentative order requires the mitigation plan to be released for public review and comment for a 14 15 minimum of 30 days. Timely comments received will be 16 considered prior to the Water Board's approval of the Final 17 Habitat Mitigation and Monitoring Plan. As previously discussed, the Executive Officer will determine if a board 18 19 hearing is necessary to approve the mitigation plan. Additionally, we received requests from the 20 21 Discharger and Rancho Mission Viejo to make changes to the Conservation Easement and Financial Assurance Sections of the 22 23 Tentative Order to address inconsistencies with procedures 24 and legal agreements currently in place. The tentative order 25 was modified, as appropriate, to address these

inconsistencies.

1

2

3

4

5

6

7

8

9

10

11

12

1.3

14

15

16

17

18

19

20

21

22

23

24

25

In summary, this project proposes to construct a five and a half mile toll road that will impact non-Federal waters of the State. These impacts will be mitigated at a vary (sic) -- a very high ratio through establishment and restoration projects consistent with Water Board standards. To address the storm water effects of the project, the tentative order will require the Discharger to meet the BMP standards in the CalTrans Storm Water Permit, the South Orange County Draft Hydromodification Plan and the South Orange County Draft Model Water Quality Management Plan. In agreement with the March 8 Board Chair Order of Proceedings Memo, staff recommends that the San Diego Water Board begins the public hearing to receive testimony and comments and postpone action on the tentative order to a later meeting.

This concludes my presentation. I'm available to answer any of your questions. Thank you.

(Pause in proceedings 10:11 a.m.)

BOARD MEMBER MS. KALEMKIARIAN: Yes, I have a couple of questions. You stated that this -- the level of mitigation was higher than is usually required. Why is that?

NORTHERN WATERSHED UNIT (MR. BRADFORD): Why is it

```
higher?
 1
 2
              BOARD MEMBER MS. KALEMKIARIAN:
                                              (Nod of the head).
 3
              NORTHERN WATERSHED UNIT (MR. BRADFORD): When our
 4
    project to get to the process -- uh -- when a -- when a
 5
    project wants to get through the projects, quickly, then we
    recommend proposing a -- a goal standard of mitigation. And,
 6
    in this case, the -- the Discharger has brought forward a
 7
 8
    system concerning -- (mumbled) -- mitigation plan.
 9
              BOARD MEMBER MS. KALEMKIARIAN: So, this wasn't a
10
    level requested by the staff.
11
              NORTHERN WATERSHED UNIT (MR. BRADFORD): No.
12
              BOARD MEMBER MS. KALEMKIARIAN: It was by the
    Discharger.
13
              NORTHERN WATERSHED UNIT (MR. BRADFORD): They --
14
15
    they brought that type of -- (mumbled).
16
              BOARD MEMBER MS. KALEMKIARIAN:
                                              Okav.
17
                   And then you stated that -- uh -- "in
    perpetuity," which to the lawyers here is a phrase which gets
18
19
    our attention. Who monitors that? Who monitors their in
20
    perpetuity obligation? Is that the obli- (sic) -- is the
21
    Discharger, in that case -- is it the county that's going to
22
    be responsible? The TCA? Who's responsible in perpetuity
23
    and who's gonna monitor that?
24
              NORTHERN WATERSHED UNIT (MR. BRADFORD): Well, if I
    remember correctly, there was two mitigation types, A and B.
25
```

```
1
    One is going to be part of a larger conservation --
 2
    (unintelligible) -- associated with Rancho Mission Viejo
 3
    Ranch Plan and that has conversation easement. And there's a
 4
    ranch preserve third party that will manage that third
    area -- (inaudible).
 5
 6
              BOARD MEMBER MS. KALEMKIARIAN: Go 'head.
 7
              NORTHERN WATERSHED UNIT (MR. BRADFORD): Is that --
 8
              BOARD MEMBER MS. KALEMKIARIAN: Go 'head.
 9
    speak closer.
10
              NORTHERN WATERSHED UNIT (MR. BRADFORD): Oh, and --
11
    and -- uh -- the other area, Mitigation B, the Discharger
12
    will be in charge of managing that. I think CalTrans will
    eventually take over.
13
14
              THE PUBLIC (UNIDENTIFIED): And some nonprofit
15
    speak of the increase. It will transfer to the --
16
    (inaudible)?
17
              BOARD MEMBER MS. KALEMKIARIAN: And, so, who -- who
18
    is to provide oversight, to those, to -- since they're
19
    eventually nonprofits. Sounds like they would be.
                   Who -- who -- who checks the --
20
21
    (unintelligible) -- if it's being done properly?
              NORTHERN WATERSHED UNIT (MR. BRADFORD): Well,
22
23
    they're -- they were required to consign with the permit.
24
    and -- and by the report, up until -- I believe it was the
25
   performance standards. But in perpetuity, after that, there
```

```
1
    will be no more reporting. There will only be -- if we
    discover an issue or someone reports an issue.
 2
 3
              BOARD MEMBER MS. KALEMKIARIAN: So, it's up to them
    to kind of self-monitor?
 5
              NORTHERN WATERSHED UNIT (MR. BRADFORD): Yes.
              EXECUTIVE OFFICER MR. GIBSON: May I address --
 6
 7
              MR. THORNTON: We're -- we're number --
 8
    Ms. Kalemkiarian, Robert Thornton --
 9
10
                    (Simultaneous speech; unintelligible.)
11
12
              STATE BOARD STAFF COUNSEL (MS. HAGAN): Excuse me.
    Can you speak into the microphone, please.
13
14
              MR. THORNTON: Can I suggest, we're -- we're
15
    prepared to address the issues that you're raising here.
    about ongoing monitoring, the management of conservation, et
16
    cetera, in some detail.
17
18
              BOARD MEMBER MS. KALEMKIARIAN: Great.
                                                      I will look
19
    forward to it.
20
              NORTHERN WATERSHED UNIT (MR. BRADFORD): It's --
21
    it's all stated in the Habitat Mitigation Monitoring Plan,
22
    long-term management plan, which we have not reviewed yet.
23
   Some of those questions are not -- (mumbled).
24
              NORTHERN WATERSHED UNIT (MS. DORSEY): Just -- just
   to clarify. Kelly Dorsey, from The Water Board.
25
```

environmental groups.

1.7

Board.

We've even helped design (unintelligible), to see what was the best way to construct this roadway to satisfy all the input that TCA has communicated. We have provided a very open process. And later, during the presentation, I'll go into more of the Cow Camp mitigation. But, for now, we'd like to turn it over to Dr. Paul Bob to talk about the Hydromodification Water Quality Ensure Program.

CHAIRMAN MR. MORALES: Thank you, ma'am.

MR. BOB: Thank you, Valerie.

Thank you, Board Chair and Members of the

Can everyone hear me, back there? All right. I'll try to talk loud.

My name is Paul Bob. I did take the oath, earlier on. And I'm the engineering manager for The Tesoro Extension Project.

The TCA have completed an extensive analysis for hydromodification and water quality control under Tesoro Extension Project. This analysis included the completion of a baseline and proposed condition hydrology study, a geomorphic evaluation of the receiving channels, a channel stability adjustment, a continuous flow simulation and the development of a mitigation program to match pre- and post-

1 construction flows during curves for a range of 2 geomorphically significant flows. The state of the science 3 hydromodification and water quality program has been developed, based on these analysis, and will be implemented 4 5 as part of this program. 6 Before I go into the water quality measures 7 proposed for the project, I would like to discuss a report prepared by ESA PWA, which prepared a -- is the review of the 8 Tesoro Extension Waste Discharge Requirement Application. 9 This report was prepared for the Endangered Habitat League 10 11 and is only five pages attached and does not include any 12 analysis or calculations to support their conclusions. I 13 would like to point out some gross inaccuracies that were found in the report that make the concru- (sic) -- conclusion 14 completely unreliable. 15 16 The report, as we see here in their Figure 2, 17 focuses on Wagon Wheel Canyon as an example of how the 18 project will have an impact on the supply of coarse sediment 19 to receiving waters. Then, Figure 2, shown here (indicating), of their report, it purpror- (sic) -- purports 20 21 to show the head water channels of Wagon Wheel Channel, in 22 relation to the Tesoro Extension Project footprint which is

As can be seen on this exhibit, which is the topographic map of the area, Wagon Wheel Canyon is a large

shown in yellow on the figure.

23

24

25

drainage and, most likely, a good source for bed load
material. It is fair to conclude that placing a road in this
canyon could result in a reduction of coarse sediment supply
to receiving waters. The Tesoro Extension Project, however,
does not do this. It does not impact the head waters of
Wagon Wheel Canyon, as ESA PWA claims. And the reason for
this is very simple and straightforward.

The Tesoro Extension Project is not located within Wagon Wheel Canyon, as can be seen. The project is located about a mile south of Wagon Wheel Canyon. And none of the project footprint is even in -- within -- within the Wagon Wheel Watershed. And it is separated, as shown here in the red polygon, by a large ridge line from the Wagon Wheel Watershed.

Only a small percentage of the project, which is shown here in purple, would even be within the Gobernadora Watershed. The unlimited amount of impervious surface introduced into this watershed and the accompanying BMPs that will be part of Tesoro Project will avoid adverse modification. Uhm -- mis- (sic) -- mislocating the project effectively makes the conclusions of the ESA PWA report highly suspect, considering that the impact identified in Wagon Wheel Canyon are nonexistent and those at Kinyata (phonetic) Gobernadora are negligible.

The area presented in the ESA PWA Figure 2 --

1 (indicating) and it's shown here in yellow, it is actually located completely within an area slated for future 2 development as part of the Rancho Mission Viejo Development Plan. A development that was approved and moved forward -as I already talked about -- via a settlement agreement, with many of the same environmental groups that opposed this project. One of the parties that entered into the settlement agreement is ESA PWA's client, the Endangered Habitat League. A primary reason for the environmental group settlement with the ranch is because the development plan, under that settlement agreement, underwent a rigorous regulatory process; including preparation of a special area management plan or a SAMP, which was done through the EPA and the Army Corps of Engineers.

3

4

5

6

7

8

9

10

11

12

13

14

15

16

17

18

19

20

21

22

23

24

25

The Ranch's Plan and The Ranch themselves are a good stewart of the land. As part of their development program, The Ranch encompasses over 23,000 acres. 17,000 of those acres are to remain as open space. And -- and part of that, where they proposed their development, was evaluated within the SAMP.

Now, ESA and PWA was also instrumental in studying and determining how best to assure that The Ranch Plan Development and support infrastructure, such as the road, avoided, minimize and fully mitigated hydromodification impacts.

In fact, the ESA PWA prepared The Baseline
Geomorphic and Hydrologic Conditions Report for the Rancho
Mission Viejo Development Special Area Management Plan. This
report set out tenants that were followed in planning the
ranch to assure that potential hydromodification impact of
all plan development would be avoided and minimized to the
maximum extent practical and fully mitigated. The baseline
report specifically states that the soil and geologic
characterization in the drain's analysis will be used to
support citing and design recommendation for suspific (sic)
for a specific project, such as the location of structures,
basins and roads.

management plan documents, they were used by the Army Corps of Engineer (sic) and the EPA to select what is known as the "B-12 Alternative," which is The Ranch Plan that is presently being development (sic) and was determined by the Corps and the EPA to be the least environmentally damaging practicable alternative. This selection was made only after their consideration of all aquatic water quality hydromodification impact that would be associated with this alternative. This exhibit, here, shows the B-12 Alternative and the associated planning areas. It also shows the roads, which are the lines in black, that were -- would be incorporated into this development plan. The SAMP concluded, on an overall basis,

that B-12 Alternative is consistent with the SAMP tenant.

This alternative is not expected to result in significant impacts. The B-12 Alternative A would protect all of the major sources of coarse sediment, indeed focus development on areas generating fine sediment.

The B-12 Circulation System, which is the roads that support the plan, would be just as -- (clearing throat) -- would be consistent with the sub-basin recommendation. The Army Corps of Engineers selected the B-12 Alternative in conjunction with the APA (sic) -- EPA as the least environmentally damaging practicable alternative.

Now, if I focus in from that B-12 Plan on the area where the Tesoro Extension is located, it could be seen that the project effectively overlays the proposed circulation system for the plan. So we see now, in green, the proposed Tesoro Extension footprint and how it overlays the proposed Ranch's road plan.

Now ESA PWA, while working for the developer, was part of the technical team that determined the R and B plan, including the planned regional arterial road located in the same place as the Tesoro Extension and would have similar BMPs that would avoid, minimize and fully mitigate hydomodification impact in such a sufficient manner that would declect (sic) -- declare the LEPA (phonetic). This same plan did not result in significant, adverse or

unmitigated impacts on receiving waters. 1 PWA's current 2 report does not reference that tetnal (sic) -- that technical team's finding, even though they were part of that team. 3 4 They did -- also did not reference that team's conclusion of 5 "no significant impact." 6 ESA PWA was, however, sufficiently satisfied 7 with the results of the SAMP process that, at a CASQA conference -- and "CASQA" stands for the California 8 9 Association of Storm Water Quality Agency. At a proceedings (sic) at their annual conference, Jeffrey Haltiner, from ESA 10 PWA, did a talk and presentation about the work that they did 11 for the Rancho Mission Viejo Development Plan and counted it 12 13 as a model for hydromodification management. 14 In the presentation, ESA, they (sic) -- PWA 15 showed how they evaluated the underlying soil property and 16 placed the proposed development in low infiltration areas as 17 a means to review this hydromodification. By placing the Tesoro Extension alignment within the planning areas and 18 19 along the alignment of The Ranch Plan arterial, TCA has 20 mirrored the SAMP process that ESA PWA participated in. 21

The technical team for the SAMP, including PSA
-- uhm-m-m -- that -- that PSA was a part of drew conclusions
that simply cannot be reconciled with ESA PWA's current
report. And this called the report into serious question,
particularly, since it's -- it is clear that ESA PWA did not

22

23

24

25

understand all the facts of the Tesoro Project. Such as, which watershed did project actually -- (unintelligible) -- in, versus those watersheds like black -- Wagon Wheel Creek, that would not even be touched by the project.

So, now that I have touched on some of the mischaracterizations about what we are not doing on the project, let me describe to you what we are doing on the project. And that is the state of the science best management practices.

What is listed on this slide is the water quality and hydromodification control standards that will be employed on the project. It is important to note that CalTrans owns and operates the road, once it is open.

CalTrans and TCA will monitor post-construction BMPs with the goal to be responsive to the data that is collected.

Since the project is part of the highway system, it will be designed to meet, one, The State Water Board adopted CalTrans statewide NPDES and this board permit scan; two, the statewide general construction permit; three, the Draft South Orange County HMP; and then, finally, the South Orange County model WQMP. As part of our compliance program for the WDRs, additional technical studies will be submitted to confirm compliance with all of these conditions of the WDRs.

Now, one of the water quality features that

will be incorporated into the project is a porous overlay. 1 2 porous overlay reduces splashing from the under side of vehicle, as shown in the photo, as you see -- and it depends, 3 4 I guess, on where you're sitting. But on the -- on the side of the photo where you're -- the pavement is a bit darker, 5 that has the porous overlay. Versus the other side -- on the 6 7 other side of the K rail, that is a lighter color. You can see all the splash that is coming up from those vehicles. 8 9 When you have a porous overlay, it reduces that from occurring. So, the porous overlay is an innovative 10 11 roadway material that allows the rainfall to seep into the porous layer and flow along its boundaries with the 12 13 underlying conventional pavement to the edge of the roadway. This high tech surface improves drive ability in wet weather 14 15 through reduced splash and spray and reduces risk of hydroplaning. It also reduces highway traffic noise. 16 17 what we're interested in, it reduces water pollution. 18 Now, a study was performed by the University 19 And what's shown here is, when a porous overlay 20 was installed on a highway between the rainy seasons of 2,004 21 and 2,005 -- so, that's where the red arrow is pointing 22 (indicating). Before the '05 season, you can see there was a large amount of total extended solids coming off of the 24 road. Once the overlay was put in place, the TSS reduced 25 significantly -- not only for that one year, but for a long

period of time afterwards. And then the total -- looking at the total suspended solids is an excellent indicator for measuring pollution from highways. And because it -- because it measures both metal and other solids and to see the porous pavement have this much production is very significant. And that's why we're employing it within our roadways.

1

2

3

4

5

6

7

8

9

10

11

12

13

14

15

16

17

18

19

20

21

22

23

24

25

Another state of the science BMP that will be used on the Tesoro Extension is a sand filter. Now, mitigation between the California Department of Transportation and the Natural Resources Defense Counsel, Santa Monica Bay Keeper, the San Diego Bay Keeper and the United States Environmental Protection Agency resulted in a requirement that CalTrans develop a Best Management Practice Retrofit Pilot Program in CalTrans District 7, which is Los Angeles; and District 11, which is San Diego. The objective of this program was to acquire -- acquire experience in the installation and operation of a -- wide range of structural BMPs for treating storm water runoff from existing CalTrans facilities and to evaluate the performance and cost of these devices. A study team made up of representatives from the parties to the lawsuit, their attorney, the local VETRA (phonetic) Control agencies and outside technical provided oversight of the retrofit program. Now, the result of this program are very positive and sand filters was rated up to the top, coming out of this program.

And inside, the quote from the NRC, et al., states that:

you very much.

"The Austin and Delaware sand filters provided substantial water quality improvement and produced a very consistent relatively high quality effluent. TCA has worked hard to incorporate the state of the art water quality features into the design of the Tesoro Extension Project. Those organizations that are truly interested in water quality protection should apply these efforts."

I'm now going to turn this back over. Thank

MS. HALL: Thank you, Paul.

I'd like to spend a few minutes going over our proposed Compensatory Mitigation Program for this project.

The Tesoro Extension Project is probably a comprehensive mitigation program that goes beyond focusing on one specific habitat type. As in all of the TCA's mitigation, we base our mitigation on the entire eco (phonetic) system approach, offset and minimize impacts to all species. Our approach not only includes the wetlands and Markarian (phonetic) Creeks as an enhancement, their Austin split (phonetic) includes upland species and grassland buffer areas.

Since receiving our board's approval of 2,011

State of California Regional Water Quality Control Board San Diego Region

## EXECUTIVE OFFICER SUMMARY REPORT March 13, 2013

ITEM:

8

SUBJECT:

Waste Discharge Requirements: Foothill/Eastern Transportation Corridor Agency, Tesoro Extension (SR 241) Project, Orange County (Tentative Order No. R9-2013-0007) (Darren Bradford)

PURPOSE:

To consider adopting Tentative Order No. R9-2013-0007, Waste Discharge Requirements for the Foothill/Eastern Transportation Corridor Agency (F/ETCA), Tesoro Extension (SR 241) Project, Orange County (Tesoro Extension Project)

RECOMMENDATION:

Adoption of Tentative Order No. R9-2013-0007 is recommended.

KEY ISSUES:

- 1. The Save San Onofre Coalition, a broad-based coalition of Orange County environmental nongovernmental organizations (NGOs), claims that F/ETCA failed to submit a valid final California Environmental Quality Act (CEQA) document that the San Diego Water Board can rely on in considering the adoption of the Tentative Order. F/ETCA argues, in rebuttal to the Coalition's claims, that the Final Subsequent Environmental Impact Report (FSEIR), certified by F/ETCA complies with CEQA and meets all requirements for the San Diego Water Board to adopt the Tentative Order. F/ETCA also argues that the recent addendum to the FSEIR further documents that the Tesoro Extension Project will not have any new significant impacts beyond those evaluated in the FSEIR.
- 2. The Save San Onofre Coalition asserts that F/ETCA's Report of Waste Discharge (ROWD), submitted in the application for the Tentative Order, fails to address the requirements of the 2011 Southern Orange County Hydromodification Management Plan (HMP). F/ETCA asserts in response that the Tesoro Extension Project will comply with the hydromodification requirements of

the recently adopted Caltrans statewide storm water permit (Order No. 2012-0011-DWQ, NPDES No. CAS000003) which were developed specifically for state highways.

3. The Save San Onofre Coalition argues that given the complexity of the Tesoro Extension Project, the multiplicity of technical and legal issues, and the alleged late availability of key documents, today's hearing should be converted to a workshop. The Coalition also argues that the hearing to consider adoption of the Tentative Order, should be held at a location in San Diego County. F/ETCA argues in rebuttal that the San Diego Water Board has made all of the key documents available for public review in a timely manner. F/ETCA also asserts that because the Tesoro Extension Project is located entirely within Orange County, today's hearing in Costa Mesa is the appropriate forum and location and the San Diego Water Board should move forward with considering adoption of the Tentative Order.

#### DISCUSSION:

### **Project Description**

F/ETCA proposes to construct the "Tesoro Extension" Project," an approximate 5.5 mile long limited access highway extension of the existing State Route (SR) 241 from its current terminus at Oso Parkway to the future Cow Camp Road immediately north of SR-74 in Orange County. This extension will be operated as a toll road, as are the existing portions of SR-241. The purpose of the Tesoro Extension Project is to provide improvements to the south Orange County transportation infrastructure that will help reduce existing and future traffic congestion on the Interstate 5 (I-5) freeway and the arterial network in south Orange County. F/ETCA is the Tesoro Extension Project sponsor overseeing construction and is also the California Environmental Quality (CEQA) lead agency for the proposed Project. Upon opening of the Tesoro Extension roadway, the California Department of Transportation (Caltrans) will assume ownership of the roadway facility and responsibility for roadway maintenance. F/ETCA will be the toll operator for the roadway and maintain tolling equipment.

The Tesoro Extension Project site is tributary to Cañada Gobernadora Creek, Cañada Chiquita Creek, and

June 19, 2013 Item No. 9 Item No. 9 Item No. 9 Supporting Document No. 1 March 13, 2013

associated tributaries in the San Juan Creek Watershed (Supporting Document No. 1). Through a process of avoidance and minimization of impacts to these surface waters, F/ETCA avoided all impacts to federal jurisdictional waters and as a result is not required to obtain a Clean Water Act section 404 permit from the U.S. Army Corps of Engineers for the Tesoro Extension Project.

### Overview of the Tentative Order

Tentative Order No. R9-2013-0007 (Supporting Document No. 2) will, if adopted, establish waste discharge requirements for the discharge of waste attributable to the Tesoro Extension Project to waters of the State, pursuant to Water Code section 13260 et. seg. The Tentative Order was released for public review and comment on January 17, 2013. In response to a request for an extension of the public comment period by Shute, Mihaly & Weinberger LLP on behalf of Save San Onofre Coalition, the deadline for submission of comments on the Tentative Order was extended from February 18, 2013 to February 25, 2013 (Supporting Document No. 3).

Construction of the Tesoro Extension Project will result in the discharge of fill to 0.64 acre of waters of the State. including 0.40 acre (5,297 linear feet) of permanent impacts, of which 0.20 acre are wetlands. To compensate for unavoidable impacts to wetland and non-wetland waters of the State, F/ETCA proposes 20.31 acres (10.316) linear feet) of mitigation and an additional 13.55 acres of upland buffer restoration. The Tentative Order finds that this level of compensatory mitigation is sufficient to offset the adverse impacts to waters of the State attributed to the Tesoro Extension Project considering the overall size and scope of the impacts.

The Tesoro Extension Project includes the construction of new pavement and various related structures which add approximately 100 acres of impervious surfaces. The increase of impervious surfaces will reduce the amount of natural ground surface over which percolation of rainfall and other surface water can occur, which increases the peak storm runoff flow rate and volume. The Tentative Order requires implementation of a runoff management strategy to prevent impacts to aquatic resources through Best Management Practices (BMPs) and incorporation of

various project design features for erosion control, and water quality treatment. These BMPs and design features include a pipeline network and flow splitters to route runoff flows to treatment BMPs which include sand filters. biofiltration swales, and extended detention basins. The Tentative Order also requires that post construction BMPs provide for the capture and treatment of the 85<sup>th</sup> percentile. 24-hour storm event from 100 percent of the added impervious surfaces and compliance with the South Orange County Hydromodification Plan (HMP) and the draft Model Water Quality Management Plan (Model WQMP) for South Orange County.

The Tentative Order includes, in Attachment B. a detailed Information Sheet that sets forth the principal background information and facts, regulatory and legal citations, references and additional explanatory information in support of the requirements of the Tentative Order. (Supporting Document No. 2)

#### Save San Onofre Coalition Comments

By letter dated February 6, 2013, Shute, Mihaly & Weinberger requested, on behalf of the Save San Onofre Coalition, that the San Diego Water Board postpone consideration of the Tentative Order until F/ETCA has identified the route for the entire Toll Road project and analyzed its environmental impacts in an environmental impact report, as required by CEQA (Supporting Document No. 4). The Save San Onofre Coalition is a broad-based coalition of Orange County NGOs that includes: Surfrider Foundation, Natural Resources Defense Council, Endangered Habitats League, Sierra Club, California State Parks Foundation, Sea and Sage Audubon Society, Laguna Greenbelt, Inc., Audubon California, California Coastal Protection Network, Defenders of Wildlife, WiLDCOAST-COSTASALVAjE, and Orange County Coastkeeper. Shute, Mihaly & Weinberger submitted additional comments on behalf of the Save San Onofre Coalition by letters dated February 22, 2013 (Supporting Document No. 5) and February 25, 2013 (Supporting Document No. 6) expressing various concerns with F/ETCA's CEQA documentation submitted in the application for the Tentative Order.

The Save San Onofre Coalition's fundamental claim is that the San Diego Water Board cannot rely on the 2006 South

Supporting Document No. 1

March 13, 2013

Orange County Transportation Infrastructure Improvement Project (SOCTIIP) FSEIR certified by F/ETCA or a recent addendum to the FSEIR submitted by F/ETCA, to satisfy CEQA's requirements in adopting the Tentative Order. The project described in the 2006 SOCTIIP FSEIR document was to construct a limited access highway (Toll Road), approximately 16 miles long, extending from the existing SR-241, south from its existing southern terminus at Oso Parkway, to I-5 in the vicinity of Trestles Beach at the Orange County/San Diego County border line. The Coalition asserts that the San Diego Water Board cannot rely on the 2006 SOCTIIP FSEIR or the addendum because the project described in that document was found by the Coastal Commission and the U.S. Department of Commerce to violate the Coastal Zone Management Act due to the impacts of the Toll Road (the last four miles of which ran through San Onofre State Beach) on the coastal zone. The Coalition also maintains that the San Diego Water Board may not consider the environmental impacts of the Tesoro Extension separate and apart from those of the Toll Road project as a whole. The Coalition further asserts that F/ETCA is seeking to piecemeal the environmental review of the Toll Road project (i.e. the project described in the 2006 SOCTIIP FSEIR) in violation of CEQA by moving forward with the first phase of the project (i.e. the 5.5 mile long Tesoro Extension Project) without analyzing the impacts of the entire project-or identifying the proposed route of the Toll Road.

By letter dated February 15, 2013, the Endangered Habitats League (EHL), an NGO member of the Save San Onofre Coalition, submitted comments (prepared by ESA PWA for EHL) regarding the hydromodification impacts of the Tesoro Extension Project. EHL claims that, while the ROWD application for the proposed Project appears to address the flow control portion of the HMP, it does not address the bedload preservation portion of the HMP. EHL asserts that receiving waters will experience a reduction in bedload that would negatively affect beneficial uses and that the project's proposed mitigation does not properly address these anticipated impacts (Supporting Document No. 7). Additionally, by letter dated February 25, 2013, Hamilton Biological submitted comments regarding the Tesoro Extension Project Habitat Mitigation and Monitoring Plan at the request of EHL. The Hamilton Biological comments relate to absence of survey results for the San Diego Cactus Wren and the lack of analysis

June 19, 2013 Item No. 9
Item No. 9
Item No. 9
Supporting Document No. 1
March 13, 2013

regarding the Arroyo Toad population in San Juan Creek (Supporting Document No. 8).

### F/ETCA Comments and Rebuttal

By letters dated February 20, 2013 (Supporting Document No. 9), and February 25, 2013 (Supporting Document No. 10) F/ETCA maintains that the 2006 SOCTIIP FSEIR it certified as the lead CEQA agency and provided in the ROWD is valid and that the San Diego Water Board should rely on it in considering the adoption of the Tentative Order. F/ETCA asserts that the Tesoro Extension Project is proposed to be built within the footprint previously analyzed in the FSEIR between Oso Parkway and Ortega Highway (as shown in Attachment A to F/ETCA's February 20, 2013 letter). F/ETCA reports that the operational characteristics and width of the Tesoro Extension Project are the same as analyzed in the FSEIR. F/ETCA also maintains that the February 15, 2013 addendum to the 2006 FSEIR it approved further documents that the Tesoro Extension Project will not have any new significant impacts beyond those evaluated in the FSEIR. F/ETCA also asserts that because the Tesoro Extension Project is located entirely within Orange County, today's hearing in Costa Mesa is the appropriate forum and location for the hearing. Accordingly the San Diego Water Board should reject Save San Onofre Coalition's request for a hearing location in San Diego County. Additionally, by letter dated February 25, 2013, F/ECTA rebutted the February 15, 2013 letter from EHL stating that the Tesoro Extension Project will comply with the hydromodification requirements of the recently adopted Caltrans statewide storm water permit (Order No. 2012-0011-DWQ, NPDES No. CAS000003) which are developed specifically for state highways and specify analysis and mitigation that is compatible with state highway projects. F/ETCA has proposed a change in the Tentative Order to reflect such compliance (Supporting Document No. 11). Based on all of these reasons and other considerations described in its comment letters. F/ETCA maintains the San Diego Water Board should move forward at today's meeting with considering adoption of the Tentative Order.

By letter dated February 25, 2013 (**Supporting Document No. 12**) F/ETCA requested specific modifications to the Tentative Order. San Diego Water Board staff responses to these requested changes and any errata will be included

Item No. 9 Supporting Document No. 1 March 13, 2013

in a supplemental Executive Officer Summary Report. On February 25, 2013 F/ETCA also provided an overview document for San Diego Water Board members describing the water quality and environmental protection measures to be implemented in the Tesoro Extension Project (Supporting Document No. 13).

# <u>Additional Comment Letters Regarding the Tentative Order</u>

By letter dated February 25, 2013 Rancho Mission Viejo requested specific modifications to the Tentative Order regarding the conservation easement and inspection and entry requirements. San Diego Water Board staff responses to these requested changes and any errata will be included in a supplemental Executive Officer Summary Report (Supporting Document No. 14). The San Diego Water Board also received several hundred form letters and over seventy non-form letters from private citizens, organizations, and elected officials in support of the Tesoro Extension Project and one letter against the Project (Supporting Document No. 15). All of these comment letters were timely submitted by the close of the comment period.

### <u>San Diego Water Board Staff Analysis of Comments</u> <u>Received</u>

San Diego Water Board staff are in the process of reviewing the various technical and legal issues raised in the comment letters on the Tentative Order. Written responses to the comment letters are being prepared for inclusion in a Response to Comments document which will be provided to San Diego Water Board members in a supplemental Executive Officer Summary Report and posted on the Board website for review by interested persons prior to today's hearing.

### **LEGAL CONCERNS:**

Some of the legal issues raised by the F/ETCA and the Save San Onofre Coalition are still under evaluation.

# SUPPORTING DOCUMENTS:

- 1. Location Maps (Hardcopy)
- 2. Tentative Order No. R9-2013-0007 with attachments (Hardcopy)
- 3. Notice of Availability (Hardcopy)
- 4. Shute, Mihaly & Weinberger LLP on behalf of Save San Onofre Coalition, Request for Public Comment Period Extension, dated 2/6/2013 (Hardcopy)

March 13, 2013

- 5. Shute, Mihaly & Weinberger LLP on behalf of Save San Onofre Coalition, Additional Comments on Proposed Waste Discharge Requirements, dated 2/22/2013 (Electronic Copy)<sup>1</sup>
- Shute, Mihaly & Weinberger LLP on behalf of Save 6. San Onofre Coalition, Response to Transportation Corridor Agencies Letter dated February 20, 2013. dated 2/25/2013 (Hard Copy)
- Endangered Habitats League, ESA PWA Comment 7. Letter Dated February 15, 2013 (Electronic Copy)
- 8. Hamilton Biological Comments on HMMP, dated 2/25/2013 (Electronic Copy)
- 9. Transportation Corridor Agencies, Response to Shute, Mihaly & Weinberger's February 6, 2013 Request for Extension, dated 2/20/2013 (Electronic Copy)
- 10. Transportation Corridor Agencies, Response to Shute, Mihaly & Weinberger Letter Dated February 22, 2013, dated 2/25/2013 (Electronic Copy)
- 11. Transportation Corridor Agencies, F/ETCA Response to EHL (ESA PWA) Letter Dated February 15, 2013, dated 2/25/2013 (Electronic Copy)
- 12. Transportation Corridor Agencies, F/ETCA Comments - Tentative Order No. R9-2013-0007 (including explanation of edits), dated 2/25/2013 (Electronic Copy)
- 13. F/ETCA State Route 241 Tesoro Extension Project Water Quality and Environmental Measures document, dated 2/25/2013 (Hardcopy)
- 14. Rancho Mission Viejo Comments dated 2/25/2013 (Electronic Copy)
- 15. Comment Letters Regarding Tentative Order (Electronic Copy)

PUBLIC NOTICE:

Notification of this action was sent to the known interested parties via e-mail on January 17, 2013. Tentative Order No. R9-2013-0007 was noticed and posted on the San Diego Water Board website on January 17, 2013.

<sup>&</sup>lt;sup>1</sup> Electronic copies in PDF format can be found on the CD provided with this agenda item.

March 16, 2015

June 19, 2013
Item No. 9
Item No. 4
Supporting Document No. 1

State of California Regional Water Quality Control Board San Diego Region

### SUPPLEMENTAL EXECUTIVE OFFICER SUMMARY REPORT March 13, 2013

ITEM:

8

SUBJECT:

Waste Discharge Requirements: Foothill/Eastern

Transportation Corridor Agency, Tesoro Extension (SR 241) Project, Orange County (Tentative Order No. R9-

2013-0007) (Darren Bradford)

PURPOSE:

To consider adopting Tentative Order No. R9-2013-0007, Waste Discharge Requirements for the Foothill/Eastern Transportation Corridor Agency (F/ETCA), Tesoro Extension (SR 241) Project, Orange County (Tesoro

**Extension Project)** 

RECOMMENDATION:

Staff recommends that the San Diego Water Board begin the public hearing to receive testimony and comments on March 13, 2013 and postpone action on the Tentative Order to a later meeting to allow staff and counsel adequate time to evaluate CEQA comments and compliance, prepare responses to remaining issues, and draft revised or additional findings as appropriate for

inclusion in the Tentative Order.

DISCUSSION:

Comments on the Tentative Order from F/ETCA, Shute, Mihaly & Weinberger on behalf of the Save San Onofre Coalition, Endangered Habitats League, Hamilton Biological on behalf of the Endangered Habitats League, and Rancho Mission Viejo have been previously provided to the San Diego Water Board Members as **Supporting Documents Nos. 4. through 14**. Several hundred form letters and over seventy non-form letters from private citizens, organizations, and elected officials in support of the Tesoro Extension Project and one letter against the Project were also previously provided to the San Diego Water Board Members on disc as **Supporting Document No. 15**. All of these comment letters were timely submitted by the close of the comment period on February 25, 2013.

After the close of the comment period, approximately 5,350 additional comment letters have been received regarding the Tentative Order as of March 7, 2013. In

Supplemental EOSR Agenda Item 8

-2-

March 13, 2013

consultation with the Chair, the San Diego Water Board decided to accept late written comments received by 5:00pm on March 1, 2013 for inclusion in the administrative record for the Tentative Order. Over 1,550 comment letters were received from February 25, 2013 to March 1, 2013. Of the approximately 1,550 letters received, 1,515 were form letters against the Project, 30 were form letters in favor of the Project, 6 were general letters against the Project. Electronic copies of the additional 1,550 comment letters are provided in **Supporting Document No. 16**.

San Diego Water Board counsel is in the process of evaluating and responding to comments in **Supporting Document Nos. 4, 5, 6, 9, and 10** on whether F/ETCA failed to submit a valid final California Environmental Quality Act (CEQA) document that the San Diego Water Board can rely on in considering the adoption of the Tentative Order.

The timely submitted comment letters regarding non-CEQA issues on the Tentative Order include several substantive comments on issues of importance to the Save San Onofre Coalition and others, as well as a number of other comments requesting clarification and various modifications to the Tentative Order (Supporting Documents No. 7,8, 12, and 14). A Response to Comments document and Revised Tentative Order (Supporting Document Nos. 17 and 18) have been prepared to address the comments and concerns in the technical comment letters that were timely submitted. The substantive issues in these comment letters include:

- Discharger compliance with the South Orange County Draft Hydromodification Management Plan.
- Concerns regarding the impacts of the Project on coarse grain sediment (bedload) transport which naturally armors the receiving water stream bed and reduces the erosive forces associated with high flows.
- Comments regarding the adequacy of the Habitat Mitigation and Monitoring Program with regards to Project impacts affecting the Cactus Wren and the Arroyo Toad.
- 4. Several requests for changes to the Tentative Order

Supplemental EOSR Agenda Item 8

-3-

March 13, 2013

made by the Discharger and Rancho Mission Viejo regarding post-construction best management practices(BMPs), compensatory mitigation timing and reporting, conservation easements, financial assurances, reporting requirements, and inspection and entry.

The Response to Comments document addressing these issues and Revised Tentative Order (Supporting Document Nos. 17 and 18) were released for public review on March 7, 2013 and posted on the San Diego Water Board website.

LEGAL CONCERNS:

Some of the legal issues raised by the F/ETCA and the Save San Onofre Coalition are still under evaluation.

SUPPORTING DOCUMENTS:

- 1. Location Maps (Hardcopy)
- 2. Tentative Order No. R9-2013-0007 with attachments (Hardcopy)
- 3. Notice of Availability (Hardcopy)
- Shute, Mihaly & Weinberger LLP on behalf of Save San Onofre Coalition, Request for Public Comment Period Extension, dated 2/6/2013 (Hardcopy)
- Shute, Mihaly & Weinberger LLP on behalf of Save San Onofre Coalition, Additional Comments on Proposed Waste Discharge Requirements, dated 2/22/2013 (Electronic Copy)<sup>1</sup>
- Shute, Mihaly & Weinberger LLP on behalf of Save San Onofre Coalition, Response to Transportation Corridor Agencies Letter dated February 20, 2013, dated 2/25/2013 (Hard Copy)
- Endangered Habitats League, ESA PWA Comment Letter Dated February 15, 2013 (Electronic Copy)
- 8. Hamilton Biological Comments on HMMP, dated 2/25/2013 (Electronic Copy)
- Transportation Corridor Agencies, Response to Shute, Mihaly & Weinberger's February 6, 2013 Request for Extension, dated 2/20/2013 (Electronic Copy)
- Transportation Corridor Agencies, Response to Shute, Mihaly & Weinberger Letter Dated February 22, 2013, dated 2/25/2013 (Electronic Copy)
- 11. Transportation Corridor Agencies, F/ETCA

<sup>&</sup>lt;sup>1</sup> Electronic copies in PDF format can be found on the CD provided with this agenda item.

Supporting Document No. 1

March 13, 2013

Response to EHL (ESA PWA) Letter Dated February 15, 2013, dated 2/25/2013 (Electronic Copy)

- 12. Transportation Corridor Agencies, F/ETCA
  Comments Tentative Order No. R9-2013-0007
  (including explanation of edits), dated 2/25/2013
  (Electronic Copy)
- 13. F/ETCA State Route 241 Tesoro Extension Project Water Quality and Environmental Measures document, dated 2/25/2013 (Hardcopy)

14 Rancho Mission Viejo Comments dated 2/25/2013 (Electronic Copy)

15. Comment Letters Regarding Tentative Order (Electronic Copy)

16. Additional Comment Letters Regarding Tentative Order (Electronic Copy)

17. Revised Tentative Order No. R9-2013-0007 with attachments (Hardcopy)

18. San Diego Water Board Response to Comments (Hardcopy)

STATE OF CALIFORNIA

REGIONAL WATER QUALITY CONTROL BOARD

SAN DIEGO REGION

WEDNESDAY, JUNE 19, 2013

WATER QUALITY CONTROL BOARD

BOARD MEETING ROOM

9174 SKY PARK COURT

SAN DIEGO, CALIFORNIA

MR. MORALES: I will like to call the meeting back to order. It's after 1:00 p.m. so we can take up item number nine on the agenda and this is the time and place for the continuance of public hearing on tentative order number R9-2013-0007, Waste Discharge Requirements for the Foothill/Eastern Transportation Corridor Agency, Tesoro Extension, commonly know as the 241 project.

The purpose of this hearing is for the board to hear testimony and comments about the tentative order from staff, the applicant; Foothill Eastern

Transportation Corridor Agency, or TCA, and those affected by or interested in the proposed permit about issues that concern them.

The board heard from staff representatives for designated parties and other interested person at the hearing that took place on March 13, 2013 in Costa Mesa. The board did not take final action at that hearing. On May 30 the board issued a notice of continuance of the hearing and order of proceedings setting forth the issues that the designated parties and the public could address in their comments to the board, the order of speakers for this item, and allocating blocks of time to staff, TCA, and Save San Onofre Coalition.

As specified in the May 30 hearing notice and order of proceedings designated parties may address any

changes to the order since March 13th, and issues related to CEQA. Now members of the public that were not able to participate in the March 13th hearing in Orange County may generally, but very briefly, comment on the order. Now we do have a list of all of those that you were able to attend, did attend, and those of you that spoke at the Orange County hearing. That hearing was also quite full, but we were able to do a number of things, including log those of you in support and opposed to — to the tentative order. Now as you can see we have a really large crowd today. After we hear from staff, the TCA and the Coalition, we will begin hearing from members of the public, following the Coalition.

Now for those elected officials in the audience, to the extent we were able to identify you from the cards submitted, we'll try and have you speak at that point and then we will also hear from members of the public representing different affiliations and positions, as many as we can hear from today. However, as you can see, we have a lot of folks here and a lot of you have filled out cards and want to speak. Here's what I propose and suggest. We have allocated two hours for the public participation part forum. Generally we give you all three minutes each to speak, but we can't

do it given the number of you that want to speak. have to rachet that down to about two minutes. I know that a lot of you share your position with friends, other groups, members of groups that you belong to, and to the extent they filled out cards and they want to give some of their time to you, we'll give you an extra minute for every person that does that. So you can elect somebody to speak on your behalf, and, please, understand that we do log all of the information so we know, and the record reflects, whether you are in support of or not tentative order. And as many of you have seen there is a sign-up sheet out in the lobby where you can log your positions. We got staff assisting in that respect. We also have staff that have led folks back to our library, which is our overflow room, that accommodates 50-ish folks, and it's already full and it's overflowing. To the extent anybody leaves there, staff will be available to get new people to fill those spots. Back there, however, it's only an audio feed and the projections that we see from the PowerPoints. There is no realtime video type feed for the library, just so you know that. Okay. As I mentioned this is a continuation of the hearing that began on March 13 and we heard from a lot of individuals at that hearing. I want to emphasize that all of the

1

2

3

4

5

6

7

8

9

10

11

12

13

14

15

16

17

18

19

20

21

22

23

24

25

comments received at that hearing are part of the record for this proceeding. So I encourage any of you that may have participated there to please not simply repeat what you may have there, because we do have this issue of time and our constraint.

And largely this hearing today is going to be or should be focussed on several issues. These are the continuation issues from the last hearing, which primarily relate to CEQA. So to the extent there is public participation or comment, and definitely to the extent that there's participation or presentation from interested and designated parties, we expect that they reflect the issues that we have asked to be addressed today and please not go too far astray.

If you haven't already filled out a speaker card, and you are interested in speaking, please fill out a card and get it up to our staff and we'll make its way up here. And, as I mentioned, we will do our best to accommodate those requesting to speak once we get through that portion.

So, finally, I would say that we do have, as you can see, standing room only. Some of you have signs that you may wish to hold up to make your point, that's fine, but to the extent you do that I request that you do it around the perimeters and try to avoid blocking

access or the ability of anybody who might be behind you to actually see what's going on. And this is a reminder to myself and any speakers that come after me that the folks in our overflow room will appreciate it if we speak directly into the microphones, because it's hard for them to hear otherwise. And I'm the only one at fault so far. And one of our board members --

MR. STRAWN: This is a fire and safety issue.

I understand there's double parking out there that's

blocking some of the access. If you're double parked or

you're questionable about your parking you should move

your car because we will have no choice but to call and

have some cars towed. So please be aware of that.

MR. GIBSON: Mr. Chairman, if I can too, on a similar note, we did reserve seating in the front of the room for representatives of TCA's and from the NGO's, included Save San Onofre. I have heard that some of the seats have been taken by others and I would like to ask, if the seats can, that they be made available to those representatives so they can focus on participating in the deliberations today.

MR. MORALES: And that's right and I would the same thing and it's -- it's not to be elitist folks, it's simply a function of the proceedings. The NGO's and TCA representatives are designated parties and along

with staff they will be making presentations. So that's why we reserve the seats for them so that they don't have to, you know, make their way through the large crowds. So please don't take offense, but to the extent you may happen to be in one of those reserved seats, if you can make it available for the folks we reserved it for, that would be appreciated.

So there are just a few preliminary matters but before we get to that I would like to ask if there are any board member's disclosures concerning this item and I will begin because I received, at my office, two voicemails, one from Mr. Castaneda in San Diego, he left no -- no message other than that he was calling in and it would relate to this; and another from Mr. Star, from Orange County, who left a message regarding today's proceedings. I did not return the call. And the message itself will have no impact on the decision I make today in my capacity as a board member one way or another. If there are any other disclosures I will hear them now. I'll just make a general statement about ex-parte communications after.

MS. KALEMKIARIAN: I also, Mr. Chairman, received a call, a voicemail, on my office line, from the representative of the Orange County Business

Council. I believe it was Mr. Star -- I'm not sure --

expressing his support for the project. And it would have no impact on -- on my vote either way.

1

2

3

4

5

6

7

8

9

10

11

12

13

14

15

16

17

18

19

20

21

22

23

24

25

MR. ABARANEL: I also received a voicemail from Mr. Star or Stark -- I'm sorry. I don't remember -from the Orange County Business Council. I did not respond. And, at least in the voicemail, no opinion was delivered from him to me.

I did look at the Orange County Business Council web page. It was beautiful. It looks like it's a good organization that helps a lot of people.

I also received an e-mail from Mr. Castaneda and informed him that unfortunately I couldn't talk to him. And he accepted that.

MR. ANDERSON: I have worked on other projects, mostly relating to the Multi-Species Conservation Program and the Gnatcatcher Habitat with designated parties on both sides of the issue. And that shouldn't influence my decision about this, and I have an open mind about it.

And I also have to mention that, in reviewing the speaker slips, that my college roommate -- or not college -- my college buddy, Michael Lynski, is one of the speakers. And our friendship would not change how I would vote.

MR. MORALES: Okay. Are there any other

disclosures by the board?

Okay. Quick comment on ex partes that the state's ex parte rules did change this past year that, in the future, before any of you all decide to have ex parte contact, please understand that they're only allowable now even with a disclosure requirement with respect to general orders.

This is not a general order. This is a WDR.

So to the extent this -- for your knowledge, that it comes up for you in the future, in situations like this, those types of contacts are, even under the new rules, just impermissible.

MS. HAGAN: Chairman Morales, perhaps all the board members could now make the statement, having heard what we just heard, that they will all make their decisions based on evidence that is in the record and not on any outside communications that were received.

MS. KALEMKIARIAN: This is Sharon Kalemkiarian.

I will make my decision based only on the evidence received.

MR. ABARANEL: Since I didn't receive any information, I hope to receive some now and base my decision on that.

MR. ANDERSON: I will base my decision on the information received and the record.

MR. STRAWN: Nobody called me. So I will make 1 my decision based on the information we will receive 2 3 here. MR. ABARANEL: We'll call you next time. 4 5 MR. STRAWN: Thank you. MR. MORALES: And I, too, will only base my 6 decision on the information received and made part of 7 the record. 8 9 Okay. With that, the order of presentations 10 and time limit is going to be as follows: First we're going to hear from our staff, the 11 water board staff. And that's going to be approximately 12 13 15 minutes. At that point we'll hear from the coalition, 30 minutes. And then we'll hear from TCA for 14 30 minutes. 15 And for you parties, to the extent that you 16 17 want to reserve time for closing or rebuttal, let us know at the beginning of your presentation. We are 18 19 keeping time. And we will let you know once you get to 20 the point where you need to stop in order to reserve the 21 time. 22 And after that we'll go to interested persons and basically greet the public. And as I mentioned, 23 we're going to be shooting for two minutes. 24

I know that's a very brief time, folks. So

25

think about what you want to convey to us before coming up to the mic.

And please, again, if you are part of a group and you have a number of folks in that group that hold the same position, it will be much better for us if you elect a representative that can engage in slightly fuller presentation by taking some of your time.

But we're not going to keep anyone from speaking, but we do have our time constraints.

At the conclusion of those presentations, we may ask staff to respond to our questions or any comments that they happen to have heard during the presentations.

A timer is going to be used. Board members and board council may ask questions at any time throughout the hearing. The time for questions and responses doesn't count against you. So don't worry if you're taking time to respond to our specific questions. It won't eat into your 30 minutes, folks. Or even some of you in the public, if we have questions for, you we may follow up.

So now I'd ask that all persons expecting to testify please stand, raise your right hand and take the following oath:

I'll simply ask you guys to say "I do" when I

1	finish.
2	Do you swear the testimony you are about to
3	give is the truth? And if so, please answer "I do."
4	THE WITNESSES: I do.
5	MR. MORALES: Okay. So with that, let's begin
6	with staff.
7	And all speakers, when you come up to the mic,
8	please state your name and let us know that you have
9	taken the oath. Thank <b>y</b> ou.
10	MR. BRADFORD: Good afternoon, Mr. Chairman and
11	members of the board.
12	My name is Darren Bradford. I'm an
13	environmental scientist for the Northern Watershed Unit.
14	Excuse me one second.
15	I'm here to introduce item No. 9, Waste
16	Discharge Requirements No. R9-2013-0007 for the Tesoro
17	Extension (State Route 241) project.
18	At this time I would like to introduce the
19	San Diego Water Board files into the record.
20	To refresh your memory, the Tesoro Extension
21	Project is shown here by a dashed red line that extends
22	from Oso Parkway to the proposed Cow Camp Road shown
23	here in gray.
24	So here's the existing sections of 241. Here's
25	the proposed Tesoro Extension Project. And here is the
	12

proposed Cow Camp Road.

The purpose of the Tesoro Extension Project is to provide improvements to the south Orange County transportation infrastructure.

As you will recall, on March 13th, 2013, the San Diego Water Board opened a public hearing to consider adoption of the tentative order for the Tesoro Extension Project.

San Diego Water Board members sent written questions regarding the project to TCA and the Save San Onofre Coalition, and responses were received on March 29th, 2013. Those responses have been provided to the board members as supporting documents Nos. 3 and 4 of the agenda package.

Board members also posed questions verbally to staff and TCA during the March board meeting. These questions will be addressed today during staff's and TCA's presentations.

The board continued the public hearing to today's meeting to allow staff and counsel adequate time to prepare responses to the remaining issues, draft revised conditions and/or additional findings as appropriate for inclusion in the tentative order, and to evaluate the comments submitted regarding compliance with the California Environmental Quality Act, also

known as CEQA.

1.1

Since the March hearing, staff evaluated the validity of TCA's CEQA documentation; revised the tentative order in response to oral comments received at the March hearing, written comments and legal counsel's evaluation of CEQA; accepted public comments regarding the latest provision of the tentative order; revised the response to comments report to include responses to CEQA questions; prepared an addendum to the response to comments report to address new public comments; and prepared an errata sheet to address additional changes to the tentative order.

The revised tentative order was released for public review and comment on May 30th, 2013. Written comments were limited to the tentative order revisions and CEQA. Comments received between May 30th and June 7th, 2013 are addressed in the addendum to response to comments report. The addendum has been included as supporting document No. 11 in your agenda package.

The key issues raised are CEQA compliance, sediment supply and hydromodification; and timing of the habit mitigation monitoring plan and the runoff management plan.

I will discuss each key issue individually.

The concerns regarding TCA's CEQA compliance

1 include regional board reliance on potentially 2 inadequate CEQA documentation and issues related to 3 TCA's public participation process. 4 TCA is the lead agency under the California 5 Environment Quality Act for the project. TCA certified 6 a final environmental impact report for the 7 transportation improvement project in 2006. 8 TCA submitted a report -- a report of waste 9 discharge application for the Tesoro Extension Project 10 to the San Diego Water Board in August of 2012. 11 prepared an addendum for the Tesoro Extension Project, 12 and the TCA board of directors approved the addendum and 13 conceptional design for the project on April 18th, 2013. 14 TCA filed a notice of determination with the 15 state clearinghouse stating that there were no new significant effects and no increase in the severity of 16 17 the impact for the Tesoro Extension Project as compared 18 to the project analyzed in the 2006 final EIR. 19 MR. ABARANEL: Excuse me. May I ask a 20 question? 21 MR. BRADFORD: Sure. 22 MR. ABARANEL: What was the project that was 23 analyzed in the 2006 EIR? 24 MR. BRADFORD: It was the Foothill/Eastern 25 Corridor Project. It was a 16-mile road that went from

Oso Parkway all the way down to the 5. 1 MR. ABARANEL: So it was not the project that's 2 in front of us today. 3 MR. BRADFORD: It is not the project that is in 4 front of us today. 5 MR. ABARANEL: Thank you. 6 MR. BRADFORD: The San Diego Water Board, as a responsible agency under CEQA, has relied on TCA's 8 environment impact report and subsequently approved 9 addendum as required by CEQA. 10 The San Diego Water Board, as a responsible 11 agency, has made findings for impact to resources within 12 its responsibility and has incorporated mitigation 13 measures and a monitoring and reporting plan in the 14 15 order. The mitigation measures for the Tesoro 16 Extension Project will reduce impacts to resources that 17 are within the board's purview to less than significant 18 level. 19 San Diego Water Board counsel has reviewed the 20 information submitted in the responses to the board CEQA 21 question and considered the findings and conclusions of 22 the resolution adopted by TCA board of directors. 23 Based on the these and other considerations, 24 San Diego Water Board council has concluded that the 25

CEQA documentation provided by TCA is adequate for the San Diego Water Board, as a responsible agency, to rely upon in considering adoption of the revised tentative order.

The board also received comments concerning opportunities for public participation regarding TCA's CEQA addendum. These comments largely pertain to actions TCA has taken with respect to the project approval and adoption of CEQA addendum.

The board does not have authority over TCA's public participation process used or the manner in which it approves projects.

However, the water board has provided multiple public participation opportunities for this project that included a notice of the proposed order for waste discharge requirements on January 17th, 2013; TCA's addendum and other important information was posted on the website; the board accepted written comments on the tentative order and revisions tentative order; and the board accepted additional testimony at the March board meeting.

And finally, the board will allow for additional testimony at today's board meeting.

Excuse me one second.

Next I would like to discuss concerns regarding

TCA's ability to meet the coarse sediment supply requirements of the Southern Orange County

Hydromodification Management Plan, also known as the HMP.

1.4

Testimony and written comments expressed concern with the project's potential effect on the supply of sediment bed material to Chiquita Creek, Gobernadora Creek and San Juan Creek.

The tentative order was revised to address concerns regarding the coarse bed -- coarse bed material sediment supply by requiring TCA to submit and implement an updated runoff management plan by October 31st, 2013.

The runoff management plan must be prepared and certified by a qualified engineer. And the runoff management plan must clearly indicate the means for compliance with all of the requirements in the HMP, including those regarding coarse bed material sediment supply.

Lastly, concerns were raised regarding the timing of the San Diego Water Board approval of the habit mitigation and monitoring plan and the runoff management plan.

The commenters state that, in order to comply with the Orange County HMP, the site design may need to be significantly altered. Possible changes to the

project may include modification of fill discharge locations, storm water best management practices and grading footprint.

They are concerned that the water board cannot evaluate the project until TCA analyzes the changes needed to meet the requirements in the HMP.

The revised tentative order requires that the updated runoff management plan comply with the Orange County HMP and model water quality management plan.

These requirements must be met regardless of when the runoff management plan is updated and submitted to the water board.

Additionally, should the tentative order be adopted and the Tesoro Extension Project altered for any reason from what is currently proposed in TCA's report of waste discharge, TCA would need to request an amendment to the order. Such an amendment would be publically noticed and considered by the San Diego Water Board for adoption in a public hearing.

Commenters also had concerns that the mitigation plan has been deferred for future public comment. The commenters believed the board should not consider approving this project before the mitigation plan is finalized because doing so may violate the California Water Code and CEQA.

The mitigation measures are not deferred as the comments suggest. Rather, the tentative order requires the mitigation plan to be updated to meet the standards in the order.

The requirements for the mitigation plan, as outline in the section VII and attachment B of the order, describe the standards that the mitigation plan must meet. These standards are specific and enforceable.

In addition, water board staff find that the mitigation required in the order meets the mitigation requirements of CEQA and adequately addresses impacts to water of the state.

MR. ABARANEL: Could you address the enforceability of violating the mitigation plan or its not being sufficient to mitigate the actual discharges.

MR. BRADFORD: Well, there are specific conditions that have to be met by the project when it's implemented. If -- if it wasn't implemented as proposed, then they would be subject to enforcement actions. And that could be a variety of things from our board.

MR. ABARANEL: Suppose mitigation plans are designated and met by TCA, and then I guess Cal Trans takes it over once it's completed, but they don't work.

What happens?

MR. BRADFORD: Then TCA has to come forward with plans to fix what is wrong. Typically it's not the whole mitigation site that has problems. It's the particular section that perhaps they need to assess criteria.

So they have to figure out why it did not meet the set criteria and come up with a solutions to fix those issues.

If they can't, then they have to come up with an alternative mitigation project. So they still have to replace those -- those resources.

MR. ABARANEL: Thank you.

MR. BRADFORD: Since the March hearing, water board staff made revisions to the tentative order for the board's consideration.

These revisions include a requirement to update, certify and implement the runoff management plan; a requirement to develop and implement a monitoring program to protect water quality and assess compliance with the receiving water limitations of the tentative order; and changes to the CEQA findings to acknowledge that the CEQA documentation produced by TCA is adequate for the San Diego Water Board, as a responsible agency, to rely upon in considering the

adoption of the tentative order.

Additionally, in response to public comments and to fix the errors found in the revised order, an errata sheet has been provided to the board as supporting document No. 12.

These changes include correction of the date of the current runoff management plan; correction of errors in the acres of mitigation listed in finding N and in attachment B; and a change to the submittal date of the receiving water monitoring plan to ensure monitoring can begin this rainy season if needed.

As I stated earlier, board members posed questions during the March board meeting. I would like to address those questions now.

The first board member question: Is the TCA a road agency only?

TCA is not a road agency. TCA is a transportation corridor agency. TCA has the legislative authority to construct any transportation improvements within its corridors that are consistent with the Southern California Association of Governments regional transportation plan and the regional transportation improvement program. These —— this includes such transit improvements as HOV lanes, bus lanes and light rail.

The next question is: Who uses State Route 241, and where are they going?

Survey data compiled by TCA documents a diverse group of individuals use the toll roads for a variety of purposes. Approximately 50 percent of the trips on the toll roads are used by individuals commuting from home to work.

The information shown in the tables provides demographic information regarding TCA customers with and without FasTrak accounts. FasTrak customers represent approximately 95 percent of the users of the toll roads.

In 2002 TCA conducted a survey of motorists traveling on the State Route 241 Foothill/Eastern Transportation Corridor. The corridor travel pattern and trip characteristic survey involved patrons who use FasTrak transponders and patrons that pay cash. The survey included both weekday and weekend users of the corridor.

The key findings from these surveys are more than 90,000 trips occur on weekdays between 6:00 a.m. and 7:00 p.m.; trips to and from work comprise 49 percent of the total weekday traffic between 6:00 a.m. and 7:00 p.m.; on weekends personal and recreational uses dominate the purpose of the trips.

The next question is: What is the "roads

first" policy?

In the mid-1980s, the County of Orange, in order to manage the transportations needs of population growth and development, adopted a roads first strategy.

This policy is manifested in the establishment of roadway improvement programs in areas having significant growth and development. The development in an area is tied to roadway construction by a building permit phasing, thereby guaranteeing that roads will be built first.

The next question is: TCA noted in its presentation that there is a 27 percent growth of population forecast by 2035. What is the forecasted growth for public transit during the same time period?

The forecast for the growth in public transit are defined by Orange County Transportations Authority's long range transportation plan and included, by 2035, add approximately 400,000 hours of bus service, which constitutes a 25 percent increase; double the size of the van pull program; increase Metrolink service; and add 750 miles of bikeways to the existing 1,000-mile network.

The next question is: Who will supervise the mitigation sites?

The revised tentative order requires TCA to

identify the party responsible for implementing the mitigation measures identified in the final mitigation plan no later than July 26th, 2013.

Currently TCA proposes to maintain both mitigation sites until performance criteria have been reached, at which time mitigation area A will be maintained and managed in perpetuity by the Ranch Mission Viejo Land Trust. TCA is responsible for the land management of mitigation area B until they designate a third party.

And the final board member question is: How will the project be funded in perpetuity?

The tentative order requires TCA to provide a form of financial assurance that is acceptable to the water board within six months of the adoption of the order. The financial assurance must provide for the acquisition of land required for compensatory mitigation; and the estimated cost of obtaining the conservation easement; the estimated cost of construction of the compensatory mitigation project; and the estimated cost of achieving compliance with the performance measures set forth in the final mitigation plan.

Both water board and the California Department of Fish and Wildlife require financial security to

ensure performance of the mitigation requirements. TCA has prepared draft escrow agreements for the mitigation sites. These agreement will be reviewed and approved by the water board once the mitigation plan has been finalized.

TCA will provide specific information on how they intend to comply with these conditions in their presentation today.

Finally, I would like to clarify an issue that occurred during a presentation at the March board meeting. During the Save San Onofre Coalition consultant's presentation, a representative showed a figure incorrectly showing that the Tesoro Extension Project impacting Wagon Wheel Creek and its headwaters. The consultant confirmed that they erroneously labeled drain A1 as Wagon Wheel Creek in their presentation.

This is the original figure shown at the March hearing misidentifying drainage A1 as Wagon Wheel Creek. As you will see in the next slide, Wagon Wheel Creek is north of the area shown in this image.

So as you can see, this would be the proposed area for the Tesoro Extension Project. This is drainage Al. And you can see it's labeled as Wagon Wheel Creek. So again, that's drainage Al. Wagon Wheel Creek is actually further north, and you will see it on the next

slide.

This slide correctly shows the area of the project, the location of Wagon Wheel Creek and drainage Al. So here's the study area for the Tesoro Extension Project. Here's the actual location of Wagon Wheel Creek. And you can see there is a ridge line that goes through here that separates the project from Wagon Wheel Creek.

However drainage Al is down here. And so the potential impact would be to drainage Al and not Wagon Wheel Creek.

Please note the study area is the area of potential impact for the project. Although drainage A1 is within the study area, it will not be filled as part of the Tesoro Project.

In summary, this project proposes to construct a five and a half mile toll road. To address the storm water effects of the project, the tentative order will require the discharger to meet the BMP standards in the Caltrans storm water permit, the south Orange County draft hydromodification plan and the south Orange County draft model water quality management plan.

Project impacts to nonfederal waters of the state have been avoided and minimized to the maximum extent practical. All remaining impacts to water will

be mitigated at a very high ratio to establishment and restoration projects consistent with and exceeding water board standards.

4.

1.6

Therefore, staff recommends adoption of revised tentative order No. R9-2013-0007 with errata.

This concludes my presentation. I am available to answer any of your questions.

MR. ABARANEL: There is a runoff management plan that is referred to and talks about both -- I'm sorry. I don't have the words precisely in front of me -- both water quality and amount of water.

Could you tell us what is the origin of the additional runoff -- I assume it's the hardscape, but I would like to hear that -- and whether or not there are additional pollutants from the vehicle use of the roadway.

MR. BRADFORD: So they'll -- I don't know if there's additional runoff. But it's concentrated runoff, and it runs off faster as a result of the impervious surface that's created by the road surface.

There are pollutants that will come off the cars as a result of using the road certainly. They have — they have designed post and construction management practices, such as Austin sand filters, bioswales, biofiltration. And they're using a porous

.1,	friction course, I believe it's called, that also helps
2	remove car pollutants prior to discharge of water to the
3	state.
4	MR. ABARANEL: Can you tell us what some of
5	those pollutants are and what what levels are being
6	permitted under this?
7	MR. BRADFORD: I can't specifically state the
8	levels. There will be metals and petroleum products and
9	brake dust and concerns about sediment and particulate
10	from the project.
11	MR. ABARANEL: Do we have some sense of what we
12	expect?
13	MR. BRADFORD: We do. It's in the runoff
14	management plan. The details of that have been reviewed
15	by our storm water staff, and I defer the specifics of
16	that plan to our storm water staff.
17	MR. ABARANEL: We would like to hear some
18	comments on that.
L9	MR. BRADFORD: Would you like to we could do
20	that now or later.
21	MR. ABARANEL: It's up the chair.
22	MR. MORALES: Well, I don't know if we may end
23	up hearing some of that from the further presenters. I
24	think if we don't, we can get that on the back end when
25	we ask for I guess hear follow-up comments if we

haven't heard what we need to. 1 But I've got some questions, and this isn't 2 just for you. This may be more for counsel. 3 I think, after our March 13th meeting, we sent 4 out four guestions for written response that we -- we 5 were supposed to receive responses by March 29th, and we 6 did. Ouestion No. 2 and 3, are those now not an 8 issue given that the TCA filed a notice? 9 And specifically just for the public's benefit, 10 the first question was: How the TCA defines the 1.1 project. That's not my question right now. 12 The second question was: What further 13 approvals does TCA intend to -- to make prior to the 14 15 commencement of construction? And the third question was: What are the 16 consequences for CEQA purposes of the addendum prepared 17 by TCA in February since it was prepared without an 18 associated lead agency project approval or notice of 19 determination. 20 And my understanding is that the notice of 21 determination has been prepared and filed, correct? 22 Yes, Chairman Morales. The NOD MS. HAGAN: 23 was filed on April 23rd. The board of directors of TCA 24 approved the addendum and a conceptual design for the 25

31

1 Tesoro extension on April 18. 2 MR. MORALES: Okay. So then, by them having done that, does that essentially take care of questions 3 2 and 3? 4 5 MS. HAGAN: It -- it -- the --MR. MORALES: It moots 2, and it answers 3? 6 7 MS. HAGAN: Essentially, yes. The approval on 8 April 18th clearly stated what the board of directors 9 was approving and also stated that they contemplated 10 further approvals. And so that essentially covers 11 question 2. 1.2 And as far as question 3, the -- the approval, 13 yeah, it more or less leads to the answer to question 3. 14 MR. MORALES: Okay. Thanks. Thank you. 15 Next up I believe is --16 MS. DORSEY: Chair? Kelly Dorsey over here. 17 MR. MORALES: Oh, hi, Kelly. 18 MS. DORSEY: Hi. How are you? 19 I just wanted to clarify a couple of questions 20 that Henry had -- a couple of the answers that Darren 21 had given. 22 The -- you asked if this -- if this project was 23 the project that was in the 2006. And it wasn't the entire project. It -- but this -- this project was 24 25 covered in the 2006 EIR. And if I'm not correct, please

1	correct me.
2	But that's our understanding, that it was
3	included in that 2006 EIR. It wasn't the entire
4	project. It was a segment.
5	MR. ABARANEL: So let's call 2006 project,
6	project A. This is a subset of project A.
7	MS. DORSEY: Exactly.
8	MR. ABARANEL: If at a subsequent date a
9	project B is brought forward that's different from A
10	MS. DORSEY: Project
11	MR. ABARANEL: project be included in the
12	EIR for project B?
13	MS. DORSEY: Say that again. I just want to
14	make sure I got your so
15	MR. ABARANEL: There was project for which an
16	EIR was prepared and I guess approved in 2006.
17	MS. DORSEY uh-huh.
18	MR. ABARANEL: The present project would appear
19	to be although I don't know whether it's true in
20	detail a subset of project that project. I'm
21	going to call it project A.
22	MS. DORSEY: Yes.
23	MR. ABARANEL: If at some point in the future
24	there is a request for an additional extension of
25	highway 241 that is different from project A, I assume
	32

1. there will have to be an additional EIR. 2 Will that include the present project? 3 MS. DORSEY: I think that would be a question 4 for TCA. I would say that, if there are any projects 5 brought to the board with a report of waste discharge or a 401 certification application, we would have to 6 process it the same way we're processing this one. 7 8 Anything beyond the --9 MR. ABARANEL: I understand that the processing 10 would be according to the rules. 11 The question is: Would the present project be included in any future project because it's only a 12 13 subset of the project that was approved seven years ago. 14 MS. HAGAN: Board Member Abaranel, I think that 15 it would depend on the project description at that point 16 in time. And that project description would then lead 17 to the type of CEQA documentation that would be required 18 for a future project. 19 So some type of environment documentation would 20 be required for a future project. But we're not in a 21 position to evaluate that at this stage because we have 22 the project before us as defined by TCA today. 23 MR. ABARANEL: Maybe I can ask my guestion in a 24 different way. 25 The EIR was prepared for a project of which

1	this is a subproject.
2	MS. HAGAN: The
3	MR. ABARANEL: I'm not that isn't the
4	question.
5	MS. HAGAN: Yes.
6	MR. ABARANEL: I think that was a statement
7	just to warm up.
8	We are being asked to assume that, were the
9	remainder of the original project removed, this
10	subproject has precisely the impact and no more than was
11	covered under the original project from 2006.
12	MS. HAGAN: That's correct. The project that
13	was covered in the environment impact report from 2006
14	and then the subsequent addendum that TCA prepared just
15	this year in April.
16	MR. ABARANEL: Because the original project was
17	larger I have two questions is there any
18	implication whatsoever that, by accepting the EIR from
19	2006, that we are accepting the EIR for the full
20	proposed project from 2006?
21	MS. HAGAN: No. No, there's not.
22	MR. ABARANEL: And my other half of my question
23	is: Since this a subproject I'm not I don't
24	really can't speak to the addendum in detail but
25	why was there not an EIR prepared for this project

1	alone?
2	MS. HAGAN: Because TCA, as the lead agency,
3	determined that this project did not require a
4	subsequent or supplemental EIR.
5	And as the lead agency, they filed a notice of
6	determination stating that, as the responsible agency,
7	we're required to follow the lead agency's determination
8	unless specific criteria are met.
9	MR. ABARANEL: I'm going to translate that.
10	If they say it's okay, we have to say it's
11	okay?
12	MS. HAGAN: Essentially we
13	(Microphone feedback noise.)
14	MR. ABARANEL: I think that it's that one.
15	MS. HAGAN: Our authority, as you know, is to
16	protect water quality and water resources. And staff
17	has made the determination that the documentation
18	submitted by TCA and the project description and
19	approval that they have made for this extension with the
20	mitigation measures that we have included in our order
21	address all those impacts to water quality.
22	So we're not making any specific findings with
23	respect to any other impacts to other resources or other
24	future potential segments.
25	MR. ABARANEL: But their determination assessed

by you to be adequate is a recommendation to the board? 1 MS. HAGAN: Essentially --2 (Microphone feedback noise.) 3 MS. HAGAN: I hope my answer makes more sense 4 than that feedback. 5 Essentially under CEQA the lead agency drives 6 the process. And as a responsible agency, we are bound 7 by the lead agency's document even if litigation is 8 filed challenging the lead agency's approval. 9 And that clarifies things in terms of who is 10 responsible for addressing environmental impacts of a 11 12 project. Our responsibility is to assess the water 13 quality impacts as a responsible agency. And staff has 14 determined that the documentation that we have from TCA 15 for this project description, this 5.5 mile segment, 16 that we have adequate information to make the findings 17 that all impacts to water resources and water quality 18 can be mitigated to a less than significant level. 19 MR. ABARANEL: So if I translate that, the 20 discharger determined that the EIR for the subproject is 21 adequate for CEQA purposes, and that's where we are; we 22 cannot challenge that here. 23 MS. HAGAN: If we felt that their document was 24 not adequate in its treatment of impacts to water 25

1 quality or water resources, we have the discretion under 2 CEQA, and we have the independent authority to 3 condition, approve, deny the project. 4 However, staff feels that the mitigation that 5 is included in the order is sufficient to mitigate. 6 MR. ABARANEL: So that's a staff recommendation 7 then. 8 MS. HAGAN: Yes. 9 MR. ABARANEL: Thank you. 10 MR. MORALES: Any other questions? 11 MS. KALEMKIARIAN: And I apologize if this was 12 answered in the staff presentation. I might have missed 13 it. 14 But are there any concerns at all by staff about the mitigation measure monitoring? 15 16 The one thing that stuck out to me after the 17 last hearing -- and I know Mr. Abaranel and I looked at 18 this little report -- is the fact that it's like the fox 19 guarding the henhouse in terms of who does the review of 20 the mitigation. 21 And I have confidence from what was presented 22 that it it's been well thought out how the mitigation 23 occurs. 24 But, you know, maybe you addressed this, but 25 are we satisfied -- it's funded by one of these

nonprofits. Is this not going to go away? How do we 1 know that the mitigation goes on, that it doesn't just 2 sort of slide away as other things happen. 3 I do have a concern about that. And I think 4 you addressed it, but just a little bit more about that. 5 MR. BRADFORD: Sure. 6 MR. MORALES: Yeah. And --(Microphone feedback noise.) 8 MR. MORALES: Okay. I'll just be really loud. 9 And before you answer that question, I just 10 sort of had follow-up. Because at the last --1.1 (Microphone feedback noise.) 12 MR. MORALES: At the last hearing, yeah, those 13 were questions that we had. And essentially I think 14 staff believes that the mitigation, the scope and what 15 is proposed is appropriate. 16 But our questions went more to the issue of how 17 can we be certain that, once we're long gone and, you 18 know, our grandkids want to go out to that area, that 19 there's still going to be somebody in charge and making 20 sure that it's being maintained appropriately. 21 I think that's sort of the gist of the 22 questions with respect to the long-term monitoring of 23 24 the mitigation. And just a quick comment on -- on the CEQA.

25

1 understanding -- and correct me if I'm wrong -- at the 2 last meeting our concern was with the fact that there 3 was no NOD filed, which potentially would have meant 4 that we would be the, quote, lead agency for CEQA 5 purposes or could be considered that. 6 And generally under CEQA, if a lead agency files a notice of determine, as has now occurred, absent 8 specific situations, we are essentially almost obligated 9 to accept that because it's not our determination to 10 make, it as been made, and we deal with our own segment 11 of the decision making. 12 Is that correct? 13 MS. HAGAN: Essentially that's correct. 14 lead agency filed a notice of determination stating that 15 there were no new impacts to trigger need for a 16 subsequent or supplemental EIR. 17 And that -- that was their determination and 18 their approval when they approved the design for this 19 5.5 mile extension. 20 MR. MORALES: And if they're wrong, it's on 21 them one. 22 MS. HAGAN: It's -- yes. It's their 23 responsibility. 24 MR. MORALES: Okay. 25 MR. ABARANEL: If I may comment to Sharon.

I will later make a suggestion for us to 1 consider that addresses the issue of mitigation and in 2 3 particular failed mitigation. MR. MORALES: Sharon, did you want a comment 4 from staff? Because there's a pending question, so --5 MR. BRADFORD: I can't remember the entire 6 question at this point, but --7 MR. MORALES: Talk to us about mitigation. 8 MR. BRADFORD: So TCA is planning on 9 maintaining the sites until it meets the performance 10 criteria. And that's the most important part. 11 In terms of the fox quarding the henhouse, we 12 13 think that's okay to a certain extent because we're going to have to ensure that the project meets success 14 criteria and sign off at that point that the project is 15 successful and self-staining at that point. 16 We have requirements in the order for TCA to 17 tell us who the third party managers are going to be by 18 July 26. So they've already identified the third party 19 for mitigation area A. But I don't know who the third 20 party will be for mitigation area B. That has to be 21 identified by July 26th. 22 In terms of the financial assurances, they are 23 required by the order to provide that for us in --24 within six months of adoption of the order. So they've 25

1	given us draft documents regarding that that we've
2	turned over to counsel. And within six months we'll
3	have to approve the financial assurances for the
4	project.
5	MS. KALEMKIARIAN: That's helpful.
6	So I guess what I would appreciate is, when
7	whoever from the TCA addresses that, that you give us
8	information about how that financial arrangement goes
9	into perpetuity because that appears to be the problem,
10	is that initially there'll be a dump of money, and then
11	that non-profit or third party starts to struggle, and
12	then it disappears, and there's no longer any
13	monitoring.
14	MR. BRADFORD: Exactly. And HM HMMP is a
15	half-time mitigation monitoring plan is very vague on
16	this point. So I don't have a whole lot of information.
17	So we knew you were going to ask this question.
18	And so I requested TCA to really go into depth and
19	specifics on this particular issue.
20	MS. KALEMKIARIAN: Okay.
21	MR. ABARANEL: Can I ask a follow-up question
22	to Darren.
23	So site No. 2 is not designated for basically a
2 4	guardian for the mediation project until July 26th.
25	What if this board doesn't like who is

1	designated? Does that nullify any action that we take
2	today?
3	MR. BRADFORD: Does it nullify
4	MR. ABARANEL: Suppose we were to approve this,
5	but on July 27th it's revealed to us who is designated
6	for site 2, and we don't like it?
7	MS. DORSEY: It's Kelly Dorsey again.
8	MR. ABARANEL: Hi.
9	MS. DORSEY: Hi. We keep passing the mic
10	around.
1,1	MR. ABARANEL: That's fine.
12	MS. DORSEY: The idea is that, when they submit
13	their mitigation plan, we'll be able to comment their
14	final mitigation plan, we'll be able to comment to them
15	and plus public comment on that mitigation plan. We're
16	going to allow for 30 days public comment on that
17	mitigation plan that will include that information.
18	So there will be ample opportunity for
19	discussion on who the third party is going to be and
20	whether or not we deem that person to be acceptable.
21	Generally, you know, with the other property
22	it's Rancho Mission Viejo Trust, which is a non-profit,
23	and they generally, you know, use agencies that are
24	nonprofits that so that we can separate the
25	responsibility and the money in escrow and financial

assurances away from, you know, the parties that are doing the project.

And like Darren said, TCA can speak more to the details of exactly how they're going to do this. But, you know, we do plan on having a role, in talking with them about these situations, who is going to be responsible.

MR. ABARANEL: What if we come to an impasse and propose party A, and we find party A unacceptable, does that nullify any actions that the board would take today?

MS. DORSEY: I think it would be part of the approving the HMMP process. We wouldn't approve it.

And that -- that would be -- you know, without an approved mitigation plan, I don't know that they could move forward.

MR. MORALES: Right. As I understand this, in today's discussion, even if we did approve it -- unfortunately, it's not the last time we're going to have to deal with this because they will have to come back with a mitigation plan. That's going the require public participation. That would require further approval.

But before they're actually out there shovels into the ground, this all has to be dealt with?

MS. DORSEY: Correct. If the board adopts the item today, then TCA will be required to get us their -their final HMMP, including all of the requirements in the order, by the end of July. As soon as we get that, we'll post it for public -- if we get it -- you know, if they give us the final version tomorrow, we'll put it out as soon as we get it so we can get public comments. And then we'll comment back to TCA on that plan, including the public comments that are appropriate. MR. ABARANEL: I understand, Chairman, the statement all of that will end up back here for approval by the board. MS. DORSEY: I think it states in the order that we will present the information to the executive officer, and he will make the determination of whether

1

2

3

4

5

6

7

8

9

10

11

12

13

14

15

16

17

18

19

20

21

22

2.3

24

25

or not it comes to the board.

MR. ABARANEL: Okay. I have another question. On Page 120 out of 443 --

MS. DORSEY: Of which document?

MR. ABARANEL: Well, I put them all together so I could search them better. Document No. 6. Supporting document No. 6. There's a table, environmental issue and so forth. It's -- I'm sorry. It was much easier to search when I put them all together.

1	MS. DORSEY: Page 100 oh, wait. Are you
2	talking about the addendum to the
3	MR. ABARANEL: No. It's supporting document
4	No. 6. And I maybe it's Page 26 under that.
5	MS. DORSEY: Okay.
6	MR. ABARANEL: There's a table. Table is
7	called "Environmental issues, impacts, analysis." Let
8	me just read the item. All right.
9	It says: While construction activities will
10	result in a slight increase in greenhouse gas emissions
11	during construction, operational emissions during the
12	proposed project conditions would decrease with the
13	no-build conditions by .11 percent during the horizon
14	year.
15	Who made that determination, and what error is
16	that is there in .11 percent, which is a small
17	number?
L 8	MS. DORSEY: If you're talking about
L9	supplemental document No supporting document
20	No. 6
21	MR. ABARANEL: Yes, I am.
22	MS. DORSEY: then I would defer to TCA on
23	that because this is their CEQA addendum.
24	MR. ABARANEL: So we have no position on
25	whether that is correct.

i	
1	MS. DORSEY: I don't see the table that you're
2	referring to
3	MR. SMITH: 324.
4	MS. DORSEY: on the pages that are
5	The document is only 98 pages, James.
6	MR. SMITH: 3-24.
7	MR. ABARANEL: Well, it's table 5 in supporting
8	document No. 6.
9	This number was called out elsewhere, but I
10	couldn't find it elsewhere in my search. So I
11	apologize.
12	But this was actually one of the questions that
13	we asked about AB32. I admit that's air and not water,
14	but it is a liquid.
15	MS. DORSEY: Okay. I've got table I'm with
16	you on table 5 now.
17	MR. SMITH: Air quality starting with
18	construction emissions.
19	MR. ABARANEL: 3-24.
20	MS. DORSEY: Which section? At the bottom?
21	MR. SMITH: 3-24. Last row of the tables.
22	MR. MORALES: It's table No. 5, 326 on the
23	February 2013 environmental analysis, the addendum to
24	the SOCTIIP final SEIR.
25	MR. ABARANEL: Again, this is an EIR. The EIR 46
	1

1 was certified by the discharger and we agreed was okay. 2 Do we know if this is okay? 3 MAIL SPEAKER: We didn't -- we didn't evaluate 4 findings for air quality impacts because that -- those 5 findings are within the responsibility of the lead 6 agency. 7 And as the responsible agency, with our task of 8 protecting water quality, we don't make findings 9 regarding air quality impacts, unless we were the lead 10 for this project, which we aren't. 11 MR. ABARANEL: Okay. Thank you. 12 MR. MORALES: All right. Let's move on. 13 when we get to TCA, you may want to cover those points. 14 But we're not at TCA. 15 We're at Coalition now. 30 minutes. 16 MS. FELDMAN: Good afternoon. My name's Sarah 17 Feldman. I am the vice-president for programs of the 18 California State Parks Foundation. 19 Before I begin, I would like to put the board on notice that we would like to reserve some time for 20 21 rebuttal. 22 This morning I'm here representing the entire 23 San Onofre Coalition, which has worked closely together 24 for nearly a decade to protect San Onofre --25 MR. STRAWN: I'm sorry. How much time do you 47

1 want to reserve for. MS. FELDMAN: Approximately 10 minutes, but 2 we'll give you the exact number in our closing 3 statement. 4 MR. STRAWN: So you want me to let you know 5 when you're 20 minutes? 6 MS. FELDMAN: We have number of people 7 testifying. So were going to take about 20 minutes now 8 9 and about ten later. MR. STRAWN: Okay. 10 MS. FELDMAN: So starting again quickly. 11 I'm here representing the Save San Onofre 12 Coalition, which has worked closely together for nearly 13 a decade to protect San Onofre State Beach. 14 Our coalition is made up of the following 15 groups: California State Parks Foundation, The 16 Endangered Habits League, The Natural Resources Defense 17 Council, Surfrider Foundation, Orange County Coast 18 Keeper, Sierra Club, California Coastal Protection 19 Network, Sea and Sage, Wild Coast, Defenders of 20 Wildlife, Laguna Greenbelt, and Audubon California. 21 Together our groups represent over a million 22 citizens in California. Our members have stood together 23 many times to protect and defend San Onofre State Beach 24

from this destructive toll road.

25

Approximately a thousand people attended the California State Park and Recreation Commission's toll road hearing in San Clemente in 2005. And over 3,000 attended the 2008 California Coastal Commission hearing in Del Mar. 3,000 more were at the Department of Commerce hearing later the same year.

In the years since the 2008 decision of the U.S. Department of Commerce to uphold the Coastal Commission's denial of permission to proceed with building the toll road, our coalition and its members have carefully monitored the evolution of the TCA's efforts to circumvent the Coastal Commission's ruling.

Today those same members have stepped up to the plate once again. Many of them are at this meeting today. Over 100 people are outside. There's 50 more in the overflow room. And in this room now I would like to ask members of the audience who are here in opposition to the toll road to please stand or raise their hands.

Our Coalition has submitted a lot of extensive letters, comments, and we're here again to address you today. Our representatives of our organization will address specific concerns related to the toll road and your upcoming decision.

First and very importantly, we will discuss the proper segmentation of the toll road and its impact on

the larger project and the surrounding area. Next we 1 will talk about protection of beneficial uses. And last 2 3 we will be addressing the procedural issues. Thank you for the opportunity to address you 4 today and for your close attention to the issues raised 5 in our testimony. 6 MR. ABARANEL: Can I ask you a question? 7 MS. FELDMAN: Yes. Of course. 8 9 MR. ABARANEL: I would infer -- I'm asking 10 whether you agree -- that it is your opinion and the opinion of the people you represent that the project 11 before us is not the project; is that correct? 12 MS. FELDMAN: I'm afraid in order to answer 13 that correctly I'm going to have to ask you to rephrase 14 it. 15 MR. ABARANEL: This project goes nowhere near 16 San Onofre. So I have to infer that you would say that 17 the project before us is not, in fact, the project. 18 MS. FELDMAN: Actually, no. And we will have 19 20 testimony coming up right now about the issue of improper segmentation and the relationship of the Tesoro 21 Extension to the entire toll road. I'm going to defer 22 to my colleagues to answer that in more detail. 23 MR. ABARANEL: Okay. 24 MR. WHITE: NOTE: Good afternoon, Chairman 25

Morales and board members.

My name is Bill White. I'm an attorney with Shute Mihaly & Weinberger.

So I'm not surprised that there's been a lot of confusion so far expressed today amongst the board members and your staff as to what this project is.

We have heard on the one hand staff say that this is a separate project that is not project that was studied in the 2006 EIR. We've also heard that, no, it was, but it was a subset or a subproject. Well, you know, which is it? Problem is that TCA has said it's both, depending on which formulation happens to suit them at the time.

So when the question was whether to do -- a new EIR had to be done for project, well, no this is a subset of the 2006 toll road project, so we don't need to do a new EIR.

But when the question came up whether a supplemental EIR that addresses the very substantial changed circumstances that have occurred in connection with the toll road project, not the least of which is this rejection by the Coastal Commission, whether that requires a supplemental EIR to be prepared, no, then it it's a separate project; it's a standalone project.

And every step along the way TCA has re

characterized what this project is to suit their needs. So when they're seeking federal funding for -- with that funding that only applies to a 16-mile connection to the I-5, then it's part of the same project. But when they're asking -- when they're doing eco review for that funding, it's a separate project, standalone, we don't have to look at the impacts.

This is the problem that unfortunately has fallen onto your lap now. As you probably know, since the last time we spoke to you, a lot has happened. The TCA hastily approved the project, the Tesoro extension, but the last time we were here they hadn't even taken action on it.

Subsequent to that, our Coalition members filed a lawsuit challenging that action for some of the reasons I just mentioned: failure to do supplemental EIR. The attorney general also filed a suit for the same reason.

And so we understand that this is a mess that you did not create but that has sort of come to you.

And so -- but there are several ways that you can resolve this.

First, we have heard that your staff feels that you are bound, as the responsible agency, to the determination by TCA, that a supplement EIR is not

required.

I want to say at the outset that we disagree emphatically with that conclusion. We think CEQA is clear. It is true that responsible agencies typically are bound by the lead agency's determination that an EIR for a project is adequate.

But in the realm of whether a supplemental EIR is required after an EIR has been prepared, CEQA is clear that a responsible agency makes that determination independently. And I refer you to section 15050(c)(2) of the CEQA guidelines.

So we think that the regional board can and should require a supplemental EIR for the project that takes into account the entire toll road and the changes that have happened since 2006.

But this -- I want to emphasize this is not the central point that I want to make today. We have made this point to you before. It still stands. But I want to let the board know that there are several other options that allow this board to sidestep that question altogether, the question of deference to the TCA. And that's what I want to focus on now.

The first of those is the board's independent authority under CEQA to make findings prior to approval of a project.

Now, CEQA requires that all responsible agencies, before they approve a project, have to make certain findings. They have -- and these findings have to be made with respect to every significant impact that has been identified for the project, whether it's been mitigated or not.

2.0

And, in fact, with respect to mitigation, you are not at all bound by what the TCA has concluded. You have complete authority and, in fact, an obligation to make an independent judgment as to whether the mitigation for significant impacts is adequate.

Now, it is true that, if impacts are beyond your jurisdiction, you can say so. But with respect to all other impacts that are within -- that relate to water quality or water resources, you have to make that independent finding. Okay?

So that gets back to the question: What is the project in this case?

Well, let's look at the documents. The TCA has given you two documents -- two CEQA documents. The first one is a 2006 EIR. The project described in that EIR and the impacts described in that EIR are the impacts of the Foothill South toll road, the entire project. Okay?

And that EIR concludes, for all its flaws,

which are being challenged in court as well -- but on its face it concludes that there are numerous significant impacts of the toll road, many of which -- very many of which relate to water quality, water resource, things that are within your jurisdiction.

So what's happened since then? TCA has approved an addendum to that 2006 EIR. Now, the addendum TCA has said only relates to this sort of first phase separate project. Is it a separate project? Is it a subset? We don't know. They're saying that all you need to look at is this first phase; forget the rest of the project.

But this addendum itself doesn't tell you what the significant impacts of the Tesoro extension as a standalone project are. All it does is say that the project doesn't change the analysis that was done in the 2006 EIR. And the 2006 EIR, as I mentioned, identifies numerous significant impacts.

So the board is going to -- the board doesn't have any other documentation on which to make its CEQA findings other than the significant impacts identified in the 2006 EIR. So you need to make findings with respect to all of those impacts. And you need to be able to find the mitigation proposed for those impacts is adequate.

Now, in 2008 you looked at this question, and so did the Coastal Commission. And separately, independently, both of those agencies concluded that the TCA had not provided enough evidence to show that there would not -- that the significant water quality impacts of this project would be mitigated.

Nothing has changed since then. So we urge you to use your independent CEQA authority to find that the mitigation measures for the project, which is the only project you have before you, is what's described in the 2006 EIR -- that the mitigations for that project are not adequate.

Now, I just want to take a minute to mention that there's another set of findings under CEQA that you also have to make if you were to approve the project today, which we would urge you not to do.

Those are findings of overriding considerations. And those findings also have to be made for -- with respect to the projects -- all of the project's significant impacts as a whole. So again, all -- the only impacts you have before you are the impacts of the toll road project 2006.

What's very interesting is that the TCA, in approving the Tesoro extension recently, did not make new findings of overriding consideration. Findings of

overriding consideration basically say, notwithstanding significant impacts of a project, there are other important policy considerations at play which justify approving a project with significant impacts.

Well, the TCA did not make new override findings. They relied on their old override findings. Those old override findings all assume that the project will reach all the way to the I-5 and have all the benefits that TCA claims would happen once you have a connection to the I-5.

So if there's anything -- if there was any doubt as to what this project is, I say right there the prove is in the pudding. That is, TCA has not separately found that there's benefit of a standalone project that ends at Cow Camp Road that outweigh the significant impacts. They haven't made any findings at all.

And we think you should -- we don't think those findings can be made, especially in light of what the Coastal Commission has found about the toll road project as a whole.

The second area of authority that would justify you denying this project today is the Porter-Cologne

Act. The board's authority under the Porter-Cologne Act is completely separate and independent from CEQA. You

owe no deference at all to the TCA's conclusions in the  $\mbox{CEQA}$  documents.

And I'll point out, as part of that authority, is board's own regulations require that a description of the project be provided, including -- and this is a quote -- "the purpose and final goal of the entire activity." "The purpose and final goal of the entire activity."

And for all the reasons that we've -- I won't repeat them here, but we have them in our comment letters -- there is just no question that the purpose and final goal of this current project is construction of the Foothill South toll road in its in entirety.

Now --

MR. STRAWN: You're at 20 minutes, just for your information.

MR. WHITE: Okay. Thank you.

It's the board and not the TCA that makes that determination. And we would urge you to conclude that the Foothill South as a whole does not -- there's not sufficient evidence, as you did in 2008, to approve the project.

And finally, very quickly, just -- others will touch on this -- the more narrow issue, the proposed order -- we appreciate that it now requires that the

TCA's R&P comply with the hydromodification requirements of Harsh County.

But it doesn't require the analysis to be done until October. It doesn't require the analysis to even be done before construction starts. The whole purpose of the hydromodification requirements is to -- to -- the very core aspect of them is to first avoid resources -- sensitive resources. Avoid them. That's a design measure. It's not a post-construction measure.

The staff's order seems to think that the only measures that would be at play here are post-construction measures.

We need to know now, before you make the decision, not after you make the decision, what the outcome of that hydromodification analysis is, whether they can meet the requirement; if so, how; and what would be the impacts of the measures that would be required to meet those impacts.

That has to be done now. It's common sense. So we urge you not to enter the morass -- the legal morass of CEQA that TCA has created. There are ample grounds for you to deny the project under your independent authority.

Thank you very much.

MR. MORALES: Okay. Question.

MR. WHITE: Sure. 1 MR. MORALES: In an effort to try and avoid the 2 legal morass that CEQA sometimes creates, I need you to 3 clarify something for me. 4 Is it the case then that -- we're a responsible 5 agency. We're not lead agency. 6 MR. WHITE: That's right. 7 MR. MORALES: Now, is it -- you're saying that 8 we're required under CEQA to make a finding of 9 overriding consideration? 10 MR. WHITE: That's right. All responsible 11 12 agencies are required to make a finding of overriding considerations when a project they're approving has 13 significant and unavoidable impacts, which is what it 14 does, even according to TCA's own documents. 15 Even -- look at the addendum. All the --16 again, all the addendum says is that the significant 17 impacts -- if you look at its -- the chart, you see all 18 the impacts identified in 2006, including significant 19 and unavoidable impacts. And the conclusion is there 20 will be no change from that 2006. 21 So yes, there are a number of significant and 22 23 unavoidable impacts. MR. MORALES: Okay. I'll look to Mr. Thornton 24 25 to enlighten me.

1 MR. WHITE: Thank you. 2 MR. ABARANEL: Mr. White, before you go, I did 3 have a quick question about the agricultural section of 4 the CEQA analysis on the table. 5 MR. WHITE: Yes. 6 MR. ABARANEL: And maybe this could clarify the 7 confusion -- the morass -- the CEQA morass. 8 The impact it has is impacts to farmlands of --9 I'm going to read this to refresh your memory -- unique 10 and/or statewide importance would occur. However, these impacts would occur south of Cow Camp Road, outside of 11 12 the Tesoro extension project study area. 13 So what you're saying now is that we actually 14 have to consider those impacts as part of this approval 15 despite the fact that it's not part of the project 16 that's before us? MR. WHITE: Well, let me say this: We do think 17 18 that you should and have to consider the entire project 19 for various reasons, which we have said before, which is this project doesn't have any independent utility, 20 21 et cetera. 22 But separate from that, it's true that there's 23 a couple of places like the place that you mentioned, 24 maybe one or two other impacts, where the TCA in the

text says these impacts only occur south of Cow Camp

25

Road, and they're not.

But for the most part, if you read -- and I -- I request that you look at the addendum and look at the chart and try to figure out for yourself what impacts are significant or not significant of the Tesoro.

They don't come out and say. I mean it's telling that they don't have a chart that says here are impacts of Tesoro, significant, significant but mitigated, less than significant. There is no such chart.

The only reference they make, except for a couple places in the text, is no different than the 2006 EIR. And that's all you have to go on.

So, you know, if they had wanted to do a separate analysis and treat this project as a separate project and do override findings for this project as a separate project and make separate impact, you know, determinations for this protect, they could have done it. But they didn't, and so you don't have the benefit of that when you're making your decision.

So yes, you do need to make override findings for all the significant impacts of the project.

Any other questions? Thank you, board members.

MS. SECACHEQUIN: Good afternoon, board members. My name is Stephanie Secachequin. I'm the

California policy manager for the headquarters of the Surfrider Foundation.

Today I would like to briefly outline how approval of this project would undermine the hydromodification plan and the recently established MS4 permit. And I saw a bunch of you cringe maybe by mentioning MS4, but there's a great tie-in here.

To do this, I want to underline how -- at least we have humor, right?

I would like to basically underline how they curb certain requirements but most importantly how this fundamentally undermines the spirit and the hard work that went into the MS4 permit and the HMP process.

I think it's really important to remind the audience that both HMP and the MS4 were created on what you -- this board calls a watershed approach. Keep that in the back of your head.

When the MS4 was passed in May, executive officer Gibson said that this was the most profound decision that you would make for the next two decades.

The HMP that was concluded in 2011 was equally forward thinking and carefully crafted by you, your staff. What you did during that process is that you required dischargers to prove how they would protect beneficial resources before, during and after the

64

project. That was a huge milestone for both of those 1 things to go forward. 2 Considering the magnitude of hard work and 3 sound science that went into both the MS4 and the HMP, 4 we believe it's absolutely imperative that these two 5 regulatory frameworks are strongly upheld. 6 In fact, the Save San Onofre Coalition believes 7 you have to ask yourself two questions to determine that 8 you're holding these regulatory frameworks in care. 9 The first is, simply put: How can this board 10 approve a permit before you know the exact implications 11 to beneficial uses. As mentioned before, the TCA does 12 not have to produce documentation until October of 2013 13 14 MR. THORNTON: Point of order, Mr. Chairman. 15 Point of order. 16 I thought the order of proceedings was the 17 San Onofre Coalition and the TCA was limited to two 18 subjects, CEQA issues --19 MR. MORALES: Whoa, folks. 20 MR. THORNTON: There were two subjects in the 21 chair's order of proceeding that the San Onofre 22 Coalition would speak to: California Environmental 2.3 24 Quality Act --MR. MORALES: If you're going to speak, can you 25

1	give him the microphone.
2	MR. THORNTON: I want to clarify because this
3	may relate to our presentation, Mr. Chairman.
4	But we had discussions with your staff. You
5	issued a order of proceedings that you close the public
6	hearing at the end of the full-day hearing in Costa
7	Mesa.
8	MR. MORALES: That's correct.
9	MR. THORNTON: And your order of proceedings
10	could not have been more clear that additional testimony
11	by the Coalition and the TCA was limited to two issues:
12	Number one, California Environmental Quality Act.
13	Mr. White spoke to the CEQA issue. That's fine. Number
14	two, revisions to the tentative order.
15	Point of order, Ms. Secachequin is outside the
16	scope of the
17	MS. SECACHEQUIN: If I could finish my
18	MR. THORNTON: required testimony.
19	I've got a point of order pending here.
20	So our point of order, Mr. Chairman, is that
21	the testimony of the Coalition is outside the scope of
22	your order of proceedings.
23	MS. SECACHEQUIN: And I would just like to say
24	my next sentence, which actually
25	Because the tentative order has not

substantively changed -- because the tentative order has 1 not substantively changed, and because the 2 hydromodification analysis has not substantively 3 changed, and because the TCA doesn't have to produce 4 documentation until October of 2013, our original 5 concerns still remain that hydromodification impacts are 6 7 going to happen. MR. THORNTON: Mr. Chairman, I restate our 8 9 point of order. MR. MORALES: So noted. 10 MS. SECACHEQUIN: So if the -- can I ask you a 11 12 question, sir? If the tentative order analysis of 13 hydromodification has not changed since March, what are 14 we supposed to talk about? It's the same thing. So our 15 16 same concerns remain. MR. MORALES: 17 And --MS. SECACHEQUIN: It's the same thing. 18 MR. MORALES: And I understand that, ma'am. 19 20 But with respect to the hydromodification, it is correct, I believe, to some extent that was addressed in 21 March. And, you know, we were fairly clear. And, you 22 23 know, when I stated --MS. SECACHEQUIN: The tentative order for this 24 time, sir, about the HMP and their hydromodification 25 66

1 analysis is exactly the same as it was in March. And so 2 therefore -- another board member is agreeing with me. 3 I sorry. I just want to point that out. 4 And because it's the same --5 MR. ABARANEL: Ma'am, shaking my head does not 6 mean I'm agreeing with you. 7 MS. SECACHEQUIN: Well, I mean --8 MR. ABARANEL: I just -- let me -- then I have 9 to explain what I'm shaking my head about. 10 Those issues are going to -- we're going to take into consideration when we make our final 11 12 determination. We've already heard them. We're 13 considering them. And they are part of how I will make 14 my decision. 15 MS. SECACHEQUIN: Fair enough. But they don't 16 have to produce documentation until October of 2013 --17 MR. MORALES: Okay. 18 MS. SECACHEQUIN: -- about how they comply with 19 the HMP. That was not the case in March. That's --20 that's part of the new tentative order. 21 But I'll continue. We don't need to talk about 22 them submitting after-the-fact documentation because I 23 think that's fundamentally important for this board to 24 realize that you can't issue a permit by accepting 25 after-the-fact documentation. It's putting the cart

before the horse, is the final point with that. 1 MR. MORALES: Okay. If you want to save some 2 3 time -- how close are they? You're down to about four minutes remaining. So you're into your rebuttal. 4 The times where questions were asked or points 5 6 of order were raised did not count against you. MS. SECACHEOUIN: I'll -- in deference to you 7 and everyone here, I'll finish up. 8 I would just like to remind you that you 9 rejected this application based on the same EIR in 2008 10 except they're relying on their same old environmental 11 documents, and none of those permit an adequate detail 12 change. And we believe that you categorically should 13 14 deny this permit. MR. MORALES: Thank you. 15 MR. FITTS: Good afternoon. My name is Michael 16 I'm staff attorney with Endangered Habitats 17 Fitts. 18 League. 19 Very quickly now, jettisoning my written testimony, the three-part hydromodification analysis 20 that's contained in the HMP explicitly contemplates that 21 design changes would be made based on the result of that 22 23 analysis. The second prong of that analysis is to avoid 24 significant bed material in the site design. Obviously, 25

if you approve a particular design and then require the analysis, the design is part of the permit. You can't go back and unbreak that egg.

So we would respectfully ask that this permit decision be deferred until you receive the required hydromodification analysis. As CEQA impacts -- CEQA implications it's very difficult to make a determination that this project will have no significant hydrological impacts before the analysis that is required to determine those impacts is done.

And it has significant impacts under the Porter-Cologne Act as well where you can't make a determination that beneficial uses will not be impaired -- that is a premise for issuing a permit -- until that analysis is done.

Thank you very much.

 $$\operatorname{MR}.$$  HEIMSTRA: Good afternoon. Ray Heimstra with Orange County Coast Keeper.

To keep it short, we're very concerned about TCA's ability to protect water quality in the immediate project area and the downstream tributaries, which include Doheny Beach at the ocean.

To keep -- once again, to keep it really short, the -- you know, they're required to revise a runoff management plan. That revision is required after --

after this permit, after the consideration of approval.

1.7

That's putting the cart before the horse. We need to see the revised runoff management plan and then review it and make a decision afterwards. So you shouldn't approve the permit today just because of that.

The next thing is allowing the permit to concede without collecting baseline water quality data. It's very important that we have baseline water quality data to make sure that there isn't degradation that's going on.

We can see the problems with that with the 261 where they missed a giant selenium problem that cost us millions of dollars to remediate. Same thing with San Juan.

In watershed there's also more important consequences. We've got endangered species, including abalone, commercial and recreational species that could be impacted by road runoff. And there is just not enough data.

So keeping it really short, I'm sorry, but that's where we're at. Thank you.

MR. NAGAMI: Good afternoon, board members.

Damon Nagami. I'm a senior attorney with the Natural

Resources Defense Council. I'm just here to wrap up

quickly.

Another important reason to deny the permit is that the public has been denied adequate review of the project. TCA has gone to great lengths to evade public input rather than facilitate it.

This egregious behavior violates the letter and spirit CEQA, is completely antithetical to this board's commitment to ensuring public participation in the permitting process.

In closing, we all know what's happening here. This is an improper attempt by TCA to bring back the full 16-mile toll road, which both the Coastal Commission and the Bush administration rejected in 2008 because of a long list of adverse environmental impacts, including impacts to water quality.

For all the reason you have heard, we believe you have the authority and the obligation to deny TCA's application for waste discharge requirements based on its failure to meet water quality standards.

This concludes our initial presentation. We'd like to reserve about five minutes for closing based on the number of questions and answers that were sort of taking up the time that we had.

MR. MORALES: The questions and answers did not eat into your time. We stopped the timer, and they didn't count against you.

MR. AGAMI: When you said that we had gone 20 1 minutes, we had actually gone 15. So I don't know which 2 kind of timer you were using, but I think we were timing 3 exactly. So I'm going to submit that for the record. 4 MR. MORALES: We have been going for close to 5 two hours here. So let's take a three-, four-minute 6 break. Don't go very far, folks. Get your coffee. If 7 you need to make a quick run, do it. 8 MR. GIBSON: Mr. Chairman, if I can, I would 9 like to ask our audience to remember that these are 10 formal proceedings and to be respectful of all the 11 speakers and not to applaud or clap or cheer or 12 otherwise speak over speakers. 13 MR. MORALES: Please take your seats. 14 Okav. We've got our board members here. We're 15 about to start with TCA. 16 But before we do, I went back and looked at --17 at the revisions to the tentative order. And there is 18 some discussion of updated RMPs and section 5 sub C. 19 So while it's not the testimony I was hoping or 20 looking for today, I think we'll let it in, but I 21 definitely am going to allow TCA the opportunity to 22 respond in any way they feel is necessary, given that 23 testimony. 24

But for the members of the public, as I stated

25

at the beginning, the purpose of this proceeding is not just to open it up as a free-for-all. We did want to hear about very specific issues, and those generally pertain to any changes to our tentative order and decoy issues. And I believe the CEQA issues will primarily be dealt with by staff and the designated parties.

So with that, Mr. Thornton.

MR. THORNTON: Thank you, Mr. Chairman, members

MR. THORNTON: Thank you, Mr. Chairman, members of the board.

Robert Thornton on behalf of the Foothill Eastern Transportation --

Once again, Robert Thornton on behalf of Foothill Eastern Transportation Corridor agencies.

We want to express our appreciation to your staff for their hard work and diligence on this proposed tentative waste discharge order and to the board members. I know you sat through a day-long proceeding already in Costa Mesa. And obviously we appreciate your attention to this matter.

But just to remind everyone, we are only talking about the five-mile extension of state route 241. Specifically the responsibility of this agency is with regard to impacts to state waters. We're talking about permitted impacts of this project of four-tenths of an acre in impact.

We have mitigation proposed for this project of 15 to one what your staff referred to in the last hearing as meeting a gold standard for mitigation.

Your typical requirement would be in the order of one to one or three to one. Indeed this board recently approved a 401 certification for Cow Camp Road, which is the southern terminus of this project, with one-to-one mitigation. So we're 15 times what has been required of other similarly situated applicants.

Now I want to respond specifically to the board members' questions regarding mitigation sites.

First of all, I want to say that TCA is extremely proud of their history in mitigation, there commitment to mitigation, how they restored and enhanced over 2,000 acres of mitigation to the course of their project.

With regard to financial assurances, the TCA has built -- financed and built 2.5 billion dollars in regional transportation improvements and has never defaulted on a financial obligation, never. Has never defaulted on an environment obligation, never.

We will -- we are responsible to fully mitigate any permanent and temporary impacts by creating, restoring, enhancing and revegetating per the HMMP. We have detailed performance standards that have been

established with success criteria. We're overseen by both the U.S. Fish and Wildlife Service and the California Department of Fish and Game with regard to the achievement of those performance standards.

And now, because of your jurisdiction, we'll be overseen by your agency with regard to accomplishment of the success criterias of the -- of the mitigation program.

We have a annual monitoring reporting requirement to the resource agencies. Again, state department of fish and wildlife, U.S. Fish and Wildlife Service. And we're obligated, as been mentioned, to provide the water board with an acceptable financial assurance instrument. Indeed an instrument has already been drafted and provided to the board.

Again, we're talking about public agencies that have constructed 2.5 billion dollars in regional transportation improvements. We have demonstrated that we're here for the long term. We've demonstrated a commitment to following through on mitigation obligations. We've never defaulted on an obligation.

Next slide.

There are two specific mitigation sites that have been identified as the mitigation areas for the WDR. One is the -- referred to as mitigation area A

south of Tesoro High School. There's already a funding mechanism in place for this site already approved by the U.S. Fish and Wildlife service pursuant to the Rancho Mission Viejo habitat conservation plan.

There's already a long-term funding mechanism, aside from the TCA's commitment to -- to restoring -- constructing and restoring wetlands in this area.

There's already an existing long-term management plan to be operated by the Rancho Mission Viejo conservancy which has both public representatives and representatives of the Rancho Mission Viejo company.

And again, I think it's noteworthy to comment here, with regard to the adequacy of these measures, the very same groups that are sitting here today opposing these projects approved this same mechanism because they have entered into a settlement agreement with the Rancho Mission Viejo company with regard to this development and approved all these documents.

Next slide.

Mitigation area B, what we refer to as the Upper Chiquita conservation area, this is actually a conservation area that was acquired well in advance of any impact of our projects in the mid '90s. We established a conservation bank in coordination with the fish and wildlife service and the State Department of

Fish and Wildlife were proposing mitigation in that area.

1.

1.2

Again, we demonstrated over the years a commitment. There is already a conservation easement in place that protects this property in perpetuity. And we will certainly follow through and implement the requirements of the tentative WDR to provide an acceptable plan of financial assurances of the TCA's intent, frankly, as -- has been to hold onto this site.

But if at some point in the future we decide to -- to transfer management of the conservation easement to a third party, that would be required to be approved by both U.S. Fish and Wildlife Service, the State Department of Fish and Wildlife and your agency.

So you have a veto power, if you will, on the transfer of authority -- authority with regard to that site.

Now, I want to get into some of the CEQA issues, which is a primary -- supposed to be a primary focus. So a lot of folks here obviously have signs saying "Save Trestles." This project is nowhere near Trestles. It's ten miles away from Trestles. It's seven miles away from Dana Point.

Next slide.

There's been discussion of Cow Camp Road. And

7 I believe some statements have been made in the press and some comments were made by the opponents about 2 connecting to a dirt road. 3 Well, the upper right-hand picture was taken 4 yesterday, Mr. Chairman. That is a picture of Cow Camp 5 Road. It's not a dirt road. That's phase one. Phase 6 two, the construction bid documents are out to bid. 7 We'll be under construction shortly. 8 The picture on the lower-left was taken 9 yesterday. That's a picture of the current status of 10 the Rancho Mission Viejo ranch plan development in 11 what's called planning area one. Ultimately the ranch 12 plan will include 14,000 homes. It will double the size 13 of the City of San Juan Capistrano. So that's the need 14 15 for this project. Next slide. 16 As has already been noted --17 18 MR. ABARANEL: Can I ask a question? MR. THORNTON: Sure. 19 MR. ABARANEL: We heard earlier that TCA has a 20 policy called "roads first." 21 Can you go back one slide. 22 The lower-left looks like road second. 23 MR. THORNTON: Board Member Abaranel, first of 24 all, just a correction. It's actually the County of 25

Orange policy of roads first.

The TCA's project, in fact, are part of that regional policy to have adequate infrastructure in place before the development occurs. Because we all know in this society what happens if you don't develop your infrastructure before the development occurs: the infrastructure never happens.

So that's one of the reasons why it's so critical to approve this extension before that development is in place, so that we do have an adequate regional infrastructure system.

MS. KALEMKIARIAN: But isn't it in place?

MR. THORNTON: Well, first of all, planning

area one is to the west of where our project area is.

But that's one reason it's so critical that we move

16 forward with this five miles.

Because the development is coming, and we're not going to have an adequate regional infrastructure program in place for south Orange County unless we complete the system at least to Cow Camp Road.

MS. KALEMKIARIAN: But I'm confused again.
Because the development is coming before the road, or it's not?

MR. THORNTON: The development is coming. Now, those homes aren't open yet. But the development has

been initiated. And that's why it's so critical that we proceed with the segment.

Next slide.

2.0

We can go beyond this. We've already spoken to this issue.

Next slide.

With regard to the procedural issues that have been raised concerning the TCA's action, it was actually the opponents of the project that came before you in March and said the TCA board has to act first.

Well, we did exactly what the opponents asked us to do. We took the matter back to the TCA board. They noticed the hearing in accordance with the Brown Act. They approved the addendum. And they issued a notice of determination.

Next slide.

There have been multiple opportunities for public involvement. Indeed I dare say there are very projects that have four-tenths of an acre of impacts on state waters that have had the level of public scrutiny that this project has had.

This board should be applauded for the extent -- the extent of public involvement. It obviously had a day-long hearing before. You posted on your website the addendum three weeks before the March

1 hearing. Obviously the opponents submitted extensive 2 comments. 3 There has been a very extensive opportunity for 4 public comment. And there will be additional opportunities in the future both before the TCA and 5 through the federal environment process. 6 7 Next slide. 8 As your staff has indicated, the issue here 9 under CEQA is really quite straightforward and narrow. 10 CEQA could not be more clear, as your staff has 11 indicated, in the addendum response to comments. 12 And this is a quote from your staff report: 13 The water board must presume the EIR prepared by the 14 lead agency to be adequate. 15 That's the California Environment Quality Act. 16 Next slide. There's no grounds to require additional 17 18 environmental documentation. 19 Again, a quote from your staff's findings in 20 the addendum response to comments at Page 3: The water 21 board finds none of the conditions that would require 22 subsequent or supplemental EIR. 23 So there's no basis under CEQA or under law to 24 require an additional environmental documentation. 25 Next slide.

Finally, with regard to the point that was made by Mr. White that litigation has been filed, it is one of the realities in this society that we live in that you can't build anything without a CEQA lawsuit being filed.

But CEQA, again, addresses this very clearly, that your staff indicates appropriately under CEQA:

Even if litigation is filed, responsible agencies are required to presume documents prepared by the lead agency comply with CEQA.

Next slide.

And the CEQA review here has not been piecemeal because there have been four EIRs prepared evaluating extensions of State Route 241 going all the way back to a programatic-level document in 1981; subsequent document from the TCA in '91; and then 2006 subsequent EIR; the 2004 ranch plan EIR, which evaluated both the development and the extension of the state route 241; and of course the 2013 addendum on the Tesoro extension.

Next slide.

As we indicated before in the prior proceeding, the Tesoro extension does not foreclose the consideration of a broad range of alternatives.

 $$\operatorname{\textsc{T}CA}$$  board has made no decision as to whether or how to proceed south of Cow Camp Road. We

will continue the dialogue with the community on that.

Indeed, we spent two years in detailed direct

proceedings with the Save San Onofre Coalition

discussing that very issue, and we're committed to

continuing that dialogue.

Next slide.

As I indicated at the prior proceeding, it is

extremely common in California for large transportation

Go to the next slide.

projects to be phased.

I want to focus on the high-speed rail project. I mentioned this at the last hearing. But this is the largest project in the state. Indeed, it's the largest project in the nation. And guess what? It's being phased. It's being segmented.

It's a project that is designed to run from San Diego to the bay area. But the first phase, the first segment is in the central valley, the segment that shortly will be under construction.

It was evaluated separately under CEQA even though there are continuing controversies and decisions have not been made about the alignment of the project either in Southern California or in the bay area.

MS. KALEMKIARIAN: If you go back a slide please. No, to the map, yeah, and it relates to the

next slide, my question is this, if you're recognizing 1 it's a segment, which I appreciate, of a larger plan, 2 and on your website the whole 241 is still projected as 3 needed and desired and everything by the TCA; is that 4 correct? 5 MR. THORNTON: That's correct. 6 MS. KALEMKIARIAN: Okay. So --7 MR. THORNTON: Let me modify, that's not just 8 the TCA, I mean that's the regional transportation 9 10 industry. MS KALEMKTARIAN: I understand that. 11 Everybody thinks, except for other folks in the room, 12 but there's a lot of people that think it needs to be 13 built all the way to the five. So would you be building 14 this as a segment if you knew today that there would be 15 no further extension? 16 MR. THORNTON: Yes, we would. And that's the 17 documentation that we made in the addendum to 18 demonstrate this project has independent utility that 19 provides substantial traffic benefits independent of a 20 continuation south of Cow Camp Road. That's the 21 determination that TCA has made. 22 MS. KALEMKIARIAN: Okay. So would it be worth 23 the investment you're prepared to commit on the --24 behalf of TCA, that if the future you were not permitted

25

1 to continue, for any reason, whether it was money or environmental impact or anything else, that the 2 investment now in this one extension would be worth 3 4 doing. 5 AUDIENCE MEMBER: You're under oath. MR. THORNTON: Let me answer this way, in 7 reference to the comment from the crowd that I'm under 8 oath, my opinion doesn't make much difference, but the 9 opinion that matters is, frankly, the bond market. 10 bond market, which has to purchase the debt issued by 11 TCA, supported and backed by future toll revenues, that 12 will be the determining factor as to whether they think 13 the investment is appropriate. Not me personally. 14 MS. KALEMKIARIAN: I understand. 15 MR. THORNTON: And I would say over the years 16 -- the TCA has been in business since 1986. Every project that TCA has built has been built in segments. 17 Every project has been successfully financed. 18 19 AUDIENCE MEMBER: That's not the guestion. 20 MR. THORNTON: And so the bond market, the 21 capital market, has made the judgment that projects are worthwhile investing in, and they believe that they're 22 23 worthwhile investing in. 24 MS. KALEMKIARIAN: Your answer -- I understand 25 there's lots of moving parts and the bond market may

1	have to decide. Maybe it won't get built because you
2	won't raise the money. But I guess the problem I have
3	with the concept is on the one hand and I get this
4	problem. On the one hand we have a segment of a larger
5	project which is being described and is being described
6	as a segment to the bond market, I would assume; right?
7	You're telling them that this is the first part of a
8	longer project we hope to eventually build?
9	MR. THORNTON: We would we haven't gone to
10	the bond market for this project yet.
11	MS. KALEMKIARIAN: But when you do it will be a
12	segment of a larger project.
13	MR. THORNTON: But they but they believe
14	me, they will not depend on the revenues from the larger
15	unapproved project to decide whether to purchase the
16	bonds.
17	MS. KALEMKIARIAN: So it would be the revenues,
18	the utility, the approval of the this one segment
19	that will go into the raising of funds to build this one
20	segment?
21	MR. THORNTON: That plus the revenue from the
22	existing facilities.
23	MS. KALEMKIARIAN: Obviously. But not from the
24	stuff that's not built.
25	MR. THORNTON: There will be very few investors

that would expect revenue from future facilities that are not yet permitted.

MS. KALEMKIARIAN: If you come back to this board, which I fully expect will happen, frankly, in another couple of years and say, we're ready now to --we want to do the next segment. We're going past Cow Camp. Now we're going to go towards the five or towards the position where we start to get into other kinds of environmental impacts and other kind of water quality concerns. You're prepared in the TCA -- I -- I don't mean you personally, of course. The TCA is prepared that we may say, wait a minute, now you're talking about something different. We're not talking about -- we're not talking about just this first portion.

MR. THORNTON: Of course whatever future project we decide to pursue, and to what ex -- whatever extent it has impacts on state water then we will obviously have to come before this board and address those issues with regard to that project. That's clear. This -- the permit that's before you is only with regard to 4/10ths of an acre for a five-mile road.

MS. KALEMKIARIAN: Which you would build if anything else happens.

MR, THORNTON: Correct.

MS. KALEMKIARIAN: Assuming you get the

funding.

MR. MORALES: Folks in the audience, if you have comments when somebody else is speaking, please keep them to yourself. It is disruptive.

AUDIENCE MEMBER: He didn't have respect.

MR. MORALES: Folks, with respect to the designated parties, I'll put it this way, the NGO's if they wanted to raise a procedural point of order and they choose to do so, I will show them the same amount of deference that I would to any other designated party that ask for a point of order.

But I'm just asking, as a matter of common courtesy, if somebody is speaking just please, you know, keep your opinions to yourself. When we get to the public participation portion I'm sure you will have the opportunity, hopefully, to voice your views at that point. Thank you.

MR. THORNTON: Go to baseline. I wanted to address testimony that you have heard with regard to baseline water quality monitoring suggesting that the WDR should not be issued until the baseline data is in place. Well, in fact, you already have baseline data, as your staff has noted in their responses to comments, there's a formal program that the state service water and the monitoring program, known as SWAMP, monitors all

of California surface waters.

1

2

3

4

5

6

7

8

9

10

11

12

13

14

15

16

17

18

19

20

21

22

23

24

25

Orange County has a very aggressive water quality monitoring program. Indeed there are over 50 water quality monitoring sights in San Juan Creek immediately downstream of this project. So there's extensive existing baseline data consistent with the baseline plan. I want to make a point here about the consistency of the MS4 permit. This project, because your staff has required -- your staff has required to us comply with the standards of the MS4 permit. Moreover, they have required us to comply with the standards in the Orange County water quality management plan, which no other state highway has been required to comply with. So it's fair to say that no state highway in the state has been required to comply with the water quality standards imposed by your staff or recommended by your staff in the tentative order that is before you. Now in response to board member Abarbnel's question about pollutants, what's in the pollutants, and what is the effectiveness of the treatment. I think that was the question. The pollutants of concern from highways, included heavy metals, total suspended solids, trash and total hydrocarbons, the TCA proposes to use and your tentative order would require, vegetated swales, Austin sand filters, which I don't think any other highway

1 project is using, and permeable overlay asphalt, which I think you saw a graphic of last time, to remove 2 pollutants of concern, this, the studies indicate 3 4 removes 90 percent of those pollutants. And this is 5 before the water passes through the sand filters, which are also proven to be about 90 percent effective. 6 So, again, we're being asked to meet a standard 7 8 that no other state, highway, Cal Trans, has not been asked to meet. No other large transportation project in 9 the state has been asked to meet the standards that your 10 11 staff is recommending and that we're willing to accept. 12 Next. Go back. In conclusion, as I have just said, the WDR conditions proposed by your staff are the 13 14 most rigorous in any of the states and we respectfully 15 request that you close the public hearing today and 16 approve the WDR. I did want to ask Dr. Bob to respond to one of 17 18 the points that was made that the chair allowed us to respond with regard to the hydro-modification questions. 19 Dr. Bob. 20 21 MR. MORALES: Before you go there -- there may 22 be some questions. MR. THORNTON: Where are we on time? 23 MR. STRAWN: You have about 16 minutes left, 24

25

close to 17.

MR. THORNTON: Thank you.

MR. STRAWN: 16.45.

MR. MORALES: I do want the record to reflect that we have gone back and looked at the time we were keeping for the prior group of speakers from the Coalition and we are fairly convinced that you all had your 30 minutes and it wasn't just the 20. We have our timekeeping system and I think we followed the system and we use it the countdown timer so -- but, Mr. Thorn, before -- I guess Dr. Bob -- before Dr. Bob speaks if you could, one of the points that was raised by -- by Mr. White, he said that as, I guess, a public agency, I think what he was referring to was the CEQA section that says public agencies can make findings or have a responsibility to make findings and there may be a lack of distinction between lead agency and responsible agency. What is your take on that?

MR. THORNTON: I would refer Mr. Chairman you use CEQA guideline section 15042, which I think speaks directly to this point. And let me just read it because it can do a better job than I can do at trying to describe it. And it describes the distinction between lead agency and responsible agency. And so it says — for example, first it says a lead agency has broader authority to disapprove a project than does a

responsible agency. Then it goes on to say, quote, for example, an air quality management district acting as a responsible agency would not have the authority to disapprove a project for water pollution effects that were unrelated to air quality aspects of the project regulated by the district, close quote.

So I think that answers the question directly. CEQA is extremely clear that the responsibility of the responsible agency is limited -- limited to your jurisdiction. And the facts before you today are that we -- you have a project that has very small impacts, very large mitigation, and is required to meet standards that no other highway project in the state has been required to meet. Dr. Bob.

MR. ANDERSON: Before you go, one last question. Wouldn't you agree given the importance of those resources that are downstream where the water goes out and the public use of those that it is good that you're meeting those.

MR. THORNTON: We think it's appropriate and that's why we are more than happy and willing to meet those standards and we're committed to meeting those standards. Thank you.

MR. STRAWN: Next we have Lesa Heebner.

MS. HEEBNER: Good afternoon, I'm Lesa Heebner,

Council Member of the City of Solana Beach. First, I must state that I am stunned that we are here again talking about the Toll Road. I attended the Coastal Commission hearings back in '08. I opposed the Toll Road then and I'm here to today to oppose it again in it's repackaged mini-road format.

At that time, the Toll Road was ultimately denied by the Coastal Commission as inconsistent with the Coastal Act, and subsequently rejected by the US Secretary of Commerce. And this is board also rejected the TCA's application for the full maxi footprint for the Foothill South Toll Road, but here we are again. And I understand that the reasons is how we got this far is because the lead agents TCA, can approve their own documents and proceed straight to the permit stage which is what bring us here today.

You, the water board, are the first independent review of this proposal. I believe the project segment before you, both violates CEQA and harm the beneficial uses of adjacent watersheds as well as nearby coastal resources.

First, it is common knowledge that CEQA does not allow a project to be piecemealed, but what is before you is a short five-mile segment of a piece of a larger project, obviously as this five-mile stretch does

go nowhere. Were you to approve this, not only would it be to approve a project that violates CEQA, giving a project momentum to be built in its entirety without it being reviewed in its entirety --

1.4

MR. STRAWN: Excuse me, could you go a little slower, the recorder is --

MS. HEEBNER: You know what, I will hand you my remarks, how's is that. Okay.

Were you to approve this, not only would it be to approve a project that violates CEQA giving a project momentum to be built in its entirety without being reviewed in its entirety, but built all the way down to San Onofre State Beach, a park located entirely within San Diego County. If the entire road is built, and obviously that is the intent, it will destroy one of Southern California's remaining stretches of coastal wild lands and will impair coastal access to the public. Both are resources that might constituents have made clear they want to see preserved.

Second, it is my understanding the San Juan Creek Watershed is already degraded. Would not approval of this five-mile stretch, which would pave the way to the entire 16-mile Toll Road project, previously rejected, violate your own policies, including HMP and MS4, written to ensure beneficial uses of waterways?

Finally, how will additional erosion within the 1 2 San Juan Creek Watershed impact the coast where it meets 3 the ocean? Another area of water quality board 4 responsibility. 5 Given your mission to develop and enforce water 6 quality measures and implement plans that will protect 7 the area's water, I respectfully ask this board to reject adopting the tentative Water Discharge 8 9 Requirements for the proposed Tesoro Extension. Please 10 reject the WDR. 11 Additionally, I do have the remarks of Mayor 12 Teresa Barth if you would like me to read them they're 13 very short and I will go slowly. She was the Mayor of 14 Encinitas who had to leave earlier. 1.5 MR. STRAWN: We did have a speaker card for 16 her. 17 MR. ABARBNEL: Yes. 18 MR. STRAWN: Go ahead with that? 19 MR. ABARBNEL: Yes. 20 MR. STRAWN: By the way you're already a minute 21 over so that only gives you a minute left for her. 22 MS. HEEBNER: She says that as an elected 23 official who cares about natural resources, water 24 quality and recreational opportunities in the greater 25 San Diego region, I'm concerned that the construction of

this first section of road is simply an attempt to circumvent the prior rejection by the Coastal Commission, US Secretary of Commerce and CEQA, which prohibits piecemealing of projects to avoid environmental review.

If the entire road is eventually constructed it would destroy a unique and special place. Many of my

If the entire road is eventually constructed it would destroy a unique and special place. Many of my constituents have told me that they have enjoyed San Onofre State Beach, located entirely within San Diego County, with family and friends for generations.

As the population of California continues to grow, the loss of one of the last remaining stretches of coastal wild lands and valuable recreational resource unacceptable.

I urge you to reject the WDR. Thank you for your continued service to protecting California's waterways.

MR. STRAWN: Donna, you're next. Donna Frye.

And then Sam Allevato from -- the mayor from San Juan

Capistrano will be next.

MS. FRYE: Thank you. I want to thank this board for sitting so long. I feel your pain. I'm feeling it right now. This difference is I can leave. You can't.

I don't want to repeat the other speakers, but I do want to bring to your attention some of the things that I'm -- I'm wondering because I -- I ask a lot of questions and I wonder things. And you have to base your decision based today on who do you believe is giving you the most reliable and the most adequate information. And so you have a number of issues to weigh in that regard.

1.5

One of the things that I'm wondering is how can an agency such as the TCA stand before you and say that they are proud of their public noticing for their hearing on the environmental document when they called a special meeting so they could not have to comply with the 72-hour noticing provisions. They seem to be proud of the fact that they called a special meeting and made it very difficult if not impossible for members of the public to attend which is why this hearing is so important for us.

The other question is, is they're saying it's a project, but I was looking at some of their information related to this project and they say that the board only approved the conceptual design, the conceptual design.

So they're coming before you saying they want you to make final decisions on a conceptual design and they say it's not the final decision of the project; they're

going to take a whole lot of other actions. In other words, they are saying in their own documentation they don't even know if it's a project.

I, as a former elected official, would certainly not want to take a final decision on waste discharge requirements and orders based on a concept. I would certainly want to make sure that it was a complete project and it had been identified, but if there is any question about which side seems to be most forthright, I was interested when I heard the TCA's comments related to their bond documents because Fitch recently rated some of the Foothill/Eastern transportation corridor revenue bonds. This was on June 14th, 2013.

They're not very good as far as their ratings. They are BBB minus and BB minus. Those are not — they're stable. Let's put it this way. I have other names for them, but the reason I bring this to your attention, it's also interesting what agency tells one group of people and how they represent the project to another group of people. And so as I was looking at some of the reasons why their bond ratings are not particularly good, their Fitch talks about the ratings sensitivity.

And specifically the one that sort of drew my attention was this particular statement. It said, "A

decision to increase leverage to support the Foothill

South protect without commensurate financial mitigants."

I take that to mean that TCA absolutely plans to go

forward with this project, that they will go through

this project in its entirety and that they are

representing to other entities in order to get money,

they are telling them that they will be building these

projects.

I would suggest that at a minimum, somebody pull the preliminary official statements and at least take a look at them and see what they are representing to the bond markets in order to receive their bonds.

And since everybody is quoting people, I thought I would quote a really great jazz musician, Ben Sidran to sum this all up. "It's brand-new music but it's the same old song."

If you don't have any questions, thank you for sitting for so long, but I'm not going to be joining you.

MR. ALLEVATO: Good afternoon. Good afternoon,
Chairman Morales and board members. I'm Sam Allevato.

I'm the Mayor Pro Tem for the City of San Juan
Capistrano. I'm also director of the San Juan
Capistrano Water District, which is a member agency of
the San Juan -- San Juan basin authority. As well as

the director on the board of the Foothill/Eastern TCA.

My city is the one that has been disparaged, as nowhere

by the California attorney general when she says the

Tesoro Extension is the road to nowhere.

San Juan Capistrano has more than 35,000 residents and 14,000 dwelling units are planned directly to the east of us across the street from our city limits creating a future city the side of San Juan Capistrano. We have attractions from a premier equestrian center to the famous Mission of San Juan Capistrano, the birthplace of Orange County. So we're pretty far from nowhere.

The reason I'm telling you about my great city is that the Tesoro Extensions proposed terminus will be just north of Ortega near San Juan Capistrano. This route will serve as an independent utility to provide traffic relief and regional mobility for my constituents and the 30,000 plus new residents moving into the Rancho Mission Viejo.

Our groundwater recovery plant produces five million gallons a day of drinking water to our residents. Our City Council which is responsible for this water source has been -- has voted to support this project because they're confident that TCA's run-off management plan and the best management practices will

protect this resource.

1.5

This provides 100 percent of our drinking water in the winter, nearly 50 percent of our drinking water during the summer. Quite simply, as a stand-alone project, the Tesoro Extension complies with CEQA and all State laws and regulations. I encourage you to accept your staff's recommendation and approve the waste discharge permit for this five and a half mile route that is near my historic city, not the beach.

Thank you very much for giving me the opportunity to speak to you this evening -- this afternoon.

MR. STRAWN: Charles Puckett, Mayor Pro Tem of Tustin. He'll be followed by Diane -- Steve Lamont is next.

MR. PUCKETT: Good afternoon. Chairman Morales and members of the water board, I'm Chuck Puckett, Mayor Pro Tem of the City of Tustin.

My constituents use the 241 toll road frequently and as a result, it was very important to them that I made the trip to San Diego to emphasize the importance of this extension project. Today if one wishes to go to San Diego from Tustin, the only one route is the I-5 freeway. You're fortunate in San Diego that you have several east/west alternatives and

north/south alternatives. In north -- north San Diego County, you've got the 76, the 78 which goes east and west, you've got the 52, you've got the 8, you've got the 94 and the 54. You've also got I-15 north and the I-5. Those are very important in case of emergencies.

2.0

As we found out last week when a propane tanker overturned on the I-5 freeway in San Clemente, very critical that there's no escape route. The freeway was shut down for four hours, people were standing around on the freeway, nothing to do, no way to get out, and fortunately there were no medical emergencies but there certainly could have been. The only alternative they had was to sit and park and wait until the freeway was cleared.

Once the Tesoro extension is completed and built and Avenue La Pade is connected, folks will have another way to get in and out of the area, but we need your approval for the water quality permit. Please approve this permit so we can build this project and provide an alternative route to commuters through this region. Thank you.

 $$\operatorname{MR}.$  STRAWN: You have an elected official that kept to his time.

Next will be Lisa Bartlett and then Francine Hubbard.

MS. BARTLETT: Good afternoon, Chairman Morales and board members. My name is Lisa Bartlett, and I'm the Mayor Pro Tem of Dana Point and I also serve as chairwoman of the Foothill/Eastern Board of Directors and Transportation Corridor Agency.

Because I spoke in support of the TCA permit at your meeting in March, I understand that the comments today are limited to CEQA. A few important items that you should consider when it comes the CEQA, since we last spoke in March, our Foothill/Eastern TCA Board of Directors voted unanimously to approve the addendum to the CEQA document. The 5.5 mile Tesoro extension is an independent utility. It serves local and regional mobility needs as an important and critical stand-alone project.

In 1981 -- or since 1981, TCA, Cal Trans and County of Orange have prepared a certified three environment impact reports. After 32 years of study and analysis, it's time to move this project forward. Your staff has thoroughly reviewed the water quality aspects of this project that the water quality mitigation as well as the CEQA compliance is adequate and recommend approval. Please accept the recommendation of your staff and approve this project.

With regards to mitigation, TCA is proposing a

mitigation ratio of 20 to one, whereas the average project of this scope is about three to one. So we're going over and before what is necessary.

And with regard to the comment earlier with regard to the rating agencies, the three rating agencies of Fitch, Moody and Standard and Poor's have provided the Foothill Transportation Corridor Agency with an investment grade rating. And I just wanted to note that.

Thank you very much for your time and consideration today.

MR. LAMONT: Good afternoon, Chairman Morales and board members. My name is Steve Lamont and I'm a representative with Assemblywoman Diane Harkey. We represent the South Orange County cities Aliso Viejo, Coto de Caza, Dana Point, Ladera Ranch, Mission Viejo, Laguna Hills, Laguna Niguel, Rancho Santa Margarita, San Clemente and San Juan Capistrano.

As word of TCA's plan to build the Tesoro
extension, I traveled around the community. Ms. Harkey
had received a significant response from residents and
businesses throughout our district. Residents and
business owners alike are passionately in favor of this
Tesoro extension. Our constituents have cited a variety
of reasons why they support this road including safety,

traffic relief and mobility.

They have also praised TCA for their continued focus on the environmental -- on the environment and ensuring that the road will actually enhance water quality in the region. Our constituents conveyed unwavering confidence in the process that TCA has used to allow sufficient opportunity for public review and comment. They cited hundreds of public meetings and hearings that have been conducted over offer the last three decades.

Furthermore, constituents expressed concern and disappointment that this important infrastructure project could be delayed by a perceived need for a new EIR. The message from our districts have been clear, TCA has fully mitigated any water quality impact and the project fully complies with CEQA. On behalf of Assemblywoman Diane Harkey, I strongly encourage you to approve TCA WDR application. Thank you.

MS. HERBARG: Good morning, Chairman Morales and board members. My name is Francine Herbarg and I represent Kristina Shea, Irvine councilwoman. She could not be here today and asked me to read her comments into the record.

The 241 toll road was placed on the master plan of arterial highways in 1981. In the 32 years that have

passed, TCA Cal Trans and the County of Orange have prepared, analyzed and certified no less than three environment impact reports. The most recent certified EIR was certified in 2006. It studied 38 alternatives to extend 241 south of its current determinant at Oso Parkway, including several alignments that stopped short of connecting directly to the I-5 freeway. The fact that in 2006 the Coastal Commission rejected one of those 38 alternatives does not invalidate the other 37 alternatives that were also certified in the EIR.

The proposed Tesoro extension is the 5.5 mile road that serves as an independent utility and will relieve traffic and provide an alternative -- alternate route from hundreds of thousands of commuters with 40,000 homes and five million square feet of commercial space on construction in Mission Viejo. This is an important and essential piece of the infrastructure puzzle in south Orange County.

The addendum to the EIR that was unanimously approved by the TCA board shows that water quality impacts have been fully studied and fully mitigated.

I'm sure your staff will agree that the mitigation measures from Austin sand filters, vegetative swales to the flow filters and porous asphalt represents the gold standard of water quality mitigation for roadway

construction.

The TCA board's approval of the CEQA document was appropriate and legal because this project clearly operates as an independent utility. You should not only approve this project because it is CEQA compliant and because it fully mitigates water quality impact, but because Orange County needs traffic relief alternative like the Tesoro extension will help provide.

Thank you very much.

MR. MORALES: Lucille Kring, a councilwoman from Anaheim.

MS. KRING: Chairman Morales and board members. My name is Lucille Kring and I'm a councilwoman from the City of Anaheim, the largest city in Orange County with a population close to 350,000 homeowners. We are the home to Disneyland, the Angels and the Ducks and over 20 million visitors each year that come from around the world to visit our great events. We would not be able to be such a hub of business and tourism if we had just one way in and one way out of the city.

The Tesoro extension is crucial for not only traffic relief, but as an emergency route and also for good movement throughout the region. This project has undergone three EIRs over the past 30 years, all three of which were certified. Our board approved an addendum

to the most recent CEQA document and we look forward to your approval of the water discharge permit so we can continue down the regulatory process toward the eventual construction of the five and a half mile extension that has been decades in the making.

And all the mayor and four council members absolutely support this project. The 241 begins in Anaheim at the north end of the 241, and when our residents go to the 241 and they can't complete the process down to Cow Camp, it's very difficult for them to move over to the 5. We can only widen the 5 so much. It costs billions of dollars to put one more lane and then all of the homes and businesses that would have to be taken. So the Tesoro extension is a means to an end and we appreciate your support. Thank you.

MR. ABARANEL: May I ask you a question?

MS. KRING: Sure. I went too fast?

MR. ABARANEL: No. Everybody from Orange

County thinks this is a great idea. Can you give us

some reasons why you think this is a really bad idea?

MS. KRING: Oh, my goodness. Well, personally, I don't think -- I'll give you -- all honesty, I live in the flats of Anaheim. Anaheim is a very long city. It's 20 -- it's 50 square miles. It's 23 miles long. And we're a narrow city, so my side of the city, we go

down the 5. The east side of the city, they have the 241. And all honesty, I do not use the toll roads because I hardly ever leave Anaheim since I'm a councilwoman there and try to do all my shopping and business there.

And other people keep telling me that without the 241, it's very difficult to -- 241 has been a major relief for traffic. They love it. They get there.

They have cell towers now. They get great cell service.

So I really can't think of any reason why you should not support this. Its mobility, just heard about the tanker truck, the propane tanker truck that had a problem the other day and closed the freeway down for four hours.

On the news reports they kept saying well, you can go over the 52 -- I mean, the I-15. Well, it's a two lane, very old road to get there and you can't force that many cars and trucks in the 5 when they're stuck in traffic and force them to get to the 15. It just isn't time sensitive. So the only reason I can think of is -- the best way -- I can't think of any reason why you should not approve this.

Basically, they have done all the mitigation, the standard of water quality is gold standard, they have gone to much, much more level than anybody has requested. That's the way TCA does things. They do it

to the best that they can and always above what they're requested to do.

MR. ABARANEL: Thank you.

1.1

MR. STRAWN: Gary Felien, Oceanside City
Council. And he'll be followed with Rhonda Riordan.

MR. FELIEN: Thank you very much for hearing my remarks. I just want to come down and say that I as a councilman, the majority of Oceanside City Council supports this project. It is on record for doing so because in the City of Oceanside, we have thousands of commuters who go up to jobs in Orange County every day and anything that helps relieve traffic on I-5 will be a huge help.

The commuters in our city, certainly I have family and relatives where I commute up to Ocean -Orange County on a regular basis, and there's always a bottleneck going through San Clemente. So anything that helps relieve traffic there would be a help. And certainly I would like to ask this board to make sure that any decision you make is based on science and based on the law and not based on hysteria.

And I'm not an engineer. I'm not a lawyer.

But it seems to me this project has met every hurdle

that has been asked of it in terms of water quality and

what it needs to do to protect the environment. Whether

1 or not the five-mile extension makes sense as a business 2 decision of the corridor and basically that's their 3 call. And bond holders will decide whether they made a 4 good investment or not, but it does seem it's a 5 stand-alone project. To me, I'm surprised that no one's discussed 7 the huge commuter flow that comes over Ortega Highway into Orange County every day and having an alternative 8 9 to go north which this project will provide, will 10 provide more relief of I-5. So I urge you to support 11 your staff's recommendation which recognizes that this 12 project has met every environmental quality and CEOA 13 requirement that is required and that you vote yes. 14 Thank you very much. 15 MR. ABARANEL: Can I ask you a question? 16 MR. FELIEN: Yes. 17 MR. ABARANEL: If this were the project proposed in 2006, would you support that? 18 19 MR. FELIEN: Well, is that a way of asking 20 would I support the whole project? 21 MR. ABARANEL: Yes, it is. 22 MR. FELIEN: Well, I certainly support the 23 whole project and always have, but the issue of whether or not it's incremental and should be or shouldn't be. 24 25 That's a lawyer's decision and I'm certainly not

qualified to answer that question. But whether or not it's a stand-alone, you know, business decision and it meets the legal requirements seems to me that the rest the bait is for another day.

I certainly hope that project goes through and I would look forward to seeing that because I think certainly one thing that improves the environment is having roads that flow smoothly and aren't clogged with traffic. But I think an electric car that protects the environment needs an open freeway and anything that will help provide smoother flowing traffic protects the environment. And traffic congestion does not.

I certainly would be happy to compare air quality where freeways are flowing smoothly, air quality where there's congestion, and I think we all know what the answer to that would be. Thank you very much.

MS. RIORDAN: My name again, I'm Martha
Riordan, Chairman Morales. And you know, it's a little
cooler up here than it is back there. It's also a lot
cooler in the library. You may want to think about
going over there for little while. But thank you very
much. I just want to thank you for letting us come and
speak to you. This is the second time I was at the
meeting in Costa Mesa in March.

And I just want to tell you that as Mayor of

Mission Viejo, I have to look at things from a very realistic perspective. I cannot -- I cannot think about what my personal preferences are. I have to look at things -- everything from a broader perspective. I got 95,000 residents and so that's why I'm here today. All right.

2.4

Our residents are strongly supportive of the 241 extension, the Tesoro extension. 71 percent. I just checked with our latest survey. 71 percent of the residents in Mission Viejo support the Tesoro extension and that's all we're going down to is Cow Camp Road. There is no other alignment, so we can't go any further than that at this point and I understand what the concerns are.

Not only will this project offer our residents

-- my residents an alternative route north and south,
but it will also bring additional customers to our
businesses in Mission Viejo in case some people haven't

-- don't remember we are economic recession. So you're
purview here is clear today. Does this project fully
mitigate any water quality impacts? And I think the
answer is yes.

This project sets a new gold standard for water quality protection. It will have Austin sand filters.

I have seen pictures of those. I don't know -- I

haven't seen them in -- in -- I can't touch them, and vegetative swales -- I know what a swale is -- to hold and treat the water close litter to control the rate of runoff flow and porous pavement. Now, that's an interesting concept and it's actually reality. That is designed to filter the rain water prior to runoff. These are all water quality issues. I wish all roads could be this environmentally sensitive. Your second question is does this project comply with CEOA. I had that asked of me the other day

1

2

3

4

5

6

7

8

9

10

11

12

13

14

15

16

17

18

19

20

21

22

23

24

25

at our council meeting by one of council members.

MR. STRAWN: Your time is up.

MS. RIORDAN: I got two more sentences. answer is yes. I serve on the TCA board and we approve the addendum to the CEQA document since the March regional board hearing in Costa Mesa. I encourage you, please, to listen to your staff which is recommending approval of this permit so we can continue to move forward in the planning process and thank you so much. Very much.

MR. STRAWN: Mark Swain, council member from Yorba Linda. And you will be followed by Steven Lamont.

MR. SWAIN: Good afternoon, Mr. Chairman, members of the board. My name is Mark Swain. I'm on my 17th year as a member of the Yorba Linda council. I've

served four of those years as mayor. I'm also a -Yorba Linda's representative to the transportation
corridor agency, Foothill/Eastern crew.

I strongly urge your approval of our permit to build the extension five and a half miles further to Cow Camp Road. It will serve to alleviate traffic in the new development. Rancho Mission Viejo, it will give people coming over Ortega Highway inland empire an alternative route to central/north Orange County. We will provide an alternate to I-5 north of that section where traffic jams on I-5 and it has been mentioned several times today, the propane truck accident of just a week or so ago.

There are many, many people that flow both north and south. It's imperative that we have a second alternative route, at least as far as Cow Camp Road.

Thank you very much. Hope I was as brief as possible.

MR. STRAWN: Under a minute. Thank you. Steve La Mont. He already spoke. How about Jeff Turner?

MR. TURNER: Good afternoon, Chairman Morales and board members. My name is Jeff Turner and I represent the associated general contractors as their 2013 president. I'm also a third generation Southern California resident and out of San Diego. I'm here today to -- to advocate for Tesoro Extension Project on

a number of bases.

Number one, the project is in compliance with CEQA regulations and it's in compliance with outreach requirements and the general requirements of moving forward on a project of this magnitude. The AGC would like to commend the TCA for its leadership in creating a model for environmental and water quality standards for a necessary and economically feasible California highway system, which is the Tesoro extension. On behalf AGC, we advocate for you to move forward with the approval of the project.

MR. MORALES: How many jobs are we talking about, ballpark?

MR. TURNER: Construction jobs or total impact jobs as a result of the economy?

 $$\operatorname{MR}.$$  MORALES: Construction because you represent them.

MR. TURNER: Impact jobs is the directly outcome of the economy, thousands. Directly to the project and the correlation factor of how that spans out in the community and the adjacent businesses, they're affected by construction, not to mention the fall on economic benefits of smooth mobility in the thousands.

 $$\operatorname{MR}$.$  ANDERSON: And I think the analysis that has 16,000 jobs, too many.

117

1 MR. MORALES: That would be the construction of 2 the development and all of that --3 MR. TURNER: Right. 4 MR. ANDERSON: Am I wrong on that? 5 MR. THORNTON: I don't have that figure. 6 go ahead. FEMALE SPEAKER: Just briefly I'd like to 8 answer your question. The Tesoro extension of 5.5 miles 9 creates 2,400 jobs just for that extension, \$17.7 10 million the State and local taxes, and \$380 million the. 11 economic output. 12 MR. MORALES: Is that yearly? Sorry. Is the 13 State and local taxes, is that per year, the 17.4? Just 14 curiosity. The jobs, when you said for the extension 15 itself, that's just the folks that are actually building 16 the extension; is that right? 17 FEMALE SPEAKER: Well, it encompasses all jobs. 18 Construction jobs and non-construction jobs, which is 19 great for California. You know, we still have a high 20 unemployment rate as you know. 21 MR. STRAWN: Heather Baez? Heather Baez, going 22 once, going twice. Next up will be a Martin Pane. 23 MS. BAEZ: Good afternoon, Chairman Morales and board members. My name is Heather Baez and I represent 24 25 Senator Mark Wyland who represents the 38th district.

Our district includes South Orange County, Coto de Caza,
Dana Point, and Ladera Ranch, Mission Viejo, Rancho.
And North San Diego County including Carlsbad and
Encinitas, Escondido, San Marcos, Palm Beach and Vista.

My pleasure to be here today to speak in support of the Tesoro extension. I'm aware that there are several lawsuits that have been filed against TCA for everything from piecemealing the evaluation of the project to failing to prepare a new EIR.

TCA did not piecemeal the analysis of potential environmental impacts of future extensions of State

Route 241. During the CEQA process, the certification of the 2006 final subsequent EIR, the TCA evaluated 38 alternatives for extending — they brought 241 south of the Oso Parkway.

As for the claim that TCA failed to prepare a new EIR, the Tesoro extension is a modification of the project described in the 2006 final subsequent EIR.

CEQA prohibits agencies from preparing a subsequent or supplemental to a previously certified EIR unless changes to the project or changed circumstances were will result in new significant environmental effects or an increase in the severity of the significant effect identified in the prior EIR.

On behalf of Senator Wyland and those of who

live and work in the 38th district, I urge you to approve the TCAs waste discharge requirement application and to enhance mobility through our region. Thank you.

 $$\operatorname{MR.}$  STRAWN: After Mr. Paine will be me Vermica Requez.

MR. PAINE: Good afternoon, Chairman Morales, board members. My name is Martin Paine. I'm the district director for California State Senator Mimi Walters. She represents the 37th district, coastal region, the South Orange County. I would like to stand here in support on behalf of Senator Walters of the Tesoro extension.

The senator and I, as we all are now, are very aware of the lawsuits that are coming about.

Unfortunately, these lawsuits are another delay for a critically needed route for south Orange County. I am one of the -- I think I'm the only representative from the state side that previously represented the mountain range communities during the big fire and am well aware of the need of an expedient access route of fire prone area.

These 14,000 homes that are on the list to be built in the eastern region of Orange County. There are families that are living in an urban interface area that need to -- that may need to get out in an event of a

fire. And unfortunately, those routes are very limited right now and it is critically important that this extension get through there on a public safety basis alone.

1.9

The Tesoro -- Tesoro extension is a modification of the project -- in the 2006 final subsequent EIR, CEQA prohibits as has already been mentioned, the agencies from preparing subsequent or supplement to a previously certified EIR unless there are changes in the project or changed circumstances that result in significantly new environmental effects or an increase in severity of significant effects identified by the prior EIR.

On behalf of Senator Walters and the 940,000 rep -- citizens she represents in her district, we urge you to support the extension of the TCA WDR application and we very much appreciate your time this afternoon.

Thanks very much.

MS. YRIQUEZ: Chairman Morales and board members, good afternoon. It is just a pleasure to be here today in front of your board. My name is Veronica Yriguez and I'm here on behalf of Orange County Supervisor Pat Bates who represents the fifth district which encompasses all of South Orange County.

The supervisor is extremely proud of the

extensive transportation infrastructure improvements that have been built and planned in South Orange County under her watch, not only for the traffic congestion relief that they provide, but for the way they have addressed environmental mitigation as part of the planning and construction process.

The Tesoro extension is a critical component to traffic relief for South Orange County and she served on the board that approved the original CEQA document as well as the board that approved the addendum for the Tesoro extension because.

Because the Tesoro extension is an independent utility as you have heard today, it can be approved without identifying the location of any potential subsequent sediment. Whether the roadway is eventually extended and where that extension would take place is another argument for another day. Because the Tesoro extension provides the regional traffic relief as a stand-alone option and because the TCA board has approved the addendum to the CEQA document, it is now incumbent upon you to vote on the waste discharge permit to the merits of water quality mitigation of this project only.

On behalf of Orange County Supervisor Pat Bates, please approve this permit so the roadway

infrastructure project can be built. And, again, thank 1 you for your time. 2 MR. STRAWN: I understand I had missed Esther 3 Sanchez, mayor of Oceanside, and I -- was it red card or 4 a green card because I can't find it. 5 MS. SANCHEZ: I'm not sure. Somebody else --6 MR. MORALES: It's right here. 7 MS. SANCHEZ: Okav. Thank you. 8 San Diego Regional Water Quality Control Board, 9 my name is Esther Sanchez, and I'm a council member for 10 the city of Oceanside. I rise to speak in opposition to 11 this project. Our city was so concerned about the 12 unacceptable environmental impacts and critical loss of 13 recreational and coastal resources, that we took a 14 position against this project when originally presented, 15 an official position that exists today. 16 I incorporate that position by reference and 17 happen to submit a copy of that action by e-mail within 18 a few minutes if I can be provided with your e-mail 19 address. Nothing has changed with respect to this 20 project except that is now coming to you in an attempt 21 to get approval on an illegal piecemeal basis. With no 22 CEQA analysis of the plan intuitive impact that the 23

This continues to be a self-certifying

final project will have.

24

25

development inducing project with significant unmitigable impact. There is no way that the developer can recreate the same or similar unique and precious water-based resource, including five significant native American culture and archeological sacred sites.

1.

There are reasonable and superior alternatives to this. This project is simply meant to increase development opportunities and would therefore stimulate and create more and unacceptable traffic and transportation impacts and congestion than sought to address, which is inconsistent with State and regional smart growth policies.

Simply put, this is a regurgitation of the same project, but in an unlawful piecemeal manner. The developer admits that this is one segment of the original project and that it is the original project that they are pursuing. And it pretty boldly states that a lot of projects are built in segments. They may be built in segments but they are studied, reviewed and approved as an entire project, not piecemeal.

It is certainly alarming that most if not all toll roads have filed for bankruptcy protection, pushing the cost to our taxpayers. The first segment on its own has no independent use, yet it will have unequivocal environmental impact to the San Juan Creek watershed.

In 2005, the Army Corps of Engineers concluded that additional degradation such as this is project will cause failure of existing water and sewer lines and disappear of the watershed altogether.

As an elected official, the City of San Diego

-- of the city -- of the city in San Diego County

closest to the project who cares about our region's

national resources and water quality, I am tremendously

concerned that what is before you is a devious attempt

to obtain an approval for a project that has already

been turned down, a project that will destroy one of our

region's few remaining coastal wild lands and public

coastal recreational resources.

We in Oceanside are always thankful for Camp Pendleton, which serves as buffer and definite change from the horrible urban sprawl and bad planning of Orange County. Your mission and authority are to develop, implement and enforce water quality goals that protect our region's water resources which is the most precious resource we have in Southern California.

This entire project has already been rejected once by the California Coastal Commission and the Bush administration. I respectfully urge you to exercise your independent review and reject this plan for water discharge requirements to propose the Tesoro extension

7 241 project. Thank you. 2 MS. WITTE: Mr. Chairman, can we take a short 3 break so I can empty my recorder, please. 4 MR. MORALES: All right. Let's take a five-minute break. And what I am going to ask -- we'll 5 -- we'll give you the lineup for when we come back, but 7 during that break as I mentioned earlier, if there are 8 any groups of you that want to sort of pool your 9 position, please let us know because it's getting late. 10 It's almost 5 o'clock. 11 MR. STRAWN: When we come back, it will be 12 Brett Robertson, Penny Maynard. 13 (Recess.) 14 MR. MORALES: Would you please take your seats. 15 First up will be Penny Maynard, followed by Brett 16 Robertson. 17 MS. MAYNARD: Good afternoon, Chairman Morales, 18 also board members. My name is Penny Maynard and I 19 represent the San Clemente Chamber of Commerce. There 20 seems to be misinformation circulating about CEQA 21 compliance, so that's what I'll focus my comments. 22 Tesoro extension is an independent stand-alone project 23 and this segment alone will reduce traffic congestion. 24 TCA has gone above and beyond to follow 25 alternatives in possible environment impacts and to

encourage public participation in every level. EIRs for the entire project were completed and evaluated 38 alternatives to extend 241 toll road south of Oso Parkway, including alignment that stopped short of I-5.

1.1

It is very common and an accepted practice for transportation projects to be evaluated and constructed in an independent utility segment. Over the last three decades, TCA has conducted hundreds of public meetings on the SR-241 extension. TCA has participated in multiple meetings with the environmental groups. Other State and local agencies have also conducted public hearings.

Clearly there has been sufficient opportunity for public review and comment. TCA approved the addendum regarding the Tesoro extension in a meeting noticed in accordance with California open meeting laws. The addendum was made available to the public well before the regional board hearing and before the TCA -- TCA board's approval of the addendum. I urge you to approve TCA's waste discharge requirement application and I thank you very much.

MR. ANDERSON: While speakers are coming up.

Just real quickly, the employment number that I had came from a chart that described the employment that was going to be generated by the 14,000 homes, not the toll

road extension. Sorry about that.

MR. ROBERTSON: Good afternoon. My name is
Brett Robertson and thank you for listening. Chairman
Morales and fellow board members, I'm here representing
Mayor Anthony Beall from the City of Rancho Santa
Margarita. I have been asked to record a letter into
the record, so I have a copy for the clerk as well.

"Dear Chairman Morales, I have the pleasure of serving as both the mayor of Rancho Santa Margarita and director on the Foothill/Eastern TCA board. As mayor, my key priorities include ensuring a high quality of life, continued economic growth and the overall vitality of the community. The Tesoro extension is crucial to the mobility of our 50,000 residents and the economic growth of our local business community.

"The Rancho Santa Margarita City Council has repeatedly and unanimously supported the extension of the 241. In my role as director, I approve the addendum that clearly demonstrates the Tesoro extension will not have any new significant impacts and will in fact reduce the impact of the preferred alternative evaluated and the final subsequent EIR between Oso Parkway and Cow Camp Road.

"The Tesoro extension changes the prior diamond interchange at Cow Camp Road to a simpler T-intersection

configuration and includes shift to minimize impact to surface waters and to avoid an existing reservoir used for Rancho Mission Viejo ranch operations. The Tesoro extension avoids impacts to the Corporation of Engineers' jurisdictional wetlands and limits permanent impacts to waters of the state to four-tenths of an acre.

"I also want to clarify any misunderstanding related to the claim of piecemeal evaluation of the extension of the 241. The TCA did not piecemeal the analysis of the potential environment impact of the future extensions of the 241. During the CEQA process leading the certification of the 2006 final subsequent EIR, the TCA evaluated 38 alternatives for extending the 241 south of Oso Parkway.

"The alternatives included multiple alternatives for extending the 241 one to the I-5 alignments that stopped short of the I-5, such as the Tesoro extension and alternatives such as improvement to the I-5 and surface streets.

"Thus, the environmental impacts of both short and full-length extension of the 241 have been evaluated and disclosed to the public as required by CEQA. The Foothill/Eastern TCA is going above and beyond to ensure that this roadway is built to the highest environmental

standards while providing the needed regional mobility and traffic relief that is required for residents and businesses throughout Southern California.

"On behalf of the 50,000 residents of Rancho Santa Margarita, I urge you to support the TCA's waste discharge requirement application and to allow the Tesoro extension to move forward. The Tesoro extension is crucial to the economic growth and improve mobility throughout the south Orange County.

"Sincerely, Anthony Beall."

MR. STRAWN: Mark Bodenhamer. Next will be a Sean Acuna.

MR. BODENHAMER: Good afternoon, Mr. Chairman and board members. We've been asked to speak for the majority of the people who are here today speaking on behalf of the toll road. In the interest of everyone's time, we realize a lot of people are repeating the same things and so we would like to consolidate it and then ask people to stand up and join us in supporting it and others who want to speak, obviously that's up to you.

MR. MORALES: Much appreciated.

MR. BODENHAMER: Absolutely. My name is Mark
Bodenhamer. I'm here representing the San Juan
Capistrano Chamber of Commerce where I served as CEO. I
want to point out that earlier a speaker asked you to

decide which side is being more forthright today. I would ask you to do opposite, actually. I don't think that that's something that you guys can fairly determine.

And I think the most appropriate course of action is to just take the facts to consider this project as the independent project that it is, the Tesoro extension. That's all we're here to talk about today and I would hope that you guys will give it a fair and thoughtful consideration that it deserves because it's an important project. It's critical to our local economy and it's a good project. It's compliant with CEQA. TCA has gone above and beyond in their mitigation efforts.

This project won't just benefit our community.

Orange County is the fifth largest county in the

country. With a population of over three million, we

are larger than 20 US states. The existing traffic

infrastructure was built to serve far fewer people than

are there now. I-5 and regional highways that don't

quite connect to each other simply cannot and do not

adequately serve the needs of residents and businesses.

Some proponents have great concerns about whether TCA followed CEQA guidelines and allowed sufficient opportunity for public review. I can tell

you in my role, I've been involved in many public meetings and hearings that were conducted to inform and engage the surrounding communities. There have been plenty of opportunities for the public to learn about this project, ask questions and raise those concerns.

Now is the time for action.

On behalf of the Chamber of Commerce of San

Juan Capistrano and the 300 local businesses we
represent, I respectfully urge you to support the TCA's
waste discharge requirement application and get the
Tesoro extension on the road to completion. Thank you.

MS. BUCKNUM: Hi. I'm Wendy Bucknum, and I have spoke before, so I will focus on different talking points than I have before out of consideration and your request.

I am a resident of Mission Viejo, so I actually am protected by the lack of the finishing of this little section, and the finishing of this portion will actually impact Mission Viejo as our mayor Julie stated.

So I am also speaking on behalf of the South
Orange County Economic Coalition this afternoon. And
the Coalition was formed to study and support when
appropriate infrastructure projects that will enhance
economic growth and the quality of life in the region.
So we look at both things. Our board of directors which

is made up of many of the top business leaders in Southern California encourages your support for the TCA waste discharge requirement permit application.

11.

while the benefits of the Tesoro extension are extensive, I would like to focus my comments specifically on the CEQA compliance portion of it. The opposition claims that since the 5.5 mile extension is shorter than the extension approved by the TCA in 2006, that the TCA required to prepare a supplement to the 2006 final subsequent EIR. We heard that quite a bit today. This is completely false. Since the Tesoro extension is a modification of the project described in the 2006 final subsequent EIR, CEQA prohibits the agencies from preparing a subsequent or a supplemental to a previously-certified EIR unless changes to the project or changed circumstances will result in significant new environmental effects.

A quote is also saying that TCA can approve -- approve an extension of SR 241 without first approving a route for connecting SR 241 with the I-5. The truth is that it's not all that unusual for a transportation agency to complete a CEQA analysis for a segment of a larger project while continuing to study of the location of subsequent segments.

Two of the many recent examples include the

California High Speed Rail Project and the Exposition

Quarter Light Rail Project in Los Angeles. On behalf of
the South Orange County Economic Coalition as well as
people that I would ask at this point to please rise and
-- that are in support of this, the staff's
recommendation.

1.5

2.2

We encourage you to approve the TCA waste discharge requirement application and I thank you so much for your time. Thank you.

MR. MORALES: I do appreciate that, but I would ask, if any of you that just stood up didn't like sign the sheet outside that stated you were in favor or didn't fill out a form, please find some way for us to have the record reflect your position. Thank you.

MR. ACUNA: Good afternoon, board members. My name is Sean Acuna and I am representing the United Coalition to protect Panhe. As one of the founding members of the organization, the United Coalition of --- to Protect Panhe, the grassroots alliance of the Acjachemen people dedicated to the protection of our sacred rite Panhe.

We are here to voice our strong opposition to the project before you today. Please refer to our written comments submitted Friday, July -- June 7th, 2013 for more detailed information on our position. In

summary, you see UCPP urges the board to deny this project on the following grounds:

1.1

The proposed five-mile extension will impact five cultural archaeological sites and potentially impact sites listed on the sacred lands inventory maintained by the California Native American Heritage Commission. This proposal forward -- put forward by the TCA is just an attempt to bypass State and federal agency's decision and public opinion.

The five-mile extension is literally -- I'm going to scratch that.

The Regional Water Quality Control Board must examine the cumulative environmental and cultural impact of the whole road and not merely the five-mile segment proposed here. The TCA has not provided sufficient notice of the project proposal to tribes with ancestral territories within the project boundaries, traditional cultural practitioners and representatives from local tribal communities and organizations. State and federal law requires lead agencies to consult in good faith with any active Americans in this instance. Good faith consultation includes adequate notice.

State and federal policies and procedures regarding Native American sacred places and cultural resources have substantially changed since the 2006

Environmental Impact Report that the TCA relies on for this project. The addendum does not address these changes. TCA as a lead agency must comply with the these changes in policy and procedure before moving forward.

Panhe, which is located in State parks, is 9,000-year-old Acjachemen Village, sacred place and burial grounds. It is one of the few remaining Acjachemen sacred sites where our community can gather and for ceremonial and culture practices. The proposed toll road would destroy our sacred site. The project must be denied. Every one of the cities supporting this project have talked about the end result, the end result being that it links up to the 5 south of this project. That's what they're talking about. We're talking about our indigent impact in this area. We ask you to deny it. Thank you.

MR. MORALES: There have been references been made a couple of times today to the Native American sites.

MR. ACUNA: There are archaeological sites.

There are along -- in that area where it was referenced, and I'm going to refer to you, board member Henry, where we're talking about in A-1, where they were talking about the wheel -- the creek along that area and they're

7 located along that creek. And all those areas where there was creek, or there was a river that ran through 2 the ocean, there were sites of Acjachemen. Acjachemen 3 would go from -- from Camp Pendleton, continue north to 4 Newport Beach, inland to Santiago Canyon. These were 5 all cultural resource areas for us. 6 MR. MORALES: Are the sites listed on --7 MR. ACUNA: They are listed. They are listed. 8 MR. MORALES: -- in the registry? 9 And I guess the last question, how often are 10 cultural -- I guess ceremonies held at Acjachemen? 11 12 MR. ACUNA: Panhe. MR. MORALES: Panhe. Sorry. 13 MR. ACUNA: Since 2000 and -- since 2001, not 14 as much because much of the site is off limits to us at 15 this point. We're working with -- with the Department 16 of Navy on getting access to our ceremonial site, but it 17 is registered with them, this is an area of practice. 18 We do still gather there as a ceremonial site off site 19 and we register that with the State and Federal 20 governments. 21 MR. MORALES: Thank you. Acjachemen, how do 22 23 you spell that? MR. ACUNA: You ready? A-C-J-A-C-H-E-M-E-N. 24 MR. MORALES: Thank you. 25

1 MR. ACUNA: I'd also like to add that I'm also 2 an honorary member of the Hawaiian Surf Club of San 3 Onofre who directly opposes this, 4 MR. STRAWN: I had a couple more cards from the 5 Chamber of Commerce folks. Were you included in that last group or do you want me to call you up separately, 6 7 Mr. Cave and Leah Hemsey. 8 MR. MORALES: Let's do it this way. For those of you that filled out green cards that weren't part of 9 10 the group that stood up or that still want to speak, can 11 you just let us know how many there might be, just so we 12 know with a show of hands. 13 Green card, so one, two, three, four. Okay. 14 MS. HEMSEY: And I'm Leah Hemsey from the 15 San Diego Chamber of Commerce and I won't repeat the points made by others here today, but I just want to 16 17 state for the record that on behalf of our 3,000 member 18 businesses, we urge you to adopt the staff 19 recommendation of the revised tentative order so 20 construction can move forward on this vital addition on 21 the regional transportation system. Thank you. 22 MR. ABARANEL: Can I ask you a question? You 23 support the extension in 241 all the way to I-5? 24 MS. HEMSEY: We do. 25 MR. STRAWN: Thank you for being brief. Drew

Murphy. He was designated some additional time from a Howard Pippin, who I guess has left now.

MR. MURPHY: I'll be brief, try to be brief.

My name is Drew Murphy and I have taken the oath. And thank you, Chairman Morales, regional board, for this opportunity to speak.

I represent Trout Unlimited, the oldest, largest trout and salmon conservation organization in America with 10,000 members in the state, 700 in Orange County, and I serve as the chairman the state council as well as a board member in Orange County.

As a citizen, I'm a small business owner in Mission Viejo. Apparently I'm a minority of about 30 percent that doesn't agree with the mayor, but I have lived there 29 years so I got a pretty good handle. I fished, swam, hiked and camped in South Orange County. I came here in South Orange County to get a job as a citizen, raised my family there, so I got a real big vested interest.

To use testimony is always a little different than the Coalition. We support the Coalition as we have since 2009. We speak, as you know, for the fish. And one of the rarest forms of life and the only trout native to Southern California streams, and through our projects and the chapter we spent over \$2 million of

public money. This is on Trabuco Creek primarily, to reconnect the lower sections to the upper sections.

People can't believe it. They say well, there's no fish. Well, yes. There are. There's a slightly -- just like the migratory forms like the swallows that come back every single year. We see them every single year, and that's why I'm here today.

A few points that maybe weren't addressed is that, you know, we're here about the fish but we're also here about the watershed. And our staff, our program works, we try to protect, reconnect, restore and sustain. That means in the upper areas, especially public lands, you want to protect that from distraction industries, from development, from hydro and just make sure that everything is in place before it's built.

And that's where we're looking at the watershed from San Juan, top to bottom. Not just a segment. You have to look at it from top to bottom. All the way from head waters in the mountains. It's 20 miles long to the ocean out at Doheny. You can say the same thing for San Mateo because if it goes to San Mateo, we talked about San Mateo in 2005 and we're talking about San Juan in 2009. All these little trips up high, they're important.

They're important for water quality, they're

important for the sediment because we all live downstream; right? Everything flows downstream. So when it hits down in this project area, whatever happens in that project area is also going to be flowing downstream. So water quality, number one, is -- I mean, CEQA has been talked about to death, but the water quality, there's very little baseline data actually on San Juan.

They set all these different sites, we got this and this and that. And we did the first water quality assessment in 2006, and that was the first baseline data that Fish and Game ever had on that creek. So there's not a whole lot of data. I've shared some tips -- some information with Ray Armstrong, the Orange County Coast Keeper. He said we're really starving for data on that. So I'm not sure how much data they really have and -- in support of that. But this whole area is just natural capital. We don't want to squander it.

We got some of the beautiful beaches -- some of most beautiful beaches in the world, oldest, ancestral, everything and we just, you know, from top to bottom, we just have very, very precious open space. We urge you not to pass this permit at this time. Thanks for your time. Questions? Thanks. Next.

MR. STRAWN: Next up would be Jim Moriarty from

Surfrider. There's 24 cards from Surfrider, so if you guys can figure out a way to maybe --

MR. MORIARTY: I'm smart enough that I don't speak for every one of them. I would like to thank you for your time and patience today. I would also like to offer a special heartfelt thanks to all of the people that are not paid today to come out.

I'm Jim Moriarty, the CEO of Surfrider

Foundation. As you can see from the hundreds of people in this room and the overflow areas, this is a personal issue. It's a personal issue to many of us. I go by this issue twice — this area twice a day and as much as I can, I stop and I surf this area. This is an odd meeting. I think we're living in parallel universes.

I go back to something that someone much smarter than me said. When we were talking about Trestles, they said what country in the world has the highest, most stringent environment standards. One could argue it's the United States. What state within that country has the most stringent environmental standards. One could argue California. What designation within that state, within that country has the highest environmental standards. One would think it's a state park.

And so that's what is so strange about this.

We're here again and again talking about state parks. That seems strange. It should make us all pause. Why are we here talking about letting a private sea-based road through a state park? Wouldn't we allow the same thing in Yosemite? Would we put a toll bridge from one rim to the other in the Grand Canyon? Of course we wouldn't.

The road is a horrible idea. It's insulting to the very foundation of democracy. National parks and state parks are one of America's ideas and we are sitting here and we are about to throw that out.

Splitting this road into pieces is a lie. And when we were kids, when we told a lie, it was a lie. If I told a lie to my mom in pieces, it was still a lie. This is a lie.

And the jobs angle is insulting as well. In the United States, it's a herring. The number one tourist — the number one draw in California is its beaches. Second, tourism is one of the fastest-growing industry in the economy. And third, 41 percent of the United States — United States gross domestic product is generated from coastal community. All of those stats, I got two weeks ago from Senator Stan Farr of California. This is the golden goose. So I understand —

MR. STRAWN: Your time is up. If you have

1 somebody to donate, thank you. We will need a name on 2 those. 3 MR. MORIARTY: Roderick Michener, Craig 4 Cadwallader --5 MR. SKELTON: Don Skelton, he can have my time, 6 too. 7 MR. MORIARTY: That's all the time I need. I 8 have three sentences left. 9 I understand the pressures you're under. 10 Still, skill we are talking about our collective legacy. 11 What will you be remembered for? What will I be 12 remembered for? What will our kids look up to us and be 13 proud about? So I urge you to deny this discharge 14 permit. I urge you to keep what's special about California special. Don't pave it. Leave it as it is. 15 16 It's already a gem. We already have paradise. Why 17 change that? MR. STRAWN: Next up would be Alan Walti and 18 19 Joe McCarthy. Jim Moriarty just spoke, and Joey 20 McCarthy gave him some time. 21 MALE SPEAKER: No, I gave him time. 22 MR. MORALES: Joe, you're up then. MR. WALTI: Alan Walti, and I've been a surfer 23 24 for 55 years. First surfed San Onofre in 1958, probably 25 before most of you guys were born. Anyhow, regardless 143 of that, you have all seen a lot of things happen over time, a lot of things like Killer Dana. We now have Dana Point Harbor. We got Limine, a prime surf spot there. We got Limine, a family diner up by Ventura about putting a freeway over that.

And this whole idea of the 241 extension in pieces, sooner or later, maybe not today, maybe not five years, ten years from now somebody is going to be in here talking to you guys about going down to the beach and eliminating San Juan and San Mateo Creek with supplies, the sand to the beaches which makes these breaks pristine.

Lower Trestles was rated one of the top ten surf spots in the world. If this continues on like you're talking now, you're going to eliminate one of the ten top spots in the world. Because you're going to eliminate the sands that fills in the rocks that makes it a perfect break. So I think it's a real travesty, and I hope you vote no on the extension. Thank you.

MR. STRAWN: Did we get Joe, or did we -- Joe McCarthy? Kristen Brenner and next one will be Graham Hamilton.

MS. BRENNER: My name is Kristen Brenner and I live in Solana Beach. I'm here to voice my opposition to the Tesoro Extension Project. Extension -- the PCS

plan to construct a toll road through the Trestles that we're speaking of. The plan is to construct the same toll road that was rejected in 2008.

THE REPORTER: Hold on. Start over.

MS. BRENNER: A plan to construct the same toll road was rejected in 2008 by both the Coastal Commission and the Bush Administration and there's no reason that a road should be built at this point. In the interest of time, I will skip through that. I urge the regional board to deny the WDC Tesoro Extension Project. Please respect the 2008 decision and the will of the people by not allowing the first section of this road to be completed. Thank you.

MR. STRAWN: Graham will be followed by a Lindsay Churrea.

MR. HAMILTON: Thank you very much for your time and your patience today. My name is Graham Hamilton. I'm the chairman of the West Los Angeles Malibu chapter of the Surfrider Foundation, and I'm sure you know how we all feel about this.

For centuries, people have been moving to California for the treasure of our lands and coastal resources, and I see a lot of people out here today with T-shirts that say "Good roads equal good jobs, equal good economies." But what I'm wondering -- I'm

wondering is how many quote, unquote good roads and good jobs is it going to take before we pave over all of the resources that have been the lifeblood of myriad California economies from tourism to agriculture.

As it's been stated before, the traffic problems in Southern Orange County are complex, and they require sophisticated 21st Century solutions. I was speaking with someone earlier who was in favor of this extension and she said she is tired of hearing everybody say no, but not offering any alternatives.

You guys are the Transportation Corridor

Agency. Transportation and alternative, build rail.

Please deny this permit.

 $$\operatorname{MR}.$$  STRAWN: After Lindsay will be Sybil and I'm going to skip that last name.

MS. CHURREA: Hello. My name is Lindsay

Churrea. Thank you for taking the time to hear us. I'm an educator and a lover of clean water, and I'm here from Los Angeles today because this is an important issue. I thought I was here to talk to you about water quality, but most people seem to be talking to you about how you should manage traffic and I'm just going to stick to my original plan.

If we are interested in approving projects that mitigate damage and protect our areas' water and water

quality, I think we should be looking ahead to projects that not only mitigate impact, but that also consider how we're going to eliminate and reduce carbon emissions which we know will ultimately impact our water quality.

If the TCA is coming to you today with their report, it's like my students coming to me with a report that's incomplete and was an outline prepared for a completely different subject altogether. And if they brought that report to me, I would come back to them and say go back and do the actual work and come back to me when -- when I know that you deserve a grade on this project.

And so if your interest, which your mission statement says, is to protect your local water areas and water quality for this generation and for the generations that follow, I believe -- I strongly urge you to not approve this permit. I believe it's a step in the opposite direction of protecting our water quality. Thank you.

MR. STRAWN: Cybil -- Cybil Oechsle, something like that. Any Cybil? Patti Meade and then you will be followed by Scott Fish.

MADDY: My name is actually Maddy. Patti had to get on a bus but she left a statement for you. I'd like to read it on her behalf and then leave it with

your court reporter if that's okay.

MR. MORALES: You can read the statement but we are --

MADDY: Oh, okay. So this is -- this is from
Patti Meade. "To the residents of San Clemente. My
name is Patti Meade. All this talk of propane tanker,
it would not have helped because it was where the 5 and
241 would have already been combined. The reason Orange
County is for the toll road, which most residents
according to Patti are not for this toll road; it's
mainly the TCA -- is because the council people that
come before you are also on the board of the TCA and
have a conflict of interest.

"I live by one of the most polluted beaches in the state." She lives in Posh, I believe? Thank you.

"I don't surf there or Doheny because of the polluted water from the San Juan Creek which kept coming up earlier today. I have been made very sick by poor water quality, strep throat to bronchitis to pneumonia, which they didn't discover until something" -- I'm sorry. I can't read her handwriting and something related to sinuses and related to her surfing activity.

"Trestles is not just a surfing place. It's an escape from urban congestion. There are not" -- sorry

-- "there are wild oaks and deer and marshes and

wildlife. It is world famous and when I travel to Australia, when asked where I'm from, I say Trestles, and they all knew where that was. It's one of the few surf spots with clean water left. I raised my kids to respect nature and they have jobs as an environmental scientist and a geologist.

"Their jobs are cleaning up the environment.

This toll road is one big mistake." And she asked that you not permit TCA's request.

MR. STRAWN: Scott Fish, and you will be followed by Andrew Fish. I don't suspect you two could get together?

MR. A. FISH: I'm going to speak on behalf of the Fish brothers. My name is Andrew Fish. I would like to thank you all for taking the time to listen to us all. My name is Andrew. I drove down here with a group of well-educated working professionals. We woke up at 5:00 in the morning. We met at my house. We all took vacation days to be here, and we surfed, we woke up at 5:00, left L.A., surfed Trestles and continued here salty and hungry.

And I also work in the solar industry, and so when I look around and see good jobs and good economy, solar is one of the fastest-growing industries in the nation. And it's one of the fastest-growing industries

here in California. This is the leading nation for solar technology, so if we want good jobs, let's create good opportunities for these jobs in training them collectively.

With that, I would just like to applaud the

with that, I would just like to applaud the extra hoops that the TCA is being put through with regard to this project. I would hope that all future projects, big or small, be analyzed in the same way that they are today. And that's the way we will have a much safer in terms of traffic and safety, if there's accidents and water quality for myself and for my future children, which I hope to have one day. So Thank you.

MR. ANDERSON: Was the surf good?

MR. A. FISH: The surf was actually fantastic. We got kicked by the grounds because they're having a contest of theirs, so we had to get out and go up to Upper instead.

MR. STRAWN: I have got to follow the Fish brothers with Mark West. Followed by a Jake Wyrick and a Mark Renchler.

FEMALE SPEAKER: Mark had to leave.

MR. WEST: I'm right here. I'm Mark West. I know you guys are busy today, that this is a long time coming so I'll make this quick.

Ladies and gentlemen, gentlemen of the public,

my name is Mark West. I am a retired naval officer,
Surfrider activist, and resident of Imperial Beach. I
appreciate the opportunity to speak before you on behalf
of the San Diego Surfrider chapter. When I say
"volunteers," we have volunteers. We have people who
come out here and just like you, took time off of work,
took time away from our families to come and talk about
something that's very true to us.

We encourage people to get involved in these projects like these because we believe in the promise of Democratic process. The project which you are discussing today is one that received taxpayer money possibly, and public input needs to be respected in that process. We have endured working relationships with many people throughout the staff of the cities and counties.

We want to make sure that our coastline with the multitude of the issues associated with the iconic resources that is Trestles. Sorry. I ran up here, so I'm a little bit out of wind.

Make no doubt that surfing is an important component of this resource as anything else. Recently I returned from the global wave conference being held in Rosarita Beach, California North Bay. This conference attracted people from all over the world to discuss

items of threat, waves around the world.

One very interesting topic was what we called surfenomics. A new topic, you probably never even heard of it, but it's really a growing area of study relating to the economic impact that surfing has on our community and waves. The studies being conducted worldwide found that surfing is the biggest economic impact on the local economies. This — this project that's one that's proposed has potential to destroy one of our classic Southern California waves. It's probably the best wave.

Our recent Surfrider surfenomics study found that Trestles direct economic impact on the City of San Clemente is anywhere from 8 to \$13 million a year.

That's direct economic impact from surfing. The economic value of surfing at Trestles is estimated at \$26 million a year. These are huge numbers that surfing brings to San Clemente.

Jobs. Those are jobs. They're happening right now. If you like more information, I feel -- please, visit the Surfrider surfenomics web page. I'll wrap this by saying, you know, people, this has been an iconic place. The Beach Boys and Richard Nixon got together about this place. That's what they think about it.

The spot's been listed by surfing A list. Guys

like Robert August, Dewey Webber, Phil Edwards, Mike
Doyle and Mickey Doral have all talked about it. This
place is special. Please, please don't go down the
slippery slope that this project is. Deny the permit.
Keep Trestles safe. Thank you.

MR. WYRICK: Good afternoon, ladies and gentlemen. This is awesome. My name is Jake Wyrick, and I'm a law student at Duke University working Surfrider Foundation's legal department in the summer. I would like to offer you some brief comments about the purposes of CEQA and the revised tentative order currently under consideration.

Forty-three years ago, with crude oil still in the center of our channels and our thoughts, California demanded a dramatic new approach, the way we interact with our environment dedicated to the proposition that our government should not make decisions that impair our environmental treasures based only on optimism is unfounded assurances.

So our legislature enacted CEQA, which requires public agencies to collect and consider all relevant information giving prime consideration to preventing environmental damage before undertaking a project that may significantly affect our environment. An agency subverts the purposes of CEQA if it omits for

consideration material necessary to inform decision-making and inform public participation.

Now, you are being asked to approve an order informed only by a seven-year-old FS EIR that omits necessary material and an addendum that blocked public participation. Let there be no mistake. Improving this order would subvert the purpose of CEQA. The FS EIR cannot possibly allow the informed decision-making required by CEQA because it omits crucial information about the environmental consequences of this project.

According to the California Coastal Commission, TCA did not follow standard protocols in preparing this FS EIR. For example, TCA omitted from this FS EIR analyses alternative from its 2004 draft EIR that the federal highway associations concluded would provide the same benefits as this toll road. TCA did not prepare this FS EIR or addendum in the spirit of CEQA to inform their decision.

This decision was made long before a word was written. This revised tentative order relies entirely on exactly the kind of post hoc rationalization that CEQA prohibits, so I ask you as key members of this board, does this FS EIR and the addendum really provide you with all the material you need to make this important decision.

I will leave you with this question which lies at the heart of CEQA and advice my parents gave me: You will never regret giving big decisions a bit more thought, but you will always regret not thinking them through enough. This is a big decision.

MR. STRAWN: Mark Renchler.

FEMALE SPEAKER: He left.

MR. STRAWN: He left? Okay. Julia Chen-Herr and then followed by Travis Newhouse and then Michael Lindsay.

MS. CHEN-HERR: Good afternoon, members of the board. Julia Chen-Herr. I'm a campaign coordinator for Surfrider San Diego. Appreciate your time today.

Question before you this afternoon is whether to issue a discharge permit for the very first segment of this road. The very language that they're using implies that it's part of a bigger project. Unless they're willing to sign off on some legally binding document suggesting that they will no longer extend the road or go further than this initial project, I don't think you even have a choice in front of you today because a full project, there was an alignment in 2008 that was rejected. They have had other previous alignments that they've thought of in the time since then.

Now they have a first segment. Obviously, the intention is to make a new alignment. And without analyzing the cumulative impact from the entire project, it's impossible to move forward from this point. The example they used with the rail project throughout California, yes, that project is analyzed and will be built in segments, but not without acknowledging all of the impacts to the entire project which is what we believe is legally necessary for this project today.

You have been made well aware of our concerns about the piecemealing, and the TCA doesn't exactly have the best track record with complying with the BMPs for managing water quality and storm water. We saw that with the 73. They really struggled to get these working properly.

This first segment of road is leading into one of the last undeveloped watersheds in California. You've heard me speak to you about the hydromodification and the MS4 permit. I would encourage you to stick with that watershed approach. That watershed includes a State park, also a campground at San Mateo that I grew up camping at and enjoying the open doors with my family and I hope future generations will be able to enjoy that as well. Thank you for your time.

MR. STRAWN: Do we have Travis?

MR. NEWHOUSE: Hi. I'm Travis Newhouse. Thank you for hearing my comments. I live in Encinitas and I grow up in Irvine. As a teenager, my friend's dad taught me how to surf at San Onofre State Beach. Every Saturday I would look forward to surfing with my friend and his dad and enjoying the natural beauty of the area. I have kids of my own now, and I hope when they're older, I will be able to take them and their friends to enjoy the unspoiled of San Onofre State Beach.

Today I urge you to deny the Tesoro permit.

This extension will impact the San Juan Creek watershed that contributes to making San Onofre a special place.

The proposed mitigation for two sites does not mitigate the impacts to an entire downstream watershed. Not only will this project itself have negative impact, but it will it continue to promote sprawling development that creates the traffic problem that it itself tries to solve and will adversely impact water quality in San Juan Creek watershed and the sediment flow. Thank you.

MR. STRAWN: Michael Lindsay and then Ginger Osborne and Tom Osborne and then Jack Eidt.

MR. LINDSAY: My name is Michael Lindsay. I live in Laguna Beach and the issues that I wanted to raise have been talked about a number of times here, so I will keep this brief.

I am deeply concerned about the CEQA compliance aspects of this. It would appear to me based on the testimony that I've heard today, the conversations that what we're looking at really is a 16-mile project, the entire project. And that it should be addressed in that way to take this as a segment and look at the water quality of just one piece of it. When we know that the rest of it is coming, that seems to me to be not in compliance with CEQA, and that I ask that you deny this — this application until these issues are addressed. Thank you.

MR. STRAWN: Ginger.

THE AUDIENCE: Tom and Ginger both left.

MR. STRAWN: Okay. Jack Eidt.

MR. EIDT: Yes.

MR. STRAWN: And Craig Cadwallader, I know you donated your time, but we didn't really use it. If you want to speak, you can.

MR. EIDT: I had time donated by Carrie

Stromboughtnie and Amy Jackson. So Jack Eidt and I I'm representing the Orange County Friends of Harbor,

Beaches and Parks. I also am an urban planner with Wild Heritage Planners and do work out of San Juan

Capistrano.

Real quick, I just -- because it's been said

before, I -- but I thought that Stephanie from Surfrider, her comments were not respected and finished properly. The point is, how can you approve a waste discharge permit without the baseline studies in place? It's -- it's -- as with just trust us, the BMPs will be in place, well, as was said Laguna Canyon is an example where trust was given and I don't think it came through. So I think that's a real important issue.

Another thing on the bigger picture of alternatives. I've done a number of alternatives with people in my group for -- for this very project and for Rancho Mission Viejo. When they approved what was a problematic EIR for Rancho Mission Viejo that covered the whole thing that they are now building in segments, they said that they did not need the toll road to build it. So now today, they're saying they absolutely need this toll road. It's imperative to build, particularly this five-mile stretch.

I would say this segment could be achieved by building a simple arterial heading south from the existing toll road if that's all they want to build.

And -- and so the question remains, is this really an alternative for the I-5? The circuitous route heading north and then south to come back to the employment centers in Orange County are in Irvine, Santa Ana, these

areas, not Yorba Linda.

So what -- what we Wild Heritage Planners has said is they need to directly connect this development with the -- with the existing facilities they're heading north towards the 73, you know, we called it a beltway. These alternatives, there's a lot of talk about people getting together and meeting with TCA. We met with TCA numerous times and they ignored us. They said thank you very much, but we're going to build this. So if they're not looking at alternatives that solve the traffic problems and will become a real alternative to I-5 which also needs to be widened without a doubt and it can be done within the right of way. These are very important and necessary transportation improvements to be done first before building through the back country.

You know, piecemealing this EIR and this development short-changes the alternatives analysis which I'm referring to. And the needs of the community, we have comprehensive impacts to land, air and water. So Friends of Harbors, Beaches and Parks has been very connected to the movement towards the sustainable communities Climate Protection Act. That's SB-375.

We need sustainable alternatives, and we only have so much pollution to put out there. Carbon pollution, we got a major climate problem. The Global

Warming Solutions Act as well. We need to be smarter about everything that we do, so I -- and I know that you guys aren't -- aren't the -- the -- you're here standing in line for -- for this issue which isn't water, but unfortunately, you have been placed in this position.

So I hope that you will reject this project and send them back to do a supplemental EIR and we will look into these alternatives, because I say there's a smarter way to build this stuff. So thank you very much.

MR. STRAWN: Excuse me. Could you tell me the names of the -- that donated their time to you.

MR. STRAWN: Amy Jackson and Carrie Stromboughtnie.

MR. MORALES: I want to reiterate. If any of you can lump your time together and choose one speaker, please do so because we still got approximately 35 speaker cards and folks, I think your positions for the most part have been registered. We want you to talk to the extent possible about modifications to the order of CEQA. Because at some point, there may be diminishing returns here because we still are going to have to do a fair amount of deliberation. Staff is going to have more time. I know counsel for the NGO's wanted to get in, you know, two, maybe three minutes prior to 6 o'clock because they have to catch a flight. That's

not happening, given the number of pink cards we have got before us. So seriously, talk among yourselves, please sir.

MR. CADWALLADER: Good evening. My name is
Craig Cadwallader. I'm the chair of the Surfrider
Foundation South Bay chapter, and I'll try to edit my
comments to get as short as possible. I understand
everybody is pressed for time. I too am pressed for
time. I spent a good deal of Monday, all day Tuesday in
the L.A. City Council meetings to try to ensure we get a
single use.

I followed that by meeting in Hermosa Beach on the stop Hermosa Beach Oil, followed that by a meeting in Manhattan Beach at the City Council meeting and then came here. I'm here all day today. We got events happening tomorrow. I'm an independent businessman and I lose money by being here, but this is very important to me. I love the ocean waves and beaches and it's one of the reasons I'm as active as I am with the Surfrider Foundation because that's Surfrider's mission.

These projects have a very serious potential to impact our oceans, waves and beaches and I don't know how you can do a permit without all the information. I heard several comments today about information coming later on. How can you do a permit unless you have a

final plan with all the documentation. The hydromodification plan is the same as March, but you don't have the documentation.

I urge you to not approve this permit and to get full documentation to do the right thing. Thank you.

MR. STRAWN: Okay. Patricia Marks.

MS. KALEMKIARIAN: I just want to make a comment for the public. I don't know if you realize, we don't want get paid either. I'm an independent businesswoman. Mr. Morales is. There are folks here who we all volunteer our time for the sake of water quality. So when we say please consolidate your comments, it's also because we're here an entire day as really volunteers in the public service, and I don't know that everybody realizes that.

MR. STRAWN: Patricia and then you'll be followed by Catherine Stiefel and a Roger Kube.

DR. MARKS: Sara Real is donating this time to me, and I'm not going to use all of it. I want to thank Chairman Morales and the board for the opportunity to speak. I'm hoping that I can clarify a few things about the archaeological sites. I'm Dr. Patricia Marks. I'm a Professor Emeritus at California State University Los Angeles where I teach anthropology and archaeology, and

I'm president of the California Cultural Resources
Preservation Alliance.

1.5

And you have heard that there are five sites, archaeological sites within the area of potential effect of this five-mile segment of the project and that these sites are important to the Native American community.

Some of the sites -- all of the sites are recorded at the information center at Cal State Fullerton.

Locations of the sites are confidential and so you won't see a lot of maps showing where the sites are located.

On a need-to-know basis for development, they can be -- the location can be noted. The reason you're not hearing a lot about these sites is because probably the TCA is going to say that they don't meet State or federal requirements for significance. And if they do, we can mitigate them by scientific excavation to retrieve a sample, an archaeological sample of data. Usually it's like one percent of the entire site and then it's blown away.

This does not meet any mitigation for any
Native American religious and culture sites. This is a
traditional cultural property area with traditional
landscape, and it's very important to this community.
And even more important is the sacred sites that's
located in San Mateo campground near San Onofre State

Beach, and this site has -- it's 9,000 years old, has burials. And the plan was for the toll road to go over this site, put pillars in and put it over.

2.4

And I ask you, would you like to put a toll road over one of your cemeteries? This -- you know, this is just a really hurtful thing for these people. So obviously, this thinking of the mitigation for scientific -- and I'm a scientist and I appreciate the data and the information that can be learned from these sites, but I also appreciate that here are people that have lost everything, their culture, their lands and the dissemination of these people. To them, these sites have real important meaning to them. That's all that's left of their roots.

And these -- all these mitigations for these sites is avoidance and preservation. So I ask you not to approve this permit because it will result in the destruction of five more sites. And they have lost hundreds due to modern development and these toll roads. Thank you.

MR. STRAWN: I guess we don't have a Catherine Stifel. Roger Kube? Jason Fetters.

MR. KUBE: I'm going to keep this real brief.

My name is Roger Kube. I'm chair of the Surfrider

Foundation, San Diego County chapter. On behalf of

approximately 2500 San Diego County members and about 13,000 documented San Diego County supporters of our organization, I just want to let you guys know we're opposed to this project.

Surfrider's mission is the protection and enjoyment of our oceans, waves and beaches through a powerful activous network. And in alignment with our mission, the significant concerns about the impact this project will have on water quality and the San Juan Creek and the surrounding watershed.

Along with my fellow Surfrider activists, I stood before you a few months ago and gave comment at the MS-4 hearing. I want to applaud you with your unanimous decision to approve that permit. That demonstrates your commitment to clean water and our watersheds. I respectfully implore you to do the right thing again here today and deny the TCA waste discharge permit. Thank you.

MR. STRAWN: Joseph Fetters. Shannon Quirk, and then a Scott Thomas.

MS. QUIRK: Hi. My name is Shannon Quirk.

Thank you for taking the time to listen to everyone speak. On behalf of the Surf Channel's Television

Network and all of our viewers, since I'm the editor in chief, I've had to read many letters and comments and

see the traffic that has been just outstanding because of this Tesoro extension.

I have never seen the entire industry unite on anything so powerfully, and I also hope that you can think about every person that has ever surfed at Trestles. And please protect it. Thank you.

MR. STRAWN: Gary Scott Thomas and Alex
Mintzer. And a Sharon Koch, Michael Takayama. Any of
those folks here? How about if we change notes -- there
were a couple of green cards that we held out. How
about you take a turn here? Give me your name and I\*11
find you in the pile.

MR. SANDZIMIER: My name is Rick Sandzimier, and I had some prepared statements, but having listened to all the testimony today, I'm going to change gears just a little bit and try and focus on some things that I think we're losing sight of.

Good afternoon, Chairman Morales and honorable board members. My name is Rick Sandzimier. I'm a resident of the City of Mission Viejo for the past 20 years, a resident of Orange County for the past 32 years. Incidentally, the 32 years is the same year I moved to Orange County from San Diego County is when this road was put on the plans. So it's been in the works for a long time.

I'm a professional planner with more than 28

years of experience in the community development

transportation planning -- strategic planning and I've

served as the planning transportation commissioner and I

know what it's like to hear testimony like you're

hearing today. I currently serve as a board member

involved in workforce investment, creation of jobs,

economic development and public safety non-profit.

I come here tonight before you because we're already at night now, with all due respect, to ask you to approve the project that is before you. And this is where I'm changing gears. I had some prepared testimony, but I just want to put in context some of the things that I know as you as an urban planner for 28 years. And I want to focus on the independent utility of the facility and the request before you today is the 5.5 mile segment.

It has standing as a former resident of
San Diego County and a resident of Orange County, I've
got family that lives in Temecula. I travel out to
Riverside County and San Diego County for business. I
know that this road has independent utility because it
proves access to the 74. I have been involved in major
investment studies in Orange County. Looking at the
board between Riverside County, San Diego County and

L.A. County and I can tell you that there's a challenge on all fronts. It's no different than what you experienced down in San Diego where the 78 and the 15 intersect, and the improvements that were so recently done on the 15.

1.5

I travel those all the time. I've got family that comes out and takes alternative routes on the Ortega Highway, the 76 or the 78 to come visit me and vice versa. This project provides a benefit to them. There is a real development going on in San Juan Capistrano. 40,000 homes approved the 5.5 mile segment that independent utility provides benefit to that development.

It removes the traffic off the 5 Freeway, improves traffic flow and congestion relief for the people that are traveling on the 5. It also provides better access to those people who want to get to Riverside County, whether they want to go down the 74 or they want to travel down the 241 out to the 91 or the 15 or wherever else they want to go in the Inland Empire.

In 1993, I worked for a community that had the experience the Laguna Beach fires. I'll try to wrap up real quick. This is an important one. But for public safety standpoint, the independent utility of this facility in Laguna Beach and Irvine, when they were on

fire, there was limited access to the Canyon Road and some small roads, and it was a nightmare to try to evacuate people.

This road provides better opportunity to get people in and out of this new community -- existing community. I'll stop at that if you want to ask me some questions. I can go into a whole lot of -- but with all due respect, I'm asking for you to approve this project.

Orange County is investing its sustainability development. Billions of dollars are going to transit improvement. I have the pleasure to work on those. I can talk to you about that. We are looking at a multi-mode improvement strategy. This is just one piece if that puzzle. Thank you very much.

MR. STRAWN: Don Skelton, Paul Hernandez and a Patricia Colburn in that order.

MR. SKELTON: My name is Don Skelton. I live in Oceanside, California. I'm a surfer, and I'm here because I'm concerned about the fact that I think this is -- this is really going to be a 16-mile project. And I think it was kind of deceptive the way they segmented this application.

We have had so many bad situations with traffic polluting our oceans, people getting sick, I myself have had a fungus from being out in the ocean and I think a

lot has to do with the runoff. And the other thing that I think needs to be done on this particular issue is that because it has been changed to a five-mile portion of the road, that I really think the original CEQA document needs to be supplemented and resubmitted and therefore I would ask that you deny this application. Thank you.

MR. STRAWN: Paul Hernandez. Patricia Colburn.

MR. STRAWN: Paul Hernandez. Patricia Colburn.

Ivan Ascary. And should be followed by Dan Jacobson, it
looks like, and then a Chad Nelson.

MS. COLBURN: Good afternoon. I would like to thank all those who have opposed this freeway expansion through the decades of however long it's been proposed and whatever forms it's been proposed for their tenacity, for their perseverance to protect a national treasure.

I'm a big fan of surfers. When I was younger, they played a big part in my world view and their influence continues in how I live my life today, and I'm also a big fan of Marines. When it comes to rough men and women who stand ready to use violence on our behalf, I sleep like a baby.

My hope today is this board demonstrates leadership similar to that which denied the quail brush plant for being an unnecessary taxpayer burden. Will

you protect the comments? Will you preserve a natural wonder, or will you take a page from the Duke Cunningham School of Civic Duty.

This is about credibility and a councilwoman earlier today touched on this and coincidentally, we were probably reading the same materials because it did sound familiar. But I want to tie it back because she is gone and her rebuttal is gone, and I kind of want to tie it together before we leave today. This is about credibility. And this should be the easiest no vote of your tenure today or on the board.

Last week the L.A. Times reported that rating agencies give TCA the lowest investment grade rating while \$206 million of TCA notes are rated speculative or junk. Maybe in 2008 the mainstream public didn't know what a speculative bond is, but I can assure you we all know what a speculative bond is in 2013. We have been paying a heavy price in careers and loss of homes.

My understanding from Patti earlier today, though, I spoke about TCA is already renigged on a -- on a highway in Laguna. So they have a history of market failure. Furthermore, according to the L.A. Times article, ridership on California toll roads and highway expansion have never reached predictions, so we build them and no one comes. Thank you.

MR. JACOBSON: Good evening, Mr. Chairman and honorable members of the board. My name is Dan Jacobson. I'm from Tustin in central Orange County. I'm a retired member of the Board of Directors of the Richard and Donald O'Neil Land Conservancy and I was a close friend of Richard O'Neil, the patriarch of Rancho Mission Viejo.

I rise here today to speak against the requested permit. Any analogy to the high-speed rail, I think has to be rejected for a couple of reasons. One, that's going through multiple districts. This subproject is going through just your district. And two, that was planned to be built in segments. This was planned to be built all as one, a little over 16-mile route. And then it was rejected and now it's being built in segments.

So I think that the analogies simply do not work. And I think you don't have before you today the project. You have a subproject before you. And CEQA requires that you pass on the project, so I would encourage you to reject the permit until you have the project before you.

And I leave with a quote from Richard O'Neil in a letter he wrote to the Coastal Commission on January 31st, 2008. He said, "I built self-sustaining

1 communities that have greatly enhanced the future. Building for the future is the right thing to do. 2 Building to destroy the future is the wrong thing to 3 do." Building the 241 extension is the wrong thing to 4 do. Thank you. 5 MR. STRAWN: Again, I may have butchered this 6 7 name, but Mahgum Asgarian. FEMALE SPEAKER: He went. 8 MR. STRAWN: Chad Nelson. 9 FEMALE SPEAKER: He had to leave. 10 MR. STRAWN: Eva Lydick and then Andy Quinano. 11 Izzy Anderson. Going through them fast now. There's a 12 Kira Monahan. Devon Howard. Okay. So after Devon, 13 there's a Fred Mertz, if he is here. I didn't make that 14 15 up. And a Gisla Cosner. MR. HOWARD: There's not much more I can say. 16 I feel that I'm opposed to it. I help run a \$38 million 17 dollar business here, 20 years. I just have a quick 18 question and I guess if I can, when I think of toll 19 roads and think about what was done with Laguna was this 20 selling this idea of helping traffic and really what it 21 did was it opened up a tremendous amount of development 22 which impacts water quality. 23 So I'm wondering if this thing goes through all 24 a way, do we look a little bit forward and think about 25

the development that comes as a result of because a lot of the permitting for that development, it can't happen if the infrastructure's not there. Yes, There are some in the works, but they stop there. Once this things goes all the way through and we all know that this is a pig with lipstick. It is going to go through eventually if passed.

Do we think that far ahead about the water quality issues that are caused by the future development that will be based off of this and keep in mind there's water quality issues and we are in a water crisis. Lack of water. So those are the things that concern me and that's why I'm opposed, and I was just wondering, maybe a yes or no, are you allowed to look that far forward on future water quality issues based off the tremendous development, based around that road? Is that a yes or no?

MR. MORALES: I think we said we'll all base our decisions on the record before us.

 $$\operatorname{MR}.$$  HOWARD: I thought I would try. Thank you. Appreciate it.

MR. STRAWN: One more time. Fred Mertz. Gisla Cosner. Steve Williams. He'll be followed by Marty Beson. And then Bond, just Bond.

 $\mbox{MR. WILLIAMS:} \mbox{ Thank you. Thank everybody for }$ 

the recitations. I know it's a long, long session here.

I'm Steve Williams. I'm a conservation biologist and also an executive committee member of Surfrider West

L.A. Malibu. Came down with a bunch of folks.

As I came down in 2008, when I got this cool shirt and I'm wearing here again and I'll wear it again and again until this thing is put to rest. So anyway, I believe the currently proposed upper watershed segment of the project is piecemealing of the entire 16-mile project, which is to be considered as such and is a violation of CEOA.

I also think that the baseline water quality studies one to two years minimum needs to be precluded from any portion of the project rather than be conducted concurrently with the project. These studies should target predicted impacts such as brake dust, petroleum products, et cetera, associated with highway runoff as well as sedimentation rates from increased impermeability -- impermeable surfaces of highways.

In my 15 years of monitoring water quality and sensitive species in coastal Southern California streams, my experience is this: Where you have roads along the creek corridor, you have trash, water quality degradation can introduce invasive species. For example, where I work in the Santa Monica Mountains,

Louisiana crayfish have been introduced along Malibu and Topanga Creek Highways in the creek there and are devastating the populations of native amphibians as their eggs are a delicacy for crayfish. That's one example of many.

Also, while doing biannual creek cleanups with volunteers along these creek corridors and along these roads, we removed thousands of pounds of auto-ejected trash and roadside dumping sites. I often wonder what the creek would be like --

MR. STRAWN: Your time.

MR. WILLIAMS: I'm sorry. Well, just like to wrap up to say -- okay. Please deny the TCA permit. Thank you very much.

MR. BENSON: My name is Marty Benson. Thanks for your patience in letting me speak. I want to start with the elephant in the room or at least it appears to me and speak to the independent utility issue.

Roads create traffic. Anyone with a cursory understanding of the history of automotive transportation can see that when you build a road, it gets congested. So this road segment only has utility for the TCA, not the overall mobility of the community. It's going to create congestion.

And second of all, I actually attend all of the

TCA meetings and most of their financial committee meetings, and their failed experiment. They were supposed to monetize roads by incurring debt and then pay off the debt with the tolls from the road by 2040. No scenario that they can currently articulate allows them to do that.

They have the impunity and monopolistic advantage of a public entity and that avarice greed and salesmanship of a private corporation. To allow them to spend another dollar of revenue on PR, attorneys and lobbying is a fraud on the people of California. I really hope that you will deny this permit. Thank you.

MR. STRAWN: No, that's all they wrote down.

Ryan Wiggins. Then a Mark Babski and an Israel Adina.

MR. WIGGINS: Good evening. I'm Ryan Wiggins.

I'm the climate change director for an organization

called Transforming California. I'd just like to say

that this project is really a 20th Century band-aid for

a problem that really requires a 21st Century solution.

A lot has changed since 2008. We now have a state climate change law, AB 32 which is in effect, and we also have complimentary piece of legislation which is called SB 375. SB 375 is our state's recognition that we must reduce urban sprawl and we also must provide alternatives to traditional automobile traffic in order

to combat climate change.

This project here is really a 20th Century planning relic. We need to go do -- move forward is to actually invest in public transportation, biking and walking corridors, such as trains. These are the type of solutions we really need to look forward to. We have a saying in the transportation planning community which says that fighting congestion by adding a highway capacity is like fighting obesity by losing your thumb.

What that really means is if you build or expand a freeway, yes, yes you will release some congestion. But give it a couple of years, give it four or five years. Empirical studies actually show that you will get induced traffic from induced development and you'll be back to square one.

And in terms of water quality, what will this get us? This will get us more parking lots, this will get us more roads, this will get us a lot more sprawl, which is going to get us more urban runoff. And that will directly impact this region, and then they will come back to you and they will say, we need this next section to move forward. And they will -- they will show the study about the traffic that was induced from this, and they will make the same case again.

And we can go ahead and decide whether to go

ahead and build a new segment or we can say at this 1 point, no. We need to look at real alternatives, we'll 2 create real solutions to this problem. Thank you. 3 MR. STRAWN: Mark Abski or Israel Adina. Scott 4 Harrison. Dan Sulberg. 5 MR. HARRISON: Thank you for staying late 6 tonight. I'm a volunteer as well and through that 7 process, I've become involuntary --8 MR. STRAWN: Your name, sir? 9 MR. HARRISON: Scott Harrison. 10 MR. STRAWN: You took the oath? 11 MR. HARRISON: I will give my opinion whether 12 it's good or not. I signed the sheet, but I didn't 13 have -- do we have to tell the truth here? Well, I 14 appreciate your staying late and hopefully, make this 15 briefer than it already has been usurped on from that 16 17 part right there. But three points that I would like to cover. 18 They have been covered today already. One of the major 19 arguments for the road is the jobs. The jobs will be 20 temporary. The roads will be permanent and the damage 21 to the environment will be permanent, so when the jobs 22 are long gone, the road will still be here and causing 23 the problems that we're here to try to figure out if the 24

road will actually cause these problems.

25

Number two, what brings us sort of unsavory pall over the proceedings today are the fact — and you have seen it here in San Diego — is toll roads. That the toll roads eventually, they're bankrupt. Esther talked about this a little bit. All the monies being made up front; therefore, I can see the enthusiasm by a group like TCA, well, let's build a toll road; big money grab.

They -- the local toll roads have actually gone down because the use has gone down. The toll roads in the other parts of the state went bankrupt and had to be taken over by municipalities to recover those costs to the taxpayer, so we all pay for those types of things.

Marty talked about an elephant. I'm more the 800-pound gorilla that's here to talk about the clean water. You have all heard the saying, all stuff flows downhill and mitigation, filtration, CEQA, NEPA, swales, whales, all that stuff, when you come to a significant reign event, the stuff is going to continue to flow downhill anyway. And just about everything that we value here today, we're talking about is downhill from this road.

Please deny the permit and thanks for staying late again tonight.

MR. STRAWN: There are about five more here.

This one, I just can't make -- actually, I'll go down the person that signed the oath is Eleanor Robbins.

There might be a Norris Robbins or something. No? And just calling everybody once. If I called your name and -- Valerie Johnson, followed by a something Richmond.

MS. JOHNSON: Hi. I'm Valerie Johnson. I'll keep it short because I know everybody wants to get home. Thanks for your patience.

I listened to many of the comments in the other room from the elected officials. I couldn't help but feel that the claim that is only about a short segment that Tesoro extension is at best disingenuous, and I couldn't help but be struck by how many who were representing City Council were also part of the TCA board. It doesn't seem to me that these folks could possibly be unbiased about this.

It sounded really good on paper. The thing about safety and more access and weighs out in case of an emergency. Who wouldn't be in favor of that? The problem is that every place toll roads have been built, development has followed. And as many as the forms the speakers have said is more detail, the sprawl, the development follows and then so does the traffic. It's at best a Band-aid.

I also want to say that it makes me feel a bit  $% \left( \frac{1}{2}\right) =\frac{1}{2}\left( \frac{1}{2}\right) =\frac{1}{2}$ 

1.5

1 strange to be here speaking on the opposite side from so many representatives of unions that I see here, since 3 I'm a proud union member myself. But I think that this jobs versus conservation dichotomy that has been set up is a very false one. We need to have the jobs, but they should be jobs that are sustainable and contribute to a better environment. Taxpayer money should not be spent on something that is going to degrade our environment. Instead it should be spent on increasing solar energy and perhaps some of the people, you know, the taxpayer money could be much better spent helping to much more quickly truck out the toxic awful that was left behind by San Onofre nuclear generating station. Thank you. MR. STRAWN: Charles Richmond and then John Holder and a Larry Smith, and then we have T.M. Johnson. And was there any other green cards that didn't -actually, why don't you come up next. DR. LOCKREED: My name's Dr. Bill Lockreed. I'm currently retired, but I spent 45 years in the aerospace industry as an engineer and 25 of those as a program manager, relatively large programs. And I'm just amazed. I got prepared notes, but as I heard for this last hour some of the bizarre comments. Number

one, taxpayer dollars being used for this.

There's no taxpayer dollars being used.

2

4

5

6

7

8

9

10

11

12

13

14

15

16

17

18

19

20

21

22

23

24

25

Number

two, just going through a state park. It's not going through a state park. Number three, it's going to be 16 and a half miles long. It's not. It's 5.5 miles long. What you got in front of you, the CEQA which your staff reviewed, which you -- you're supposed to vote on only the CEQA.

What we've got here, you got a gold standard on how a highway will be built. It's got this porous pavement which is very high tech. It's got a very sophisticated filtration system. They have done -- the rest of California will look at this as the best highway in the State of California. So forget all this other stuff you're hearing, because most of it is just hyperbole.

The important thing is 5.5 miles, the CEQA study was approved after extensive study by your own staff. Go ahead and approve this thing and let's move on and get on with this thing and approve what your staff is recommending. Thank you.

MR. STRAWN: T.M. Johnson.

MR. JOHNSON: Sir, once again, I want to thank you for your time and your committed efforts to see one way or the other the truth of the matter and for your diligence in giving a good report on it.

I've sat in the back from the beginning since

this morning and I've listened to both sides and I'm for it. I've seen growth. And I'm from San Diego and I know what it did when 805 went over the 8. When nobody had to drive 163 to go north. And so with that is going to come production. There's going to come jobs.

There's going to be more schools. We have a state that everybody wants to live in. We have kids who want to own their own homes one day. We have to put them somewhere.

So we have to do something to make that available for them. I want to know how many people in this room do not drive a car. If we're going to get down to the brass tacks of it all, it's about traveling. The best direct approach to a situation is forge straight through. This is a hurdle we can get over it or we can let it stop us. But we've got to do one thing or the other. Stop production or make room for others.

I've seen road rage. I know what it's looks like. I've been in L.A. where the traffic was stopped for longer than a half hour to go five miles. So if this helps a community grow and it gives them the time they need to get to where they're going without leaving a half hour earlier, we need to help them.

If it's about the environment, we waste more gas sitting still than we do traveling. That's going to

help everyone in the long run. I's tell you what. I wouldn't want to go five miles to the grocery store over a dirt road to get there and get back on bicycle. Just telling you, man.

MR. MORALES: Okay. Those are all the public comment cards that we got.

MR. SMITH: You called me and you didn't let -give me the opportunity to speak. I was walking up, so...

MR. STRAWN: Your name?

1

2

3

4

5

6

7

8

9

10

11

12

13

14

15

16

17

18

19

20

21

22

23

24

25

MR. SMITH: My name's Larry Smith. I presently reside at Provonda, which most folks know as Long Beach in Signal Hill area, and I'm obviously here to ask you to deny the permit. I've been indigenous for over ten years, and I probably spend about 99 percent of my time reporting on the genocide or forms of genocide perpetuated against indigenous peoples and their respective first nations.

And one document that this board may or may not be familiar with that does apply, is the United Nations declaration under the rights of indigenous people and was passed by the nation's general assembly on September 13th, 2007. And I want to refer to two articles. Article 8, Section 1 specifically states that "Indigenous people, individuals have the right not to be subject subjected to forced assimilation or the destruction of their culture."

Article 11, Section 1 specifically states,

"Indigenous people have the right to practice in and
realize their culture, traditions and customs. This
includes the right to maintain, protect and develop the
past, present and future manifestations if their
cultures such as archaeological and historical sites,
artifacts, designs, ceremonies, technologies and visual
and performing arts and literature."

Now, there are 20 more articles that equally apply in this situation, and I wanted to ask that all of you in this room, staff, the board here, members of the TCA community members, not be complicit in committing an act of genocide by allowing this part of the toll road to destroy a portion of what's remaining of the nation. If you destroy the nation, you destroy the culture, that's called genocide. So I'm asking you to deny the permit. Thank you.

MR. MORALES: Okay. That's it for the public comments. I think we have been going for a while and our court reporter probably needs to rest her fingers. Yeah, I know that NGO's might.

Okay. I'm going to give you guys two or three minutes max. I'm going to add it to your time if you

wish to add that because we do believe that you used your 30 minutes.

1.

MR. WHITE: I have no objection to that. Thank you. And I appreciate your patience. I will try to make it brief. I want to bring it back. We heard a lot of testimony today -- bring it back to the issues that you're faced with today, the issues that pertain to your jurisdiction and what your options are today.

But first I want to respond to a couple of misconceptions that have been floated out there, a couple of important ones anyway. The first is with respect to the SAM. We heard that because the TCA has looked at the SAM and tried to comply with the SAM, that we shouldn't be complaining about the HMP and having to do additional HMP conflicts with the timing of that.

The SAM is a planning level document. It's not a project level document. It's not intended to be a project level document. I think you heard from one of authors of the SAM, PWA last time that this was not intended to govern project level decisions. It's exactly what the county HMP requirements are designed to do. That's why your staff is recommending that those be complied with. What we're saying is until that analysis is done, you should not be hearing this application.

So this one, we think is a no-brainer. You

should just -- you should deny this application, require they do the analysis before taking any further action.

To get back to the larger issue, the issue of what is the project and whether the project has independent utility.

I think the biggest misconception that we have so far tonight is that this 5.5 segment of toll road is needed to serve the Rancho Mission Viejo development.

The Rancho Mission Viejo development was approved by Orange County. It has its own transportation plan. The county itself determined that the toll road was not necessary, was not a necessary part of the transportation plan for that project. The transportation will be adequately served for those 14,000 units if and when they're ever built by that transportation plan as part of the project.

It includes an arterial called F Street which as TCA itself has noted, is -- would serve generally the same purpose as the toll road. It's a multi-mobile full access road that people can drive on, they can walk on, they can ride their bike on, they can access it from side streets unlike the toll road.

It is a complete fallacy that the toll road is needed at all to serve Rancho Mission Viejo. That is a critical point that you have to understand. So back to

what are your options or what are your obligations at this point. I think I've already mentioned that you're required by CEQA to make findings before you approve the project with respect to the significant impact. This is something that you're not — there is no definite of the TCA on these findings. They have to be independent findings.

1.3

I should -- CEQA provides -- TCA is wanting to use the 2006 EIR for this project. There is a process under the CEQA regulations for using an EIR from another project for a separate different project. Those regulations say if you want to do that, you take the EIR, you circulate it the way you circulate all the EIRs, you recirculate it for 30 days. You have to respond to comments just like you would under a normal CEQA process.

If TCA wanted this to be a separate project, they could've taken advantage -- if they wanted to use the 2006 EIR, they could have taken advantage of that process and done that. They chose not to. Instead they chose to call this a segment or a -- a phase or whatever you want, of the original project. They relied on the 2006 EIR, and that's all you have before you to make your findings. That EIR has over a dozen water quality related significant impacts.

You found in 2008 that the mitigation provided for those impacts was not enough to mitigate those significant impacts. You should do the same thing today. It's not a difficult decision. They want to make this a separate project, let them go through that process. They haven't done it yet. They've only given you one option and that is to make mitigation findings for the project as a whole. We urge that you do what you did in 2008 and reject the project. Thank you very much.

MR. MORALES: Break, folks. And as soon as we come back, we're going to start with TCA and then we will go to staff.

#### (Recess)

MR. MORALES: Please take your seats. Okay.

Folks, the lights will come on. It's not from -- it's not from the -- it's just an energy-saving timer. It should indicate how long we have been going. So I think that Mr. Thornton, you're your okay starting in semi-darkness.

MR. THORNTON: No problem, Mr. Chairman and members of the board. We appreciate your patience very much. I want to bring this hearing back to where it began, Mr. Chairman. Your introductory comments indeed with having witnesses take the oath was, I think it's

important to focus.

2.5

Why is it that witnesses before a water board hearing on the WDR are required to take the oath because you're sitting as quasi-adjudicatory body. You're not sitting as a transportation policy entity, you're not sitting for the transportation commission, you're not sitting for the water quality entity, you're not sitting as a greenhouse gas entity, you're not sitting as a legislative body. You're the regional water quality control board and your obligation is to apply the rules and regulations of the State of California applicable to waste discharge. That's your role and responsibility.

That's why as the chairman appropriately noted this morning, there are restrictions on ex-parte communications because you're sitting as a quasi-adjudicatory body. So your obligation is to decide this matter on the basis of not emotion, not policies about growth in California, not whether some of us would prefer to have a population of less than 38 million people, but rather to fairly apply the laws of the State of California as they apply to water quality and the regulations of the State of California as they apply to water quality apply to water quality and the regulations of the State of California as they apply to water quality and has been articulated in your basic plan and the water committee quality facts of this matter.

And the facts of this matter are as your staff has articulated that you have a project before you that involves the impact to four-tenths of an acre in stated waters that has 15 to one mitigation ratio, an unheard of mitigation ratio, but your staff has drafted a tentative weight discharge order that requires this agency, this public agency by the way, public agency that represents two million people live in Orange County.

To me, the highest water quality standards of any highway in the State of California. That's what your staff is requiring. So your obligation is to apply the law to the facts — to the facts presented, and there have been no facts presented here today to contradict the findings of your staff. And I refer to paragraph Roman 2, dash, K on Page 8 of the tentative order where your staff findings are through compliance — quote, through compliance with the waste discharge requirements of this order, the project will not result in State water quality standards being violated.

And in Roman two, dash L, on Page 9 of your tentative order, your staff says, quote, the order contains waste discharge requirements to ensure beneficial uses are maintained or enhanced through mitigation and monitoring requirements for impacts to

waters of the State.

With regard to the CEQA issue, your council has advised you that you are obligated as a matter of law to presume that the CEQA documentation prepared by the TCA complies with CEQA. Now lawsuits have been filed.

There is another entity, the judicial branch of our water system whose authority and jurisdiction is to review the TCA CEQA determinations. And they will do that in due course.

And a judge -- Superior Court judge and perhaps a court of appeals will decide that issue, but that's an issue to be decided in that venue, not in this venue.

Your council has advised you that there are no -- there is no basis to require additional environmental documentation.

Now, we have heard testimony on a variety of matters. Again, we have been here a long time today. This project comes nowhere close to Trestles, has nothing to do with Trestles. It's not going to impact Trestles. It's nowhere to Panhe. It's ten miles away from Panhe. There are no sacred sites. There are no burial sites. There are no facts to suggest that this project will have those impacts but again, refocusing on the water quality issues, there's been no facts presented to you today that contradict your staff's

recommendations to approve this WDR.

Finally, I just want to respond briefly to suggestions that determination by the opponents that the denial without prejudice in 2008 somehow constituted some kind of binding determination. Again, let's focus on the law. The State water board's regulations Section 3831H provides denial without prejudice, means inability to grant certification for procedural rather than substantive reasons.

This form of denial carries with it no judgment, so the suggestion again that the denial without prejudice of the certification in 2008 has any applicability to this proceeding is simply wrong as a matter of law. I submit to you, Mr. Chairman and members of the board, that you have before you a project that meets all of the applicable water quality standards protects the beneficial uses.

That's the role of the water board and we urge your approval of this WDR. Thank you for your time and patience. Thank you very much.

MR. MORALES: Are there any further comments by staff at this point?

MR. BRADFORD: Thank you. In closing, I would like to clarify a few pieces of information brought up today. Approving projects based on a refined conceptual

design plan at the time the WDR are issued is common practice by the water board. Therefore, approving the WDR for this project during this stage is appropriate.

Project impacts to water have been avoided and minimized to the maximum extent practical. The order contains requirements that are specific and enforceable. Staff finds that the mitigation requirement of the order adequately replaced aquatic resources that would be impacted by discharges of fill associated with the project.

The compensatory mitigation sites must be maintained and protected in perpetuity in a manner that maintains or improves the functions and values of the sites for the variety of beneficial uses of water that it supports. The order requires that TCA provide annual reports for compensatory mitigation sites until the sites be all long-term success criteria identified in the approved mitigation and monitoring plan that it met to satisfaction the San Diego Water Board.

Moreover, TCA must provide financial assurances for the mitigation sites acceptable to the San Diego
Water Board. The financial assurances instrument
shall -- shall allow the San Diego Water Board to
immediately draw on the financial assurance if the
San Diego Water Board determines in its sole discretion

that TCA has failed to meet the mitigation obligations.

1.5

There were some comments made about cultural and archaeological impact. Please keep in mind impacts to archaeological resources are impacts that pertain to the adequacy of the environmental documents prepared by TCA and to resources outside the board's purview.

There were also comments regarding the runoff management plan. Revised tentative order requires that the updated runoff management plan comply with the Orange County HMP and water quality management plan. These requirements must be met regardless of when the runoff management plan is updated and submitted to the water board.

A suite of BMPs -- a suite of appropriate BMPs will be installed to reduce the discharge of fluids in the project runoff. Incorporation of the BMPs into the on-site drainage system will result in acceptable runoff water quality before entering the receiving water.

Staff has considered the testimony given today and maintains its recommendation to adopt the revised tentative order. Thank you.

MR. MORALES: I think that concludes all of the testimony that we are going to be receiving on this matter, so at this point we go into our deliberations; correct.

MS. HAGAN: So Chair Morales, so formally closing the public hearing?

MR. MORALES: Yes. At this point, we are formally closing the public hearing. Thank you all.

So we have heard staff's recommendation and think -- oh, boy, the board -- where are we, folks?

MS. KALEMKIARIAN: I'll start. I'll start because I know we all want to get home. And I first want to thank both sides of the issue because this was very helpful to me today, and I feel that while we got sidetracked sometimes on transportation policy and good serving spots, we did get a very good exposition of the issues.

I guess what's most persuasive to me, being —
not having been here in '08 when this was last reviewed,
was reading through the attorney general's complaint or
writ, actually, because I do not believe that the
project is Tesoro, and I think that the project has been
presented is the entire highway. And the reason I think
that is that there have been no alternatives at all
brought forth by the TCA to tell us well, this is the
first segment that's needed because we've got these
homes here. It's not going to have an environmental
impact. The water quality standards will be met, but
the rest of it, what's happening there?

There's been no explanation. And from what I can gather from all the evidence that was presented to us, that was a very big issue in 2008, and it's still an issue. And there's not alternatives being presented. I think the staff has done a wonderful job. I don't -- I don't question the staff's conclusion that this segment meets water quality standards. That's not why I'm going to vote against the staff's recommendation. It's because I think that is not the project. In honesty, it is not the project.

If this had come forward as the entire highway, or an alternative to the entire highway and the environmental impact and the water quality -- not the -- the water quality issues, the discharge permit had been everything that we evaluated, I'm not going to do transportation policy. I'm not elected official in Orange County. You are correct, sir, our job is as an adjudicating body and as regulators, and I do not think we were provided with the project, and I think the staff evaluated what it was presented with and did a great job, but we have a different function.

So I can't approve the staff's recommendation.

Now, I'm persuadable otherwise, but I just don't believe that we have been given the project. So as the attorney general says in her first cause of action, it's not been

explained, the environmental impacts or the evaluated for the entire project and the water quality standards by definition as well.

MR. MORALES: Anybody else or should we vote?

we would lose it.

MS. KALEMKIARIAN: Am I standing alone perhaps?

MR. STRAWN: I wish I could totally agree with

you. Because I don't like this project. I don't like

the toll road through the hill. I don't like what it

does to endangered species. I don't like the fact that

it's disturbing some tribal sites. But as the water

quality control board of San Diego region, those cannot

be the deciding factors. If we were to decide using

those factors, our ruling would be appealed and I think

So just maybe it's blinders on, but looking at the project that we were presented, and I -- likewise, I don't think we can expand it to some potential larger project, even though we might believe that could happen. Looking at the evidence that's in front of us and looking at the revised tentative order and what it is we're approving, I reluctantly think I need to vote in favor.

MR. ANDERSON: Well, I'm not afraid of slippery slopes. This is a 5.5 mile section serving a fairly large planned community, and I will support the --

second your -- is that a motion?

MR. MORALES: Net yet.

MR. ANDERSON: I would support you on support the -- I think it's a whole other discussion for when we do move through the sacred sites and when we do go down towards the I-5 connection, and I'm -- I agree that will be a project and it's part of the project. In this case, I feel we're -- 5.5 well mitigated, and so I will support the staff's position on this.

MR. ABARANEL: I think the project that's in front of us is actually pretty clear. It's the project that was presented here in 2008 and rejected by the people of California in the United States of America. I have heard from Orange County elected officials more or less heard from the counsel, Mr. Thornton, that the project is the entire extension from where 241 ends now to somewhere intersecting Interstate 5 and the environmental impact report that is before us — that's not actually before us — it was before us. Clearly evaluates the whole project — that project was rejected and I don't see any reason to accept part of it.

I feel as though somebody came before this board and the Coastal Commission and the Department of Commerce basically the people of California and the United States some years ago and said we want to build a

bridge and that was rejected. And somebody is coming back now and saying let's build a quarter of the bridge. It's not going to impact traffic. Right. Not going to cost as much. It's not going impact this or that now, but the whole project is clearly identified as impacting water quality and many other things.

I think our obligation here is not to be blinded by a representation of part of the project, but to recognize that the entire project impacts water quality in a way that this board should not support.

Some people might say I made up what the project is, but I went to the website of the Transportation Corridor Authority and it shows the project going all the way through Interstate 5, somewhere kind of in San Diego County. I don't know if that's where they're going to do it.

But that's the goal of their project and they're asking us to support that, and I cannot.

MR. MORALES: Wow. I'm really torn on this one because while I got to say it's a -- a story. Having traveled on the 241 often, but the -- the time I recall actually traveling on the 241 was during one of the big fires that we had when my wife and I were at a conference in the desert and our two young children were with a good family friend at our home here in San Diego

and fires raged all over the county. And the only way that we were able to get home to our kids with all the roads shut down was by taking a portion of 241.

2:3

So I understand personally the utility of a number of roads for safety reasons. And I personally benefitted, you know, by it. I'm grateful for that.

But that really can't be a part of my decision and the decision will be based on the information I have before us. I think my decision actually might be different if it were the entire segment, frankly. But as a five and a half mile, I guess, portion of the overall project, I really am sort of the same mind as two of my fellow board members.

And -- and I -- I think -- and I've said many times that we have the best staff in the state and they do excellent work and, you know, I take them at their word, and I know that their work and analysis is thorough and is as good as we're able to get, but we have to make some sometimes difficult decisions and I don't know anyone who's ever surfed at Trestles. I've never been there. I don't go to Trestles and, you know, okay, folks. It's going to impact Trestles.

I don't know. As I see it, the project as envisioned may end up there; may not. I don't know. I do think it's more than five and a half miles, though.

I was torn with a lot of the questions about CEQA and TCA, you know. They went -- they provided us with an NOD, which -- which I think is very, very helpful.

But I think there are some ambiguity in what we are required to do and not do in terms of our analysis, and I know there are arguments that go both ways. And we are a semi-adjudicative body and while the threat of litigation is always a possibility for us, quite frankly, it's going to happen no matter what we decide. So you know, it is with frankly a lot of reluctance that I can't support the staff.

MS. KALEMKIARIAN: I want to take a stab, if I might. But are you finished, Chair?

MR. MORALES: I am.

MS. KALEMKIARIAN: Because really, it's only when I put this in my mind in context because I was wavering back and forth because when I looked at the way the AG analyzes it, it hit on — the nail on the head for what was bothering me. And that is the description as the project in quotes as consisting only as the Tesoro extension. I'm reading from the complaint — the grid — as the first 5.5 mile segment is contrary to decades of representation by the TCA as well as its most recent characterization of the Tesoro extension as the first step towards completion of the entire Foothill

South extension.

This is not an adequate project description and that's what bothers me. To say that this has an independent beneficial review, I have to refer to counsel for the NGO, said look, there's already been a transportation plan approved. And it's not my business whether there's been an independent beneficial use. That's a transportation question.

My business is have I been given a project description that's accurate to make a water quality decision in it, and I don't think that was the staff's task, frankly. They had their application. They reviewed the application. From a public policy perspective, I do not believe that the project description is genuine. And if that project description is the entire highway, show me the entire highway and then we make a decision if water quality standards are going to be compromised. We were not presented with that, which Mr. Abaranel said.

And it's not that I like it. I'm not a big fan of big highways. I'm not sure that I wouldn't prefer to see there be less growth, but, you know, the gentleman from the union who spoke last was very eloquent. We can't just stop growth in the state, and that's what I'm not about. But I do think you have to be genuine and

accurate and I do not believe the project description is 1 accurate the way it's being presented and that's my 2 3 problem. So... MR. MORALES: I know. Okay. So what do we do 4 here, folks? I get a motion either way. Anybody? 5 MR. ABARANEL: I move we do not approve 6 tentative order R92013 triple 07. 7 MS. KALEMKIARIAN: Second. 8 MR. MORALES: We have a motion that we not 9 approve the tentative order before us. All of those --10 MS. HAGAN: Mr. Chair, may I make a suggestion 11 just for you to consider. If that motion were -- the 12 board is inclined to go -- one -- one option is for the 13 board to allow staff to draft a resolution stating the 14 board's reasons for not approving the project, that 15 would be brought back at the next meeting, but it's not 16 required but it would give an opportunity to more 17 clearly refine the reasons for that action. 18 MR. ABARBNEL: May I respond. That's always 19 possible, but I think the reasons with one exception 20 that I have, I tried to articulate. I hope they're on 21 the record. If it's the opinion of counsel and the 22 senior staff, that would be very important to do, I 23 would be happy to go along with it. But if it's not so 24

important, I just as soon proceed now.

25

1	I do have another item that's important to me
2	and maybe that would be which I haven't articulated
3	yet. It's not important as the one that I did
4	articulate, so I would like to know just how big a deal
5	this is.
6	MS. KALEMKIARIAN: I we were both just
7	discussing it, and I do think you, the board members,
8	have fairly clearly stated their views in their
9	deliberations, so I don't think a resolution is critical
10	at this point.
11	MR. MORALES: I'm all for not punting. I
12	like I said, that's why we make the big bucks.
13	So there is a motion and a second that the
14	tentative order not be approved, and I guess I'll call
15	for a vote. So all those in favor of the motion as
16	stated nonapproval of the tentative order, signify by
17	saying aye.
18	IN UNISON: Aye.
19	MR. MORALES: Those opposed?
20	MR. ANDERSON and MR. STRAWN: No.
21	MR. MORALES: Three, two, motion carries. I
22	think that's it for tonight.
23	(Whereupon the hearing was concluded at
24	7:15 p.m.)
25	* * *

1	I, Johnell M. Gallivan, Certified Shorthand Reporter for
2	the State of California, do hereby certify:
3	
4	That the hearing was taken by me in machine shorthand
5	and later transcribed into typewriting, under my
6	direction, and that the foregoing contains a true record
7	of the hearing proceedings.
8	
9	
10	
11	Dated: Thisday of, 2013,
12	at San Diego, California
13	
14	
15	Johnell M. Gallivan
16	CSR No. 10505
17	
18	
19	
20	
21	
22	
23	
24	
25	208
	208

State of California Regional Water Quality Control Board San Diego Region

### EXECUTIVE OFFICER SUMMARY REPORT June 19, 2013

ITEM:

9

SUBJECT:

Public Hearing (Continued): Waste Discharge

Requirements: Foothill/Eastern Transportation Corridor Agency, Tesoro Extension (SR 241) Project, Orange County (Tentative Order No. R9-2013-0007) (*Darren* 

Bradford).

PURPOSE:

To consider adoption of revised Tentative Order No. R9-

2013-0007, Waste Discharge Requirements for the

Foothill/Eastern Transportation Corridor Agency (F/ETCA),

Tesoro Extension (SR 241) Project, Orange County.

RECOMMENDATION:

Adoption of the revised Tentative Order No. R9-2013-0007

is recommended.

DISCUSSION:

This Executive Officer Summary Report (EOSR) supplements the EOSR and Supplemental EOSR provided for Item 8 of the March 13, 2013 San Diego Water Board meeting (Supporting Document No. 1). At that meeting, the San Diego Water Board opened a public hearing to consider adoption of the Tentative Order for the Tesoro Extension (SR 241) (Tesoro Extension or Project), which was attended by over 200 people. The San Diego Water Board heard extensive testimony on the Tentative Order from a large diverse group of stakeholders including San Diego Water Board staff, F/ETCA, Save San Onofre Coalition (SSOC), elected officials, and other interested persons. The testimony included concerns that F/ETCA's Final Subsequent Environmental Impact Report (FSEIR) is not a valid final California Environmental Quality Act (CEQA) document that the San Diego Water Board can rely upon in considering adoption of the Tentative Order.

At the conclusion of the hearing proceedings on March 13, 2013, the San Diego Water Board continued the public hearing to today's meeting to allow staff and counsel adequate time to 1) evaluate the comments submitted on CEQA compliance, 2) prepare responses to the remaining issues, and 3) draft revised conditions and/or additional

June 19, 2013

findings as appropriate for inclusion in the Tentative Order.

As directed by Board Chair Morales at the March 13, 2013 Board meeting, San Diego Water Board member questions (Supporting Document No. 2) were sent to F/ETCA and SSOC and responses were required by March 29, 2013. Timely written responses were received from F/ETCA and SSOC on March 29, 2013 (Supporting Document Nos. 3 and 4). Additional questions posed by Board members during the March 13 Board meeting will be addressed during the Board staff and F/ECTA presentations at today's meeting.

On April 18, 2013, the F/ETCA Board of Directors adopted Resolution 2013F-005 entitled, "A Resolution of the Board of Directors of the Foothill/Eastern Transportation Corridor Agency Approving Addendum to Final Subsequent Environmental Impact Report and Approving Conceptual Design of the Tesoro Extension Project' (Supporting **Document No. 5**). In adopting the Resolution, the Board of Directors approved a conceptual design plan for the Tesoro Extension Project and adopted an Addendum to the Final Subsequent Environmental Impact Report (FSEIR) which can be used to fulfill the environmental review requirements of CEQA for the Tesoro Extension (Supporting Document No. 6). F/ETCA filed a Notice of Determination regarding the approval and adoption of the Resolution with the State Clearinghouse on April 19, 2013 for state agency review as required under CEQA Guidelines Sections 15205 and 15206 (Supporting Document No. 7). San Diego Water Board counsel has reviewed the information submitted in responses to the Board's CEQA questions and considered the findings and conclusions of the F/ETCA Board of Directors in their adoption of Resolution 2013F-005. Based on these and other considerations, San Diego Water Board counsel has concluded that the CEQA documentation provided by F/ETCA is adequate for the San Diego Water Board, as a responsible agency, to rely upon in considering adoption of the revised Tentative Order.

The testimony of participants at the March 13, 2013 Board meeting also included concerns with the Tesoro Extension Project meeting the coarse (bed material) sediment supply preservation requirements of the 2011 Southern Orange County Hydromodification Management Plan (HMP). The testimony focused on how the construction of the Tesoro Extension would affect the supply of bed material sediment

June 19, 2013

to Chiquita Creek, Gobernadora Creek, and San Juan Creek. F/ETCA testified that the findings and conclusions of the *Baseline Geomorphic and Hydrologic Conditions Report* for Rancho Mission Viejo (PCR, PWA, and BHI, 2002), demonstrated that constructing the Tesoro Extension through the headwater channels in Chiquita Creek and Gobernadora Creek would not adversely impact the supply of bed material sediment to those streams. The SSOC maintains that neither the overall purpose nor the detailed findings of the *Baseline Geomorphic and Hydrologic Conditions Report* support F/ETCA's assertion.

Tentative Order No R9-2013-0007 has been revised to address concerns regarding Project impacts to the coarse bed material sediment supply to downstream receiving waters. The Tentative Order now requires F/ETCA to submit and implement an updated Runoff Management Plan by October 31, 2013, prepared and certified by a properly qualified engineer, that clearly indicates the means for compliance with all of the requirements in the HMP, including those regarding coarse bed material sediment supply. The HMP contains provisions for avoiding coarse sediment yield areas and implementation of measures that allow coarse sediment to be discharged to receiving waters to prevent sediment deficit. A detailed discussion of this issue can be found in response to Comment No. 1 in the San Diego Water Board Revised Response to Comments document (Supporting Document No. 8). This document replaces and updates the previous version that was prepared for the March 13. 2013 Board meeting. The Revised Response to Comments document addresses all timely submitted comment letters that were received by March 1, 2013.

#### Final Revisions to the Tentative Order

San Diego Water Board staff is proposing final revisions to the Tentative Order for the San Diego Water Board's consideration. These revisions are shown in redline/strikeout text in the Revised Tentative Order (Supporting Document No. 9) and include:

- 1. A requirement to update, certify, and implement the Runoff Management plan (RMP) (See section V.B of the Revised Tentative Order);
- 2. A requirement to develop and implement a monitoring

June 19, 2013

program to protect water quality and assess compliance with the receiving water limitations of the Tentative Order (see Finding G and section VIII.A of the Revised Tentative Order);

- 3. Changes to the CEQA findings to acknowledge that the CEQA documentation produced by F/ETCA is adequate for the San Diego Water Board, as a responsible agency, to rely upon in considering the adoption of the Tentative Order (see Finding N of the Revised Tentative Order); and
- 4. Corrections of typographical errors and incorporation of suggested text by stakeholders.

By letter dated May 30, 2013 the Revised Tentative Order was released for public review and comment. Consistent with the direction provided by Board Chair Morales at the March 13, 2013 Board meeting, further written comments are limited to: 1) revisions to the Tentative Order since March 13, 2013; and 2) comments pertaining to the Revised Tentative Order and CEQA. Comments on the Revised Tentative Order must arrive no later than 5:00 p.m. on June 7, 2013. San Diego Water Board staff responses to comments received on the Revised Tentative Order and any errata for the Revised Tentaitve Order will be addressed during staff's presentation at today's meeting.

#### **LEGAL CONCERNS:**

None.

## SUPPORTING DOCUMENTS:

- 1. EOSR and Supplemental EOSR for Item 8 of the March 13, 2013 San Diego Water Board meeting.
- 2. San Diego Water Board Member Questions for Written Response Due March 29, 2013 by 5:00 p.m.
- Shute, Mihaly & Weinberger LLP, Save San Onofre Coalition's Response to San Diego Water Board Questions for Written Response, dated March 29, 2013.
- 4. Nossaman LLP, Foothill/Eastern Transportation Corridor Agencies, Response to San Diego Water Board Questions for Written Response, dated March 29, 2013.
- 5. A Resolution of the F/ETCA Board of Directors Approving the Addendum to the Final Subsequent Environmental Impact Report and the Conceptual Design of the Tesoro Extension Project. (Resolution

- 5 -

June 19, 2013

No. 2013F-005), dated April 18, 2013.

- 6. Addendum to the South Orange County Transportation Infrastructure Improvement Project (SOCTIIP) Final Subsequent Environmental Impact Report, dated February 2013.
- 7. F/ETCA Notice of Determination, dated April 23, 2013.
- 8. San Diego Water Board Revised Response to Comments document.
- 9. Revised Tentative Order No. R9-2013-0007 with attachments.

NOSSAMAN, LLP ROBERT D. THORNTON (SBN 72934) JOHN J. FLYNN III (SBN 76419) SCOTT N. YAMAGUCHI (SBN 157472) 3 18101 Von Karman, Suite 1800 JAN 1 2 2011 Irvine, California 92612-0177 Telephone: (949) 833-7800 Pacsimile: (949) 833-7878 BY: A. LUM 5 Attorneys for Defendants, 6 Foothill/Eastern Transportation Corridor Agency: The Board of Directors of the Foothill/Eastern Transportation Corridor 7 Agency 8 SUPERIOR COURT OF THE STATE OF CALIFORNIA 9 FOR THE COUNTY OF SAN DIEGO - NORTH COUNTY DIVISION 10 11 CALIFORNIA STATE PARKS FOUNDATION, ) Case No: GIN051194 and GIN051371 12 et al., (Consolidated) 13 Petitioners, ASSIGNED FOR ALL PURPOSES TO: THOMAS P. NUGENT, DEPT. 30 14 VS. <del>[PROPOSED]</del> STIPULATED ORDER FOOTHILL/EASTERN TRANSPORTATION APPROVING INTERIM SETTLEMENT CORRIDOR AGENCY, a Joint Powers Agency; WITH TOLLING AGREEMENT AND BOARD OF DIRECTORS OF THE 16 DISMISSAL WITHOUT PREJUDICE, AND FOOTHILL/EASTERN TRANSPORTATION RETAINING THE COURT'S JURISDICTION CORRIDOR AGENCY; and DOES 1 through 40, 17 TO SET ASIDE DISMISSAL AND ENFORCE inclusive, INTERIM SETTLEMENT 18 Respondents. Date: January 14, 2011 19 10:00 a.m. [status conference] Time: Dept: [Hon. Thomas P. Nugent] 20 21 Date Action Filed: March 23, 2006 Trial Date: Not Set 22 THE PEOPLE OF THE STATE OF 23 CALIFORNIA, et al., 24 Petitioners, 25 VS. FOOTHILL/EASTERN TRANSPORTATION 26 CORRIDOR AGENCY, a joint powers authority, 27 et al., 28 Respondents. [PROPOSED] STIPULATED ORDER APPROVING INTERIM SETTLEMENT, ETC.

# 

#### STIPULATION

- A. WHEREAS petitioners ("Petitioners") in these consolidated proceedings (case numbers GIN 051194 and GIN 051371) and respondents ("Respondents"), including Foothill/Eastern Transportation Corridor Agency ("TCA"), and proposed intervenors ("Proposed Intervenors") (each a "Party," and collectively, the "Parties") have agreed to an interim settlement of these proceedings, as memorialized in this stipulation ("Interim Settlement");
- B. WHEREAS Petitioners in these proceedings have alleged that Respondents' February 23, 2006 decision to certify the Final Subsequent Environmental Impact Report ("EIR") for the South Orange County Transportation Infrastructure Improvement Project ("Project") and to approve the Project violates the California Environmental Quality Act, Public Resources Code § 21000 et seq. ("CEQA");
- C. WHEREAS the TCA represents that it is currently engaged in ongoing settlement discussions with various stakeholders, including but not limited to representatives of the Petitioners herein, in an effort to resolve various disputes over the Project;
- D. WHEREAS these proceedings had been stayed pending these ongoing settlement discussions, but it is the Parties' understanding that the Court will grant no further extensions of the current stay, which was scheduled to expire on September 10, 2010;
- E. WHEREAS the Parties wish, by means of this Interim Settlement, to conserve the resources of the Court as well as that of the Parties, pending the outcome of the ongoing settlement discussions -- while preserving each of the Parties' respective rights and positions in these proceedings in the meantime;
- F. WHEREAS the Interim Settlement, as more fully set forth below, permits this Court, as a means of effectuating a stay of these proceedings, to dismiss the proceedings without prejudice, subject to the terms and conditions set forth herein, including the right of any Petitioner to reinstate these proceedings in accordance with Local Rule 2.1.13, and subject to this Court's continuing jurisdiction to enforce the Interim Settlement;
- G. WHEREAS Local Rule 2.1.13, as a means of effectuating a stay of proceedings, authorizes the Parties to an action to stipulate to a dismissal of the proceedings without prejudice, while

 expressly reserving the Court's jurisdiction to set aside the dismissal and reinstate the proceeding nunc pro tunc when the stay is no longer in effect;

- H. WHEREAS Code of Civil Procedure section 664.6 independently authorizes, and the parties hereby request, this Court to approve the Parties' Interim Settlement, and to retain jurisdiction to enforce its terms and conditions in order to ensure full performance;
- I. WHEREAS the Interim Settlement provides for, and is contingent upon, among other things, (a) the Court's approval of the Interim Settlement as set forth herein and its retention of jurisdiction to enforce the Interim Settlement pursuant to Code of Civil Procedure section 664.6, (b) the Court's dismissal of these proceedings without prejudice and reservation of jurisdiction to set aside the dismissal pursuant to Local Rule 2.1.13, and (c) the entry of the stipulated order below;
- J. WHEREAS, each person signing below represents and warrants that by executing this stipulation, the person is authorized to bind the Party on whose behalf the person is signing; the Party has relied on legal advice from the Party's attorney in entering into this stipulation; the terms and conditions have been completely read and explained to the Party; and the Party fully understands the terms and conditions;
- K. WHEREAS the Interim Settlement, as memorialized in this stipulation, is in lieu of, and extinguishes and supersedes, any other communication by or between the Parties relating thereto; each of the Parties acknowledge that no other Party, or agent or attorney for any other Party, has made any promise, representation, or warranty whatsoever, express or implied, not contained herein, to induce the other Party to execute this stipulation, and each Party acknowledges that it has not executed this stipulation in reliance upon any promise, representation or warranty not expressly contained herein; this stipulation comprises the entire understanding of the Parties with respect thereto; and this stipulation may only be modified or amended by a mutual agreement of the Parties in writing and signed by the Parties;

NOW, THEREFORE, IT IS HEREBY STIPULATED by and between all Parties in these consolidated proceedings, through their respective counsel of record, that the Court should approve the Interim Settlement as memorialized in this stipulation, and enter an order incorporating the following terms and conditions of the Interim Settlement:

4

10 11 12

9

14 15

16

13

17 18

19 20

21 22

24 25

23

2627

28

1. Pursuant to Code of Civil Procedure section 664.6, the Court approves the Interim Settlement of all Parties as memorialized in this stipulated order, including the following settlement terms expressly incorporated into this stipulated order.

- To effectuate a stay of these consolidated proceedings (case numbers GIN 051194 and GIN 051371), the proceedings are hereby dismissed without prejudice pursuant to Local Rule 2.1.13, and the Court expressly reserves its jurisdiction to set aside the dismissal and reinstate these proceedings nunc pro tunc when the stay is no longer in effect. The stay shall terminate and no longer be in effect upon the written request filed in Court by any Petitioner in either of the consolidated proceedings to set aside the dismissal and reinstate the proceedings, following notice to all Parties hereto through their counsel of record. Upon such request, the dismissal shall be set aside, and the proceedings shall be reinstated without the necessity to refile the pleadings or other papers filed in the proceedings prior to the dismissal, all of which shall be deemed filed as of their original filing dates. Until such request is made by Petitioners, the stay shall remain in effect, except as expressly provided herein. The request by any Petitioner to set aside the dismissal and reinstate the proceedings shall not be filed in Court prior to 30 calendar days following personal service of written notice from such Petitioner(s) to undersigned counsel of record for each of the Respondents herein of the intention of Petitioner(s) to file such a request ("Request Notice"), but if Respondents have already served Petitioners with a Construction Notice (defined in paragraph 4 herein), Petitioners shall not be required to serve a Request Notice. Unless Petitioners and Respondents otherwise agree in writing, Petitioners and Respondents shall meet and confer within 15 days of personal service of the Request Notice to discuss the proposed request and whether and under what conditions the Parties could avoid the need to reinstate these proceedings while avoiding prejudice to Petitioners' right to challenge the Project and the EIR for the Project.
- 3. Any period applicable to Petitioners within which Petitioners may be required to prosecute or complete legal proceedings for their claims in these consolidated actions shall be deemed tolled in favor of Petitioners during all periods in which a stay of proceedings was or has been in effect, including but not limited to the period between dismissal and reinstatement of the proceedings.
- 4. Respondents shall, prior to start of construction of the Project in reliance on the approvals challenged in these proceedings (i.e., certification of the Final Subsequent EIR ("EIR") for the Project

28

1

and approval of the Project), give written notice of 60 calendar days by personal service to undersigned counsel of record for each of the Petitioners herein of Respondents' start of construction of the Project ("Construction Notice"). Respondents may give the Construction Notice at any time in their discretion that is in excess of 60 days prior to the start of construction of the Project, including any time when Respondents may not yet have any scheduled date for the start of construction. For the purposes of this paragraph, the term "construction" does not include design activities or the evaluation of any of the following: the impacts of the Project, mitigation measures or alternatives to the Project. For the purposes of this paragraph, the term "Project" includes the Project as previously approved by TCA and any variation thereof or alternative thereto, and the term "construction" means (1) the issuance of a "notice to proceed" with construction, or equivalent direction, by Respondents to any construction contractor for the Project or to any public entity undertaking such activities, including but not limited to TCA, or (2) grading of the Project alignment, including any vegetation clearance in preparation for grading of the Project. Unless Petitioners and Respondents otherwise agree in writing, Petitioners and Respondents shall meet and confer within 15 days of personal service of the Construction Notice to discuss the proposed action and whether and under what conditions the action could be undertaken without the need to reinstate these proceedings while avoiding prejudice to Petitioners' right to challenge the Project and the EIR for the Project, but this meet and confer requirement shall only apply to the extent that it would not duplicate any meet and confer conference that was previously held pursuant to paragraph 2, in order to avoid duplication of requirements. If, following the required meet and confer conference, the Petitioners and Respondents have not otherwise stipulated in writing, Petitioners shall reinstate these proceedings within 90 days of personal service of the Construction Notice, or else Petitioners shall be deemed to have forfeited their right under Paragraph 2 of this stipulated order to reinstate the proceedings. In addition to the Construction Notice, Respondents shall provide by mail service to Petitioners' counsel (a) a copy of any notice of preparation of a supplemental environmental impact report or subsequent environmental impact report regarding the Project, and (b) a copy of any addendum to the EIR.

5. Respondents and Proposed Intervenors waive, and shall not assert, any defense to Petitioners' claims based on (1) the non-prosecution of these proceedings during the period between

dismissal and reinstatement of the proceedings or any other period in which a stay was in effect, (2) a challenge to the Court's authority to set aside the dismissal and reinstate the proceedings in accordance with this stipulated order, or (3) any other claim, argument, defense, or challenge that would undermine the intent of the Parties to permit Petitioners, in accordance with the terms and conditions of this stipulated order, to reinstate these proceedings without prejudice as if the dismissal had not occurred. This waiver includes, but is not limited to, any defenses against Petitioners of statutes of limitations, laches, or the five-year dismissal statute (Code Civ. Proc., § 583.10).

6. Except as expressly provided, nothing in this Interim Settlement or order shall prevent any of the Petitioners from reinstating these proceedings or otherwise pursuing their claims herein, at any time for any reason, including but not limited to, any action by the TCA to implement any aspect of the Project. Respondents and Proposed Intervenors further agree that Petitioners' right to reinstate these proceedings shall not be limited by Petitioners' failure to bring an administrative or judicial challenge to a future action taken by Respondents in reliance on the EIR or in furtherance of the Project, including but not limited to the approval by TCA of a subsequent or supplemental EIR for the Project, an addendum to the EIR, or any amendment or modification of the Project, and Respondents and Proposed Intervenors hereby waive any defense to the claims in any reinstated proceedings based on Petitioners' failure to challenge such future actions.

#### 7. Attorneys Fees.

a. Because the dismissal of these proceedings is for the purpose of continuing the stay of litigation, this stipulated order does not reflect in any way on the merits of Petitioners' claims or Respondents' defenses. Except as expressly provided in section 7(b) below, this stipulated order does not support or prejudice any Party's claim for attorneys fees or costs, whether incurred before or after the entry of this stipulated order ("Entry Date"), and nothing in this stipulated order shall be construed as an admission or denial by any Party as to the validity of any claims for such attorneys fees or costs, or as prejudicing any Party's ability to assert any and all of its rights and positions in support of, or in opposition to, any future claim for such attorneys fees or costs.

11		
1		FOOTHILL/EASTERN TRANSPORTATION CORRIDOR
2	Dated: December, 2010	A CENCY:
3		THE BOARD OF DIRECTORS OF THE FOOTHILL/EASTERN TRANSPORTATION CORRIDOR AGENCY
4		
5		By: J.E. Margro Tom Margro
6		Tom Margro Chief Executive Officer,
7		Foothill/Eastern Transportation Corridor Agency;
8		The Board of Directors of the Foothill/Eastern Transportation Corridor Agency
9		
10	0010	SHUTE, MIHALY & WEINBERGER, LLP
11	Dated: December, 2010	WILLIAM J. WHITE
12		P
13		By:William J. White
14		Attorneys for Petitioners, California State Parks Foundation;
15		Endangered Habitats League; Laguna Greenbelt, Inc.;
16		Natural Resources Defense Council, Inc.; Sea and Sage Audubon Society;
17		Sierra Club; and Surfrider Foundation
18		
19	Dated: December, 2010	CALIFORNIA STATE PARKS FOUNDATION
20	Dated: December, 2010	
21		By: Elizabeth Goldstein
22		President
23		
24	Dated: December, 2010	ENDANGERED HABITATS LEAGUE
25	Dated. Document	
26		By: Dan Silver
27		Executive Director
28		[signatures continued on the following page]
		8
	[PROPOSED] ST	IPULATED ORDER APPROVING INTERIM SETTLEMENT, ETC.

		·
1		
2	Dated: December, 2010	FOOTHILL/EASTERN TRANSPORTATION CORRIDOR AGENCY;
3		THE BOARD OF DIRECTORS OF THE FOOTHILL/EASTERN TRANSPORTATION CORRIDOR
4		AGENCY
5		By:
6		Tom Margro Chief Executive Officer,
7 8		Foothill/Eastern Transportation Corridor Agency; authorized representative on behalf of
9		The Board of Directors of the Foothill/Eastern Transportation Corridor Agency
10		
11	Dated: December 2010	SHUTE, MIHALY & WEINBERGER, LLP WILLIAM J. WHITE
12		MA
13		By: William J. White
14		Attorneys for Petitioners, California State Parks Foundation;
15		Endangered Habitats League; Laguna Greenbelt, Inc.;
16		Natural Resources Defense Council, Inc.; Sea and Sage Audubon Society;
17	3	Sierra Club; and Surfrider Foundation
18		Oblinia i Obliado.
19	Dated: December, 2010	CALIFORNIA STATE PARKS FOUNDATION
20	Dated. December, 2010	CALA ORGIN STITE TIME TO STIE STITE
21		By: Elizabeth Goldstein
22		President
23		-
24	Dated: December, 2010	ENDANGERED HABITATS LEAGUE
25		-
26		Dan Silver
27		Executive Director
28		[signatures continued on the following page]
	(DDODOCED) can	8 PULATED ORDER APPROVING INTERIM SETTLEMENT, ETC.
	(PROFOSED) S11	I ODATED ORDER ATTROTITO INTERMINED TELEVIDINE, D.C.
1	N/I	

1		
2	Dated: December, 2010	FOOTHILLEASTERN TRANSPORTATION CORRIDOR AGENCY;
3		THE BOARD OF DIRECTORS OF THE FOOTHILLEASTERN TRANSPORTATION CORRIDOR
4		AGENCY
5	= =	Dan
6		By:
7		Chief Executive Officer, Foothil/Bastern Transportation Corridor Agency;
8		authorized representative on behalf of The Board of Directors of the Foothill/Eastern
9	1	Transportation Corridor Agency
10		SHUTE, MIHALY & WEINBERGER, LLP
11	Dated: December, 2010	WILLIAM J. WHITE
12		en e
13		By:William J. White
14		Attorneys for Petitioners, California State Parks Foundation;
15		Endangered Habitats League; Laguna Greenbelt, Inc.;
16		Natural Resources Defense Council, Inc.; Sea and Sage Audubon Society;
17		Sierra Club; and Surfrider Foundation
18		
19	Daied: December 2010	CALIFORNIA STATE PARKS FOUNDATION
20		CANDOL
.21		By: Elizabeth Goldstein
22		President
23		
24	Dated: December, 2010	ENDANGERED HABITATS LEAGUE
25		Bv
26		Dan Silver
27		Executive Director
28		[signatures continued on the following page]
		8
	[PROPOSED] ST	TPULATED ORDER APPROVING INTERIM SETTLEMENT, ETC.

Pated: December, 2010	FOOTHILL/EASTERN TRANSPORTATION CORRIDO AGENCY;
	THE BOARD OF DIRECTORS OF THE FOOTHILL FASTERN TRANSPORTATION CORRECT AGENCY
	By:Tom Margro
	Chief Executive Officer, Feorbill/Eastern Transportation Confider Agency;
	authorized representative on behalf of The Board of Directors of the Foothill/Bastern
	Transportation Confidor Agency
Cated: December, 2010	SHOTE, MIHALY & WRINBERGER, LLP WILLIAM I. WHITE
	B#
	William I. White Attorneys for Pentiners,
	California State Parks Foundation: Endangered Habitats League;
	Laguna Granubeh, Inc.; Namral Resources Defense Craincil, Inc.;
	Sea min Supe Andubon Society; Sierra (1916) and
	Surreider coordation
Dated: Describer 2010	CALIFORNIA STATE PARKS FOUNDATION
	9 M
	By:  Elizabeth Goldstein
	President 2
Dated: December 2/2010	EMPANGERED HABITATS LEAGUE
	In San Flan
	Dan Silver
	Executive Director
1	signatures continued on the following page]

Dated Describer 1 2010	laguna greenbelt, inc	
	By Much Brown Elisabeth Brown President	
Dated: December 2010	natural resources defense council, inc	
	Byt Joel Reynolds Senior Attorney	
Dated December 2010	SEA AND SÄGE AUDUBON SOCIETY	
	By: Scott Thomas Vice Président	
Paird, December <u>.</u> 2010	Sierra Club	
	Bys: Hersh Kelley Executive Commutee Chair. Angeles Chapter	
Dated December 2010	SURFRIDER FOUNDATION	
	By: I'm Moriarty Chief Executive Officer	
[sig	natures continued on the following page	

V-		
2	Dated: December, 2010	LAGUNA GREENBELT, INC.
3		
4		By:Elisabeth Brown
5		President
6	,	
7		
8	Dated: December <u>20</u> , 2010	NATURAL RESOURCES DEFENSE COUNCIL, INC.
9	×	Ву
10		Joel Reynolds Senior Attorney
11		
12		
13	Dated: December, 2010	SEA AND SAGE AUDUBON SOCIETY
15	· ×	Ву:
16		Scott Thomas Vice President
17		vice President
18	:	
19	Dated: December, 2010	SIERRA CLUB
20	Dated. December, 2010	OERMA CEOD
21		By:Hersh Kelley
22		Executive Committee Chair,
23	,	Angeles Chapter
24	2010	SURFRIDER FOUNDATION
25	Dated: December, 2010	SURPRIDER FOUNDATION ,
26	4	By: Jim Moriarty
27		Jim Monarty Chief Executive Officer
28	[signatures	s continued on the following page]
-		
	[PROPOSED] STIPULATED	ORDER APPROVING INTERIM SETTLEMENT, ETC.

-1,-2	and the second s	
		,
	[a]	
1		
2	Dated: December, 2010	LAGUNA GREENBELT, INC.
3.		By.
4		Elisabeth Brown President
5		Tacology
6	•	,
7	2010	NATURAL RESOURCES DEFENSE COUNCIL, INC.
8	Dated: December, 2010	MATOR ASSOCIATION OF THE PROPERTY OF THE PROPE
9		By:
10		Senior Attorney
11		
12		
13	Dated: December 4, 2010	SEA AND SAGE AUDITEON SOCIETY
14		L. At Borns
15		Scott Thomas
16		Vice President
17		
18		200.20
20	Dated: December, 2010	SIERRA CLUB
21		By:
22		Hersh Kelley Executive Committee Chair,
23		Angeles Chapter
24		
25	Dated: December, 2010	SURFRIDER FOUNDATION
26		By:
27		Jim Moriarty Chief Executive Officer
28		[signatures continued on the following page]
		(signatures continued on the following page)
	EDD OD OUTD	9 STIPULATED ORDER APPROVING INTERIM SETTLEMENT, ETC.
- 1	(PROPOSED).	уви умакан ответительного

2010	LAGUNA GREENBELT, INC.
Dated: December, 2010	ENGGINIGRALING
	Ву:
	Blisabeth Brown President
	,
Dated: December, 2010	NATURAL RESOURCES DEFENSE COUNCIL, INC.
	Ву:
	Joel Reynolds Senior Attorney
	gejiuji, zatwituvy
6.4.0	
pated: December, 2010	SEA AND SAGE AUDUBON SOCIETY
	Ву:
	Scott Thomas Vice President
	7100 1 1 to add the
50	arran Low VIII
Pated: December 26 2010	SIERRA CLUB
	By: Jersh Kelley
	Hersh Kelley Executive Committee Chair,
	Angeles Chapter
Dated: December, 2010	SURFRIDER FOUNDATION
	By:
	Chief Executive Officer
sig	natures continued on the following page]

1		
2	Dated: December, 2010	LAGUNA GREENBELT, INC.
3		Ω.
4	B	By:
5		President
6		
7		The state of the s
8	Dated: December, 2010	NATURAL RESOURCES DEFENSE COUNCIL, INC.
9		By: Joel Reynolds
10		Joel Reynolds Senior Attorney
11		
12	3	
13	Dated: December, 2010	SEA AND SAGE AUDUBON SOCIETY
14		n -
15		By:Scott Thomas
16 17		Vice President
18		
19	2010	SIERRA CLUB
20	Dated: December, 2010	SIERRA CLOD
21		By:Hersh Kelley
22		Executive Committee Chair,
23		Angeles Chapter
24	Dated: December 2, 2010	CURTAINED FOUND ATION
25	Dated: December 2010	SURFRIDER FOUNDATION
26		Ву:
27		Jim Moriarty Chief Executive Officer
28		[signatures continued on the following page]
		9
	[PROPOSED] S	STIPULATED ORDER APPROVING INTERIM SETTLEMENT, ETC.

1		
2 3 4	Dated: December 27, 2010	EDMUND G. BROWN, JR., ATTORNEY GENERAL MATT RODRIQUEZ, CHIEF ASSISTANT ATTORNEY GENERAL KEN ALEX, SENIOR ASSISTANT ATTORNEY GENERAL BRIAN HEMBACHER HELEN G. ARENS
5		OLIVIA W. KARLIN
6		Rigardilla
7		Brian Hembacher
8	\$	Attorneys for Petitioners, The People of the State of California, ex rel.
9		Attorney General Edmund G. Brown, Jr.; State Park and Recreation Commission
10		
11	Dated: December, 2010	STATE PARK AND RECREATION COMMISSION
12	Bated: Becomed, 2010	
13		By:Caryl Hart
4		Chair, State Park and Recreation
15		Commission
16		
17		[signatures continued on the following page]
18	///	
19	///	
20	<i> </i>  ///	
21	///	
22	<i>  </i>	
23	///	
24	///	
25	///	
26	///	
27	///	
8	///	
		10
	[PROPOSED] S'	TIPULATED ORDER APPROVING INTERIM SETTLEMENT, ETC.

1	¥	
2	Dated: December, 2010	EDMUND G. BROWN, JR., ATTORNEY GENERAL MATT RODRIQUEZ, CHIEF ASSISTANT ATTORNEY
3	a:	GENERAL KEN ALEX, SENIOR ASSISTANT ATTORNEY GENERAL BRIAN HEMBACHER
5		HELEN G. ARENS OLIVIA W. KARLIN
6		Brian Hembacher
7		Attorneys for Petitioners,
8		The People of the State of California, ex rel. Attorney General Edmund G. Brown, Jr.;
9		State Park and Recreation Commission
11	Dated: December 27,2010	STATE PARK AND RECREATION COMMISSION
12	Dated. December 21, 2010	
13		By: Caryl Hart
14		Chair, State Park and Recreation
15		Commission
16		Σ. 3.5
17		[signatures continued on the following page]
18	///	
19	///	*
20		
20	<i>///</i>	
	/// ///	
21	///	
21 22	/// ///	
21 22 23		
<ul><li>21</li><li>22</li><li>23</li><li>24</li></ul>		
<ul><li>21</li><li>22</li><li>23</li><li>24</li><li>25</li></ul>		
<ul><li>21</li><li>22</li><li>23</li><li>24</li><li>25</li><li>26</li></ul>		

		· · · · · · · · · · · · · · · · · · ·
1		
2	Dated: December 27, 2010	ALVARADO SMITH THIERRY R. MONTOYA
3		Al ams
4		Thirty R. Montoya
5		Attorneys for Proposed Intervenors Orange County Business Council; Orange
7		County Hispanic Chamber of Commerce; South Orange County Chamber of Commerce; Black Chamber of Commerce of Orange County; Los
8		Angeles and Grange County Building and Construction Trades Council; Orange County
9		Taxpayers Association
10		
11	Dated: December, 2010	ORANGE COUNTY BUSINESS COUNCIL
12	Dated: December, 2010	OKANDE CEGNAT I BUSHYESS GOONGE
13		By: Lucy Dunn
14		Little y azgum
15 16		
17		
18	Dated: December, 2010	ORANGE COUNTY HISPANIC CHAMBER OF COMMERCE
19		D.v.
20		By: Joel Ayala
21		
22	=	*
23	Dated: December, 2010	SOUTH ORANGE COUNTY CHAMBER OF COMMERCE
24 25		D.
26		By: Duane Cave
27		•
28		[signatures continued on the following page]
	[PROPOSED]	11 STIPULATED ORDER APPROVING INTERIM SETTLEMENT, ETC.

1			
1 2	Dated: December, 2010	ALVARADO SMITH	
3	Data. December, 2010	THIERRY R. MONTOYA	
4		By:	
5		By:	
6		Orange County Business Council; Orange County Hispanic Chamber of Commerce; South	
7		Orange County Chamber of Commerce; Black Chamber of Commerce of Orange County; Los	
8		Angeles and Ofange County Building and Construction Trades Council; Orange County Taxpayers Association	
9		raspayers assignation	
10			
11	Dated: December, 2010	ORANGE-COUNTY BUSINESS COUNCIL	
13			
14		By: Lucy Dunn	
15		* =	
16		*	
17	Dated: December, 2010	ORANGE COUNTY HISPANIC CHAMBER OF	
18		COMMERCE	
19		By.	
20		1 Javier Miler	
21			
22		7-	
24	Dated: December, 2010	SOUTH ORANGE COUNTY CHAMBER OF COMMERCE	
25		Ву:	
26		Duane Cave	
27			
28		[signatures continued on the following page]	
		1.1	
	[PROPOSED] STIPULATED ORDER APPROVING INTERIM SETTLEMENT, ETC.		

	II	1		
1				
2	Dated: December, 2010	ALVARADO SMIRI		
3		THIERRY R. MONTOYA		
4		Bay		
5		By: Thierry R. Montoya		
6		Attorneys for Proposed Intervenors Orange County Business Council; Orange		
7		County Hispanic Chamber of Commerce; South Orange County Chamber of Commerce; Black		
		Charaber of Commerce of Orange County: Los Angeles and Orange County Building and Construction Trades Council, Orange County		
8		Construction Frages Council, Grange County  Taxpayers Association		
9 :				
1.0				
11	Dated: December, 2010	ORANGE COUNTY BUSINESS COUNCIL		
12				
13		By:		
14		Duoy, Danie		
15				
16				
17	Dated: December, 2010	ORANGE COUNTY HISPANIC CHAMBER OF		
18		COMMERCÉ		
19		Ву:		
20		By: Joel Ayalas		
21				
22	apparation triange	e e		
23	79 0000			
24	Dated December 24, 2010	SOUTH ORANGE COUNTY CHAMBER OF COMMERCE		
25		A MANUARY		
26		Duane Care JAMES M. LEACH		
27				
28		[signatures continued on the following page]		
	11.			
	[PROPOSED] STIPULATED ORDER APPROVING INTERIM SETTLEMENT, ETC:			
1				

1	Dated: December, 2010 BLACK CHAMBER OF COMMERCE OF ORANGE COUNTY		
2			
3	By:Bobby McDonald		
4			
5			
6	Dated: December, 2010 LOS ANGELES AND ORANGE COUNTY BUILDING AND CONSTRUCTION TRADES COUNCIL		
7 8	De D		
9	Richard Slauson		
10			
11			
12	STIPULATED ORDER		
13	The "Proposed Stipulated Order Approving Interim Settlement with Tolling Agreement and		
14	Dismissal Without Prejudice, and Retaining the Court's Jurisdiction to Set Aside Dismissal and Enforce		
15	Interim Settlement," having been fully considered by the Court, and with good cause being shown to the		
16	satisfaction of the Court,		
17	IT IS HEREBY ORDERED AS FOLLOWS:		
18	The stipulated terms and conditions set forth in full in paragraphs 1 through 9, inclusive,		
19	of the foregoing Interim Settlement are hereby adopted as an order of the Court and are expressly		
20	incorporated herein.		
21	2. Counsel for Respondents shall give notice of entry of this stipulated order.		
22	Dated: December, 2010		
23			
24	Hon. Thomas P. Nugent JUDGE OF THE SUPERIOR COURT		
25			
26			
27			
28			
	12		
1	[PROPOSED] STIPULATED ORDER APPROVING INTERIM SETTLEMENT, ETC.		

1	COUN	K CHAMBER OF COMMERCE OF ORANGE TY		
3	Ву	Bobby McDonald		
4		2000) 3322 0322		
5				
6	Dated: December, 2010 LOS A	ngeles and orange county building		
7	ANDC	CONSTRUCTION TRADES COUNCIL		
8.	By:			
9	193	Richard Slauson		
10				
		~		
11	STIPUL	ATED ORDER		
12	The '[Proposed] Stipulated Order Approving Interim Settlement with Tolking Agreement and			
1.3	Dispuissal Without Prejudice, and Retaining the Court's Furisdiction to Set Aside Dispussal and Enforce			
14	Interim Settlement," having been fully considered by the Court, and with good cause being shown to the			
15	satisfaction of the Court,			
16	IT IS HEREBY ORDERED AS FOLLOWS:			
17		as set fouth in full in paragraphs 1 through 9, inclusive,		
18	of the foregoing interim Settlement are hereby ad			
19	incorporated herein.			
20		e notice of entry of this stipulated order.		
21	Dated: December, 2010			
22	JAN 1 2 2011	THOMAS P. NUGENT		
23		Han Thomas P. Nivoest		
24		Hon. Thomas P. Nugent JUDGE OF THE SUPERIOR COURT		
25				
26		•		
27				
28				
-				
1	1)			

#### PROOF OF SERVICE 1 STATE OF CALIFORNIA, COUNTY OF LOS ANGELES 2 I am employed in the County of Los Angeles, State of California. I am over the age of 18 3 and am not a party to the within action; my business address is Nossaman, LLP, 445 S. Figueroa Street, 31st Floor Los Angeles, California 90071-1602. 4 On January 10, 2011, at my employer's above-stated place of business, I served the 5 foregoing document(s) described as [PROPOSED] STIPULATED ORDER APPROVING INTERIM SETTLEMENT WITH TOLLING AGREEMENT AND DISMISSAL WITHOUT 6 PREJUDICE AND RETAINING THE COURT'S JURISDICTION TO SET ASIDE DISMISSAL AND ENFORCE INTERIM SETTLEMENT on interested parties in this action by placing () the 7 original (X) a true copy thereof enclosed in a separate sealed envelope to each addressee as follows: 8 [SEE ATTACHED SERVICE LIST] 9 10 (By U.S. Mail) I am readily familiar with my employer's business practice for collection (X) and processing of correspondence for mailing with the United States Postal Service. I am 11 aware that on motion of the party served, service is presumed invalid if postal cancellation date or postage meter is more than one day after date of deposit for mailing 12 in affidavit. I deposited such envelope(s) with postage thereon fully prepaid in a collection box from where it would be placed in the United States Mail at Los Angeles, 13 California that same day in my employer's ordinary course of business. 14 (By Personal Service) I caused to be delivered by hand true and correct copies thereof on the interested parties in this action by having the 15 messenger service personally deliver same in a sealed envelope to the office of the addressee(s) as above indicated. 16 (By Facsimile) I served a true and correct copy by facsimile pursuant to C.C.P 1013(e), 17 () to the number(s) listed above or on attached sheet. Said transmission was reported complete and without error. 18 (By Federal Express) I served a true and correct copy by Federal Express or other 19 overnight delivery service, for delivery on the next business day. A true and correct copy of the Federal Express or other overnight delivery service airbill is attached hereto. 20 (STATE) I declare under penalty of perjury under the laws of the State of California that 21 (X) the foregoing is true and correct. 22 (FEDERAL) I declare that I am employed in the office of a member of the bar of this ()court at whose direction the service was made. 23 Executed on January 10, 2011 at Los Angeles, California. 24 25 26

401717 1.DOC

27

28

[PROPOSED] STIPULATED ORDER APPROVING INTERIM SETTLEMENT, ETC.

ith Robbins

1	SERVICE LIST				
2	California State Parks Foundation, et al. v. Foothill/Eastern Transportation Corridor Agency, et al.				
3	San Diego County Superior Court Case No.: GIN051194 (Consolidated)				
4 5	William J. White, Esq. SHUTE, MIHALY & WEINBERGER, LLP 396 Hayes Street San Francisco, California 94102	Attorneys for Petitioners CALIFORNIA STATE PARKS FOUNDATION, ENDANGERED HABITATS LEAGUE,			
6	Telephone: (415) 552-7272 Facsimile: (415) 552-5816	LAGUNA GREENBELT, INC., NATURAL RESOURCES DEFENSE COUNCIL,			
7		SEA AND SAGE AUDUBON SOCIETY, SIERRA CLUB, and			
9		SURFRIDER FOUNDATION			
10	Joel R. Reynolds, Esq. NATURAL RESOURCES DEFENSE COUNCIL	Attorneys for Petitioner NATURAL RESOURCES DEFENSE COUNCIL			
11 12	1314 Second Street Santa Monica, California 90401 Telephone: (310) 434-2300 Facsimile: (310) 434-2399				
13	Michael D. Fitts, Esq.	Attorneys for Petitioner ENDANGERED			
14	1718 Esplanade, Apt. 523 Redondo Beach, California 90277-5339 Telephone: (310) 947-1908 Facsimile: (323) 908-3543	HABITATS LEAGUE			
15		Attaches Con Printing - THE DEODY E			
16 17	EDMUND G. BROWN JR., Attorney General MATT RODRIQUEZ, Chief Assistant Attorney General KEN ALEX, Senior Assistant Attorney General BRIAN HEMBACHER	Attorneys for Petitioners THE PEOPLE OF THE STATE OF CALIFORNIA, ex rel. ATTORNEY GENERAL EDMUND G. BROWN JR. and STATE PARK			
18	OLIVIA W. KARLIN Deputy Attorneys General	AND RECREATION COMMISSION			
19   20	300 South Spring Street, Suite 1702 Los Angeles, California 90013 Telephone: (213) 897-2638 Facsimile: (213) 897-2802				
21	Ruben A. Smith Keith E. McCullough	Attorneys for Intervenors, ORANGE COUNTY BUSINESS			
22	Thierry R. Montoya Reginald Roberts, Jr.	COUNCIL, et al.			
23	ADORNO YOSS ALVARADO & SMITH  1 MacArthur Place, Suite 200				
24	Santa Ana, California 92707 <u>Telephone:</u> (714) 852-6800 Facsimile: (714) 852-6899				
25		•			
26					
27	8				
28					
	401717_1.DOC				
	[PROPOSED] STIPULATED ORDER APPROVING INTERIM SETTLEMENT, ETC.				

# STATE OF CALIFORNIA REGIONAL WATER QUALITY CONTROL BOARD SAN DIFGO REGION

# REVISED<sup>#</sup> MEETING NOTICE AND AGENDA<sup>1</sup>

Wednesday, June 19, 2013 #11:00 a.m.

Water Quality Control Board Board Meeting Room 9174 Sky Park Court San Diego, California

The purpose of this meeting is for the San Diego Water Board to obtain testimony and information from concerned and affected persons and to make decisions based on the information received. Persons who want to submit written comments or evidence on any agenda item must comply with the procedures described in the agenda and agenda notes. Persons wishing to speak at the meeting should complete an attendance card (see Note F, attached to this Notice). The San Diego Water Board requests that all lengthy comments be submitted in writing in advance of the meeting date. To ensure that the San Diego Water Board members and staff have the opportunity to review and consider written material, comments should be received in the San Diego Water Board's office no later than noon on Tuesday, June 4, 2013\* and should indicate the agenda item to which it is applicable. If the submitted written material is more than 5 pages or contains foldouts, color graphics, maps, etc., 15 copies must be submitted for distribution to the Board members and staff. Written material submitted after 5:00 P.M. on Tuesday, June 11, 2013, will not be provided to the Board members and may not be considered by the San Diego Water Board (See Note D, attached to this Notice).

\*PLEASE NOTE THAT SOME ITEMS ON THE AGENDA MAY HAVE BEEN PREVIOUSLY NOTICED WITH EARLIER DEADLINES FOR SUBMITTING WRITTEN COMMENTS OR MAY HAVE A SEPARATE HEARING PROCEDURES DOCUMENT THAT ESTABLISHES DIFFERENT DEADLINES OR PROCEDURES FOR SUBMITTING WRITTEN MATERIALS. IN THOSE CASES THE DIFFERENT DEADLINES OR PROCEDURES APPLY.

Comments on agenda items will be accepted by E-mail subject to the same conditions set forth for other written submissions as long as the total submittal (including

<sup>&</sup>lt;sup>1</sup> Versión en español disponible también en: http://www.waterboards.ca.gov/sandiego/board\_info/agendas/index.shtml

attachments) does not exceed five printed pages in length. E-mail must be submitted to: <a href="mailto:rb9agenda@waterboards.ca.gov">rb9agenda@waterboards.ca.gov</a>. Type the word "Agenda" in the subject line.

Pursuant to Title 23, California Code of Regulations, section 648.4, the San Diego Water Board may refuse to admit written testimony or evidence into the record if it is not submitted to the San Diego Water Board in a timely manner and shall refuse to do so if admitting it would prejudice any party or the board, unless the proponent demonstrates that compliance with the deadline would create an unreasonable hardship.

NOTE D, attached to this Notice, refers to the procedures that will be followed by the San Diego Water Board in contested adjudicatory matters if a separate Hearing Procedures Document has not been issued for a particular agenda item. Parties requesting an alternate hearing process must do so in accord with the directions in NOTE D. Any such request, together with supporting material, must be <u>received in the San Diego Water Board's office no later than noon on Tuesday, June 4, 2013.</u>

Copies of the agenda items to be considered by the San Diego Water Board are posted on the San Diego Water Board's website at <a href="http://www.waterboards.ca.gov/sandiego/board\_info/agendas">http://www.waterboards.ca.gov/sandiego/board\_info/agendas</a>

Except for items designated as time certain, there are no set times for agenda items. Items may be taken out of order at the discretion of the Chairman.

- 1. Roll Call and Introductions.
- 2. PUBLIC FORUM: Any person may address the Board regarding a matter within the Board's jurisdiction that is not related to an item on this Meeting agenda and is not scheduled for a future Meeting. Comments will generally be limited to three minutes, unless otherwise directed by the Board Chairperson. Any person wishing to make a longer presentation should contact the Executive Officer at least ten days prior to the meeting.
- 3. Minutes of Board Meeting: April 10-11, 2013, and May 8, 2013.
- 4. Chairman's, Board Members', State Board liaison's and Executive Officer's Reports: These items are for Board discussion only. No public testimony will be allowed, and the Board will take no formal action.

Consent Calendar: Items 5 through 7 are considered non-controversial issues. (NOTE: If there is public interest, concern, or discussion regarding any consent calendar item or a request for a public hearing, then the item(s) will be removed from the consent calendar and considered after all other agenda items have been completed.)

5. Waste Discharge Requirements Addendum: Modification of Order No. 99-74, Waste Discharge Requirements for the Sycamore Landfill Inc., A Subsidiary of Republic Services Inc., Sycamore Landfill, San Diego County. (*Amy Grove*)

- Rescission of Waste Discharge Requirements: Order No. 94-07, Hanson Aggregates Pacific Southwest Region, Otay Plant, San Diego County; and Order No. 93-82, Buena Sanitation District, Shadowridge Water Reclamation Plant, San Diego County (Tentative Order No. R9-2013-0056 rescinding Orders No. 94-07 and 93-82). (Tyler Kirkendall)
- 7. Revision of Waste Discharge Requirements for Order No. R9-2009-0007, The Garcia Residence, Onsite Wastewater Treatment System, San Diego County (Tentative Addendum No. 1 to Order No. R9-2009-0007). (*Tyler Kirkendall*)

# Remainder of the Agenda (Non-Consent Items):

- 8. Public Hearing: A Resolution Amending the Water Quality Control Plan for the San Diego Basin (9) (Basin Plan) to incorporate Total Maximum Daily Loads (TMDLs) for Toxic Pollutants in Sediment at the Mouths of Paleta, Chollas, and Switzer Creeks in San Diego Bay and Miscellaneous Changes to Chapter 5 to Update the Regional Board Resolutions List (Tentative Resolution No. R9-2013-0003). (Lisa Honma) THIS ITEM HAS BEEN POSTPONED
- Waste Discharge Requirements: Foothill/Eastern Transportation, Corridor Agency Tesoro (SR 241) Extension, Orange County (Tentative Order No. R9-2013-0007). (Darren Bradford) PLEASE NOTE: The Board will not consider this item prior to 1:00 p.m.

#### 10. CLOSED SESSION

The Board may meet in closed session to consider personnel matters [Authority: Government Code section 11126(a)]; to deliberate on a decision to be reached based upon evidence introduced in a hearing [Authority: Government Code section 11126(c)(3)]; or to discuss matters in litigation, including discussion of initiated litigation, significant exposure to litigation, or decisions to initiate litigation [Authority: Government Code section 11126(e)]. Litigation items that may be discussed are listed below by the type of item:

# Civil Actions (Judicial and Administrative, other than Petitions for Review filed with the State Water Board)

- a. People of the State of California Ex Rel. the Regional Water Quality Control Board, San Diego Region v. Edward Drusina, an individual in his capacity as Commissioner of the International Boundary and Water Commission, United States Section, et al., Complaint for Violations of the Clean Water Act and Related State Law Claims. United States District Court, Southern District of California, Case No. 01-CV-027BTM(JFS) (filed February 2001). (David Gibson)
- b. In re: Test Claim on California Regional Water Quality Control Board, San Diego Region, Order No. R9-2007-001, (NPDES No. CAS0108758) Waste

Discharge Requirements for Discharges of Urban Runoff from the Municipal Separate Storm Sewer Systems (MS4s) Draining the Watersheds of the County of San Diego, the Incorporated Cities of San Diego County, the San Diego Unified Port District, and the San Diego County Regional Airport Authority adopted on January 24, 2007. Test Claim filed by San Diego County, et al., with Commission on State Mandates, No. 07-TC-09 (filed June 2008). (Catherine George Hagan)

- c. State of California Department of Finance, State Water Resources Control Board, And California Regional Water Quality Control Board, San Diego Region v. Commission on State Mandates. Petition for Writ of Administrative Mandamus. Sacramento County Superior Court, Case No. 34-2010-80000604 (filed July 2010). (Catherine George Hagan)
- d. In re: Citizens Development Corporation, Debtor and Debtor in Possession, Case No. 10-15142-LT11. United States Bankruptcy Court, Southern District of California. (San Diego Water Board Claim in Bankruptcy) (filed June 2011). (Catherine George Hagan)
- e. Test Claim on California Regional Water Quality Control Board, San Diego Region, Order No. R9-2009-0002, (NPDES No. CAS0108740) Waste Discharge Requirements for Discharges of Urban Runoff from the Municipal Separate Storm Sewer Systems (MS4s) Draining the Watersheds of the County of Orange, the Incorporated Cities of the County of Orange, and the Orange County Flood Control District adopted on December 16, 2009. Test Claim filed by County of Orange, et al., with Commission on State Mandates, No. 10-TC-11 (filed June 2011). (Catherine George Hagan)
- f. Test Claim on California Regional Water Quality Control Board, San Diego Region, Order No. R9-2010-0016 (NPDES No. CAS0108766) adopted November 10, 2010, County of Riverside, Riverside County Flood Control and Water Conservation District, and the Cities of Murrieta, Temecula and Wildomar, Co-Claimants, filed with Commission on State Mandates, No. 11-TC-03 (filed November 2011). (Catherine George Hagan)
- g. City of San Diego v. California Regional Water Quality Control Board, San Diego Division, SFPP., L.P., A Delaware Limited Partnership, and Kinder Morgan Energy Partners, L.P., a Delaware Limited Partnership, Real Parties-in-Interest. Petition for Writ of Administrative Mandamus. San Diego County Superior Court, Case No. 37-2013-00047614-CU-WM-CTL (filed May 2013). (Ben Neill)

# Petitions for Review Pending Before State Water Resources Control Board<sup>2</sup>

- h. Petitions of the National Fireworks Association and Fireworks & Stage FX America Inc., Coastal Environmental Rights Foundation, and San Diego Coastkeeper (General National Pollutant Discharge Elimination System (NPDES) Permit Order No. R9-2011-0022 (NPDES No. CAG999002) for Residual Firework Pollutant Waste Discharges to Waters of the United States in the San Diego Region from the Public Display of Fireworks), SWRCB/OCC Files A-2164(a)-(c), filed June and July 2011. (Michelle Mata)
- i. Petition of Citizens Development Corporation (Water Code Section 13267 Investigative Order No. R9-2011-0033 dated September 14, 2011, Requiring Submission of Technical Reports Pertaining to Investigation of Lake San Marcos Nutrient Impairment, San Diego County), SWRCB/OCC File A-2185, filed October 2011. (Laurie Walsh)
- j. Petition of City of San Diego (Time Schedule Order No. R9-2011-0052 dated September 14, 2011, for the Kinder Morgan Energy Partners, Mission Valley Terminal Remediation Dewatering Discharge to Murphy Canyon Creek, San Diego County), SWRCB/OCC File A-2186, filed October 2011. (Ben Neill)
- k. Petition of Jack Eitzen (Administrative Assessment of Civil Liability Order Nos. R9-2011-0048 and R9-2011-0049 against Jack Eitzen for 38175 and 38155 Via Vista Grande, Murrieta, Riverside County), issued October 12, 2011), SWRCB/OCC File A-2193, filed November 2011. (Rebecca Stewart)
- I. Petitions for Review of San Diego Bay Shipyard Sediment Cleanup and Abatement Order No. R9-2012-0024 for National Steel and Shipbuilding Company (NASSCO), BAE Systems, San Diego Ship Repair (BAE Systems), Campbell Industries, City of San Diego, San Diego Gas & Electric (SDG&E) and San Diego Unified Port District (Port District) issued March 14, 2012. Petitions for Review and Requests for Stay filed by NASSCO, BAE Systems and City of San Diego. Petitions for Review w/o requests for stay filed by SDG&E, Star & Crescent Boat Company and Port District. SWRCB/OCC File A-2205(a) (e), filed April 2012. (Frank Melbourn)
- m. Petition of NASSCO for Review of Resolution No. R9-2012-0025 (Certifying Final Environmental Impact Report for San Diego Bay Shipyard Sediment Cleanup and Abatement Order No. R9-2012-0024), adopted March 14, 2012, SWRCB/OCC File A-XXXX, filed April 2012. (Frank Melbourn)
- n. Petition of South Laguna Civic Association for Review of Order No. R9-2012-0013, NPDES No. CA0107611, NPDES Permit Reissuance: South

Petitions for review of San Diego Water Board actions or inactions filed with the State Water Board being held in abeyance by the State Water Board are not listed in the agenda. The titles of these matters are available at the San Diego Water Board. Please contact Catherine George Hagan at <a href="mailto:chagan@waterboards.ca.gov">chagan@waterboards.ca.gov</a> or 858-467-2958 for more information.

- Orange County Waste Authority, Discharges to the Pacific Ocean via Aliso Creek Ocean Outfall, adopted April 11, 2012, SWRCB/OCC File A-2211, filed May 2012. (*Joann Lim*)
- Petition of City of San Diego for Review of Resolution No. R9-2012-0045, re NPDES Permit Notice of Enrollment Amendment for Kinder Morgan Energy Partners, June 13, 2012, SWRCB/OCC File A-XXXX, filed July 2012. (Ben Neill)
- 11. Arrangements for Next Meeting and Adjournment:
  Wednesday, July 10, 2013 9:00 a.m.
  Water Quality Control Board
  Regional Board Meeting Room
  9174 Sky Park Court
  San Diego, California

#### **NOTIFICATIONS**

- A. Completed Cleanup Action 30-day Notice. The San Diego Water Board intends to issue a no further action letter for completion of cleanup of pollutants from a leaking underground storage tank (UST) system at 728 North Escondido Boulevard, Escondido, California. This notification is made pursuant to California Code of Regulations, Title 23, section 2728. The information relied upon by the San Diego Water Board indicates that the pollutants associated with the UST system at this facility have been remediated. Groundwater pollution from the adjacent gas station, however, has migrated beneath portions of this property. A deed restriction has been placed on the property to restrict land use until such time as the remediation of the adjacent gas station has been completed and any potential risk to human health and environment has been mitigated. Additional details about this case are available on the GeoTracker website at:
  - http://geotracker.waterboards.ca.gov/profile\_report.asp?global\_id=T060730229

    8. Provided no significant issues arise during the public notification period, the San Diego Water Board will issue a no further action letter in July 2013. (*John Anderson*)
- B. Completed Cleanup Action 30 Day Public Notice. The San Diego Water Board intends to issue a no further action letter for completing a Human Health Risk Assessment (HHRA) at the former Lane Field site located at 970 Broadway Avenue in San Diego, California. This public notice fulfills the San Diego Water Board's obligation to inform the public of the proposed actions pursuant to the State and Regional Water Quality Control Boards' Public Participation guidance document. Redevelopment plans at the site currently include the construction of two hotel towers and a nearly two-acre public park and open air plaza. The HHRA concluded that the residual concentrations in soil, soil vapor, and groundwater do not pose a risk to human health and the environment pursuant to the redevelopment plans. The residual concentrations in soil vapor in the southwest corner of the site, however, may pose a risk to

human health if a building is placed directly over the impacted area. According to the redevelopment plans the proposed park will occupy this area. The no further action letter will include a provision that no buildings will be built on top of the impacted area unless the elevated soil vapor concentrations are further mitigated to be protective of any future land use (e.g., residential dwellings, day care facilities, and commercial/industrial buildings). Additional details about this case are available from the GeoTracker website at: <a href="https://geotracker.waterboards.ca.gov/profile\_report.asp?global\_id=T10000002\_492">https://geotracker.waterboards.ca.gov/profile\_report.asp?global\_id=T10000002\_492</a>. Please note that the final version of the HHRA will be uploaded into GeoTracker by May 31, 2013. Provided no significant issues arise during the public notification period, the San Diego Water Board will issue a no further action letter in July. (*Tom Alo*)

C. Follow the Board Meeting on Twitter: Updates on the progress of the San Diego Water Board meeting will be posted on Twitter at <a href="www.twitter.com/SDWaterBoard">www.twitter.com/SDWaterBoard</a>. The San Diego Water Board's use of Twitter is a courtesy and is for informational purposes only. It is not always reliable, and is not a substitute for personal attendance at a Board meeting.

#### **DIRECTIONS TO MEETING**

From Downtown:

I-15 north – take the Aero Drive exit – turn left (west). Proceed to the 3<sup>rd</sup> stoplight, which is Ruffin Road – turn right. Turn left on Sky Park Court (stoplight). Our building is located at the end of the court – veer to the right into the parking lot.

From the North:

I-15 south – take the Balboa Ave. exit – turn right (west). Proceed to the 2<sup>nd</sup> stoplight, which is Ruffin Road – turn left. Turn right onto Sky Park Court (stoplight). Our building is located at the end of the court – veer to the right into the parking lot.

# CALIFORNIA REGIONAL WATER QUALITY CONTROL BOARD SAN DIEGO REGION

Summary of Board Actions and Proceedings At the May 8, 2013, Board Meeting

#### MINUTES

#### **REGIONAL BOARD ACTIONS**

Minutes of the April 10-11, 2013, Board Meeting

Approval of the minutes was postponed until the June Board meeting.

#### **NON-CONSENT ITEMS**

General NPDES Permit Issuance: General Waste Discharge Requirements for Discharges from Boatyards and Boat Maintenance and Repair Facilities Adjacent to Surface Waters within the San Diego Region (Tentative Order No. R9-2013-0026, NPDES No. CAG719001). (Kristin Schwall and Michelle Malkin)

Approved Order No. R9-2013-0026, NPDES No. CAG719001.

Administrative Civil Liability: Settlement Agreement and Stipulation for Order and Administrative Civil Liability Order, City of San Diego, Sanitary Sewer Overflow to Los Peñasquitos Creek, Peñasquitos Lagoon, and the Pacific Ocean. Settlement to resolve violations of Order Nos. 2006-0003-DWQ and R9-2007-0005 as set forth in Tentative Order No. R9-2013-0032. The Settlement would impose monetary liability of \$1,245,414 against the City of San Diego, of which \$622,707 in liability would be paid to the State Water Resources Control Board's Cleanup and Abatement Account and \$622,707 in liability would be suspended upon successful completion of an Enhanced Compliance Action as described in Tentative Order No. R9-2013-0032. (Barry Pulver)

Approved Order No. R9-2013-0032.

Public Hearing: Issuance of a NPDES Permit and Waste Discharge Requirements for Discharges from the Municipal Separate Storm Sewer Systems (MS4s) Draining the Watersheds within the San Diego Region (Tentative Order No. R9-2013-0001). Continued from April 11, 2013. (Wayne Chiu, Laurie Walsh, Christina Arias)

Approved Order No. R9-2013-0001

#### NOTES:

# A. GENERAL STATEMENT

The primary duty of the San Diego Water Board is to protect the quality of the waters within the region for all beneficial uses. This duty is implemented by formulation and adoption of water quality plans for specific ground or surface water basins and by prescribing and enforcing requirements on all domestic and industrial waste discharges. Responsibilities and procedures of the Regional Water Quality Control Board come from the State's Porter-Cologne Water Quality Act and the Nation's Clean Water Act.

The purpose of the meeting is for the Board to obtain testimony and information from concerned and affected parties and make decisions after considering the recommendations made by the Executive Officer.

All interested persons may speak at the San Diego Water Board meeting and are expected to orally summarize their written submittals. Testimony should be presented in writing prior to the meeting and only a summary of pertinent points presented orally. Oral testimony (i.e., direct testimony or comment) will be limited in time by the Board Chair (typically 3 minutes for interested persons and no more than 10 minutes for designated parties). A timer may be used and speakers are expected to honor the time limits.

# B. PROCEDURE FOR CONSENT (UNCONTESTED) CALENDAR (see also 23 C.C.R. § 647.2)

Consent or uncontested agenda items are items for which there appears to be no controversy and which can be acted upon by the San Diego Water Board with no discussion. Such items have been properly noticed and all interested parties consent to the staff recommendation. The San Diego Water Board Chair will recognize late revisions submitted by staff and will then call for a motion and vote on all of the consent calendar items by the San Diego Water Board.

If any San Diego Water Board member or member of the public raises a question or issue regarding an item that requires San Diego Water Board discussion, the item may be removed from the consent calendar and considered separately in an order determined by the Chair. Anyone wishing to contest a consent item on the agenda is expected to appear in person at the San Diego Water Board meeting and explain to the San Diego Water Board the reason that it is contested.

C. PROCEDURE FOR INFORMATION ITEMS (see also 23 C.C.R. 649, et. seq.) Information items are items presented to the San Diego Water Board for discussion only and for which no San Diego Water Board action or vote is normally taken. The San Diego Water Board usually will hear a presentation by staff, but may hear presentations by others. Comments by interested persons shall also be allowed. Members of the public wishing to address the San Diego Water Board on the topic under discussion should submit an attendance card

beforehand indicating their request to speak to the San Diego Water Board. Comment from the public should be for clarification or to add to the San Diego Water Board's understanding of the item; such comment must not be testimonial in nature or argumentative, as speakers are not under oath and the proceeding is not adversarial. Time limits may be imposed on interested persons.

D. PROCEDURES FOR NON-CONSENT (CONTESTED) AGENDA ITEMS

Non-consent or contested agenda items are items to which the parties involved have not consented and the staff recommendation is in dispute. The procedure that applies to such items depends on the nature of the matter. Matters before the San Diego Water Board may be quasi-legislative or quasi-judicial (adjudicative proceedings). Such items may require a public hearing and all interested persons will be provided an opportunity to make comments.

### **Contested Adjudicative Matters**

Contested agenda items that are adjudicative, not quasi-legislative, are governed by the rules for adjudicative proceedings. State Water Resources Control Board (State Water Board) regulations setting forth the procedures for adjudicative proceedings before the State and Regional Water Boards are codified in Title 23, California Code of Regulations, Division 3. Adjudicative proceedings before the State and Regional Water Boards are governed by State Water Board regulations as authorized by Chapter 4.5 of the Administrative Procedures Act (commencing with section 11400 of the Government Code). State Water Board regulations further provide that, with certain exceptions, adjudicative proceedings will be conducted in accordance with sections 800-805 of the Evidence Code and section 11513 of Chapter 5 of the Government Code. (Other provisions of Chapter 5 of the Government Code do not apply to adjudicative proceedings before the State and Regional Water Boards). A copy of those regulations and Chapter 4.5 of the Administrative Procedures Act, section 11513 of the Government Code and sections 801-805 of the Evidence Code can be found at http://www.waterboards.ca.gov/laws\_regulations/.

An adjudicative proceeding is a hearing to receive evidence for determination of facts pursuant to which the State or Regional Water Board formulates and issues a decision. A decision determines a legal right, duty, privilege, immunity or other legal interest of a particular person or persons. Examples of adjudicative proceedings include hearings to receive evidence concerning the issuance of waste discharge requirements or National Pollutant Discharge Elimination System (NPDES) permits, concerning cease and desist orders, and concerning orders imposing administrative civil liability. Adjudicative proceedings are not conducted according to the technical rules of evidence, and the San Diego Water Board will accept testimony and comments that are reasonably relevant to the issues before the Board. Testimony or comments that are not reasonably relevant, or that are repetitious, will be excluded.

In some adjudicative matters, most frequently administrative civil liability matters, a separate Hearing Procedures Document has been issued. In those

cases, the procedures set forth in that Document will apply, subject to discretionary modification by the Chairman. For other adjudicatory matters, the Chair may establish specific procedures for each item, and consistent with section 648, subdivision (d) of title 23 of the California Code of Regulations may waive nonstatutory provisions of the regulations. Generally, all witnesses testifying before the San Diego Water Board must affirm the truth of their testimony and are subject to questioning by the Board Members.

Absent a separate Hearing Procedures Document, the Board normally conducts adjudicative proceedings in an informal manner. That is, the Board does not, generally, require the designation of parties, the prior identification of witnesses, prior submission of written testimony, or the cross examination of witnesses. Any requests for an alternate hearing process should be directed to the Executive Officer and must be received by the San Diego Water Board by the deadline set forth on pages 1-2 of the Agenda.

When the San Diego Water Board determines that a hearing will be formal (as opposed to informal, as described above), participants in a contested agenda item are either "designated parties" or "interested persons." Only designated parties will have the right to cross-examination, and may be subject to cross-examination. Interested persons (i.e., nondesignated parties) do not have a right to cross-examination, but may ask the San Diego Water Board to clarify testimony. Interested persons may also be asked to clarify their statements at the discretion of the San Diego Water Board.

## Designated parties include:

- -Discharger or Responsible Party
- -Persons directly affected by the discharge
- -Staff of the San Diego Water Board (if specified in the applicable hearing procedures)

All other persons wishing to testify or provide comments for a formal hearing are "interested persons" and not "designated parties." Such interested persons may request status as a designated party for purposes of the formal hearing by submitting such request in writing to the San Diego Water Board no later than the date specified at the beginning of the Agenda Notice or in the applicable Notice of Public Hearing or Hearing Procedures Document. The request must explain the basis for status as a designated party and, in particular, how the person is directly affected by the discharge.

All persons testifying must state their name, address, affiliation, and whether they have taken the oath before testifying. The order of testimony for formal hearings generally will be as follows, unless modified by the San Diego Water Board Chair:

- -Testimony and cross-examination of San Diego Water Board staff
- -Testimony and cross-examination of discharger

- -Testimony and cross-examination of other designated parties
- -Testimony by interested persons
- -Closing statement by designated parties other than discharger
- -Closing statement by discharger
- -Closing statement by staff
- -Recommendation by Executive Officer (as appropriate)
- -Close hearing
- -Deliberation and voting by San Diego Water Board

Closing statements shall be for the purpose of summarization and rebuttal and are not to be used to introduce new evidence or testimony. After considering evidence, testimony, and comments, the San Diego Water Board may choose to adopt an order regarding a proposed agenda item.

### **Quasi-legislative Matters**

Quasi-legislative matters include rulemaking and some informational proceedings. These matters may include hearings for the adoption or amendment of regulations, water quality control plans, and hearings to gather information to assist the State and Regional Water Boards in formulating policy for future action. They are not adjudicative proceedings and are subject to different procedures. (See PROCEDURE FOR INFORMATION ITEMS, above, and Cal. Code Regs. Tit. 23, § 649, et seq.)

# E. CONTRIBUTIONS TO SAN DIEGO WATER BOARD MEMBERS Persons applying for or actively supporting or opposing waste discharge requirements or other San Diego Water Board orders must comply with legal requirements if they or their agents have contributed or proposed to contribute \$250 or more to the campaign of a San Diego Water Board mamber for electors.

requirements if they or their agents have contributed or proposed to contribute \$250 or more to the campaign of a San Diego Water Board member for elected office. Contact the San Diego Water Board for details if you fall into this category.

# F. PROCEDURAL INFORMATION

The San Diego Water Board may meet in closed session to discuss matters in litigation, including discussion of initiated litigation, significant exposure to litigation, or decisions to initiate litigation [Authority: Government Code § 11126(e)]; deliberate on a decision to be reached based upon evidence introduced in an adjudicatory hearing [Authority: Government Code § 11126(d)]; or to consider the appointment, employment or dismissal of a public employee to hear complaints or charges brought against a public employee [Authority: Government Code §11126(a)].

The San Diego Water Board may break for lunch at approximately noon at the discretion of the Chairman. During the lunch break San Diego Water Board members may have lunch together. Other than properly noticed closed session items, San Diego Water Board business will not be discussed.

Agenda items are subject to postponement. A listing of postponed items will be

posted in the meeting room. You may contact the designated staff contact person in advance of the meeting day for information on the status of any agenda item.

Speaker Cards. All persons desiring to address the San Diego Water Board are required to fill out a speaker card. Cards are normally provided near the entrance to the meeting room. San Diego Water Board staff can assist you in locating the cards.

Please fill out a separate card for each item you plan to speak on. All relevant sections, including the oath, must be completed. Please use the appropriate color card, as indicated below:

Blue:

Public Comments (for items requiring no San Diego Water Board

action - Public Forum, status reports, etc.).

Green: Public Testimony, in support of the tentative action.

Public Testimony, opposed to the tentative action. Pink:

#### G. AVAILABILITY OF EXECUTIVE OFFICER'S REPORT AND AGENDA **MATERIAL**

Visit our website at www.waterboards.ca.gov/sandiego to view the Executive Officer's Report over the internet two days prior to the San Diego Water Board meeting. A copy can also be obtained by contacting the staff office. A limited number of copies are available at the meeting.

Copies of most agenda items to be considered by the San Diego Water Board are posted on the San Diego Water Board's website at http://www.waterboards.ca.gov/sandiego/board info/agendas-

Details concerning other agenda items are available for public reference during normal working hours at the San Diego Water Board's office. The appropriate staff contact person, indicated with the specific agenda item, can answer questions and provide additional information. For additional information about the Board, please see the attached sheet.

#### H. PETITION OF SAN DIEGO WATER BOARD ACTION

In accordance with California Water Code section 13320, any person affected adversely by most decisions of the California Regional Water Quality Control Board, San Diego Region (San Diego Water Board) may petition the State Water Resources Control Board (State Board) to review the decision. The petition must be received by the State Board within 30 days of the San Diego Water Board's meeting at which the adverse action was taken. Copies of the law and regulations applicable to filing petitions will be provided upon request.

#### l. **HEARING RECORD**

Material presented to the Board as part of testimony (e.g. photographs, slides, charts, diagrams etc.) that is to be made part of the record must be left with the Board. Photographs or slides of large exhibits are acceptable.

All Board files, exhibits, and agenda material pertaining to items on this agenda are hereby made a part of the record.

## J. ACCESSIBILITY

The facility is accessible to people with disabilities. Individuals who have special accommodation or language needs, please contact Ms. Chris Witte at (858) 467-2974 or <a href="mailto:cwitte@waterboards.ca.gov">cwitte@waterboards.ca.gov</a> at least 5 working days prior to the meeting. TTY/TDD/Speech-to-Speech users may dial 7-1-1 for the California Relay Service.

# K. PRESENTATION EQUIPMENT

Providing and operating projectors and other presentation aids are the responsibilities of the speakers. Some equipment <u>may</u> be available at the Board Meeting; however, the type of equipment available will vary dependent on the meeting location. Because of compatibility issues, provision and operation of laptop computers and projectors for Power Point presentations will generally be the responsibility of the individual speakers. To ascertain the availability of presentation equipment please contact Ms. Chris Witte at (858) 467-2974 or <a href="mailto:cwitte@waterboards.ca.gov">cwitte@waterboards.ca.gov</a> at least 5 working days prior to the meeting.