

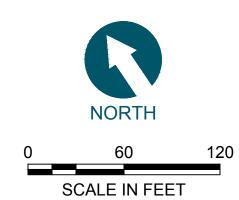
REV	DATE	BY	APP'D	DESCRIPTION	
					DRAWN BY: <u>M PRATSCHNER</u>
					CHECKED BY: K KING
					APPROVED BY: <u>M WHELAN</u>
					SCALE: AS INDICATED
					DATE: <u>APRIL 15, 2016</u>

## NOTES:

1. BATHYMETRY FROM SURVEYS PERFORMED BY ETRAC, INC., ON VARIOUS DATES FROM OCTOBER 2015 THROUGH FEBRUARY 25, 2016.

## LEGEND:

	SMU BOUNDARY
-40	EXISTING MAJOR CONTOUR (5' INTERVAL)
-38	EXISTING MINOR CONTOUR (1' INTERVAL)
	LEASE HOLD LINE



PROJECT DATUMS:

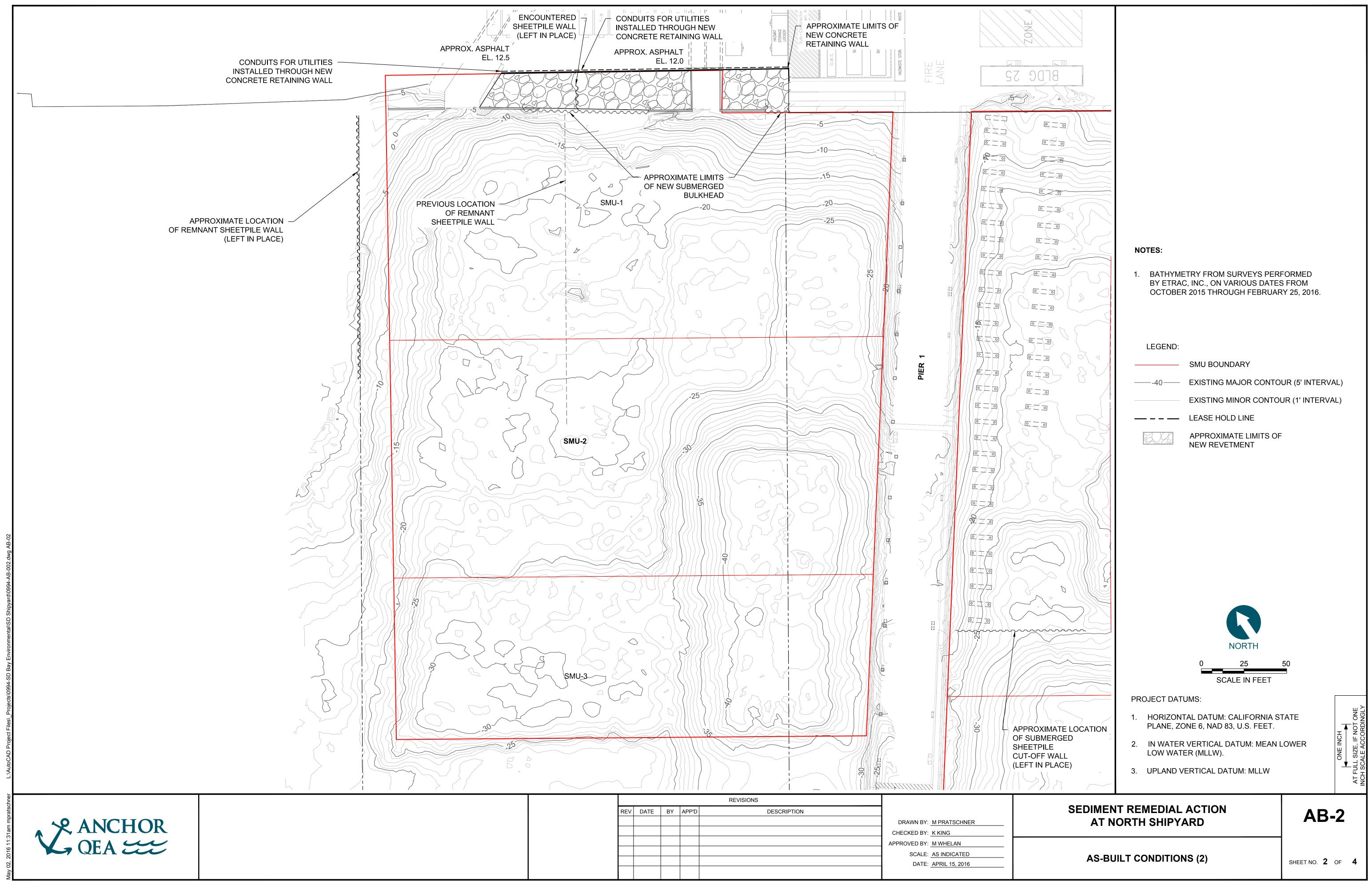
- 1. HORIZONTAL DATUM: CALIFORNIA STATE PLANE, ZONE 6, NAD 83, U.S. FEET.
- 2. IN WATER VERTICAL DATUM: MEAN LOWER LOW WATER (MLLW).
- 3. UPLAND VERTICAL DATUM: MLLW

## SEDIMENT REMEDIAL ACTION AT NORTH SHIPYARD

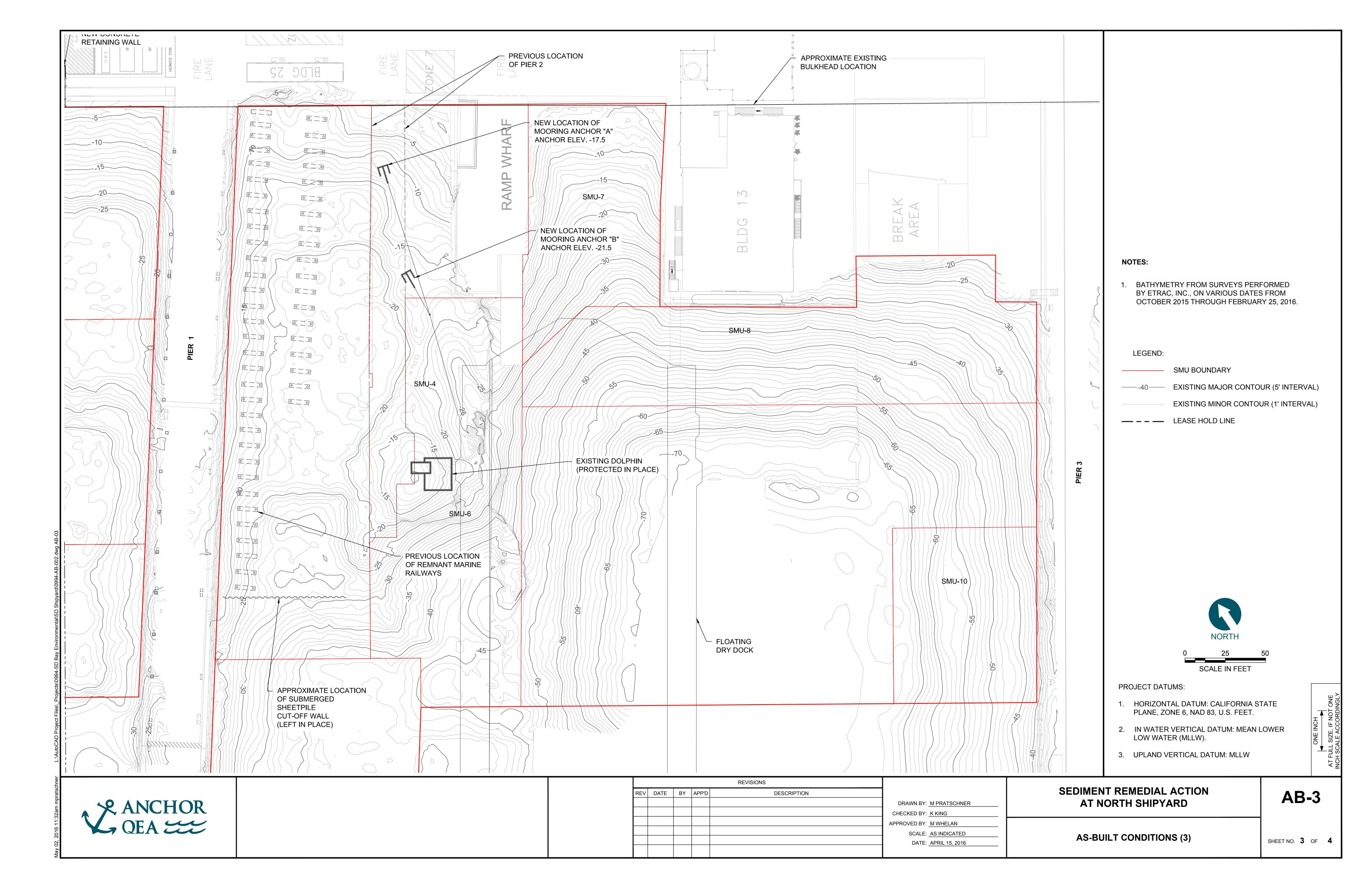
**AB-1** 

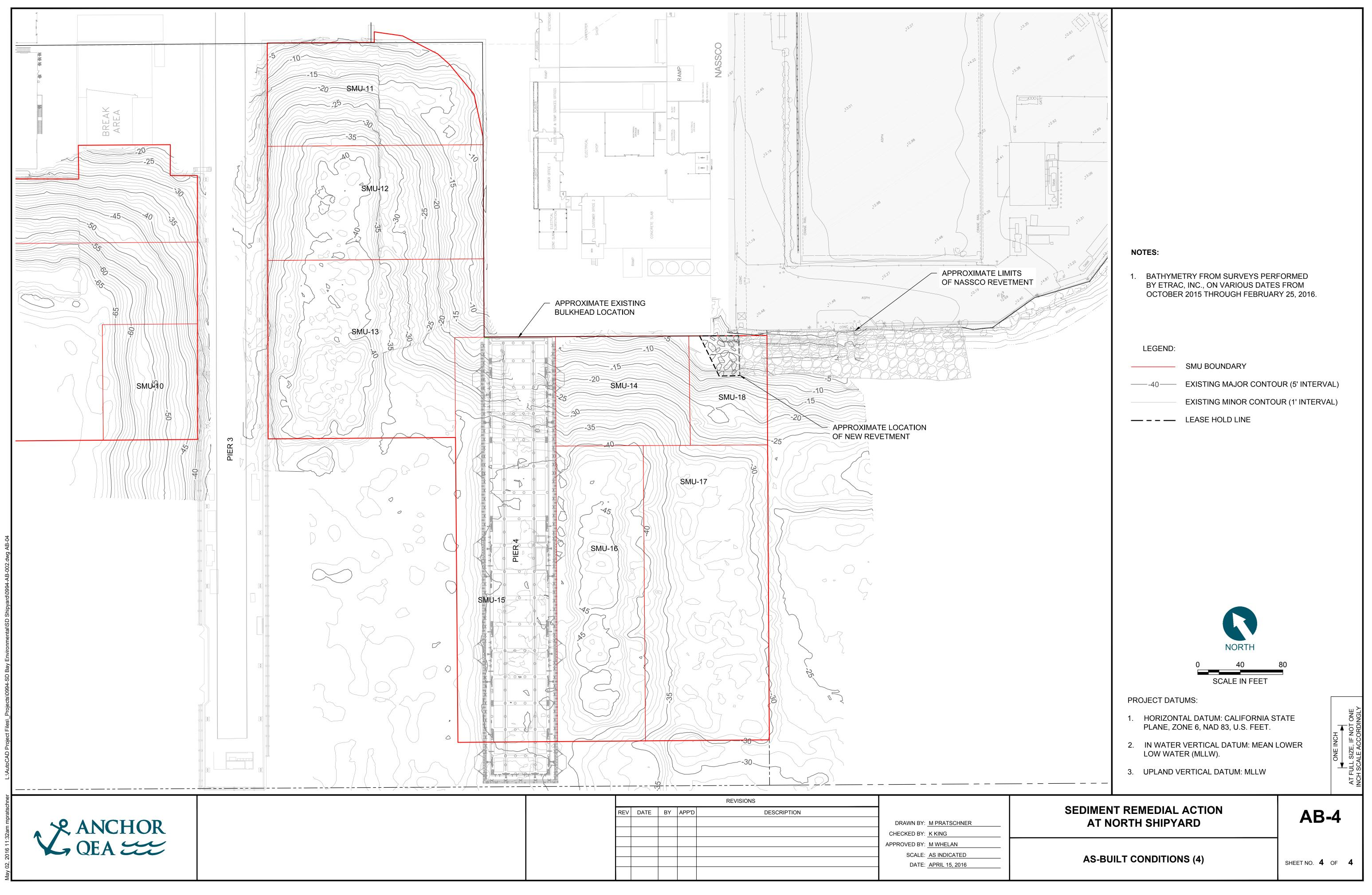
**AS-BUILT CONDITIONS (1)** 

SHEET NO. 1 OF 4



REV	/ DATE	BY	APP'D	DESCRIPTION	
					DRAWN BY: M PRATSCHNER
					CHECKED BY: K KING
					APPROVED BY: <u>M WHELAN</u>
					SCALE: AS INDICATED
					DATE: APRIL 15, 2016





ROVED BY:	M WHELAN	
SCALE:	AS INDICATED	