1	I etci ivi. Ixalii	
2	2 1401 Mission Street, Ste C-1 South Pasadena, CA 91030	
3	Telephone: (626) 571-1378 Facsimile: (626) 571-7825	
4	E-mail: pkamesq@gmail.com	
5	5 In Pro Per	
6	6	
7	7	
8	8	
9	STATE WATER RESOURCES C	ONTROL BOARD
10	FOR STATE OF CALID	FORNIA
11	¥1	
12	IN THE MATTER OF INVESTIGATIVE) ORDER NO.R4-2015-0160; CALIFORNIA)	
13	WATER CODE SECTION 13267, ORDER TO PETIT	TON FOR REVIEW, PURSUANT TO CR CODE SECTION 13320, TITLE 23,
14	SUBSURFACE SOIL SOIL VAPOR CALIF	FORNIA CODE OF REGULATIONS SECTION 2050-2068
15	INIVESTIGATION)	
16)	
17		
18	j	
19	9	
20	.0	
21	TO THE STATE WATER RESOURCES CONTRO	OI. BOARD OF CALIFORNIA AND THE
22	LOS ANGELES REGIONAL WATER QULAITY CONTE	
23	13 LOS ANGELES REGIONAL WATER QULAIT I CONTI	OL BOARD.
24	PLEASE TAKE NOTICE THAT the Petitioner, Pet	er M. Kam, hereby files this petition for
25	review and request for a hearing by the State Water Quality	Control Board of California ("State
	Board") of that certain Investigative Order No. R4-2015-01	60 ("Order") issued by the Water Resource

WATER QUALITY PETITION 1

Control Engineer, Gloria Pak, of the Los Angeles Water Quality Control Board ("LARWQCB") on September 24, 2015, as served on Petitioner on September 28, 2015. This petition is filed pursuant to Water Code Section13320, Title 23, California Code of Regulations (CCR) sections 2050-2068. A copy of the Order and letter of transmittal are attached hereto as Exhibit A.

Petitioner further requests a stay of the Order and also delete Petitioner's name from the list of responsible parties.

INTRODUCTION AND FACTUAL BACKGROUND

On or about December 13, 1986, Petitioner, Peter M. Kam ("KAM") in partnership with Thomas Fann, ("FANN") purchased a commercial property located at 8827 through 8843 Las Tunas, Temple City, 91780, more specifically identified as Los Angles County Assessor's Parcel numbers 5387-011, 5387-011-008 and 5387-011-009. (the "Tunas Property"). Thomas Fann and Peter M. Kam had 55% and 45% interest in the Tunas Property respectively. Between December 13, 1986 to present, the Tunas Property was rented to commercial offices and in no time between this period was the Tunas Property rented to Dry Cleaner, Gas Stations or any facilities where chlorinated solvent was used. Around January 31, 1990, KAM quit-claimed his 45% interest in the tunas Property to Transponder, Inc. Then on 01/31/1990, Transponder, Inc. granted the 45% to Kuo Pien Hwang (14%) Thomas Fann and Mei Luen Fann (9%) and Chen Hai Li & Hui Fang Li (22%). Ever since KAM quit-claimed all his interest to FANN, FANN continued to operate the tunas Property as commercial rental. Petitioner believes at no time between December 11, 1986 to present was the tunas Property rented to any facilities using chlorinated solvents.

Around 2011, the Los Angeles Regional Water Quality Control Board ("LARWQCB") discovered that the level of perchloroethylene ("PCE") was above the permissible level around the

tunas Property area and the adjacent property owned by Calac Investment, LP ("Calac"). The property owned by Calac is identified as Los Angeles Assessor's Parcel numbers 5387-012-043, 5387-012-028, 5387-012-045 and 5387-012-047. ("calac property"). Further investigation revealed that the presence of PCE was possibly resulted from the release of chorintated solvents, including, but not limited to PCE, by the SWEDS Dry Cleaner at the tunas Property during period from 1950 to 1958, and by the Royal Dry Cleaner at the calac property for unknown duration. Thereafter, LARWQCB named Calac Investment as responsible party for calac property's contamination and FANN & LI as responsible parties for tunas property's contamination. Accordingly, LARWQCB required Calac, FANN and LI to do investigative reports to identify the scope and level of contamination of PCE around the properties.

Around or about September 24, 2015, LARWQCB issued an order to submit a report on work plan for possible remediation of toxic contamination around the two properties. In this order, KAM was added as responsible party for tunas property. However, for unknown reasons, LI was removed as responsible party. KAM feels that he is unfairly targeted by LARWQCB, since KAM honestly does not believe that KAM is responsible for this contamination, as supported by evidence submitted in this petition. It is for this reason that petitioner KAM wants the State Water Quality Control Board to consider removing KAM as the responsible party and set aside the order as imposed on him by the LARWQCB. Furthermore, If it is ruled that KAM is one of the responsible parties, LARWQCB should include all the names of persons and entities on the chain of title of the Property, as attached.

I. Name and Address of Petitioner

Peter M. Kam

1401 Mission Street, Ste C-1

South Pasadena, CA 91030

Tel: (626)571-1378

Fax: (626)571-7825

- ACCEPTED THE QUIT CLAIM DEED THROUGH WHICH PETITIONER TRANSFER ALL INTEREST IN THE PROPERTY TO FANN.
- G. THE "FINDINGS OF FACTS" SET FORTH IN THE SEPTEMBER 24, 2015

 ORDER ARE CONTRARY TO THE EVIDENCE BASED UPON A

 PREPONDERANCE OF THE EVIDENCE IN THE RECORD.
- H. PETITIONER IS NOT THE "RESPONSIBLE PARTY" TO THE ALLEGED LIABILITY OF THE CONTAMINATION.
- I. CALIFORNIA WATER CODE SECTION 13267 MAY NOT APPLIED

 RETROACTIVELY ON ENTITIES AND PERSONS WHO DEASED TO BE

 PROPERTY OWNER PRIOR TO THE STATUTE'S ENACTMENT.
- J. THE ORDER IS ARBITRARY AND CAPRICIOUS IN THAT IT SEEKS TO
 IMPOSE UPON A SINGLE PERSON FOR ACTIONS OR FAILURE TO ACT BY
 MULTIPLE PARTIES AS EVIDENCED BY THE REGIONAL BOARD'S
 ADMINISTRATIVE RECORD.
- K. THE REGIONAL BOARD'S ACTION IS DISCRIMINATORY IN THAT IT

 DROPPED HUI FANG LI AS THE RESPONSIBLE PARTY, WHILE ADDED

 PETITIONER AS RESPONSIBLE PARTY EVEN THOUGH BOTH ARE

 PREVIOUS OWNERS OF THE PROPERTY.
- L. PETITIONER ONLY CO-OWNED THE PROPERTY FOR 2 YEARS

 COMPARED TO FANN WHO OWNS THE PROPERTY FOR OVER 30 YEARS.

 DURING THE 2 YEARS OWNERSHIP, PETITIONER DID NOT CAUSE ANY

 CONTAMINATION OF THE PROPERTY.
- M. THE REGIONAL BOARD HAS NOT CONDUCTED AN EVIDENTIARY HEARING ON THE ALLEGATIONS SET FORTH IN THE ORDER.





Los Angeles Regional Water Quality Control Board

INVESTIGATIVE ORDER NO. R4-2015-0160

CALIFORNIA WATER CODE SECTION 13267 ORDER TO PROVIDE A TECHNICAL REPORT SUBSURFACE SOIL, SOIL VAPOR, GROUNDWATER AND INDOOR AIR INVESTIGATION

DIRECTED TO MR. THOMAS FANN AND MR. PETER KAM

FORMER SWEDS CLEANERS 8841 LAS TUNAS DRIVE, TEMPLE CITY, CALIFORNIA WIP FILE NO. 115.0563, SITE ID NO. 2040376

ON SEPTEMBER 24, 2015

The California Regional Water Quality Control Board, Los Angeles Region (Regional Board) makes the following findings and issues this Order pursuant to California Water Code (CWC) Section 13267, requiring Mr. Thomas Fann and Mr. Peter Kam to further investigate the soil, soil vapor, groundwater, and indoor air at the site located at 8841 Las Tunas Drive in Temple City, California (Site).

1. The groundwater within the San Gabriel Valley Groundwater Basin (Basin) has been impacted by discharges of volatile organic compounds (VOCs), specifically tetrachloroethylene (PCE), trichloroethylene (TCE), and heavy metals, specifically chromium. The Site is located within the Area 3 Operable Unit (Area 3 OU) of the San Gabriel Valley Superfund Site (Superfund Site) in the Basin. The United States Environmental Protection Agency (USEPA) and the Regional Board are evaluating sites that are potential sources of VOCs and chromium waste discharged into the Basin and identifying responsible parties to conduct investigation and remediation.

The Site is located within the Area 3OU of the San Gabriel Valley Superfund Site. The former Sweds Cleaners (Sweds) historically occupied the Site between approximately 1950 and 1958, operating a dry cleaning business which utilized PCE as a cleaning agent. The Site has been occupied by a restaurant since 1980.

A previous 13267 Order for a technical report was issued on November 30, 2009 to Mr. Thomas Fann and Mr. Chen Li requiring a soil and soil vapor investigation. A subsequent 13267 Order was issued on May 4, 2011 to Mr. Thomas Fann requiring additional subsurface soil and soil vapor investigation, groundwater sampling, and development of a conceptual site model (CSM). Summaries of the investigations were presented in reports submitted to the Regional Board dated September 8, 2008 and February 11, 2015. Soil and soil vapor data indicated that releases of PCE had occurred to the subsurface and impacted the soil beneath the Site to depths of at least 180 feet below ground surface (bgs).

CHARLES STRINGER, CHAIR | SAMUEL UNGER, EXECUTIVE OFFICER

The lateral and vertical extent of PCE contamination beneath the Site has not been fully delineated by the previous investigations.

2. CWC Section 13267(b)(1) states, in part:

"In conducting an investigation specified in subdivision (a), the Regional Board may require that any person who has discharged, discharges, or is suspected of having discharged or, discharging, or who proposes to discharge waste within its region, or any citizen or domiciliary, or political agency or entity of this State who has discharged, discharges, or is suspected of having discharged or discharging, or who proposes to discharge waste outside of its region that could affect the quality of waters within its region shall furnish, under penalty of perjury, technical or monitoring program reports which the regional board requires. The burden, including costs, of these reports shall bear a reasonable relationship to the need for the reports and the benefits to be obtained from the reports. In requiring those reports, the Regional Board shall provide the person with a written explanation with regard to the need for the reports, and shall identify the evidence that supports requiring that person to provide the reports."

3. The Regional Board has evidence provided in subsurface investigation reports indicating there has been a discharge of PCE waste to the subsurface from the Site. PCE concentrations were detected at elevated levels in shallow soil and soil vapor (at 5 and 10 feet bgs) and were observed to generally increase with depth. Maximum PCE concentrations in soil vapor were detected at the vertical extent of soil borings in seven out of nine locations as presented in the Supplemental Site Investigation Soil and Soil Vapor report dated February 11, 2015.

PCE concentrations in deep soil and soil vapor between 90 feet bgs and the groundwater table are currently unknown, with the exception of two borings that were advanced to 180 feet bgs during recent investigations (SV-09 and SV-10). The Regional Board suspects the discharge of waste at the Site has potentially impacted the groundwater. The depth to groundwater at the Site is approximately 200 feet bgs.

A Vapor Intrusion Risk Evaluation presented in the Supplemental Site Investigation Soil and Soil Vapor dated February 11, 2015 concluded that a vapor intrusion health risk is present at the Site. For VOCs detected at depths of 5 and 10 feet, estimated cancer risks were 3.2×10^{-5} and 4.3×10^{-5} , respectively. These values exceed the acceptable cancer risk level of 1×10^{-5} for commercial/industrial sites. Indoor air testing has not been conducted at this Site.

A letter dated June 19, 2015 was submitted to the Regional Board by Waterstone Environmental, Inc. (Waterstone) on behalf of Calac Investments (Calac), which owns the adjacent Former Royal Cleaners property currently being investigated for PCE contamination (File No. 115.0562). Waterstone presented possible evidence of three additional drywells (pits) in the Former Sweds parking lot. A site inspection was conducted by Regional Board staff on August 28, 2015 to evaluate the claims presented by Waterstone. Two out of the three possible drywell locations were identified, as evidenced by a circular pattern of subsidence (see Attachment 1).

4. This Order identifies Mr. Thomas Fann and Mr. Peter Kam as the entities responsible for the unauthorized discharge of waste identified in item three (3). Mr. Fann is the current owner of the property where the former Sweds Cleaners conducted dry cleaning activities that resulted in the discharge of PCE waste to the subsurface. Mr. Kam was a former co-owner of the property.

The Sweds Cleaners business has been dissolved and no information has been found for the operators (previous tenant). Consequently, Sweds Cleaners is not named a responsible entity.

- 5. This Order requires the entities named herein to prepare and submit a Subsurface Soil, Soil Vapor, and Indoor Air Investigation Work Plan (Work Plan) in order to fully delineate the PCE contamination beneath the Site, particularly in the areas of suspected additional drywells (pits) and in the areas of former sewer lines and sewer line junctions. The Work Plan should include an evaluation of the indoor air concentrations that building occupants are exposed to in the vicinity of the Site at addresses including 8827, 8829, 8831, 8833, 8835, 8837, 8839, 8841, and 8843 Las Tunas Drive. You are expected to submit a complete Work Plan, as required by this Order. The Regional Board may reject the Work Plan if it is deemed incomplete and/or requires revisions under this Order.
- 6. The burdens, including costs, of these reports bear a reasonable relationship to the need for the reports and the benefits to be obtained from the reports. The information is necessary to determine the full vertical and lateral extent of the PCE plume beneath the Site, to assure adequate cleanup of the facility, if necessary, and to assure that discharges of waste that could impact water quality will be addressed.
- 7. The issuance of this Order is an enforcement action by a regulatory agency and is categorically exempt from the provisions of the California Environmental Quality Act (CEQA) pursuant to Section 15321(a)(2), Chapter 3, Title 14 of the California Code of Regulations. This Order requires the submittal of technical and/or monitoring reports, including work plans. The scope of activities required to prepare the reports required by this Order are not yet known. It is unlikely that compliance with this Order, including implementation of the work plans, could result in anything more than minor physical changes to the environment. If the implementation of this Order may result in significant impacts on the environment, the appropriate lead agency will address the CEQA requirements prior to approval of any work plan.
- 8. Any person aggrieved by this action of the Regional Water Board may petition the State Water Resources Control Board (State Water Board) to review the action in accordance with California Water Code Section 13320 and California Code of Regulations, Title 23, Sections 2050 and following. The State Water Board must *receive* the petition by 5:00 p.m., 30 days after the date of this Order, except that if the thirtieth day following the date of this Order falls on a Saturday, Sunday, or State holiday, the petition must be received by the State Water Board by 5:00 p.m. on the next business day.

Copies of the law and regulations applicable to filing petitions may be found on the Internet at: http://www.waterboards.ca.gov/public notices/petitions/water quality or will be provided upon request.

THEREFORE, IT IS HEREBY ORDERED that Mr. Thomas Fann and Mr. Peter Kam, pursuant to Section 13267(b) of the CWC, are required to submit the following:

1. By December 15, 2015, a Subsurface Soil, Soil Vapor and Indoor Air Investigation Work Plan shall be submitted to the Regional Board. Guidance documents to assist you with this task can be found on the Internet at the following links:

"Interim Site Assessment & Cleanup Guidebook (May 1996),"

http://www.waterboards.ca.gov/losangeles/water issues/programs/remediation/may1996 voc guidance.shtml

"Quality Assurance Project Plan"

http://www.waterboards.ca.gov/rwqcb4/water issues/programs/remediation/Board SGV-SFVCleanupProgram Sept2008 QAPP.pdf

- a. The Work Plan must include a proposed subsurface (soil and soil vapor) investigation protocol to fully assess, both laterally and vertically, the impact of PCE that was released to the subsurface at, and emanated from, the Site, particularly in the areas of possible drywells and in the areas of former sewer lines and sewer line junctions. At least three (3) groundwater samples shall be collected.
- b. The Work Plan must include a proposed indoor air sampling protocol for the commercial and residential units in the vicinity of the Site, including 8841 and 8843 Las Tunas Drive.
- c. The Work Plan must include an updated conceptual site model (CSM) that includes a written presentation with graphic illustrations of discharge scenario, geology and hydrogeology, waste fate and transport in soil matrix, soil vapor and groundwater, distribution of wastes, exposure pathways, sensitive receptors and other relevant information.
- d. The Work Plan must include the scope of work and methodology for a Human Health Risk Assessment in accordance with the Department of Toxic Substances Control (DTSC) and federal Environmental Protection Agency (EPA) guidelines. The Office of Environmental Health Hazard Assessment (OEHHA) will review the scope of work and methodology, through coordination by the Regional Board.
- e. The Work Plan must include a health and safety plan (HASP).
- f. The Work Plan must include a detailed schedule of the implementation of work, including field work and reporting of the results to the Regional Board.

The above items shall be submitted to:

Ms. Gloria Pak
Water Resource Control Engineer
Los Angeles Regional Water Quality Control Board
320 West 4th Street, Suite 200
Los Angeles, California 90013
Phone: (213) 576-6731

E-mail: gloria.pak@waterboards.ca.gov

- 2. Pursuant to CWC Section 13268 (a), any person who fails to submit reports in accordance with the Order is guilty of a misdemeanor. Pursuant to Section 13268 (b) (1) of the CWC, failure to submit the required technical report described above by the specified due date(s) may result in the imposition of administrative civil liability by the Regional Board in an amount up to one thousand dollars (\$1,000) per day for each day the report is not received after the above due date. These civil liabilities may be assessed by the Regional Board for failure to comply, beginning with the date that the violations first occurred, and without further warning.
- 3. The State Water Resources Control Board adopted regulations (Chapter 30, Division 3 of Title 23 & Division 3 of Title 27, California Code of Regulation) requiring the electronic submittals of information (ESI) for all site cleanup programs, starting January 1, 2005. Currently, all of the information on electronic submittals and GeoTracker contacts can be found on the Internet at the following link: http://www.waterboards.ca.gov/ust/electronic submittal/index.shtml.
 - To comply with the above referenced regulation, you are required to upload all technical reports, documents, and well data to GeoTracker by the due dates specified in the Regional Board letters and orders issued to you or for the Site. However, the Regional Board may request that you submit hard copies of selected documents and data in addition to electronic submittal of information to GeoTracker. For your convenience, the GeoTracker Global ID for this site is **T10000000940**.
- 4. The Regional Board, under the authority given by the CWC Section 13267, subdivision (b)(1), requires you to include a perjury statement in all reports submitted under the 13267 Order. The perjury statement shall be signed by a senior authorized representative (not by a consultant). The perjury statement shall be in the following format:
 - "I, [NAME], certify under penalty of law that this document and all attachments were prepared by me, or under my direction or supervision, in accordance with a system designed to assure that qualified personnel properly gathered and evaluated the information submitted. Based on my inquiry of the person or persons who manage the system, or those persons directly responsible for gathering the information, the information submitted is, to the best of my knowledge and belief, true, accurate, and complete. I am aware that there are significant penalties for submitting false information, including the possibility of fine and imprisonment for knowing violations."

SO ORDERED.

Samuel Unger, 夕.E.

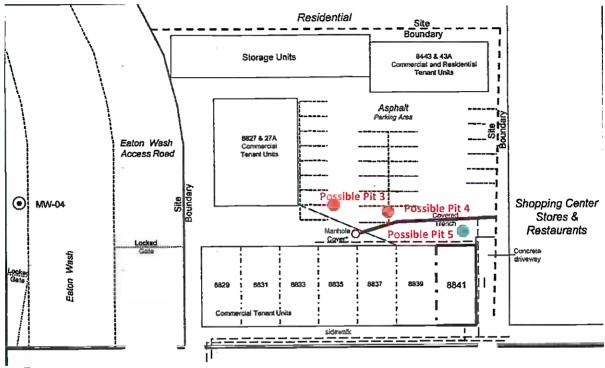
Executive Officer

9-24-2015

Date

CWC SECTION 13267 ORDER NO. R4-2015-0160 ATTACHMENT 1

Possible Additional Former Drywells at the Sweds Site



- Possible former drywells location confirmed by Regional Board
- Possible former drywell identified by Calac Investments



FIGURE 1 -- Possible former drywell location in southwest area of parking lot (Pit 3).



FIGURE 2 – Possible former drywell location in southern area of parking lot, with an unidentified cover underneath a parking block (Pit 4).





Los Angeles Regional Water Quality Control Board

September 24, 2015

Mr. Thomas Fann 107 West Naomi Avenue Arcadia, California 91007 CERTIFIED MAIL RETURN RECEIPT REQUESTED 7014 2870 0001 4537 5398

Mr. Peter Kam 230 South Garfield Avenue Monterey Park, California 91754 CERTIFIED MAIL
RETURN RECEIPT REQUESTED
7012 3460 0002 9486 1625

SUBJECT:

REQUIREMENT FOR TECHNICAL REPORT PURSUANT TO CALIFORNIA WATER CODE

SECTION 13267 ORDER NO. R4-2015-0160

SITE:

FORMER SWEDS CLEANERS, 8841 LAS TUNAS DRIVE, TEMPLE CITY, CALIFORNIA

(SCP FILE NO. 115.0563; SITE ID NO. 2040376)

Dear Messrs. Fann and Kam:

The California Regional Water Quality Control Board, Los Angeles Region (Regional Board) is the public agency with primary responsibility for the protection of ground and surface water quality for all beneficial uses within major portions of the Los Angeles and Ventura counties, including the above-referenced site (Site). The San Gabriel Valley Groundwater Basin has been identified by the United States Environmental Protection Agency (USEPA) to be impacted with volatile organic compounds (VOCs) to the extent that it has been listed as a Federal Superfund Site and placed on the National Priority List (NPL) under the Comprehensive Environmental Response Compensation and Liability Act (CERCLA).

Regional Board files indicate that the Site is located in the immediate area where an undefined tetrachloroethylene (PCE) groundwater plume is present. PCE is a chlorinated solvent historically used in the dry cleaning industry in the United States. The Former Sweds Dry Cleaner business operated as a dry cleaning facility from approximately 1950 to 1958.

The Regional Board has reviewed the recent Supplemental Site Investigation Soil and Soil Vapor report (Report) dated February 11, 2015, submitted by Accord Engineering on behalf of Mr. Thomas Fann. The Report indicates that elevated tetrachloroethylene (PCE) concentrations were detected in the soil and soil vapor between 5 to 180 feet below ground surface (bgs) beneath the Site that generally increase with depth. Groundwater beneath the Site is present at approximately 200 feet bgs.

Based on review of the recent data and Regional Board files, we have determined that further subsurface investigation is required to fully define the lateral and vertical extent of the PCE plume in the

CHARLES STRINGER, CHAIR | SAMUEL UNGER, EXECUTIVE OFFICER

vadose zone at the Site, particularly in areas of possible additional former drywells (pits) and areas of former sewer lines and sewer line junctions. Additionally, indoor air sampling is required to evaluate the PCE exposure concentrations for building occupants in the vicinity of the Site.

Enclosed is a Regional Board Order for technical report requirements pursuant to CWC Section 13267 Order No. R4-2015-0160 (Order). The Order requires you to conduct a subsurface soil investigation to determine the extent of PCE contamination in soil and soil vapor beneath the Site and whether or not the discharge has contributed to the PCE groundwater plume. As the responsible party, you are required to comply with the Order and prepare a Subsurface Soil, Soil Vapor, and Indoor Air Investigation Work Plan for the Site.

Should you have any questions related to this project, please contact Ms. Gloria Pak at (213) 576-6731 or gloria.pak@waterboards.ca.gov.

Sincerely,

Samuel Unger, P.E. Executive Officer

Enclosures: California Water Code Section 13267 Order No. R4-2015-0160

Attachment 1 – Possible Additional Former Drywells at the Sweds Site

cc: Ms. Frances McChesney, State Water Resources Control Board

Ms. Mariam Fawaz, USEPA Region IX

Mr. Jeff O'Keefe, Department of Toxic Substances Control

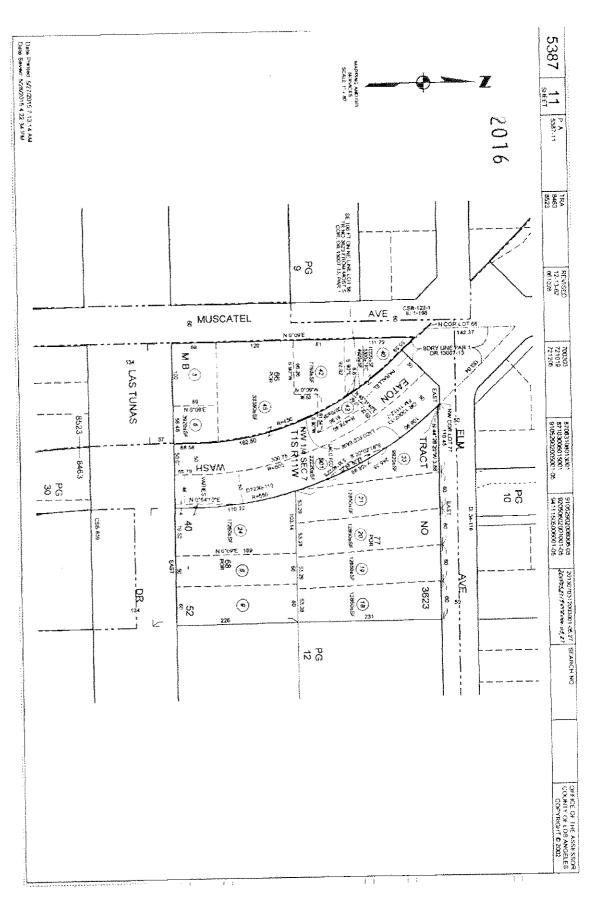
Mr. Kenneth R. Manning, San Gabriel Basin Water Quality Authority

Mr. Tony Zampiello, Main San Gabriel Basin Watermaster

Ms. Susan Lew, Calac Investments

Mr. Peter Niemiec, Esq.

Ms. Nancy Beresky, Waterstone Environmental Mr. Mark Shifflett, Waterstone Environmental



PLACE INTERNAL REVENUE STAMPS IN THIS SPACE

Joint Tenancy Grant Deed THIS FORM FURNISHED BY TITLE INBURANCE AND TRUST COMPANY

Affix I. R. S. 1 none

Form 926 5-- 3

required

FOR A VALUABLE CONSIDERATION, receipt of which in hereby acknowledged,

ULA C. PORTER, a widow

. do es bereby

GRANT to

PAUL C. WILLIAMS and JULIA R. WILLIAMS his wife

the real property in the state of California, described as:

, AS JOINT TENANTS, county of

Los Angeles

Lot 68 of Tract 3623, as per map recorded in Book 40 Page 52 of Maps, in the office of the County Recorder of said County. EXCEPT the east 110 feet thereof.

Dated: March O. 1920	***************************************
	ŧ
STATE OF CALIFORNIA COUNTY OF	1
COCALLOR	SS.
*	1
Los Angeles,	mlanero ⁵
·	
On March 8, 1950 before mo, the undersigned, a Notar	v Pablic in
and for said County and State, Persona	HA WESTER
Ula C. Porter	********
The state of the s	
A TOTAL TO	
to be the meaning private tracti	. <u>is</u>
known to me to be the person whose nam subscribed to the within instrument and ackr	mwledged that
SIP executed the same.	
WITNES my hand and official scal.	
•	

SPACE BELOW FOR RECORDER'S USE ONLY

Alla B Porter

RECORDED AT REQUEST OF

TITLE INSURANCE & TRUST CO. MAR 10 1950 AT 8 A.W.

IN OFFICIAL RECORDS County of Los Angeles, California

MAME B. BEATTY, County Records:

IN OFFICIAL RECORDS
County of Los Angel s, Culffrances
Eee \$
MAME B. BEATTY, County Recorder

Instrument No.....

Title Order No. 3185260

Escrow or Loan No.

Recorded at the request of:

WHEN RECORDED MAIL TO

Paul C. Villiams

1431 E. Las Tunas

Temple City, California



TITLE INSURANCE AND TRUST COMPANY

HOME OFFICE 433 South Spring Street, Los Angeles 13 U. S. A.



TITLE INSURANCE AND TRUST COMPANY

INYO-MONO COUNTIES
149 NORTH EDWARDS STREET, INDEPENDENCE

KERN COUNTY 1715 CHESTER AVENUE, BAKERSFIELD

RIVERSIDE COUNTY
3940 MAIN STREET, RIVERSIDE

SAN DIEGO COUNTY 1028 SECOND AVENUE, SAN DIEGO 12

SAN LUIS ÓBISPO COUNTY 177 HIGUERA STREET, SAN LUIS OBISPO

SANTA BARBARA COUNTY
920 STATE STREET, SANTA BABBARA

TULARE COUNTY
234 WEST MAIN STREET, VINSUE

VENTURA COUNTY 141 East main sibrat, ventura SPACE ABOVE THIS LINE FOR RECORDER & USE

Affidavit—Death of Joint Tenant

THIS FORM FURNISHED BY TITLE INSURANCE AND TRUST COMPANY

STATE	OF.	CALIFORNIA,				.ss.
Course	es#	LOS AMALLES			 	

JULIA A. williams ... of legal age, being first duly sworn, deposes and says:

That Faul Chandler Villiams ... the decedent mentioned in the attached certified copy of Critificate of Death, is the same person as Isuliams.

samed as one of the parties in that certain Grant Deed dated April 3, 1946 ... executed by H. P. Jarramann and Leton ... unrmahan, fushand and wife, to 1941 of Alliams and Julia ... Williams, husband and wife, as joint tenants, recorded as Instrument No. 1034 ... on May 31, 1946 ... in book 23176 ... page 404 ... of Official Records of Loa Angeles.

County, California, covering the following described property situated in the ... county of Los Angeles ... state of California:

All of Lot 68 Except the East 110 feet thereof in Fract Ko. 3623, as per map recorded in Book 40, Fage 52 of Maps, in the office of the Jounty Recorder of said Jounty.

That the value of all real and personal property owned by said decedent at date of death, including the full value of the property above described, did not then exceed the sum of \$ 75,000.00

Dated December 12th, 1952

Julia Williams

SPACE BELOW FOR MECOMDER'S USE ONLY

SUBSCRIBED AND SWORN TO before me

the 12th day of December, 1952....

2537

SECONDED AT REQUEST OF

DEC 19 1952 46 / 11 AM

COLORY OF LOS Angelos, Calefornia
FEE \$
MAME B. BEATTY, County Recorder

25 cm

	staft nrr m			E OF PEATE		inches 1904	Pt.,/Atikie		
ť	THE PARTY OF THE THE PARTY PARTY WANTED	to weaven t mawe		I , usi waxay	1	তে প্ৰথম কেন্দ্ৰিক। বিভাগ		•	
_	Paul	Chand	ler	Williams		August 2,	1952	1:	30 PM
	A COLOR OF WACE	115002000000000000000000000000000000000		A SAME OF SHITH	~	7 ACE	**************************************	* Se	(* /4 +0),#5
,	Male White	Marri	ed	October	2 190	2 119	1 1		
	The second secon	D. 41A	f no	Indiana	ĺ	United St			
í	Contractor	ik J	2 MAICEN NAME	AND BIRTHPLACE OF MOTH	1E# 1	I NAME OF PRESEN	jaucea Tispotski vi	** * 7	
į	(Uni. awn) William	s- Unknown	Nora S	nowden- Unknown	1	Julia Wil			
	(Und.own) William was deceased even in	US ARMED FO	SHCES!	TR. LINCORD MELLOWINER MICHIE	RLW T	ik iher Oktob kite!			
		or our cares				Julia Wi	-		
	Los Angeles	Pasa	en a	X Y	exp 'mmo, k	h hours			
	St. Luke Hospital or a	al		2632 Eas		ington Stre			* *.****
	California Lo	a - in mala a	s. City on tow	hriel	ayan camer	8342 ongo			B-1 1- 4-M-95.
	See Concessed Contract Contract of Contrac	Contraction of the Contraction o	C 605 C 60	194 PHYSICIAN MEMBER	an interest	Alle Marches of the	MOCH BILL THE S	AND BY AND	
	TA CON THE	4. 06.07008 51.0450 06587000		" AUDUST 2= I	952	waa wa aacamaa dii	bruary a	25 <u>-1</u> 95	? ?
	4- SANATERE		②中心和作家 >★ ▼·5 ま	190 A(X)FE 55		A > FWA FTM LAN DA. 5.	19:	DATE SA	CMS
	_	м.р.		Temple C	ity		Alien	ust h-	- 1972
	Prail W. Tully,		/cs. ← thát life r ·	IN CHEMATINE		Ji might trans creas		**	a chere managin
	rirlal Aggust	· 5- 1952	Forest	Lawn Cometery		Eri	nest W.	zitche	11_39
	Pierce Brothers	-Alhambra		EU BY LOCAL REGISTRAR		24 Survey Partie	S'A' "KAHA alan Pore	AProp	
	CHESTS CHARACTER CHEST		0						A DOSSO : WINE A Y
	I IANTECTOENT CAUSE	* 4	Cor	onary Thro-bos	18		46 1	กานระ	дречиск има у
	A TOTAL ATT							4	INTERVAL
	bruner delighe Gründen mine für ber ausgebe	e DUE TO IS					···		BETWEEN
	A LA A A CANADA CONT.	THE ROYAL OF					!	•	CNSET AND
	e notification of the second section of a	X - W - T - T - T	<u> </u>		•			 -	
N's	The same and compation (access frame							•	DEATH
NS.	27+ GATE OF GPERATION	27s MÁJOR FINDI	NGS OF OPERATIO	0h			2.8	AUTOPSY	
43									. WI
	John Christian W. Stewart Scholler ich Heimer iche	29s PLACE OF IN	CHY CONTROL	29 LOCATION COTON	525- 48-4 8	CONNETY		*****	
ı '	J90 FME WHILL DAY TERS WHE	TAL BURGASOF	. Set 1	29+ HOW DID INJURY OF	C (# 5				
Ē	CONTRACT BEAUTH DAY STAR WOOL	mark I	MARK MINIST	A ST POW ON WASHINGTON	. om.				_
_	<u> </u>	at works	AT BOTHE	+ 2		h	***************************************		·
	That the value of a value of the property all December 1	hove described	did not the	July	and La	at date of death 0.00 .00 Components	Lli		

SUESCRIBED AND SWORN TO before the Included becenter, 1952

DEG 19 1952 46 KM 11 AM



Grant Deed

AER I. R. S. 8 26.40

296 to 54

THIS FORM FURNISHED BY TITLE INSURANCE AND TRUST COMPANY

FOR A VALUABLE CONSIDERATION, receipt of which is hereby acknowledged, GRANVILLE C. BRIANT, a married man, who acquired title as GRANVILLE C. BRIANT, an urmarried man

hereby GRANT(S) to CLARICE BLOOM, a widow

the following described real property in the state of California, county of Los Angeles:

The East 60 feet of Lot 68 of Tract No. 3623 as per map recorded in book hD page 52 of Maps, in the office of the county recorder of said county.

SUBJECT TO:

1 - Second installment taxes for the fiscal year 1955-1956.

2 - Covenants, conditions, restrictions, reservations, rights, rights of way, and easements of record.

the fare me, the undersigned, a Notary Public in before me, the undersigned, a Notary Public in and for said County and State, personally appeared firmwritle C. British the answer to me to be the person whose name. 12 subscribed to the within inserment and school-ledged that he are WENESS my listed and official scal.	STATE OF COUNTY OF	
before me, the undrivingerd, a Natary Public in and for said County and State, personally appeared Grantvilla C. Briant this to me to be the person—whose name	Enllos)	
known to me to be the person—whose name. 128 subscribed to the within instrument and acknowledged that he executed the same. WENESS my limit and official scal.	before my the undersigned, a Natury Public in	
withershed to the within instrument and acknowledged that the executed the same WIINESS my liand and official seal.	Granville C. Briant	
WENTS my liand and official scal.	chawn to me to be the person—whose name	
(Seal) To Charles of the seal	ho executed the same	
t Seal?		
**** ** * * * * * * * * * * * * * * * *	ivali A De To	
WHEN RECORDED MAIL TO	the think in and for said County and S	É

Les Angeles, 39, California

Title Order No. 4471412

Mrs. Ulsrice Bloom 21672 Riverside Drive

Dated: January 27, 1956

Granisele	C Brunt
Granville C. Br	dant
randiamamentes em emembras profesiós como la colocidado de	WILLIAM TO THE

SPACE BELOW FOR RECORDER'S USE ONLY

DOCUMENT No. RECORDED AT REQUEST OF TITLE INSURANCE & INUSI CO.

MAR 26 1956 AT BALL

OFFICIAL RECORDS RAT E. LEE, RECORDER LOS ANGELES COUNTY, CALIF.

PLACE INTERNAL REVENUE STAMPS IN THIS SPACE

Grant Deed

Affar L. R. S. \$

206 TT 53

FOR A VALLABLE CONSIDERATION, receipt of which is hereby acknowledged.

JULIA A. BLACK, a married woman, who acquired title as Julia A. Williams, a widow,

hereby GRANT(S) to

JAMES ROBERT BLACK, and JULIA A. BLACK, husband and wife, each am undivided one-half (1/2) interest as their separate property, as

tenants in common, the following described real property in the state of California, county of Los Angeles:

"All of Lot 68, except the East 110 feet thereof,

in Tract No. 3623, as per map recorded in Book

40, page 52 of Maps, in the office of the County

Recorder of swid County."

Nove	sher	2.	1956	
**V * C	44 C 4	Ar. ¥	*	

T. Heart

STATE OF CALIFORNIA COUNTY OF

Los Angeles.

November 2, 1956 ton before me the understand a Notate Public in and the could owner and Neate personally appeared Julia A. Black,

SPACE BELOW FOR RECORDERS USE ONLY

TECOPORAL MEQUEET OF

New 15 3 24 AM "56

Title Order No.

Factor of Loan No.







REVENUE STAMPS IN THIS SPACE

37

Grant Deed

46x | R. S. 8 257

244 11 33

THIS FORM FURNISHED BY TITLE INSURANCE AND THUST COMPAN

FOR A LARLABLE CONSIDERATION, receipt of which is hereby accomindated,

BENJAMIE L. BINGHAM and MaDERE HASLAM BINGHAM, bushend and wife,

hereby GRANT(S) to JAMES ROBERT BLACK and JULIA A. BLACK, husband and wife, each an undivided one-half interest as their separate property as TENANTS IN COLMON

the following described real property in the state of California, county of Los Angeles

The East 110 feet of Lot 68 of Tract No. 3623, as par map recorded in Book 40 page 52 of Waps, in the office of the County Recorder of said County.

EXCEPT therefrom the Easterly 60 feet.

It is mutually agreed by and between James Robert Black and Julia &. Black, his wife, the grantees herein, that the above-described property shall become vested an undivided one-half interest in James Robert Black, as his separate property, and an undivided one-half interest in Julia &. Black, as her separate property, and this deed is so accepted by said grantees whose signatures are subscribed in confirmation thereof.

einer Box Black

STATE OF CALIFORNIA

COUNTY OF

53.

Los Angeles

individue.

**

On November 6, 1956
before me, the undersigned, a Notary Public is and for said
County and State, personally appeared

James Robert Black and

Julia 4, Black

known to me to be the person A whose name 5 179 subscribed to the nichin instrument and acknowledged that the same.

WITNESS my hand and official mail

(Scaly Notary Public in and for said towary and State

WHEN RECORDED MAIL TO

James Robert Black

8342 E. Longden

San Gabriel, California

Tale Order No. 44,67 333

X Benjamin B. Bungham

SPACE BELOW FOR RECOMDER & USE ONLY

MALE INSTITUTE OF THE PROPERTY OF THE PROPERTY

NOV 23 1956 TEAM

OFFICIAL RECORDS
RAY & LEE, R CORDER
LOS ANGELES COUNTY, CALIF

FEE \$2.80 2



REVENUE STAMPS IN THIS SPACE

THISTENESOR RECORDER'S USE -

Grant Deed

Affax I. R. S. 8. 20.-90

THER FORM FURNISHED BY TITLE INSURANCE AND TRUST COMPANY

FOR A VALUABLE CONSIDERATION, receipt of which is hereby acknowledged, BENJAMIN L. BINGHAM and Hadens HASLAM BINGHAM, husband and wife,

hereby GRANT(S) to JAMES ROBERT BLACK and JULIA A. BLACK, husband and wife, each an undivided one-half interest as their separate property as TENANTS IN COMMON

the following described real property in the state of California, county of

The East 110 feet of Lot 68 of Tract No. 3623, as per map recorded in Book 40 page 52 of Maps, in the office of the County Recorder of said County.

MICEPT therefrom the Easterly 60 feet.

It is mutually agreed by and between James Robert Black and Julia &. Black, his wife, the grantees herein, that the abovedescribed property shall become vested an undivided one-half interest in James Robert Black, as his separate property, and an undivided one-half interest in Julia A. Black, as her separate property, and this deed is so accepted by said grantees whose signatures are subscribed in confirmation thereof.

Dated: November 2, 1956

STATE OF CALIFORNIA COUNTY OF

Los ingeles ...

NOVEHBER 7, 1956 the before mee the undersigned, a Notary Public in and for said County and State, personally appeared Benjamin L. Bingham and

NaDens Haslam Bingham

known to me to be the person & whose name . 6. 626 subsectived to the within instrument and acknowledged that hey executed the same.

WITNESS my hand and official seal.

Kingry Public in and for gold County of S

WHEN RECORDED MAIL TO

James Robert Black

8342 R. Longden

San Gabriel, California

E tow or Lean No. 44,57 533

V. Benjami P. J. Bung

SPACE BELOW FOR RECORDER'S USE ONLY

LICEUMENT NO REL POET AT ST TEST OF TITLE INSUITABLE & INC. IT CO.

NOV 23 1956 TO A.M.

OFFICIAL RECORDS RAY E. LEE, RECORDER LOS ANGELES COUNTY, CALIF



THIS LINE FOR MECONDER & UM



STAMPS IN THIS SPACE

Grant Deed

Affix L.R. S. \$ 90.20.

RECORDED IN OFFICIAL RECORDS

OF LOS ANGELES COUNTY, CALE, FOR THE BYSURANCE & THUST CO.

HAY L LEE COUNTY RECORDER

12 12

394 4-57

FOR A VALUABLE CONSIDERATION, receipt of which is hereby acknowledged.

JAMES ROBERT BLACK and JULIA A. BLACK, husband and wife,

hereby CHANTISI to SAM MICASSIO and FRANCES MICASSIO, humband & wife, as JOINT TENANTS, an undivided one-half interest, and MIKE MONTELEONE and ANTOINETTE MONTELEONE, humband and wife, as JOINT TENANTS, an undivided one-half interest,

the following described real property in the state of California county of Los Angeles

Lot 68 of Tract No. 3623, as per map recorded in Book 40 page 52

of Maps, in the office of the Courty Recorder of said County.

EICEPT therefrom the Easterly 60 feet.

SUBJECT TC: General and special taxes for the fiscal year 1958-1959 Conditions, restrictions, reservations, rights of way and easements of record.

Bated RAT. LL. L. L	
STATE OF CALIFORNIA COUNTY OF SS.	G 12: 8/2
Los Angeles	Can de la confide
On Eay 29, 1958 before me, the undersigned, a Nutsey Public in and tours and tours and Nate, personally appeared	Julian di Bhart
Jumes Robert Black and	I A TO THE TOTAL TOTAL TO THE T
Julia A. Black	
	SPACE BELOW FOR RECORDER'S USE ON
known to an io in the person. I show a for S	SPACE SECURE FOR SECURIOR OF THE
this is every send the name.	
WITNESS my heard and othered well.	
Notice Public in and for said County and State.	***

WHEN RECORDED MAIL TO

1977284

Freeze of Loan No. 422-3700

2116 KcPherson Place

hos Angeles 32, Calif.

Sam Micassio

Title rder No



HE COUNTY OF LOS ANGELES



BOARD OF SUPERVISORS 501 HALL OF RECORDS LOS ANGELES 12. CALIFORNIA

GORDON T. REMYIG CLERK OF THE SCAMO

MEMBERS OF THE BURELLE FRANK G. BONELLE CHAMMAN KENNETH HAHR EBREST E. DRIBS BURTON W. CHACE WARRES M. SOAM

FEE \$ 5 20 5 J

TUESDAY, MAY 12, 1959

The Board of Supervisors of Los Angeles County Flood Control District mat in regular session. Present: Supervisors Frank G. Bonelli, Chairman presiding, Kenneth Hahn, Ernest E. Debs, Burton W. Chace and Warren M. Dorn; and Harold J. Ostly, Clerk, by Gordon T. Nesvig, Deputy Clerk.

136 IN RE FLOOD CONTROL: ORDER DECLARING PARCEL NO. 420, BATON WASH, TO BE EXCESS PROPERTY, APPROVING SALE, AND APPROVING AND AUTHORIZING EXECUTION AND DELIVERY OF QUITCLAIM DEED.

On motion of Supervisor Hahn, unanimously carried (Supervisor Debs being temporarily absent), this Board hereby declares Parcel No. 420, Eaton Wash, to be excess property; and it is ordered that sale of said parcel to Sam Nicassio and Prances Nicassio, husband and wife, as joint enants, and to Mike Monteleone and Antionette Monteleone, husband and wife, as joint tenants, for the sum of \$200.00, be and the same is hereby approved.

It is further ordered that the following described Quitclaim Deed be and the same is hereby approved, and that the Chairman of this Board be and he is hereby instructed to sign the same in behalf of the Los Angeles County F lood Control District, to wit:

Quitclaim Deed, dated May 12, 1959, wherein Los Angeles County Plcod Control District remises, releases and forever quitclaims to Sem Nicassio and Frances Nicassio, husband and wife, as joint tenants, as to an undivided 1/2 interest, and to Mike Monteleone and Anticnette Monteleone, husband and wife, as joint tenants, as to an undivided 1/2 interest, all its right, title and interest in and to the real property in the County of Los Angeles, State of California, described as follows:

That portion of that 100-foot wide strip of land in Section 7. T. I S., R. 11 W. S.B.M., designated "Not a part of this Tract," and adjoining the westerly line of Lot 68, Tract No. 3623, as shown on map recorded in Book 40, page 52, of Maps, in the office of the Recorder of the County of Los Angeles, lying easterly of a line parallel with and westerly 4 feet, measured at right angles, from that line having a bearing and length of "N. 0° 54' 10" E. 58.09 feet in the westerly boundary of said lot.

The area of the above described parcel of land is 261 square feet, more or less.

(Parcel No. 420, Exton Wash, also affecting Parcel 1)

EXCEPTING AND RESERVING to Los Angeles County Flood Control District, los successors and assigns, all oil, gas, hydrocarbons, and other minerals, together with the right to explore for and remove said oil, gas, hydrocarbons, and other minerals by wells, the derricks and equipment of which are to be set upon property other than the above described property, and further excepting and reserving to said District, its successors and assigns,

RECORDING RECURSTED BY AND MAIL TO
AURAUM SO DIVE

RECORDED IN
OFFICIAL RECORDS
LOS ANGFLES CONTACALIF.
PAYELES DECORDER

1959 JUN 19 NH 9:02

the right to drill through and under the above described land for the purpose of exploring for and/or removing and extracting oil, gas, hydrocarbons, and other minerals from property other than the above described, by slant drilling from property other than the above described property, provided, however, that no casing shall be located under the above described property at a depth of less than 400 feet from the surface of said property.

It is further ordered that delivery to Sam Nicassic and Frances Nicassic, and Mike Monteleone and Antionette Monteleone, c/o Anthony V. Randles, 649 South Olive Street, Los Angeles 14, California, be and the same is hereby authorized.

I hereby certify that the foregoing is a full, true and correct copy of an order which was adopted by the Board of Supervisors of Los Angeles County Flood Control District, on May 12, 1959, and entered in the minutes of said Board.

MAROLD J. OSTLY, County Clerk of the County of Los Angelez, State of California, and ex officio Clerk of the Board of Supervisors of Los Angeles County Flood Control District.

Deputy Clerk

EMION WASH Affects Parcel 1 CI 44 24-RW 10-1 First District

QUITCIAIM DEED

For a valuable consideration, receipt of which is hereby acknowledged, LOS ANGELES COUNTY FLOOD CONTROL DISTRICT, a body corporate and politic, does hereby remise, release and forever quitchain to SAM NICASSIO and FRANCES NICASSIO, husband and wife, as joint tenants, as to an undivided 1/2 interest and MIKE MONTELEONE and ANTIONETTE MONTELEONE, husband and wife, as joint tenants, as to an undivided 1/2 interest, all its right, title and interest in and to the real property in the County of Los Angeles, State of California, described as follows:

That portion of that 100-foot wide strip of land in Section 7, T. 1 S., R. 11 W., S.B.M., designated "Not a part of this Tract," and adjoining the westerly line of Lot 68, Tract No. 3623, as shown on map recorded in Book 40, page 52, of Maps, in the office of the Recorder of the County of Los Angeles, lying easterly of a line parallel with and westerly 4 feet, measured at right angles, from that line having a bearing and length of "N. 0° 54' 10" E. 58.09 feet" in the westerly boundary of said lot.

The area of the above described parcel of land is 261 square feet, more or less.

assigns, all oil, gas, hydrocarbons, and other minerals, together with the right to explore for and remove said oil, gas, hydrocarbons, and other minerals by wells, the derricks and equipment of which are to be set upon property other than the above described property, and further excepting and reserving to said Grantor, its successors and masigns, the right to drill through and under the above described land for the purpose of exploring for and/or removing and extracting oil, gas, hydrocarbons, and other minerals from property other than the above described, by slant drilling from property other than the above described property, provided, however, that no casing shall be located under the above

described property at a depth of less than 400 feet from the surface of said property.

WY 12 100

Dated

By Chairman, Board of Supervisors

ATTEST:

HAROID J. OSTLY, County Clerk and ex officio Clerk of the Board of Supervisors

Deputy

STATE OF CALIFORNIA COUNTY OF LOS ANGELES SS. HAROLD J. OSTLY, County Clerk of the County of Los Angeles, State of FRANK G. BONELL California, personally appeared to me to be the Chairman of the Board of Supervisors of the LOS ANGELES COUNTY FLOOD CONTROL DISTRICT, the District that executed the within instrument, and known to me to be the person who executed the same on behalf of said District and acknowledged to me that said District executed the same.

HAROLD J. OSTLY County Clerk of Los Angeles County California

Approved as to form

HAROLD W. KENNEDY, County Counsel

Approved as to description

LOS ANGELES COUNTY FLOOD CONTROL DISTRICT

Right of Way Engineering Division

Approved as to title

LOS ANGELES COUNTY FLOOD CONTROL

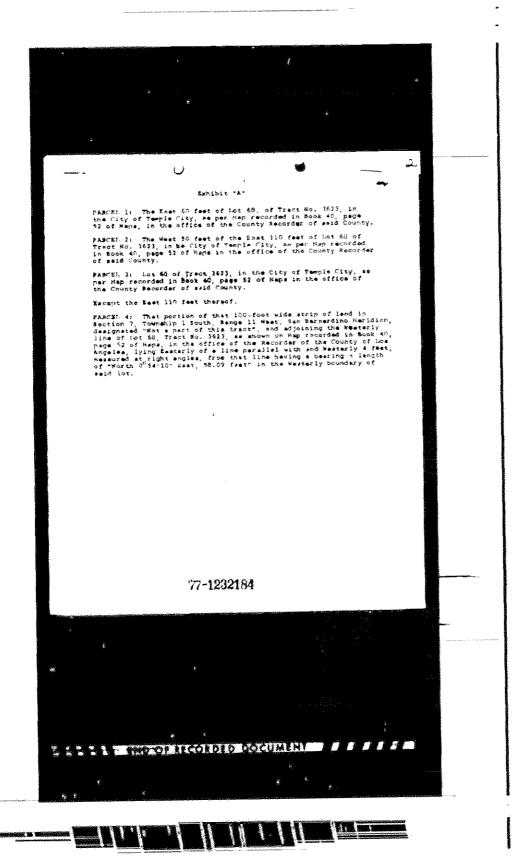
Right of Way Engineering Division

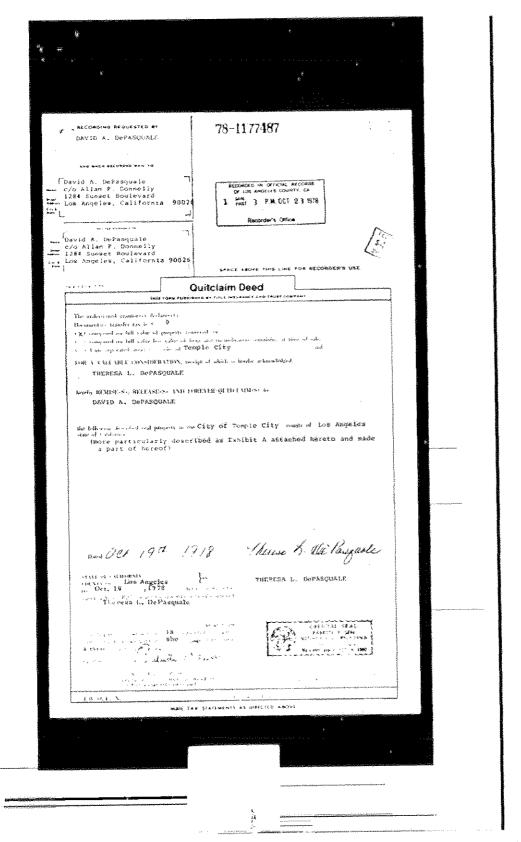
	• Land of the second of the se	A Million
		-
	AND WHEN RECORDED HAIL TO)
,	<u></u>	* :
ا نیسید	Br. and Brs. Fred J. Slinay	\$ 3 mm.
Japanya Address	3230 Henio Orive Glandale, California 91208	a constant
Circ &	SPACE ABOVE THIS LINE FOR RECORDER'S USE	
	ONE THE PROPERTY SECTION OF THE PORT RECORDER S USE	i and
Diagnia	SAME ASADDRESS SHOWN ABOVE	*
Spread Address		ėsti.
Clay &		1.
	AFFIX.F.	200
	Joint Tenancy Grant Deed LE STAMPS IN STAGE AROYE	
	THIS FORM FURNISHED BY TITLE INBURENCE AND TRUST COMPANY	
•	FOR A VALUABLE CONSIDERATION, receipt of which is hereby acknowledged,	
	CLARICE BLOOM, & WI dow.	
	many and wife	NOV 27 68
	bereby CRANT(S) to FRED J. SLINEY and MARGARET G. SLINEY, husband and wife,	=
	AS JOINT TENANTS. the real property in the city of Temple City	27
	County of Los Angeles, State of California, described as:	<u>ග</u>
	The east 60 feet of lot 68 of Tract No. 3623, in the city of Temple City, county of Les Angeles, state of Celifornia, as per map recorded in book 40 page 52 of Maps, in the office of the county recorder of	
•	in book 40 page 52 of Raps, in the birice of the county .	
•	SUBJECT TO: 1 - Second Installment real property taxes for the fiscal year 1968-1969, 2 - Covenants, conditions, restrictions, reservations, rights, rights of way and easements of record, if any,	
•	SUBJECT TO: 1 - Second installment real property taxes for the fiscal year 1968-1969. 2 - Covenants, conditions, restrictions, reservations, rights of way and	
•	SUBJECT TO: 1 - Second installment real property taxes for the fiscal year 1968-1969. 2 - Covenants, conditions, restrictions, reservations, rights of way and	The second secon
	SUBJECT TO: 1 - Second installment real property taxes for the fiscal year 1968-1969. 2 - Covenants, conditions, restrictions, reservations, rights of way and	
	SUBJECT TO: 1 - Second installment real property taxes for the fiscal year 1968-1969. 2 - Covenants, conditions, restrictions, reservations, rights of way and	The second secon
	SUBJECT TO: 1 - Second installment real property taxes for the fiscal year 1968-1969. 2 - Covenants, conditions, restrictions, reservations, rights of way and	The second secon
	SUBJECT TO: 1 - Second installment real property taxes for the fiscal year 1968-1969. 2 - Covenants, conditions, restrictions, reservations, rights of way and essements of record, if any. Date: October 39, 1968 Clause Calegorical	The contraction of the contracti
	SUBJECT TO: 1 - Second installment real property taxes for the fiscal year 1968-1969. 2 - Covenants, conditions, restrictions, reservations, rights of way and essements of record, if any. Dated: October 30, 1968 Clarice Bloom	The control of the co
	SUBJECT TO: 1 - Second installment real property taxes for the fiscal year 1968-1969. 2 - Covenants, conditions, restrictions, reservations, rights, rights of vay and eastermants of record, if any, Dated: October 30, 1968 Clarice Bloom STATE OF CALIFORNIA COUNTY OF	
	SUBJECT TO: 1 - Second installment real property taxes for the fiscal year 1968-1969. 2 - Covenants, conditions, restrictions, reservations, rights, rights of vay and easternants of record, if any, Dated: October 30, 1968 STATE OF CALIFORNIA COUNTY OF LOS Angeles On October 30, 1968 June 1, 1968 June 1, 1968 Little on for red State, personally appeared	The state of the s
	SUBJECT TO: 1 - Second installment real property taxes for the fiscal year 1968-1969. 2 - Covenants, conditions, restrictions, reservations, rights of way and essements of record, if any. Dated: October 30, 1968 Clarice Bloom STATE OF CALIFORNIA Angeles On October 30, 1968 Letter on the world:	The Property of the Property
	SUBJECT TO: 1 - Second installment real property taxes for the fiscal year 1968-1969. 2 - Covenants, conditions, restrictions, reservations, rights of way and easements of record, if any. Dated: October 30, 1968 STATE OF CALIFORNIA COUNTY OF Low Angeles On October 30, 1969 Jest Low Angeles Second County Of Low Angeles Second Co	The state of the s
	SUBJECT TO: 1 - Second installment real property taxes for the fiscal year 1968-1969. 2 - Covenants, conditions, restrictions, reservations, rights, rights of way and easements of record, if any. Dated: October 30, 1968 STATE OF CALIFORNIA Angeles SS. COUNTY OF 198 Angeles SS. CONTY OF 30, 1968 before on the undersigned, a Novery Public in and for heid State, personally appeared Clarics 8100m Landwort to the the person whose name. Is advented to the within instrument and weknowledged that she exercised the same. GEORGIA L MEEHAN GEORGIA L MEEHAN INSTRUMENT COUNTY OF THE PARK OF OF T	Service of the servic
	SUBJECT TO: 1 - Second installment real property taxes for the fiscal year 1968-1969. 2 - Covenants, conditions, restrictions, reservations, rights, rights of way and essemants of record, if any. Dated: October 30, 1968 STATE OF CALIFORNIA COUNTY OF Los Angeles On October 30, 1968 Defer on the underskipped a floory Public in and for heid State, parsenally appeared Clarica Bloom Lanut to the person because and the same state of the same control of the person because the same state of the person because th	By a second seco
	Signature Angel and Accounty. Signature Angel and Accounty. Signature Angel and Accounted to the value of the same. Name (Typed or Pointed) 1 - Second Installment real property taxes for the fiscal year 1968–1969. 1 - Second Installment real property taxes for the fiscal year 1968–1969. 1 - Second Installment real property taxes for the fiscal year 1968–1969. Clarice Bloom Clarice Bloom State of California and State personally appeared clarice Bloom Is almost to the within instrument and scanowindered table. Answer to the value. Name (Typed or Pointed) (This area for afficial ordered resistance or and afficial ordered resistance). Name (Typed or Pointed)	18
	SUBJECT TO: 1 - Second installment real property taxes for the fiscal year 1968-1969. 2 - Covenants, conditions, restrictions, reservations, rights, rights of way and easements of record, if any. Dated: October 30, 1968 STATE OF CALIFORNIA COUNTY OF Los Angeles SS. COUNTY OF Los Angeles Named a Notery Public in and for read State, personally appeared Clarice Bloom The Angeles	S. C.

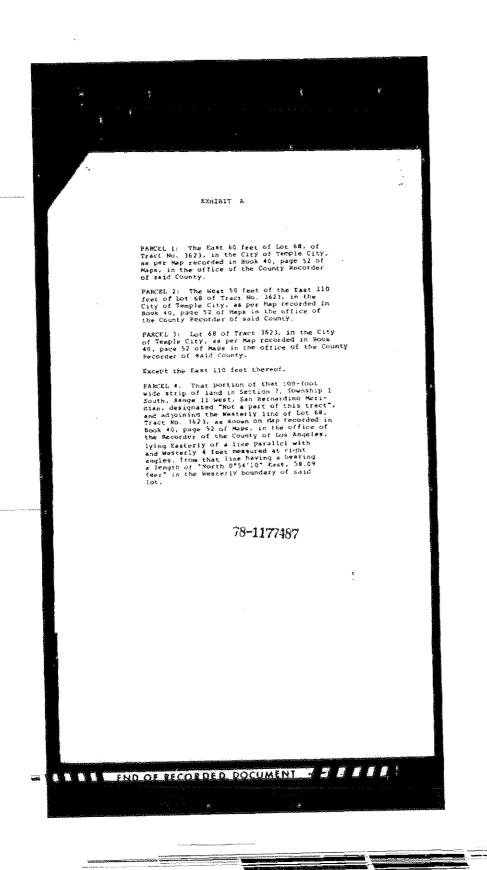
State 1114623 Factor Z-6018-5 RECORDING REQUESTED BY	137	
WHEN RECORDED, PLEASE WAIL TO	•	- vagainer : a
		=
See Sicassic et al. 1505 Perfeir Intates Drive Pasadens, California 91191	SPACE ABOVE THIS LINE FOR RECORDER'S USE	REC
at time :	Computed on full value loss liens and encumbrances rem of sale Dommerters report Tax \$15.40.	sisim
	(Signed - Perifor Agent) Pred J. Sliney (Pres Sand)	SE
	(Coy or "Camposerpos asset")	
	Grant Deed	
PRED J. SLINE: *pd H	ANCARET C. SLINKE, husband and wife	Non-ware and the server
wwwddong c(dography Q addd x) mpwngad alfiff debryng preh ・ *** (日本日本日本日本日本日本日本日本日本日本日本日本日本日本日本日本日本日本日本	and the second s	
GRANT & SAM SICASSIO and FEASCE	receipt of which is hereby acknowledged, do bereby IS NICASSIO, husband and wife as joint tenants as to an I HIRE HOMERICONE and ANTINETTE HOMERICONE, bushand and	
	Los Angeles Spec of Caldonia described as follows:	- 1
The East 60 feet of Lot 68 of Tr	ract No. 3621, in the City of Temple City, as per	;
Hap recorded in Book 40 Page 52 said county.	of Maps, in the office of the County Recorder of	
		7 2 4 - 2
Dated July 28, 1971 STATE OF CALIFORNIA	Fred J. S110ey	* * * * * * * * * * * * * * * * * * *
COCKYS OF LOS AMERICA	to, the water	
On Abel of the Public to and for said State, person of Fred J. Slicey and Surgaret C. S.	gg g g g g g g g g g g g g g g g g g g	**
agend, Notary Public to and for said State, person Pred J. Sliney and Sargarat. G. L.		1
agent, Chosey Public to and for said State, person Fred J. Sliney and Margaret. C	to the widels ored the water. CAROL A RIPTORION WHITE M. PRINCE C. CHAROLTON A WHITE M. PR	3
agenci, (Nossy Public to and for said State, present Pred J. Sliney, and Sargaret. G	to the within order to the water. CAROL A REFERENCE MALE MALE MALE MALE MALE MALE MALE MAL	5

A CONTRACTOR OF THE PROPERTY O	
	W
¥ 8	
	ham' Maji
77-1232184	
AND WHEN REQUESTED AND THE POST AND CHIEFE STREETH OF THE POST AND CHIEFE STREETH OF THE ANGESTS COUNTY, CA	
T. C. Atkins, se sl HOV 7 977 AT & A.W.	
Altembre, California Recoder (Hinte	
take the fee. Su. Parent No. This space has Barander's use	
Grant Deed	
THE CONDENSIONES OF A MANIFOLD INSTANCES TO A SECTION OF THE PROPERTY OF THE P	
Broughoused on talk while and prompting numericals for a consideration of consideration remainder at times of the consideration of the	made. Maril M.L.
SAN MICASSIO and PRANCES MICADSIO, humband and wife, and MINE MONTELECHE and ANTOINETTE HONTELECHE, humband and wife	
inceby CRANT(E) to I, CECIL ATKING and SHIRLEY A. ATKING, husban wife, charled E. Gissom, JR. and DORTHEYGISSOM, Kunterd And to and DISTURY DISTORM, Kunterd And to and DISTURY DE DESARGUATE.	e) #전기 도구 : 구 :
AS TENEMES IN COMMON	
the following invariant level property in the countries of Californias country of Los Angeles , estimated Californias	
(HORE PARTICULARLY DESCRIBED AS PER EXHIBIT "A" AFFACHED HARE AND HADE A PART HERROF!	
A. S	
David September 16, 1977 September 16, 1977	* National Contract of the State of the Stat
WHATE OF CALEMANA STREET AND THE STREET	
Toposis, the Residence and	1644
In the first purpose, the relative season that the substitute of the settle party is ROMAN in terminating and a few season together found that the settle party is ROMAN in terminating and a few season together found that the season to the s	
Forty & Remediated in Commission Language South 18.	
The Market Propulser Printed I	1)
STREAM PROBLE IN SHIP THE WANT CO-MINE MENT OF THE STREAM THE STREAM OF THE STREAM OF THE STREAM OF THE STREAM OF THE STREAM STREAM OF THE STR	
Set Name N	and the second s
2400 € O	
. *	ANA SERVICE 1
	and the second s

Order: Non-Order Search Doc: CALOSA: 1977 01232184







and the second s	
Mr. & Mrs. Clifford Douglas 1606 North Boylston Street Los Angeles, California 90012	RECORDED IN OFFICIAL RECORDS OF LOS ANGELES COUNTY, CA JUN 29 1979 AT 8 A.M. Recorder's Ciffice
Second tax statements to	
	E ABOVE THIS LINE FOR RECORDER'S USE Grant Deed ICOS VISLE INSURERS A.F.N.
The undersigned grap or (s) declare(s): Documentary transfer tax is \$ 150.00 (X) computed on full value of property conveyed, or () computed on full value less value of liens and encumbrance () Unincorporated stex: (X) City of Temple City. FOR A VALUABLE CONSIDERATION, receipt of which is formation of the constant of the consta	and wife, CHARLES E. GIBSON, JR. and A. DE PASQUALE, an unmarried man, N DOUGLAS, husband and wife, as communit interest; CLIFFORD DOUGLAS, Trustee uglas, A Professional Law Corporation, neterest, and CLIFFORD DOUGLAS, Trustee A Professional Law Corporation, as to
(MORE PARTICULARLY DESCRIBED AS PER EXHIBI PART HEREOF)	T "A" ATTACHED HERETO AND MADE A
	T. Geril Atkins T. Geril Atkins Shipley Atkins Charles E. Gibson, Ir. Darthey Md Gibson David A. Derasqual

*	STATE OF CALIFORNIA SS. COUNTY OF Los Angeles	79-	708954	, ,
The state of the s	On June 27, 1979 State, promptly appeared L. Section	Atkins A. De	ns molecoment a Netars and Shirley A. At Pasquale	Public to april for saud Rights
RAGINE STORES TO STORE	to be the priority, whose theme. & SES	, and an analysis of the second secon	that to the order instrum	1; 4; c; 1;
2. 2.4. ********************************	Signature Facty Come Patsy/S. Rowand	lons	And the second s	V. R. POWEAND LOCAL LIGHTS LOCAL COMMY LO
1719-44	Name (Typical or Print d)		(Thia	i took the afficial meterial sociti
**	sµa		and an area	TITLE INSURANCE
(te	dividual)	,	79- 708954	AND TRUST
	COUNTY OF LOS Ringeles	_ } s	,	T. solition Company
	on ILURE 22 1979	Cara manazari Mark	one has the substancement at	Notary Public in and for said
	State personally appeared Charles & Livary			
BIACLE HERE	to be the person. whose name S. G.R.	kaowa to	erd	
	to the within instrument and acknowledged texecuted the same. WITNESS my hand and official seal. Signature	Pinis		OFFICIAL SAL PEGET IS SIR! WITHER PRODUCT AND OFFICE A
	,		(This area for t	these temporary seats

.

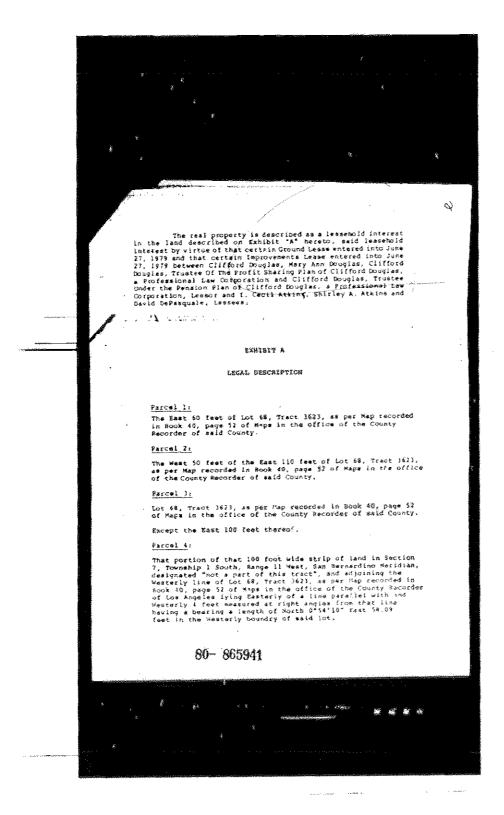
Parcel 1: The east 60 feet of Lot 68 of Tract No. 3623, in the City of Temple City, County of Los Angeles, State of California, as per map recorded in Book 40, Page 52 of Maps, in the office of the County Recorder of said County

Parcel 2: The west 50 feet of the east 110 feet of Lot 63, of Tract No. 3623, in the City of Temple City, County of Los Angeles, State of California, as per map recorded in Book 40, Page 52 of Maps, in the office of the County Recorder of said County

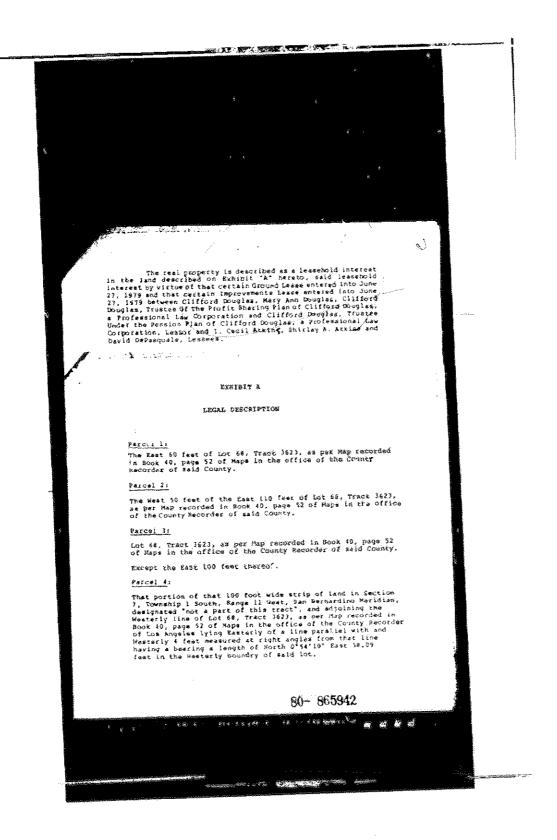
Parcel 3: Lot 68 of Tract No. 3623, in the City of Temple City, County of Los Angeles, State of California, as per map recorded in Book 40, Page 52 of Maps, in the office of the County Recorder of said County EXCEPT the east 130 feet thereof.

Parcel 4:
That portion of that 100-foot wide strip of land in Section 7,
Township 1 South, Range 11 Wast. San Bernardino Meridian,
designated "not a part of this Tract", and adjoining the westerly
line of Lot 68 of Tract No. 3623, as shown on Map recorded in
Book 40, Page 52 of Maps, in the office of the Recorder of the
County of Los Angeles, lying easterly of a line parallel with
and westerly 4 feet, measured at right andles from that line
having a bearing and length of North 0° 54 10 East, 58.09 feet
in the westerly boundary of said lot.

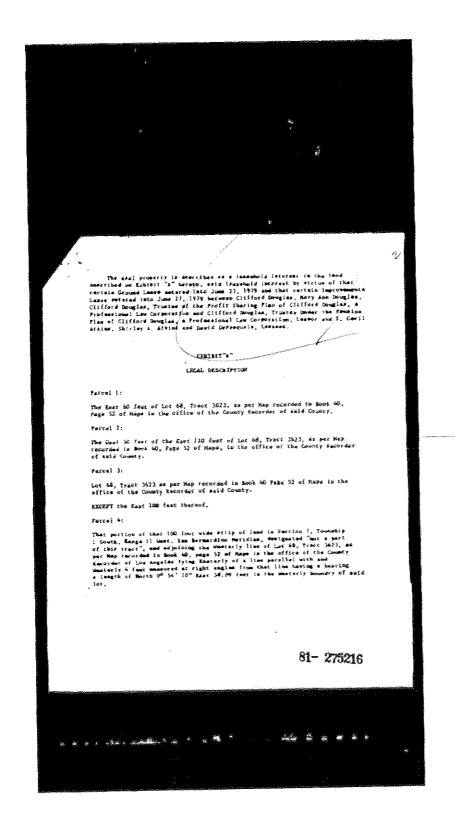
	*12.		
	,		
	RECOMOING REGULERTED BY		
	80-865941		
	7-12 ACRES SECTIONS WITH AD 12-27		
	The second of the state of the		
.==	Temple City West 1381 E. Lea Tunas # 9 San Gabriel, Celif. 91776 RECORDED # OFFICIAL RECORDS OF USE NIMILES COUNT, CA		
°7≟-t			
,	See Concentrate of Office		
	1381 S tax Tucks # 2		
-	San Gabriel, Calif. 91776		
•	24		
	SPACE AMOVE THIS LIME FOR RECORDER'S USE		
	Individual Grant Deed		
	Total Francisco		
	The underniqued granter(s) declarates. Decumentary transfer tas is 6. 16.58		
	() consequent on but value are property conveyed, or		
	() Unincorporated table: () City 41		
	FOR A VALUABLE CONSIDERATION, recips of which is hereby entrowindant. 1. Cecil Athlies and Shirley A. Athlies		
	booky GRANT(S) to Temple City West, A Colifornia Limited Partnership	£ #	
After 1, 1, 1, 1, 1, 1, 1, 1, 1, 1, 1, 1, 1,	the fellowing discremed real property in the City of themple City Councy of Los Angeles State of Oldsonia:	Ken erse and a second	
	den strached.	1 200 p. 1. 1. 1. 1. 1. 1. 1. 1. 1. 1. 1. 1. 1.	,
		7	
	\mathcal{D}	4 2	
	Dated August 29, 1980 There		
	STATE OF CALEFORNIA SHIRLEY A. FITTENS		
	September 2 1982 Indiana		*
	need : Noury Fusion a and in and State personally aspected In Cocii atkins and in and State personally aspected		
	ALKALIS.		
	to be the personal miner with all subscribed of the miner		44
	WITNESS my band and official seed.		
	Q 10 1.		
	Signister The best of the second seco		
	Teles Order No.		
	man tax statements as dispeted alove	ا	Analysis of the second section of the second
	A Commence of the Commence of		
	Magazing programmes		e, 434
	er 4Mk	spage on the state of the state	




A SERVICE AND A	
ė ·	
garage and the second s	And the second s
MENGADING MENUSETED BY	• •
, '	80-865942
compression and compression of the compression of t	
Temple City West	RECORDED IN OFFICIAL RECORDS
1361 E. Las Tones San Gabriel, Calif. 91776	Of rost wasters comme
2 9114 8	SEP 8 1980 AT 8 AM.
Anne Angel Statement To	Proceeder's Office
Temple City West 1381 E. Les Tunas	
San Gabriel, Calif. 91776	P. I
"L' LOUITE 8 J	<u>24</u>
"Angle	
مراجع المراجع ا المراجع المراجع	
Individual to the state of the	ual Grant Deed
	74
The undersigned granturies declarates: Decommentary transfer (as in \$1,5,50)	
(X) consputed on full value of property conveyed, or (X) consputed on full value less value of liens and right value less value of liens and right liens and right value less value of liens and right value.	
() Unicompressed area: (AT they or	which is hereby acknowledged David A. DePasquale
The state of the s	
Lundy THANT'S) to Manual in Plate (Ship)	, a California Limited Partnership
With Question in I doubt 6 of 11 Hour	
the fullanting described real property in the	
County of LOS Angeles	Sease of Cabilaraia:
See attached.	Steps of California:
	1 No. 11 14 14 15 15 15 15 15 15 15 15 15 15 15 15 15
The state of the s	
Common and the second s	
THE PART PROPERTY OF THE PARTY	Ameline
Accordance	
Dead September 7, 1988	that think
LIFERED and a community of the community	DAVID A. DEPASOUKLE
STATE OF CALEFORNIA COURT OF LOS ANGELES.	movement and the open statement of the control of t
on September 1, 1880 between	
Dayld A. Delasquala	get Ngarip (Primare Atlantic)
to the second se	OFFICIAL SEAL
to be the service shaw being him is passeritarily as improvement and extensive and extensive that the first constructions	PATSY S. BOWLAND WORKER - CHUFORNICK
Wife the same and and administration of	GOX MADGRES COCOMES My season, custom NOV 12. CMIZ
	7
min Fitzy & Abuland	Name and an indicate product orbit
System Part A Louis Comment	No. to be a sour person and
Tisk Order No.	and the second s
Tish Order No.	Europe or Loan No.
Tish Order No.	Europe or Loan No.
Tish Order No.	Europe or Loan No.
Tish Order No.	Europe or Loan No.

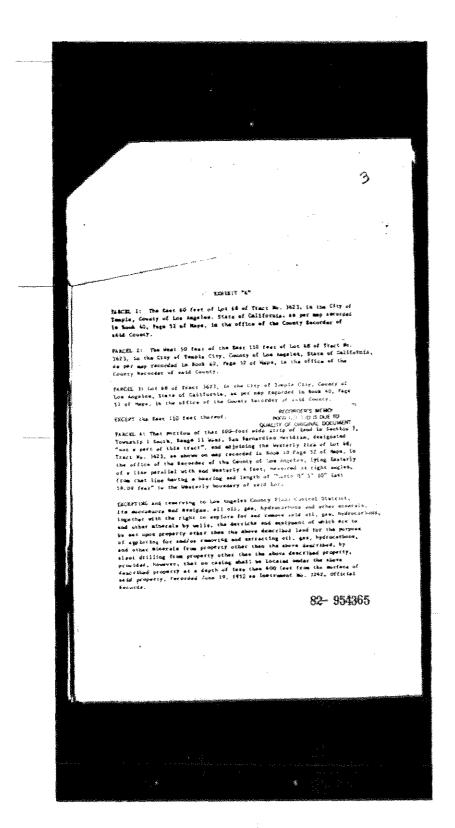


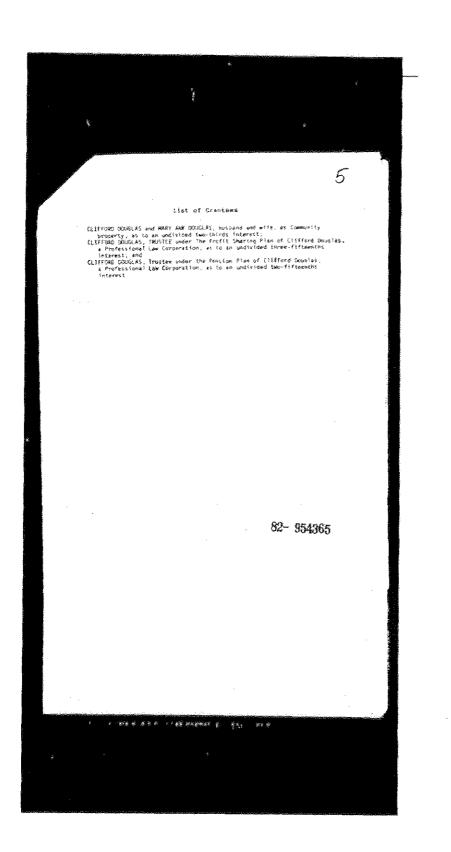
	##COMPANS REQUESTED #4	81- 275216
-	A-D Associates LTO. IV	RECCEICED IN CAPACIAN, MEDICINAS OF LON ANGLES COUNTY, OIL MAR 18 1981 AT B A.M. RECCEICES'S OFFICE FEL 5 5
		PACE VACE VACES LAW FINE LOS RECOMPERS FRE
	Barring in North and	ridual Grant Doed
	The underrageard grantestes deviace as Sharamerotaty transfer san & \$ 3.3.50	
	Framepoint on the field culture have a place of larger to large a larger of larger to large a larger of larger to larger to large a larger to larg	sold convenience to the control of t
	FOR A VALUABLE CONSIDERATION, MEG A California Limited Parthers	of which is benefit acknowledged, Temple City West.
	herros chantiss in And Associates	Limited IV
	the following directions that property in the County of Lon Arryelius	Scare of Californias
	See allached.	
¥ : √	(Speed March 1), 1981	Conference Partner
** 5	TATE OF CALIFORNIA 195.	81- 275216
- 1	when 1944 and day of Marich	profit to be a sound or medical as a superior of the second of the secon
1	To Compli actions be a be a second the webits increamed, and a torrelated to	Saverey day and for pulses your till y general condition for the graph systematically an entitled the constitution
1	Contract of Contract	OPPICIAL SEAL PASSE & POWER AS MODERATE OF THE SEAL OF
1 8		The same of the sa



	Accordance
· · · · · · · ·	RECORDING ANALYSIAN . 82- 954365
ľ	AMERICAN POLL COMMING
10	Callox - 61
,	CISTING COCANISTS
-	310 Edgesont Orive Red ande, CA 92323 BECOMMEN & DAYLOR MISCHES OF LOR MARKETS COVERY, CA
=_ =_	SEP 21 1802, AT # A.M.
-	Recorder's Office
<u></u> '	FEE 58 D
- L	EPACE ANOUE THIS LINE FOR RECORDER'S USE
-	Individuel Guitcleim Deed
ŕ	The understands granically declarated
	December by the other fact to \$
	1 1 December of some 1 to City of
	POR A VELUARIE CONSIDERATION moreous of which is sometic acknowledged. A-D ARROGUETES Littled IV
	briefin Memisees, Bro fasees, and poerver contucabilists in
	See list of greaters attached hereto
	the failuring described real property in the Temple City County of Lon Africa les Sale of Customas
	Please refer to Exhibite "A" and "B" atteched bereto
	acount is for tournation of lower recorded 637-79 716817 Then were 98 years 11 - Then
10 6	There were and the same of the
3	
1	
387-011-24	
'n	Detail September 16, 1982 A-B Associates Limited IV
9	by: A Roth Willow Georges! Parking
	COSTITY Of an arrange companion or consumer of the constraint of t
	De lagued, y Nester Public to red for skill State; processing expensedy
l	The state of the s
	be has that part commence or the commence and the commence of
	WTTMESS: No. impact under collectual const
	Anguarie serie annue ann
*	The County of the control of the county of t
	MAR TAX STATEMENTS AS DIRECTED ABOVE
	A production of the state of th







	301	•
Work,		
WHEN RECORDED MAIL THE DESCENSIVE SHOWN BELOW, HALL TAX S MANY THOMAS S. T. FANN 1754 Bodford	7XTEMENT® TO	BECORDED IN OFFICIAL RECORDS DECOR ANGELES COUNTY, CA DECO 11 1986 AT 8 A.M.
**** San Harino, Califo com		Recorder's Office EE \$9 L
\$ 0.00 m	. 12262-E	This space for Recorder's use
Order Banning Grand & Excess)		- Vierwin - Vier
THE UNDERSUMED GRANTO	Grant	
FOR A VALUAB	DOCUMENTARY TRANS 1 — sungeoporated at a sungeopor	the value of heat or encombrances remaining at time of tale, and FION, receipt of which is hereby acknowledged. Transand and wife, and CLIFFORD DOUGLAS, Trustee
oder the Profit Smaring LIPFORD DOUGLAS, Truste ew Corporation	Plan of Cliffor e under the Pens	of Douglas, a Professional Lew Corporation and ion Plan of Clifford Douglas, a Professional
ereby GRANT(S) to A-D ASSOCIATES [J]:	sited IV. s Calif	ornia pertaership
the following described rest;	coperty in the Ci	ty of Temple City
	EXHIBIT "A" COM	APRISED OF ONE (1) PAGE:
		Clifford Douglas
1936 before me and for said County and State, pe Charles Do MARY AND DO personally known to me for providency) to the light season Q.	of OCIODEC , a the undertigned, a Notary appeared WOLLAS A AND UCLAS ed to me on the basis of su	Public in Clifford Douglas, Truster under the Pension Plan of Clifford Douglas, a Professional Law Corporation secured and
STATE OF CALIFORNIA COUNTY OF MY DL On this 2/5/ day 1/9 db before me and for sand County and State, pe MARY ANN DO personally known to me for pro- evidency to be be person Q acknowledged that sarror Signature MICAem Name ITy	SS. OCIODEC . 18 store of OCIODEC . 18 store of the undergrand. e Northly recordly appeared buch AS AND UCLAS AND UCLAS . 18 store of the basis of t	Profit Sharing Plan of Clifford Douglas, a Professional Law Corporation Public in Clifford Douglas, Trustee under the Pension Plan of Clifford Douglas, a Professional Law Corporation instance; See pure



:T. NO: NN00627 1945 CA (9 - 84)	TICOR TITLE INSURANCE
STATE OF CALIFORNIA COUNTY OF SAN DIEGO On Cotober 31, 1986	before the undersigned, a Natary Public in and for
said State, personally appeared	DOMONDS
personally known to me proved to me on the lasse of satisfactory evidence the person whose name	o the
· Superior MCKE now Chair	(This sees for official notarial scal)
CAY, NO. NNOOS?? TO 1944 CA 19-84) Cladividual STATE OF CALLEORNEA COUNTY OF SOT DEGO On Atober 31, 1992 On State personally approved	STICOR TITLE INSUPANCE 86 1838512 Secure me, the undersigned, a Norsey Public in and by CUGLAS
STATE OF CALIFORNIA COUNTY OF Sora Die go on Atober 31 1986 said State, personally appeared personally known to personally whose name the persons whose name airbut instrument and acknowledged that A	86 1838512 Before me, the undersigned, a Norwey Public in and or SOUGLAS So one or So one or So to the Lesses N.C. LEPINOLOGON SOUTHWARD SOUTHWAR
STATE OF CALILORNIA COUNTY OF 2012 Die 30 On Atober 31 1970 said State, personally appeared personally appeared personally known to the person whose name subscript within instrument and acknowledged that Ju- cured the same.	86 1838512 Before me, the undersigned, a Norwey Public in and for OUGLAS O me or The testing of the control
STATE OF CALIFORNIA COUNTY OF SOLD DE GO said State, personally appeared personally appeared personally appeared personally howen to the person whose name subservite within instrument and acknowledged that Su	86 1838512 Before me, the undersigned, a Norwey Public in and for OUGLAS O me or The testing of the control
STATE OF CALHORNIA COUNTY OF 2012 Die 30 On Atober 31 1970 said State, personally appeared personally known to personally known to the person whose name subscription instrument and acknowledged that Junearies the same.	86 1838512 Before me, the undersigned, a Norwey Public in and for OUGLAS O me or The testing of the control
STATE OF CALLORNEA COUNTY OF SET DIEGO On ATOM 31 1976 said State, personally appeared pensonally howen to the persons whose name subscript within instrument and acknowledged that Su cured the same.	86 1838512 Before me, the undersigned, a Norwey Public in and for OUGLAS O me or The testing of the control
STATE OF CALIFORNIA COUNTY OF Ser Die G On State personally appeared personally known to personally known to the person whose name subscription instrument and acknowledged that Successful the same.	86 1838512 Before me, the undersigned, a Norwey Public in and for OUGLAS O me or The testing of the control

3

. PARCEL I:

THE EAST 60 FEET OF LOT 68, OF TRACT 3623, IN THE CITY OF TEMPLE CITY, COUNTY OF LOS ANGELES, STATE OF CALIFORNIA, AS PER MAP RECORDED IN 800K 40 PAGE 32 OF HAPS. IN THE OFFICE OF THE COUNTY RECORDER OF SAID COUNTY.

PARCEL 2

THE WEST 50 FEET OF THE EAST 110 FEET OF LOT 68. OF TRACT 3623, IN THE CITY OF TEMPLE CITY. COUNTY OF LOS ANGELES, STATE OF CALIFORNIA, AS PER MAP RECORDED IN POOK 40 PAGE 52 OF MAPS, IN THE OFFICE OF THE COUNTY RECORDER OF SAID COUNTY.

PARCEL 3:

LOT 68: OF TRACT 3623. IN THE CITY OF TEMPLE CITY: COUNTY OF LOS ANGELES. STATE OF CALIFORNIA. AS PER MAP RECORDED IN BOOK 40 PAGE 52 OF MAPS. IN THE OFFICE OF THE COUNTY RECORDER OF SAID COUNTY.

EXCEPT THEREFROM THE EAST 110 FEET THEREOF.

PARCEL 4:

THAT PORTION OF THAT 100 FOOT HIDE STRIP OF LAND IN SECTION 7, TOWNSHIP 1 BOUTH, RANGE 11 WEST, SAN BERNARDING MERIDIAN, DESIGNATED "NOT A PART OF THIS TRACT", AND ADJOINING THE WESTERLY LINE OF LOT 68, TRACT NO. 3623, AS SHOWN ON MAP RECORDED IN BOOK 40 PAGE 32 OF MAPS, IN THE OFFICE OF THE COUNTY RECORDER OF THE COUNTY OF LOS ANGELES, LYING EASTERLY OF A LINE PARALLEL WITH THE WESTERLY 4 FEET, MEASURED AT RIGHT ANGLES, FROM THAT LINE HAVING A BEARING AND LENGTH OF NORTH O DEGREES 3 MINUTES 10 SECONDS EAST 58.09 FEET IN THE WESTERLY BOUNDARY OF SAID LOT.

EXCEPT THEREFROM TO LOS ANDELES COUNTY FLOOD CONTROL DISTRICT, 179 SUCCESSORS AND ASSIGNS, ALL OIL, QAS, HYDROCARBONS AND OTHER MINERALS, TOGETHER WITH THE RIGHT TO EXPLORE FOR AND REMOVE BAID OIL, QAS, HYDROCARBONS AND OTHER MINERALS BY WELLS, THE DERRICKS AND EQUIPMENT OF WHICH ARE TO BE SET UPUN PROPERTY OTHER THAN THE ABOVE DESCRIBED LAND FOR THE PURPOSES OF EXPLORING FOR AND/OR REMOVING AND EXTRACTING OIL, QAS, HYDROCARBONS AND OTHER MINERALS FROM PROPERTY OTHER THAN THE ABOVE DESCRIBED. BY SLANT DRILLING FROM PROPERTY OTHER THAN THE ABOVE DESCRIBED PROPERTY, PROVIDED, HOWEVER, THAT NO CASING SHALL BE LOCATED UNDER THE ABOVE DESCRIBED PROPERTY AT A DEPTH OF LESS THAN 400 FEET FROM THE SURFACE OF SAID PROPERTY, RECORDED JUNE 19, 1932 AS INSTRUMENT NO. 3262 OFFICIAL RECORDS.

86 1838512

PAGE 2

END OF RECORDED DOCUMENT

\$ 103 CO35	86 1 8 الح		
D WHEN RECORDED MAIL THIS CEED AND REMWISE SHOWN SELDW, WAIL TAX STATEM	OHC444	RECORDED IN OFFICIAL RECORDS OF LOS ANGELES COUNTY, CA.	
FANN & KAH, ET AL	. ~	DEC 11 1986 AT 8 AM	₹.
1754 Bedford		Recorder's Office	
Cov. Monterey Park, Calif.	91108		FEE \$7 L
ile Geber Hau terreur fin Ji	3095-A	This space for Recorder's un	[2]
	Grant D	eed and	
D Pacel N D comp Wecom	(ENTARY TRANSFER TAX unincurposted first C C to 5307-031-000 ound on full value of propert outed on full value first val	1187-011-009 & \$387-011-021 g conveyed on we of liens on cocumbicances remaining as	time of rate, and
A-D ASSOCIATES LIMITED 1		receips of which is hereby acki imited. Partnership	nowizoken.
hereby CRANT(S) to TROMAS : tenants, as to an undivided husband and wife, as to an t	ons-half interes	I LUEN FAMM, husband and w t and PETER KAM AMD SHUNGI f interest	ife, so joint S. KAM,
the following described real propert county of Los Angolas PORTIONS OF LOT 68, Trac- NO Page 52 of Maps, Soro	, use of (t. No., 3623, es. per	Sulformie: r map recorded in Book	
			er die bestellt der
Dated December 26, 1986		A-D Assignates Limited o California limited Fa	ly rtnership
CAT NO. NEOGO TO 1846 CATE & 1846 (FRICHINGS) STATE OF CALIFORNIA COUNTY OF LOS Angel	, zs.	Consin Arm	us.
On December 29, 198:	Section	re ma, the andersigned, a Notary Pul NS	obe in and for
	encedition measurement as times of the proceeding	MATTER MAYERA	A STA
proved to me on the lasts of the stee person who executed the major of the parties are that executed the waken source to me that executed the waken source to me that such partenership executely have been proved to the such partenership executed to the such parties of the such parties o	cared the vasie	HOLLET FORM	S COMPI WALE H. 1998

Y

86-1838514

PARCEL 1.

THE EAST 60 FEET OF LOT 68. OF TRACT 3623, IN THE CITY OF TEMPLE CITY, COUNTY OF LOS ANGELES, STATE OF CALIFORNIA, AS PER MAP RECORDED IN BOOK 40 PAGE 52 OF MAPS, IN THE OFFICE OF THE COUNTY RECORDER OF SAID COUNTY.

PARCEL 2:

THE WEST SO FEET OF THE EAST 110 FEET OF LOT 68, OF TRACT 3623, IN THE CITY OF TEMPLE CITY, COUNTY OF LOS ANGELES, STATE OF CALIFORNIA, AC PER MAP RECORDED IN BOOK 40 PAGE 52 OF MAPS. IN THE OFFICE OF THE COUNTY RECORDER OF SAID COUNTY.

PARCEL 3:

LOT 68. OF TRACT 3623. IN THE CITY OF TEMPLE CITY, COUNTY OF LOS ANGELES, STATE OF CALIFORNIA. AS PER MAP RECORDED IN BOOK 40 PAGE 52 OF MAPS. IN THE OFFICE OF THE COUNTY RECORDER OF BAID COUNTY.

EXCEPT THEPEFROM THE EAST 110 FEET THEREOF

PARCEL 4:

THAT PERTION OF THAT 100 FOOT WIDE STRIP OF LAND IN SECTION 7. TOWNSHIP 1 SOUTH, RANGE 11 WEST, SAN BENNARDING MERIDIAN, DEGIGNATED "NOT A PART OF THIS TRACT", AND ADJOINING THE WESTERLY LINE OF LOT 68, TRACT NO. 3623, AS SHOWN ON MAP RECORDED IN BOOK 40 PAGE 52 OF MAPS, IN THE OFFICE OF THE COUNTY RECORDER OF THE COUNTY OF LOS ANGELES, LYING EASTERLY OF A LINE PARALLEL WITH THE WESTERLY A FEET, MEASURED AT RIGHT ANGLES, FROM THAT LINE HAVING A BEARING AND LENGTH OF NORTH O DEGREES 3 MINUTES 10 SECONDS EAST 38, OF FEET IN THE WESTERLY SOUNDARY OF SAID LOT.

EXCEPT THEREFROM TO LOS ANGELES COUNTY FLOOD CONTROL DISTRICT, ITS SUCCESSORS AND ASSIGNS, ALL DIL, QAS, HYDROCARSONS AND OTHER MINERALS, TOOFTHER WITH THE RIGHT TO EXPLORE FOR AND REMOVE SAID DIL, QAS, HYDROCARSONS AND OTHER MINERALS BY WELLS, THE DERRICKS AND EQUIPMENT OF HYDROCARSONS AND OTHER MINERALS BY WELLS, THE DERRICKS AND EQUIPMENT OF THE PURPOSES OF EXPLORING FOR AND/OR REMOVING AND EXTRACTING DIL, QAS, THE PURPOSES OF EXPLORING FOR AND/OR REMOVING AND EXTRACTING DIL, QAS, HYDROCARSONS AND OTHER MINERALS FROM PROPERTY OTHER THAN THE ABOVE DESCRIBED DESCRIBED. BY SLANT DRILLING FROM PROPERTY OTHER THAN THE ABOVE DESCRIBED PROPERTY, PROVIDED, HOWEVER, THAT NO CASING SHALL SE LOCATED UNDER THE ABOVE DESCRIBED PROPERTY AT A DEPTH OF LESS THAN 400 FEET FROM THE SURFACE ABOVE DESCRIBED PROPERTY AT A DEPTH OF LESS THAN 400 FEET FROM THE SURFACE RECORDS.

END OF RECORDED DOCUMENT

a sales	
Ciccomob	(Aur)
Who mien recorded myse 10	PECCADED IN OFFICIAL RECORDS OF LOS ANGELES COUNTY, GA
Monas S. T. Pann 1754 Bedford	JAN 7 1987 AT 8 A M
Montercy Park, California 9210	Nes moes & Office
the second secon	
MAIL TAX STATEMENTS TO	FEL S7 V
Sans as above.	I man American
•	SURVIN THE CHENT FEE 310, CODE 99
والمعاور والمعارفة والمعارضة والإنجاز والمدار والمدارة والمدارة والمعارفة والمعارفة والمساورة والمساورة والمعارفة وا	SPACE ABOVE THIS LINE FOR RECORDER'S USE
SAT NO NAOBOR? IN	rdividual Grant Deed
The indersigned grantor(s) declarely Documentary transfer tax is \$ 80 () computed on full value of pr () computed on full value less () Unincorporated area ()	O STAND DOE or title is held, R & T. 11911. property conveyed, or title is held, R & T. 11911. realise of liens and encumbrances remaining at time of sale.
FOR A VALUABLE CONSIDERAL TECHAS S. T. FANN and HEI I	ETION, receipt of which is hereby acknowledged. LUEN FARM, husband and wife, and PETER KAH and SHUHRI
S. KAH, husband and wife	come cross bushand and wife, as foint
BCLECANE, CASENDIA E COST CO. BURGARINE IN.	more water and CEBERT R. KAM. Bushand and
tenants, as to an undivided	to an undivided 45% interest try in the City of Temple City
tonants, as to an undivided wife, as joint tonants, as the following described real proper County of Los Angel	to an undivided 45% interest riv in the City of Temple City Les , State of California:
tenants, as to an undivided wife, as joint tenants, as the following described real proper County of Los Angel (MORE PARTICULARIA DESCRIB	to An undivided 45% interest rty in the City of Temple City
tonants, as to an undivided wife, as joint tonants, as the following described real proper County of Los Angel	to an undivided 45% interest riv in the City of Temple City Les , State of California:
tenants, as to an undivided wife, as joint tenants, as the following described real proper County of Los Angel (MORE PARTICULARIA DESCRIB	to an undivided 45% interest riv in the City of Temple City Les , State of California:
tenants, as to an undivided wife, as joint tenants, as the following described real proper County of Los Angel (MORE PARTICULARIA DESCRIB	to an undivided 45% interest riv in the City of Temple City Les , State of California:
tenants, as to an undivided wife, as joint tenants, as the following described real proper County of Los Angel (MORE PARTICULARIA DESCRIB	to an undivided 45% interest riv in the City of Temple City Les , State of California:
tenants, as to an undivided wife, as joint tenants, as the following described real proper County of Los Angel (MORE PARTICULARIA DESCRIB	to an undivided 45% interest riv in the City of Temple City Les , State of California:
tenants, as to an undivided wife, as joint tenants, as the following described real proper County of Los Angel (MORE PARTICULARIA DESCRIB	to an undivided 45% interest riv in the City of Temple City Les , State of California:
tonants, as to an undivided wife, as joint tenants, as the following described real proper County of Los Angel (MORE PARTICULARLY DESCRIB HERMOF)	to an undivided 45% interest riv in the City of Temple City Les , State of California:
tenants, as to an undivided wife, as joint tenants, as the following described real proper County of Los Angel (MORE PARTICULARIA DESCRIB	to an undivided 45% interest riv in the City of Temple City Les , State of California:
tonants, as to an undivided wife, as joint tenants, as the following described real proper County of Los Angel (MORE PARTICULARLY DESCRIB HERMOF) Diated: January 2, 1987 STATE OF CALLFORNES	to an undivided 45% interest riv in the City of Temple City Les , State of California:
tonants, as to an undivided vife, as joint tonants, as the following described real proper County of Los Angel (MORE PARTICULARLY DESCRIBER PERPOR) Dated: January 2, 198? STATE OF CALLEORNIA (COUNTY O) Los Angeles On January 3, 1987	Thomas S. T. Frum Thomas S. T. Frum Before Peter Kam
tonants, as to an undivided vite, as the following described real proper County of Los Angel (MORE PARTICULARLY DESCRIBERRYOF) Distroic January 2, 1987 STATE DE CALH-ORNEA COUPLY OF Los Angeles On January 3, 1987 me, the undersigned, a Norary Fublication of the undersigned of Transact S.	Thomas S. T., Foun Thomas S. T., Foun Wellie in sulfer sulfur State Before before T., Fann, Hai Luen The Peter Ram Determinents The Peter Ram Determinents The Peter Ram Determinents The Peter Ram Determinents Dete
tonants, as to an undivided vife, as joint tonants, as the following described real proper County of Los Angel (MORE PARTICULARLY DESCRIB-HERPOF) Diatro: January 2, 1987 STATE OF CALLEORNEA (COUNTY O) On January 3, 1987 me, the undersigned, a Notary Fubine the undersigned, a Notary Fubine county papersonally appeared Thomas 5, Farme, Pater Kam and Shume presently known to me or proced	Thomas S. T. Fram Thomas S. T. Fram Well Liven Frant Bill in stat for stat State. T. Farro, Hai Liven To an undivided 45% interest Shumol S. Kam Shumol S. Kam Shumol S. Kam
tonants, as to an undivided vife, as he following described real proper County of Los Angel (MORE PARTICULARLY DESCRIBER PREPORT) STATE OF CALLEORNIA (COUNTY O) On Los Angeles On Los Angeles On Los Angeles Personally appeared Thomas Sylvania and Stume presently appeared to the widen instruments of the personally appeared in the within instruments of the personally appeared to the personal appeared to the personal appeared to the pe	Thomas S. T. Foun Thomas S. T. Foun Thomas S. T. Foun Solic in said for said State. T. Fann, Hall Luon It are on the basis of sac g where names are ment and acknowledged Thomas S. Kam Shumot S. Kam Shumot S. Kam Shumot S. Kam Shumot S. Kam
tonants, as to an undivided vite, as the following described real proper County of Los Angel (MORE PARTICULARLY DESCRIBERRYOF) District: January 2, 198? STATE DE CALL-ORNEA COUNTY OF Los Angeles On January 3, 1987 me, the undersigned, a Norsey Fublication of the County of Thomas S. Ferris, Pater Kan and Shume personally appeared to the the person above that in the within inframe personally known to me or proceed infactory evidence to be the person above that in the within inframe personally known to me or proceed infactory evidence to the the person above that in the within inframe personally a proceed in the within inframe personally and the within inframe personal pers	Thomas S. T., Fain BED PER EXHIBIT HAM ATTACHED HERETO AND HADE A PART Thomas S. T., Fain Lee Liver Faint Store of California: Thomas S. T., Fain Thomas S. T., Fain Lee Learn For Lee Faint Shiring Saic T. Fain, Hai Luon For S. Kam To use on the basis of saic Makes named afferment and schnowledged Shiring I said State The said of the said State The said State Shiring S. Kam To use on the basis of said Makes named afferment and schnowledged Shiring I said State Orious the basis of said Makes named afferment and schnowledged Shiring I said State Orious the basis of said Makes named afferment and schnowledged Shiring I said State Orious the basis of said Makes named afferment and schnowledged
tonants, as to an undivided vife, as he following described real proper County of Los Angel (MORE PARTICULARLY DESCRIBER PREPORT) STATE OF CALLEORNIA (COUNTY O) On Los Angeles On Los Angeles On Los Angeles Personally appeared Thomas Sylvania and Stume presently appeared to the widen instruments of the personally appeared in the within instruments of the personally appeared to the personal appeared to the personal appeared to the pe	Thomas S. T. Feun Thomas S. T. Feun Les Before blie in said for said State T. Farry, Hoi Luon bell S. Kam Shumol S. Kam
tinants, as to an undivided vite, as the following described real proper County of Los Angel (MORE PARTICULARLY DESCRIB- HERPOF) STATE OF CALLE-ORNER COUNTY OF Los Angeles On January 3, 1987 me the undersigned, a Norsey Publication of the United Studies of the William of the William Struck Struck County evidence to be the person is subscribed to the within instruminant they executed the same. Wilnessing known to me or proceed subscribed to the within instruminant they executed the same. Wilnessing known to me or proceed subscribed to the within instruminant they executed the same.	Thomas S. T., Fain BED PER EXHIBIT HAM ATTACHED HERETO AND HADE A PART Thomas S. T., Fain Lee Liver Faint Store of California: Thomas S. T., Fain Thomas S. T., Fain Lee Learn For Lee Faint Shiring Saic T. Fain, Hai Luon For S. Kam To use on the basis of saic Makes named afferment and schnowledged Shiring I said State The said of the said State The said State Shiring S. Kam To use on the basis of said Makes named afferment and schnowledged Shiring I said State Orious the basis of said Makes named afferment and schnowledged Shiring I said State Orious the basis of said Makes named afferment and schnowledged Shiring I said State Orious the basis of said Makes named afferment and schnowledged

EXPITEIT HAR

PARCEL 1:

PARCEL 2:

THE WEST SO FEET OF THE EAST 110 FRET OF LOT 68, OF TRACT 3623, IR THE CITY OF TEMPLE CITY, COUNTY OF LOG ANGELES, STATE OF CALIFORNIA, AS PER MAP RECORDED IN SOOK 40 PAGE 32 OF HAPS, IN THE OFFICE OF THE COUNTY RECORDER OF SAID COUNTY.

PARCEL 3

LOT 68, OF TRACT 3623, IN THE CITY OF TEMPLE CITY, COUNTY OF LOS ANGELES, STATE OF CALIFORNIA, AS PER HAP RECORDED IN BOOK 40 PAGE 52 OF HAPS, IN THE OFFICE OF THE COUNTY RECORDER OF BAID COUNTY.

EXCEPT THEREFROM THE CAST ITO FEET THEREOF.

PARCEL 4

THAT PORTION OF THAT 100 FOOT WIDE STRIP OF LAND IN SECTION 7. TOWNSHIP 1 BOUTH, RANGE 11 WEST. SAN BERNARDING MERIDIAN, DESIGNATED "NOT A PART OF THIS TRACT", AND ADJUINING THE WESTERLY LINE OF LOT 68. TRACT NO. 3623, AS SHOWN ON MAP RECORDED IN BOOK 40 PAGE 52 OF MAPS. IN THE OFFICE OF THE COUNTY RECORDER OF THE COUNTY OF LOS ANGELES, LYING EASTERLY OF A LINE PARALLEL WITH THE RESTERLY A FEET, MEASURED AT RIGHT ANGLES, FROM THAT LINE HAVING A BEARING AND LENGTH OF NORTH O DEGREES 5 HINUTES 10 SECONDS EAST 58 OF FEET IN THE WESTERLY BOUNDARY OF SAID LOT.

EXCEPT THEREFROM TO LOS ANGELES COUNTY FLOOD CONTROL DISTRICT. ITS SUCCESSORS AND ASSIGNS, ALL DIE, GAS, HYDROCARSONS AND OTHER MINERALS, TOGETHER WITH THE RIGHT TO EXPLORE FOR AND REMOVE SAID OIL, GAS, HYDROCARSONS AND OTHER MINERALS BY WELLS, THE DERRICKS AND EQUIPMENT OF WHICH ARE TO BE SET UPON PROPERTY OTHER THAN THE ABOVE DESCRIBED LAND FOR THE PURPOSES OF EXPLORING FOR AND/OR REMOVING AND EXTRACTING DIE, GAS, HYDROCARSONS AND OTHER MINERALS FROM PROPERTY OTHER THAN THE ABOVE DESCRIBED PROPERTY, PROVIDED, HOWEVER, THAT NO CASING SHALL SE LOCATED UNDER THE ABOVE DESCRIBED PROPERTY, AND THE SURFACE OF SAID PROPERTY, RECORDED JUNE 19, 1952 AS INSTRUMENT NO. 3262 OFFICIAL.

R7 17975

- CHARLES HOTO FERECORDE DE DOCUMENTA DE LA CARRESTA DEL CARRESTA DE LA CARRESTA DE LA CARRESTA DEL CARRESTA DE LA CARRESTA DEL CARRESTA DE LA CARRESTA DE LA CARRESTA DE LA CARRESTA DE LA CARRESTA DEL CARRESTA DE LA CARRESTA DEL CARRESTA DE LA CARRESTA DEL CARRESTA DE LA CARR

APN 5387-11-9 6 5387-11-8 6 5387-11-24 ESCROW NO. 15149-3T WHEN RECONDED MAR TO

THOMAS FANN

1754 BEDFORD ROAD

SAN MARINO, CA 91108

ţ....

90-5566 19

RECORDED IN OFFICIAL RECORDS RECORDER'S OFFICE LOS ANGELES COUNTY CALIFORNIA

31 MIN. 4 P.M. MAR 21 1990

- SPACE ABONE THIS LINE FOR RECORDERS USE -

Grant Deed FEE \$7 2 7 2 1 \$) companied on this value of property conveyed, or) computed on full value less value of liens and encumbrances remaining at time of sale X) Unacceptorated area (X) Cay of __Tomple_City-5 RODRY IN WIND FOR A VALUABLE CONSIDERATION, receipt of which is hereby acknowledged. PETER KAM AND SHUME! S. KAM, HUSBAND AND WIFE AS TO THEIR 0 UNDIVIDED 45% INTEREST TRANSPONDER, INC., A CALIFORNIA CORPORATION 14. hereby GRANT(S) to 5387 County, State of California, described Los Angeles that property in PER EXHIBIT "A" ATTACHED HERETO AND MADE A PART HEREOF... Property address commonly known as 8833 LAS TURAS DRIVE, TEMPLE CITY, Z. Mail but suppressed in _______ series as above Da January 31, 1990 PETER KAM STATE OF CALIFORNIA COUNTY OF LOS ANGELES SS. COUNTY OF LOS ANGELES SS. COUNTY OF LOS ANGELES be under signed. On January 31, 1990 before one, the under signed. SHUNET S. KAM a Vinus Public in and for said State personally appeared. PETER KAN AND SHUMET S. KAN personally known to me con proceed in me on the basis of additionary or spendy to the persons. So where name ATE subsectived to the watton marroment and acknowledged that they executed the care. Wasce my hand and official scal EPPKEAL TEAL SERVIT WAND Klerky 21 Signature ... SIDNEY WARG Name (Typed or Printed)

MAIL TAX STATEMENTS AS DIRECTED ABOVE

THE EAST 60 FEET OF LOT 68 OF TRACT NO. 3623, IN THE CITY OF TEMPLE CITY, IN THE COUNTY OF LOS ANGELES, STATE OF CALIFORNIA, AS PER MAP RECORDED IN BOOK 40 PAGE(S) 52 OF MAPS, IN THE OFFICE, OF THE COUNTY RECORDER OF SAID COUNTY.

THE WEST 50 FEET OF THE EAST 110 FEET OF LOT 68 OF TRACT NO. 3523, IN THE CITY OF TEMPLE CITY, IN THE COUNTY OF LOS ANGELES, STATE OF CALIFORNIA, AS PER MAP RECORDED IN BOOK 40 PAGE(S) 52 OF MAPS, IN THE OFFICE OF THE COUNTY RECORDER OF SAID COUNTY.

,

LOT 68 OF TRACT NO. 3623, IN THE CITY OF TEMPLE CITY, IN THE COUNTY OF LOS ANGELES, STATE OF CALIFORNIA, AS PER MAP RECORDED IN BOOK 40 PAGE(S) 52 OF MAPS, IN THE OFFICE OF THE COUNTY RECORDER OF SAID COUNTY.

EXCEPT THEREFROM THE EAST 110 FEET THEREOF.

PARCEL 4:

THAT PORTION OF THAT 100 FOOT WIDE STRIP OF LAND IN SECTION 7, TOWNSHIP 1 SOUTH, RANGE 11 WEST, SAN BERNARDINO MERIDIAN, DESIGNATED "NOT A PART OF THIS TRACT" AND ADJOINING THE WESTERLY LINE OF LOT 68 OF TRACT NO. 3623, AS SHOWN ON MAP RECORDED IN LINE OF LOT 68 OF MAPS, IN THE OFFICE OF THE COUNTY RECORDER OF BOOK 40 PAGE 52 OF MAPS, IN THE OFFICE OF THE COUNTY OF A LINE PARALLET. THE COUNTY OF LOS ANGELES, LYING EASTERLY OF A LINE PARALLEL WITH THE WESTERLY 4 FEET MEASURED AT RIGHT ANGLES, FROM THAT LINE HAVING A BREAKING AND LENGTH OF NORTH 0 5 10" EAST 58.09 FEET IN THE WESTERLY BOUNDARY OF SAID LOT.

EXCEPT THEREFROM TO LOS ANGELES COUNTY FLOOD CONTROL DISTRICT. EXCEPT THEREFROM TO LOS ANGELES COUNTY FLOOD CONTROL DISTRICT,
ITS SUCCESSORS AND ASSIGNS, ALL OIL, GAS, HYDROCARBONS AND OTHER
MINERALS, TOGETHER HITH THE RIGHT TO EXPLORE FOR AND REMOVE SAID
OIL, GAS, HYDROCARBONS AND OTHER HINERALS BY WELLS, THE DERRICKS
AND EQUIPHENT OF WHICH ARE TO BE SET UPON PROPERTY OTHER THAN,
THE ABOVE DESCRIBED LAND FOR THE PURPOSES OF EXPLORING FOR
AND/OR REMOVING AND EXTRACTING BY GAS BYDROCARBONE AND STUGO THE ABOVE DESCRIBED LAND FOR THE PORPOSES OF EXPLOHENCE OF AND OTHER AND/OR REMOVING AND EXTRACTING OIL, GAS, HYDROCARBONS AND OTHER AND/OR REMOVING AND EXTRACTING OIL, GAS, HYDROCARBONS AND OTHER AND/OR DESCRIBED, BY SLANT MINERALS FROM PROPERTY DIMER THAN THE ABOVE DESCRIBED PROPERTY, DRILLING FROM PROPERTY DIMER THAN THE ABOVE DESCRIBED PROPERTY, DRILLING FROM PROPERTY DITHER THAN THE ABOVE DESCRIBED PROPERTY, PROVIDED, HONEVER, THAT NO CASING SHALL BE LOCATED UNDER THE ABOVE DESCRIBED PROPERTY AT A DEPTH OF LESS THAN 400 FEET FROM THE SURFACE OF SAID PROPERTY RECORDED JUNE 19, 1952 AS THE SURFACE OF SAID PROPERTY RECORDED JUNE 19, 1952 AS INSTRUMENT NO. 3262 OFFICIAL RECURUS.

.

ークライのは

The manufacture of the second second

AND WHEN RECORDED WAIL THIS DEED AND, UNLESS OTHERWISE SHOWN BELOW, MAIL TAX STATEMENTS TO

Mr. Thomas Fann 1754 Redford Road San Marino, Ca. 91108

90-556620

RECORDED IN OFFICIAL RECORDS
RECORDER'S OFFICE
LOS ANGELES COUNTY
CALIFORNIA
31 PAST 4 2 H. NAR 21 1990

TITLE

1

13149-AT				
IRDER NO	P-10	THIS LOWE FOR MED	FEE \$7	K
Corporation	Grant	Deed		2
a or an agreed environment declarets) office any transfer tax is \$ 834.90 1 computed on full value at property conveys Tempored on tult value few value of how at X a Unincorporated area X a City of	ed, ar nd encumbran Femple City	or reading in	time of sale.	-11-24
this distributed January 31, 19	90	, for a	valuable consi	leration
TRANSPONSER, INC., A CALIFÓRNIA CO INTEREST	rporatión	AS TO ITS	STOIVIDED	1 5%
e comparations organized under the lines of the State Courts (MANTS to				
KUO PIEN HWANG, A SINGLE WOMAN AS THOMAS 5. T. FANN AND MEI LUEN KUC JOINT TENANTS AS TO AN UNDIVIDED SHIT FANG LI, HUSBAND AND WIFE AS 22% INTEREST the toflowing described real property to the Cotten, of Los Angeles , Sinterest	INTERE	ST AND CHE NTS AS TO .	N HAI LI A	ND ED
AS PER LEGAL DESCRIPTION ATTACHED			Part	
HEREOF MARKED EXHIBIT "A"	,			
COMMONLY KNOWN AS: 8833 LAS TUNAS DRIVE	. Temple CI	TY. CA		
				ı
In Witness Wherent, and emporation has alosed instrument to be executed by its thereinth diff authorized.	its corporate it	isine and scal to ident and	he affixed here	to and this . Secretary
STATE IN CALIFORNIA LOS ARGELES LOS ARGELE	in A to the section of the section o	ANICE TSAI	INC. CORPORATI	Provident Securitary
widths invasionable known for me to be in present and the middle literature on personal of the Corporations therefore has seed a known highest to the Corporations of the Corporation of	ni ke can	I CA	SOULT WANT	

SIDNEY WANG MARE TAX STATEMENTS TO PARTY SHOWN ON FOELDWING UNIT, IF NO PARTY IS SHOWN, SHALL AS IMPROVED ABOVE

Street Address

Order: Non-Order Search Doc: CALOSA:1990 00556620

Kawas

Page 1 of 2

Created By: rodel.robianes Printed: 10/22/2015 8:44:22 AM PST

PARCEL 1:

THE EAST 60 FEET OF LOT 68 OF TRACT NO. 3623, IN THE CITY OF TEMPLE CITY, IN THE COUNTY OF LOS ANGELES, STATE OF CALIFORNIA, AS PER MAP RECORDED IN BOOK 40 PAGE(S) 52 OF MAPS, IN THE OFFICE OF THE COUNTY RECORDER OF SAID COUNTY.

PARCEL 2:

THE WEST 50 FEET OF THE EAST 110 FEET OF LOT 68 OF TRACT NO. 3623, IN THE CITY OF TEMPLE CITY, IN THE COUNTY OF LOS ANGELES, STATE OF CALIFORNIA, AS PER HAP RECORDED IN BOOK 40 PAGE(S) 52 OF MAPS, IN THE OFFICE OF THE COUNTY RECORDER OF SAID COUNTY.

PARCEL 31

LOT 68 OF TRACT NO. 3623, IN THE CITY OF TEMPLE CITY, IN THE COUNTY OF LOS ANGELES, STATE OF CALIFORNIA, AS PER MAP RECORDED IN BOOK 40 PAGE(5) 52 OF MAPS, IN THE OFFICE OF THE COUNTY RECORDER OF SAID COUNTY.

EXCEPT THEREPROM THE EAST 110 FEET THEREOF.

PARCEL 41

....

THAT PORTION OF THAT 100 FUOT WIDE STRIP OF LAND IN SECTION 7, THAT PORTION OF THAT 100 FOOT WIDE STRIP OF LAND IN SECTION //
TOWNSHIP 1 SOUTH, RANGE 11 WEST, SAN BERNARDINO MERIDIAN,
DESIGNATED "NOT A PART OF THIS TRACT" AND ADJOINING THE WESTERLY
LINE OF LOT 68 OF TRACT NO. 3623, AS SHOWN ON MAP RECORDED IN
BOOK 40 PAGE 52 OF MAPS, IN THE OFFICE OF THE COUNTY RECURBER OF
THE COUNTY OF LOS ANGELES, LYING EASTERLY OF A LINE PARALLEL WITH THE WESTERLY 4 FEET MEASURED AT RIGHT ANGLES, FROM THAT LINE HAVING A BREAKING AND LENGTH OF NORTH 0° 5' 10" EAST 58.09 FEET IN THE HESTERLY BOUNDARY OF SAID LOT.

EXCEPT THEREFROM TO LOS ANGELES COUNTY FLOOD CONTROL DISTRICT,
ITS SUCCESSORS AND ASSIGNS, ALL OIL, GAS, HYDROCARBONS AND OTHER
MINERALS, TOGETHER WITH THE RIGHT TO EXPLORE FOR AND REMOVE SAID
OIL, GAS, HYDROCARBONS AND OTHER MINERALS BY RELLS, THE DERRICKS
AND EQUIPMENT OF WHICH ADE TO BE SET UPON PROPERTY OTHER THAN
AND EQUIPMENT OF WHICH ADE TO BE SET UPON PROPERTY OTHER THAN
AND/OR REMOVING AND EXTRACTING OIL GAS HYDROCARRONS AND OTHER THE ABOVE DESCRIBED LAND FOR THE PURPOSES OF EXPLORING FOR AND/OR REMOVING AND EXTRACTING OIL, GAS, HYDROCARBONS AND OTHER AND/OR REMOVING AND EXTRACTING OIL, GAS, HYDROCARBONS AND OTHER MINERALS FROM PROPERTY OTHER THAN THE ABOVE DESCRIBED PROPERTY, DRILLING FROM PROPERTY OTHER THAN THE ABOVE DESCRIBED PROPERTY, DRIVED SHALL BE LOCATED UNDER THE PROVIDED, HOWEVER, THAT HO CASING SHALL BE LOCATED UNDER THE ABOVE DESCRIBED PROPERTY AT A DEPTH OF LESS THAN 400 FEET FROM THE SURFACE OF SAID PROPERTY RECORDED JUNE 19, 1952 AS INSTRUMENT HO. 3262 OFFICIAL RECORDS.

90-558620



01-2492385

RECORDED/FILED IN OFFICIAL RECORDS RECORDER'S OFFICE LOS ANGELES COUNTY CALIFORNIA

10:01 AM DEC 28 2001

SPACE ABOVE THIS LINE FOR RECORDERS USE

TITLE(S)

FEE

D.T.T.

FEE	\$30	MM
A.F.N	.F. 94	2

CODE

20

CODE 19

CODE

Assessor's Identification Number (AIN) To Be Completed By Examiner OR Title Company in Black ink

Number of Parcels Shown



THIS FORM IS NOT TO BE DUPLICATED

2

RECORDING REQUESTED BY:

AND WHEN RECORDED MAIL TO:

Thomas S. T. Fann Mei Luen Kuo Fann 1754 Bedford Road San Marino, CA 91108

	THIS SPACE FOR RECORDER'S USE ONLY:
ESCROW NO.	TITLE ORDER NO.
INDIVIDUAL	GRANT DEED
THE UNDERSIGNED GRANTOR(S) DECLARE(s) DOCUMENTARY TRANSFER TAX is NONE	
computed on full value of property con-	veved or
Computed on full value of property con-	ns or encumbrances remaining at time of sale.
] Unincorporated area [X] City of Te	emple City, AND
FOR A VALUABLE CONSIDERATION, receipt of wh	ich is hereby acknowledged,
KUO PIEN HWANG, A SINGLE WOMAN AS TO AN	UNDIVIDED 14% INTEREST
hereby GRANT(s) to:	
THOMAS S. T. FANN AND MEI LUEN KUO FANN,	HUSBAND AND WIFE AS JOINT TENANTS
the real property in the city of South El Monte, Cou LEGAL DESCRIPTION ATTACHED HERETO AS EXI	unty of Los Angeles, State of California, described as:
LEGAL DESCRIPTION ATTACHED HERETO AS EXT	SERVE AND THE PROPERTY OF THE
ALSO KNOWN AS: 8833 LAS TUNAS DRIVE, TER A.P. # 5387-011-009 & 5387-011-008 & 5387-0	ирье сіту, са 91780 11-024
"THIS IS A BONAFIDE GIFT AND THE GRANTOR F	RECEIVED NOTHING IN RETURN, R & T 1 1911
	keo Printwary, by h its,
DATED December 26, 2001	her attorney in frait.
COUNTY OF LOS ANGELES	KUO PIEN HWANG, BY RAY HWANG, HER
On Dec 21 2001	ATTORNEY IN FACT
belove one HENE, K. H. WING	MITOMACI (A L) (C)
a Notary Public in and for said State, personally appeared	
the adjust is the	
personally known to me for proved to me on the basis of	4
esticisatory evidence; to be the person(s) whose name(s)	
is/are subscribed to the within instrument and acknowledged to me that he/she/they executed the same in his/her/their	riENRY K H CHING Commission # 1166332
controvined conscitutions, and that by resineutropic eignaturates	No ov Public - Colitonia
on the instrument the personisi, or the entity upon behalf of	Los Angeles County
which the personist acted, executed the instrument.	My Comm. Expires Jon 18, 2002
WITNESS my hand and official seal.	
	7
Signeture	(This area for official notarial seal)
Mail tax statements to: 1754 BEDFORD ROAD, SAN MARINO,	

PARCEL 1:

THE EAST 60 FEET OF LOT 68 OF TRACT NO. 3623, IN THE CITY OF TEMPLE CITY, IN THE COUNTY OF LOS ANGELES, STATE OF CALIFORNIA, AS PER MAP RECORDED IN BOOK 40 PAGE(S) 52 OF MAPS, IN THE OFFICE OF THE COUNTY RECORDER OF SAID COUNTY.

PARCEL 2:

THE WEST 50 FEET OF THE EAST 110 FEET OF LOT 68 OF TRACT NO. 3623, IN THE CITY OF TEMPLE CITY, IN THE COUNTY OF LOS ANGELES, STATE OF CALIFORNIA, AS PER MAP RECORDED IN BOOK 40 PAGE(S) 52 OF MAPS, IN THE OFFICE OF THE COUNTY RECORDER OF SAID COUNTY.

PARCEL 3:

LOT 68 OF TRACT NO. 3623, IN THE CITY OF TEMPLE CITY, IN THE COUNTY OF LOS ANGELES, STATE OF CALIFORNIA, AS PER MAP RECORDED IN BOOK 40 PAGE(S) 52 OF MAPS, IN THE OFFICE OF THE COUNTY RECORDER OF SAID COUNTY.

EXCEPT THEREFROM THE EAST 110 FEET THEREOF.

PARCEL 4:

THAT PORTION OF THAT 100 FOOT WIDE STRIP OF LAND IN SECTION 7, TOWNSHIP 1 SOUTH, RANGE 11 WEST, SAN BERNARDINO MERIDIAN, DESIGNATED "NOT A PART OF THIS TRACT" AND ADJOINING THE WESTERLY LINE OF LOT 68 OF TRACT NO. 3623, AS SHOWN ON MAP RECORDED IN BOOK 40 PAGE 52 OF MAPS, IN THE OFFICE OF THE COUNTY RECORDER OF THE COUNTY OF LOS ANGELES, LYING EASTERLY OF A LINE PARALLEL WITH THE WESTERLY 4 FEET MEASURED AT RIGHT ANGLES, FROM THAT LINE HAVING A BBEARING AND LENGTH OF NORTH 0° 5′ 10" EAST 58.09 FEET IN THE WESTERLY BOUNDARY OF SAID LOT.

EXCEPT THEREFROM TO LOS ANGELES COUNTY FLOOD CONTROL DISTRICT, ITS SUCCESSORS AND ASSIGNS, ALL OIL, GAS, HYDROCARBONS AND OTHER MINERALS, TOGETHER WITH THE RIGHT TO EXPLORE FOR AND REMOVE SAID OIL, GAS, HYDROCARBONS AND OTHER MINERALS BY WELLS, THE DERRICKS AND EQUIPMENT OF WHICH ARE TO BE SET UPON PROPERTY OTHER THAN THE ABOVE DESCRIBED LAND FOR THE PURPOSES OF EXPLORING FOR AND/OR REMOVING AND EXTRACTING OIL, GAS, HYDROCARBONS AND OTHER MINERALS FROM PROPERTY OTHER THAN THE ABOVE DESCRIBED, BY SLANT DRILLING FROM PROPERTY OTHER THAN THE ABOVE DESCRIBED PROPERTY, PROVIDED, HOWEVER, THAT NO CASING SHALL BE LOCATED UNDER THE ABOVE DESCRIBED PROPERTY AT A DEPTH OF LESS THAN 400 FEET FROM THE SURFACE OF SAID PROPERTY RECORDED JUNE 19, 1952 AS INSTRUMENT NO. 3262 OFFICIAL RECORDS.

This page is part of your document - DO NOT DISCARD



20141220163



Pages: 0004

Recorded/Filed in Official Records Recorder's Office, Los Angeles County, California

11/14/14 AT 03:30PM

FEES: 24,00
TAXES: 0.00
OTHER: 0.00
PAID: 24,00



LEADSHEET




201411143310104

00009848485

006498756

SEQ:

DAR - Courier (Hard Copy)



THIS FORM IS NOT TO BE DUPLICATED

Order: Non-Order Search Doc: CALOSA:2014 01220163

Page 1 of 4

Created By: rodet.robianes Printed: 10/22/2015 8:32:15 AM PST

RECORDING REQUESTED BY AND WHEN RECORDED MAIL TO

AND WHEN RECORDED MAIL TO

Hui Fang Li
107 W. Naomi Avenue
Arcadia CA 91007



SPACE ABOVE THIS LINE FOR RECORDER'S USE___

AFFIDAVIT - DEATH OF JOINT TENANT

A.P.N. 5387-011-009

Address: 8833 Las Tunas Drive, Temple City, California 91780-1821

STATE OF CALIFORNIA) ss.
COUNTY OF LOS ANGELES)

HUI FANG LI, of legal age, being first duly swom, deposes and says:

That CHEN-HALLI, the decedent mentioned in the attached certified copy of Report of Death of an American Citizen Abroad, is the same person as CHEN HALLI named as one of the parties in that certain Corporation Grant Deed dated March 20, 1990, executed by Transponder, Inc., a California corporation, to CHEN HALLI and HULFANG LI, husband and wife as joint tenants, recorded on March 21, 1990, as Instrument Number 90-556620 in the Official Records of Los Angeles County California, State of California, covering the property commonly known as 8833 Las Tunas Drive, City of Temple City, situated in the County of Los Angeles, State of California, and more particularly described on Exhibit "A" attached hereto.

I declare under penalty of perjury pursuant to the laws of the State of California that the foregoing is true and correct and that the Affidavit was signed on November 11, 2014, at San Marino, California.

Her atterny in fact HUI FANG LIBY THOMAS S. T. FANN

Her Attorney in Fact

SUBSCRIBED AND SWORN TO before me on this / Ck day of November 2014 by THOMAS S. T. FANN, proved to me on the basis of satisfactory evidence to be the person who appeared before me,

YOTARY PUBLIC

MEE Y. CHANG
Commission # 2063078
Notary Public - Californa
Los Angeles County
My Comm. Expires Apr 19, 2618

Order: Non-Order Search Doc: CALOSA:2014 01220163 Page 2 of 4 Created By: rodel,robianes Printed: 10/22/2015 8:32:15 AM PST

PARCEL 1:

THE EAST 60 FEET OF LOT 68 OF TRACT HO. 3623, IN THE CITY, OF TEMPLE CITY, IN THE COUNTY OF LOS ANGELES, STATE OF CALIFORNIA, AS PER MAP RECORDED IN BOOK 40 PAGE(S) 52 OF MAPS, IN THE OFFICE OF THE COUNTY RECORDER OF SAID COUNTY.

PARCEL 2:

THE WEST 50 PEET OF THE EAST 110 FEET OF LOT 68 OF TRACT NO. 3623, IN THE CITY OF TEMPLE CITY, IN THE COUNTY OF LOS ANGELES, STATE OF CALIFORNIA, AS PER MAP RECORDED IN BOOK 40 PAGE(S). 52 OF MAPS, IN THE OFFICE OF THE COUNTY RECORDER OF SAID COUNTY.

PARCEL 3:

LOT 68 OF TRACT NO. 3623, IN THE CITY OF TEMPLE CITY, IN THE COUNTY OF LOS ANGELES, STATE OF CALIFORNIA, AS PER MAP RECORDED IN BOOK 40 PAGE(S) 52 OF MAPS, IN THE OFFICE OF THE COUNTY RECORDER OF SAID COUNTY.

EXCEPT THEREFROM THE EAST 110 FEET THEREOF.

PARCEL 4:

THAT PORTION OF THAT 100 FOOT WIDE STRIP OF LAND IN SECTION 7, TOWNSHIP 1 SOUTH, RANGE 11 WEST, SAN BERNARDINO MERIDIAN, DESIGNATED "NOT A PART OF THIS TRACT" AND ADJOINING THE WESTERLY LINE OF LOT 68 OF TRACT NO. 3623, AS SHOWN ON MAP RECORDED IN BOOK 40 PAGE 52 OF MAPS, IN THE OFFICE OF THE COUNTY RECORDER OF THE COUNTY OF LOS ANGELES, LYING EASTERLY OF A LINE PARALLEL WITH THE WESTERLY 4 FEET MEASURED AT RIGHT ANGLES, FROM THAT LINE HAVING A BBEARING AND LENGTH OF NORTH 0° 5′ 10" EAST 58.09 FEET IN THE WESTERLY BOUNDARY OF SAID LOT.

EXCEPT THEREFROM TO LOS ANGELES COUNTY FLOOD CONTROL DISTRICT, ITS SUCCESSORS AND ASSIGNS, ALL OIL, GAS, HYDROCARBONS AND OTHER MINERALS, TOGETHER WITH THE RIGHT TO EXPLORE FOR AND REMOVE SAID OIL, GAS, HYDROCARBONS AND OTHER MINERALS BY WELLS, THE DERRICKS AND EQUIPMENT OF WHICH ARE TO BE SET UPON PROPERTY OTHER THAN THE ABOVE DESCRIBED LAND FOR THE PURPOSES OF EXPLORING FOR AND/OR REMOVING AND EXTRACTING OIL, GAS, HYDROCARBONS AND OTHER MINERALS FROM PROPERTY OTHER THAN THE ABOVE DESCRIBED, BY SLANT DRILLING FROM PROPERTY OTHER THAN THE ABOVE DESCRIBED PROPERTY, PROVIDED, HOWEVER, THAT NO CASING SHALL BE LOCATED UNDER THE ABOVE DESCRIBED PROPERTY AT A DEPTH OF LESS THAN 400 FEET FROM THE SURFACE OF SAID PROPERTY RECORDED JUNE 19, 1952 AS INSTRUMENT NO. 3262 OFFICIAL RECORDS.

In accordance with 5 CFR 1320 58hs, persons are not required to respond to the collection of this information unless this form displays a currently walld OMB control number. REPORT OF THE DEATH OF AN AMERICAN CITIZEN ABROAD ONB APPROVAL NO. 1405-90366 (2016) CONTROL 100 1405-9036 (2016) CONTROL 100 14

The second secon	American Institute in Taiwan, Taipei,	Taiwan 1/31/2002	
	(Post & date of issue)	(Post & date of issue)	
	SSA No.	ALL ALL SERVICE	
ame in full Chen-Hai Li		Age 27	
()4	-16-1942 Unina		
US pass	DOLL #034140353' 122000 OIL 151511 1330' ME 1341	ancisco.	
5835 Glen Faoli	es Drive, San Jose, CA 90138		
Transports Address Abena	7F, #12, Lane 331, Sec. 2, Tun-Hua S. Road, T	aipei, Taiwan	
February	9 /:33 4.00	2001	
ate of General (Monda)		(Yew)	
ace of death Chang Gung Mem	orial Hospital, Taipei City, Taiwan (Country) (Country)	NATE OF THE PARTY	
Lunn Haart Cailur	e certified by Wang, Chin-Ying, Forensic Doctor	The special suppose that the second s	
ause of death	necording auditorialy for seasement of physician, include full matter and official trie, if a	(2(f))	
	wigness that the make a grade a color of the construction of the c		
Disposition of the remains Cremated	A CONTRACTOR OF THE CONTRACTOR	COLUMN TO THE SECTION OF THE SECTION	
CALCON SPACE OF THE SECURITY OF THE SECURITY OF	REF.	and some one of the contract of	
ocal law governing disinterment of ren	nains provides that N/A	produce the second seco	
The second secon	APPEL PRODUCTION OF THE PROPERTY OF THE PROPER	2000 - 10 - 1000	
Disposition of the effects In possess	sion of Hui-Fang Li, wile.		
Person or official responsible for custod	y of effects and accounting therefore N/A	A CONTRACTOR OF THE STATE OF TH	
	· 在我们的情况的 有 "我们是你在我们的我们就会会会,我们就没有 "我们就是我们的我们,我们就会会会会会会会会会会会会会会会会会会会会会会会会会会会会会会会会会会		
Fraveling/residing abroad with relatives			
Hui-Fang Li, wife	7F, #12, Lane 331, Sec. 2, Tun-Hua S. Rd.	Taipei, Taiwan	
Informed by telegram or telephone	ADDRESS	DATE NOTIFIED	
NAME	REGIRES		
N/A	influence residentions. I consider the considering of a median is discovered.		
Change of their parameter and the	and the second control of the second of the	DATE SENT	
Copy of this report sent to: NAME	7F, #12, Lane 331, Sec. 2, Tun-Hua S. Rd	01-31-2002	
Hui-Fang Li, wife		1	
en en entrette er nemenskipp er e - h	Taipei, Taiwan	The same of the sa	
eques vergerment considerate presenting to		Plate of S	
Notification or copy sent to Pederal Ap	CIECUS 307 Comments	(State Agency)	
The regional copy of this decument and	I information concerning the effects are being placed in the perman	ent files of the Department	
of State, Washington, D.C. 20520			
Remarks: US passport #054740929, iss returned to Hui-Fang Li, Wi	sued to Chen-Hai Li, on 12/23/96, at San Francisc fe.	o, was cancelled and	
And the second control of the second control	(Con _k	joue on reverse if necessary.)	
	1.A.S		
	Michael B. Goldman (Signature on all		
(SEAL)	Special Notary (PL96-8) of	the United States of America.	

Additional certified copies available from the Cortespondence Branch, Passport Services, Department of State, Washington, D.C., 20220. Each copy \$10.00

This page is part of your document - DO NOT DISCARD



20141280176



Pages: 0004

Recorded/Filed in Official Records Recorder's Office, Los Angeles County, California

11/26/14 AT 12:02PM

FEES: 28,00 TAXES: 0,00 OTHER: 0.00 PAID: 28,00



LEADSHEET



201411263280049

00009890199

006517419

SEQ:

DAR - Courier (Hard Copy)



THIS FORM IS NOT TO BE DUPLICATED

EGM)

Order: Non-Order Search Doc: CALOSA:2014 01280176 Page 1 of 4 Created By: rodel.robianes Printed: 10/22/2015 8:32:15 AM PST

1

PECORLING REQUESTED BY AND WHEN RECORDED MAIL TO Thomas S. T. Fann and Mei Luen Fann 107 W. Naomi Avenue Arcadia CA 91007



MAIL TAX STATEMENTS TO:

Thomas S. T. Fann and Mei Luen Fann 107 W. Naomi Avenue Arcadis CA 91007

A.P.N. 5387-011-008, 5387-011-009 and 5387-011-024

SPACE ABOVE THIS LINE FOR RECORDER'S USE

GRANT DEED

DEED IN CORRECTION OF FORMER DEED. This deed is executed, delivered and accepted in correction of that certain *Grant Deed* dated December 26, 1986, between the parties hereto, recorded as Instrument No. 86 1838514 on December 31, 1986, in the office of the county recorder of said county, in which said deed the property sought to be conveyed was incorrectly described, as an undivided one-half interest, when the undersigned Grantors were actual holders of an undivided 45% interest.

The undersigned Grantors, PETER KAM and SHUMEI S. KAM, declare under penalty of perjury under the laws of the State of California that the following is true and correct:

Documentary transfer tax is \$ NONE.

This is a bonafide gift and the grantor received nothing in return, R & T 11911.

GRANTORS: PETER KAM and SHUMEI S. KAM, husband and wife, as to an undivided 5% interest, hereby GRANT to:

GRANTEE: THOMAS S. T. FANN and MEI LUEN FANN, husband and wife, as joint tenants,

the real property in the City of Temple City, County of Los Angeles, State of California, described as:

PORTIONS OF LOT 68, Tract No. 3623, as per map recorded in Book 40, Page 52 of Maps, and more particularly described on Exhibit "A" attached hereto.

Commonly known as 8829, 8835 and 8843 Las Tunas Drive, Temple City, California 91780-1821.

Dated: November 21, 2014

SHUMELS, KAM

STATE OF CALIFORNIA)
COUNTY OF LOS ANGELES)

On November 21, 2014, before me, Secretary Character a notary public, personally appeared PETER KAM and SHUMEIS. KAM, who proved to me on the basis of satisfactory evidence to be the persons whose names are subscribed to the GRANT DEED, and acknowledged to me that they executed the same in their authorized capacities, and that by their signatures on the instrument the persons, or the entity upon behalf of which the persons acted, executed the instrument.

SUSAN LIDIA ARAGON COMMISSION # 1937516 NOINY PUNIC - CARONIS LOS ANGELES COUNTY

I certify under PENALTY OF PERFURY under the laws of the State of California that the foregoing paragraph is true and correct.

WITNESS my hand and official seal.

NOTARY PURITO

Order: Non-Order Search Doc: CALOSA:2014 01280175

PARCEL 1:

THE EAST 60 FEET OF LOT 68 OF TRACT NO. 3623, IN THE CITY, OF TEMPLE CITY, IN THE COUNTY OF LOS ANGELES, STATE OF CALIFORNIA, AS PER MAP RECORDED IN BOOK 40 PAGE(S) 52 OF MAPS, IN THE OFFICE OF THE COUNTY RECORDER OF SAID COUNTY.

PARCEL 2:

THE WEST 50 FEET OF THE EAST 110 FEET OF LOT 68 OF TRACT NO. 3623, IN THE CITY OF TEMPLE CITY, IN THE COUNTY OF LOS ANGELES, STATE OF CALIFORNIA, AS PER MAP RECORDED IN BOOK 40 PAGE(S) 52 OF MAPS, IN THE OFFICE OF THE COUNTY RECORDER OF SAID COUNTY.

PARCEL 3:

LOT 68 OF TRACT NO. 3623, IN THE CITY OF TEMPLE CITY, IN THE COUNTY OF LOS ANGELES, STATE OF CALIFORNIA, AS PER MAP RECORDED IN BOOK 40 PAGE(S) 52 OF MAPS, IN THE OFFICE OF THE COUNTY RECORDER OF SAID COUNTY.

EXCEPT THEREFROM THE EAST 110 FEET THEREOF.

PARCEL 4:

THAT PORTION OF THAT 100 FOOT WIDE STRIP OF LAND IN SECTION 7, TOWNSHIP 1 SOUTH, RANGE 11 WEST, SAN BERNARDINO MERIDIAN, DESIGNATED "NOT A PART OF THIS TRACT" AND ADJOINING THE WESTERLY LINE OF LOT 68 OF TRACT NO. 3623, AS SHOWN ON MAP RECORDED IN BOOK 40 PAGE 52 OF MAPS, IN THE OFFICE OF THE COUNTY RECORDER OF THE COUNTY OF LOS ANGELES, LYING EASTERLY OF A LINE PARALLEL WITH THE WESTERLY 4 FEET MEASURED AT RIGHT ANGLES, FROM THAT LINE HAVING A BREARING AND LENGTH OF NORTH 0° 5° 10" EAST 58-09 FEET IN THE WESTERLY BOUNDARY OF SAID LOT.

EXCEPT THEREFROM TO LOS ANGELES COUNTY FLOOD CONTROL DISTRICT, ITS SUCCESSORS AND ASSIGNS, ALL OIL, GAS, HYDROCARBONS AND OTHER MINERALS, TOGETHER WITH THE RIGHT TO EXPLORE FOR AND REMOVE SAID OIL, GAS, HYDROCARBONS AND OTHER MINERALS BY WELLS, THE DERRICKS AND EQUIPMENT OF WHICH ARE TO BE SET UPON PROPERTY OTHER THAN THE ABOVE DESCRIBED LAND FOR THE PURPOSES OF EXPLORING FOR AND/OR REMOVING AND EXTRACTING OIL, GAS, HYDROCARBONS AND OTHER MINERALS FROM PROPERTY OTHER THAN THE ABOVE DESCRIBED, BY SLANT DRILLING FROM PROPERTY OTHER THAN THE ABOVE DESCRIBED PROPERTY, PROVIDED, HOWEVER, THAT NO CASING SHALL BE LOCATED UNDER THE ABOVE DESCRIBED PROPERTY AT A DEPTH OF LESS THAN 400 FEET FROM THE SURFACE OF SAID PROPERTY RECORDED JUNE 19, 1952 AS INSTRUMENT NO. 3262 OFFICIAL RECORDS.

This page is part of your document - DO NOT DISCARD



20141304984



Pages: 0004

Recorded/Filed in Official Records Recorder's Office, Los Angeles County, California

12/04/14 AT 08:21AM

FEES: 31.00
TAXES: 0.00
OTHER: 0.00
PAID: 31.00



LEADSHEET




201412043340015

00009910279

006526115

SEQ:

DAR - Courier (Hard Copy)



THIS FORM IS NOT TO BE DUPLICATED

5.00加公

RECORDING REQUESTED BY AND WHEN RECORDED MAIL TO

MEI LUEN FANN 107 W. Naomi Avenue Arcadia CA 91007



MAIL TAX STATEMENTS TO:

THOMAS S. T. FANN 107 W. Naomi Avenue Arcadia CA 91007

A.P.N. 5387-011-008, 5387-011-009 and 5387-011-024

SPACE ABOVE THIS LINE FOR RECORDER'S USE_____

QUITCLAIM DEED

The undersigned Grantor, MEI LUEN FANN, declares under penalty of perjury under the laws of the State of California that the following is true and correct:

Documentary transfer tax is \$ NONE.

This conveyance establishes sole and separate property of a spouse, R & T 11911.

GRANTOR: MEI LUEN FANN, as to an undivided 39% interest, hereby GRANTS to:

GRANTEE: THOMAS S. T. FANN, as his sole and separate property

all the real property in the City of Temple City, County of Los Angeles, State of California, described more fully on Exhibit "A" attached hereto.

Commonly known as 8829, 8835 and 8843 Las Tunas Drive, Temple City, California 91780-1821

Dated: November 26, 2014

MEI LUEN FANN

STATE OF CALIFORNIA)
COUNTY OF LOS ANGELES)

On November 26, 2014, before me. Mel 4 CHL 3, a Notary Public, personally appeared MEI LUEN FANN, who proved to me on the basis of satisfactory evidence to be the person whose name is subscribed to the QUITCLAIM DEED, and acknowledged to me that she executed the same in her authorized capacity, and that by her signature on the instrument the person, or the entity upon behalf of which the person acted, executed the instrument.

I certify under PENALTY OF PERJURY under the laws of the State of California that the foregoing paragraph is true and correct.

WITNESS my hand and official seal.

votarvi Public

MEE Y. CHANG
Commission # 2063078
Notary Public - California
Los Angeles County
My Comm. Expires Apr 19, 2018

EXHIBIT "A"

PARCEL 1:

THE EAST 60 FEET OF LOT 68 OF TRACT NO. 3623, IN THE CITY, OF TEMPLE CITY, IN THE COUNTY OF LOS ANGELES, STATE OF CALIFORNIA, AS PER MAP RECORDED IN BOOK 40 PAGE(S) 52 OF MAPS, IN THE OFFICE OF THE COUNTY RECORDER OF SAID COUNTY.

PARCEL 2:

THE MEST 50 FEET OF THE EAST 110 FEET OF LOT 68 OF TRACT NO. 3623, IN THE CITY OF TEMPLE CITY, IN THE COUNTY OF LOS ANGELES, STATE OF CALIFORNIA, AS PER MAP RECORDED IN BOOK 40 PAGE(S) 52 DF MAPS, IN THE OFFICE OF THE COUNTY RECORDER OF SAID COUNTY.

PARCEL 3:

LOT 68 OF TRACT NO. 3623, IN THE CITY OF TEMPLE CITY, IN THE COUNTY OF LOS ANGELES, STATE OF CALIFORNIA, AS PER MAP RECORDED IN BOOK 40 PAGE(S) 52 OF MAPS, IN THE OFFICE OF THE COUNTY RECORDER OF SAID COUNTY.

EXCEPT THEREFROM THE EAST 110 FEET THEREOF.

PARCEL 4:

THAT PORTION OF THAT 100 FOOT WIDE STRIP OF LAND IN SECTION 7, TOWNSHIP 1 SOUTH, RANGE 11 WEST, SAN BERNARDINO MERIDIAN, DESIGNATED "NOT A PART OF THIS TRACT" AND ADJOINING THE WESTERLY LINE OF LOT 68 OF TRACT NO. 3623, AS SHOWN ON MAP RECORDED IN BOOK 40 PAGE 52 OF MAPS, IN THE OFFICE OF THE COUNTY RECORDER OF THE COUNTY OF LOS ANGELES, LYING EASTERLY OF A LINE PARALLEL WITH THE WESTERLY 4 FEET MEASURED AT RIGHT ANGLES, FROM THAT LINE HAVING A BBEARING AND LENGTH OF NORTH 0" 5' 10" EAST 58.09 FEET IN THE WESTERLY BOUNDARY OF SAID LOT.

EXCEPT THEREFROM TO LOS ANGELES COUNTY FLOOD CONTROL DISTRICT, ITS SUCCESSORS AND ASSIGNS, ALL DIL, GAS, HYDROCARBONS AND OTHER MINERALS, TOGETHER HITH THE RIGHT TO EXPLORE FOR AND REMOVE SAID OIL, GAS, HYDROCARBONS AND OTHER MINERALS BY WELLS, THE DERRICKS AND EQUIPMENT OF WHICH ARE TO BE SET UPON PROPERTY OTHER THAN THE ABOVE DESCRIBED LAND FOR THE PURPOSES OF EXPLORING FOR AND/OR REMOVING AND EXTRACTING OIL, GAS, HYDROCARBONS AND OTHER MINERALS FROM PROPERTY OTHER THAN THE ABOVE DESCRIBED, BY SLANT DRILLING FROM PROPERTY OTHER THAN THE ABOVE DESCRIBED PROPERTY, PROVIDED, HOWEVER, THAT NO CASING-SHALL BE LOCATED UNDER THE ABOVE DESCRIBED PROPERTY AT A DEPTH OF LESS THAN 400 FEET FROM THE SURFACE OF SAID PROPERTY RECORDED JUNE 19, 1952 AS INSTRUMENT NO. 3262 OFFICIAL RECORDS.

This page is part of your document - DO NOT DISCARD



20141339207



Pages: 0004

Recorded/Filed in Official Records Recorder's Office, Los Angeles County, California

12/10/14 AT 12:31PM

FEES: 31.00
TAXES: 0.00
OTHER: 0.00
PAID: 31.00





201412103340051

00009933939

006536905

SEQ:

DAR - Courier (Bard Copy)



THIS FORM IS NOT TO BE DUPLICATED

£409E

Order: Non-Order Search: Doc: CALOSA:2014 01339207

1

RECORDING REQUESTED BY AND WHEN RECORDED MAIL TO



THOMAS S. T. FANN 107 W, Naomi Avenue Arcadia CA 91007

MAIL TAX STATEMENTS TO:

TEMPLE TUNAS GROUP LLC 107 W. Naomi Avenue Arcadia CA 91007

A.P.N. 5387-011-008, 5387-011-009 and 5387-011-024

SPACE ABOVE THIS LINE FOR RECORDER'S USE

QUITCLAIM DEED

The undersigned Grantor, THOMAS S. T. FANN, declares under penalty of perjury under the laws of the State of California that the following is true and correct;

Documentary transfer tax is \$ NONE.

This grantor and the grantee in this conveyance are comprised of the same parties who continue to hold the same proportionate interest in the property, R & T 11925(d).

GRANTOR: THOMAS S. T. FANN, as to an undivided 78% interest, hereby GRANTS to:

GRANTEE: TEMPLE TUNAS GROUP, LLC

all the real property in the City of Temple City, County of Los Angeles, State of California, described more fully on Exhibit "A" attached hereto.

Commonly known as 8829, 8835 and 8843 Las Tunas Drive, Temple City, California 91780-1821

Dated: December 4, 2014

THOMAS S. T. FANN

thomas 5. T. Fin

Created By: rodel.robianes Printed: 10/22/2015 8:32:15 AM PST

STATE OF CALIFORNIA)
COUNTY OF LOS ANGELES)

On December 4, 2014, before me, Mee Y. Chang, a Notary Public, personally appeared THOMAS S. T. FANN, who proved to me on the basis of satisfactory evidence to be the person whose name is subscribed to the QUITCLAIM DEED, and acknowledged to me that he executed the same in his authorized capacity, and that by his signature on the instrument the person, or the entity upon behalf of which the person acted, executed the instrument.

I certify under PENALTY OF PERJURY under the laws of the State of California that the foregoing paragraph is true and correct.

WITNESS my hand and official seal.

Notary Public

MEE Y. CHANG
Commission # 2062078
Notary Public - California
Los Angeles County
My Comm. Expires Apr 19, 2018

EXHIBIT "A"

PARCEL 1:

THE EAST 60 FEET OF LOT 68 OF TRACT NO. 3623, IN THE CITY OF TEMPLE CITY, IN THE COUNTY OF LOS ANGELES, STATE OF CALIFORNIA, AS PER MAP RECORDED IN BOOK 40 PAGE(S) 52 OF MAPS, IN THE OFFICE OF THE COUNTY RECORDER OF SAID COUNTY.

PARCEL 2:

THE WEST 50 FEET OF THE EAST 110 FEET OF LOT 68 OF TRACT NO. 3623, IN THE CITY OF TEMPLE CITY, IN THE COUNTY OF LOS ANGELES, STATE OF CALIFORNIA, AS PER MAP RECORDED IN BOOK 40 PAGE(S) 52 OF MAPS, IN THE OFFICE OF THE COUNTY RECORDER OF SAID COUNTY.

PARCEL 3:

LOT 68 OF TRACT NO. 3623, IN THE CITY OF TEMPLE CITY, IN THE COUNTY OF LOS ANGELES, STATE OF CALIFORNIA, AS PER MAP RECORDED IN BOOK 40 PAGE(S) 52 OF MAPS, IN THE OFFICE OF THE COUNTY RECORDER OF SAID COUNTY.

EXCEPT THEREFROM THE EAST 110 FEET THEREOF.

PARCEL 4:

THAT PORTION OF THAT 100 FOOT WIDE STRIP OF LAND IN SECTION 7, TOWNSHIP 1 SOUTH, RANGE 11 WEST, SAN BERNARDING MERIDIAN, DESIGNATED "NOT A PART OF THIS TRACT" AND ADJOINING THE WESTERLY LINE OF LOT 68 OF TRACT NO. 3623, AS SHOWN ON MAP RECORDED IN BOOK 40 PAGE 52 OF MAPS, IN THE OFFICE OF THE COUNTY RECORDER OF THE COUNTY OF LOS ANGELES, LYING EASTERLY OF A LINE PARALLEL WITH THE WESTERLY 4 FEET HEASURED AT RIGHT ANGLES, FROM THAT LINE HAVING A BBEARING AND LENGTH OF NORTH 0° 5° 10" EAST 58.09 FEET IN THE WESTERLY BOUNDARY OF SAID LOT.

EXCEPT THEREFROM TO LOS ANGELES COUNTY FLOOD CONTROL DISTRICT, ITS SUCCESSORS AND ASSIGNS, ALL DIL, GAS, HYDROCARBONS AND OTHER MINERALS, TOGETHER WITH THE RIGHT TO EXPLORE FOR AND REMOVE SAID OIL, GAS, HYDROCARBONS AND OTHER MINERALS BY WELLS, THE DERRICKS AND EQUIPMENT OF WHICH ARE TO BE SET UPON PROPERTY OTHER THAN THE ABOVE DESCRIBED LAND FOR THE PURPOSES OF EXPLORING FOR AND/OR REMOVING AND EXTRACTING OIL, GAS, HYDROCARBONS AND OTHER MINERALS FROM PROPERTY OTHER THAN THE ABOVE DESCRIBED, BY SLANT DRILLING FROM PROPERTY OTHER THAN THE ABOVE DESCRIBED PROPERTY, PROVIDED, HOWEVER, THAT NO CASING-SHALL BE LOCATED UNDER THE ABOVE DESCRIBED PROPERTY AT A DEPTH OF LESS THAN 400 FEET FROM THE SURFACE OF SAID PROPERTY RECORDED JUNE 19, 1952 AS INSTRUMENT NO. 3262 OFFICIAL RECORDS.

This page is part of your document - DO NOT DISCARD



20141339208



Pages: 0004

Recorded/Filed in Official Records Recorder's Office, Los Angeles County, California

12/10/14 AT 12:31PM

FEES:	31.00
TAXES:	0.00
OTHER:	0,00
PATD:	31.00



LEADSHEET



201412103340051

00009933940

006538905

SEQ:

DAR - Courier (Hard Copy)



THIS FORM IS NOT TO BE DUPLICATED

Order: Non-Order Search Doc; CALOSA: 2014 01339208

Page 1 of 4

Created By: rodel.robianes Printed: 10/22/2015 8:32:15 AM PST

RECORDING REQUESTED BY AND WHEN RECORDED MAIL TO

HUI FANG LI 107 W. Naomi Avenue Arcadia CA 91007



MAIL TAX STATEMENTS TO:

TEMPLE TUNAS GROUP LLC 107 W. Naomi Avenue Arcadia CA 91007

A.P.N. 5387-011-008, 5387-011-009 and 5387-011-024

SPACE ABOVE THIS LINE FOR RECORDER'S USE_

OUITCLAIM DEED

The undersigned Grantor, HUI FANG LI, declares under penalty of perjury under the laws of the State of California that the following is true and correct:

Documentary transfer tax is \$ NONE.

This grantor and the grantee in this conveyance are comprised of the same parties who continue to hold the same proportionate interest in the property, R & T 11925(d).

GRANTOR: HUI FANG LI, as to an undivided 22% interest, hereby GRANTS to:

GRANTEE: TEMPLE TUNAS GROUP, LLC

all the real property in the City of Temple City, County of Los Angeles, State of California, described more fully on Exhibit "A" attached hereto.

Commonly known as 8829, 8835 and 8843 Las Tunas Drive, Temple City, California 91780-1821 Hui Fang Li/ Her Attorney in fact

Dated: December 4, 2014

HUI FANG LI by Thomas S. T. Fann

Her Attorney in Fact

3

STATE OF CALIFORNIA
COUNTY OF LOS ANGELES

On December 4, 2014, before me, Mee Y. Chang, a Notary Public, personally appeared THOMAS S. T. FANN, who proved to me on the basis of satisfactory evidence to be the person whose name is subscribed to the QUITCLAIM DEED, and acknowledged to me that he executed the same in his authorized capacity, and that by his signature on the instrument the person, or the entity upon behalf of which the person acted, executed the instrument.

I certify under PENALTY OF PERJURY under the laws of the State of California that the foregoing paragraph is true and correct.

WITNESS my hand and official seal.

J WW

MEE Y. CHANG
Commission # 2063078
Notsry Public - California
Los Angales County
My Comm. Expires Apr 19, 2018

EXHIBIT "A"

PARCEL 1:

THE EAST 60 FEET OF LOT 68 OF TRACT NO. 3623, IN THE CITY OF TEMPLE CITY, IN THE COUNTY OF LOS ANGELES, STATE OF CALIFORNIA, AS PER MAP RECORDED IN BOOK 40 PAGE(S) 52 OF MAPS, IN THE OFFICE OF THE COUNTY RECORDER OF SAID COUNTY.

PARCEL 2:

THE WEST 50 FEET OF THE EAST 110 FEET OF LOT 68 OF TRACT NO. 3623, IN THE CITY OF TEMPLE CITY, IN THE COUNTY OF LOS ANGELES, STATE OF CALIFORNIA, AS PER MAP RECORDED IN BOOK 40 PAGE(S). 52 OF MAPS, IN THE OFFICE OF THE COUNTY RECORDER OF SAID COUNTY.

PARCEL 3:

LOT 68 OF TRACT NO. 3623, IN THE CITY OF TEMPLE CITY, IN THE COUNTY OF LOS ANGELES, STATE OF CALIFORNIA, AS PER MAP RECORDED IN BOOK 40 PAGE(S) 52 OF MAPS, IN THE OFFICE OF THE COUNTY RECORDER OF SAID COUNTY.

EXCEPT THEREFROM THE EAST 110 FEET THEREOF.

PARCEL 4:

THAT PORTION OF THAT 100 FOOT WIDE STRIP OF LAND IN SECTION 7, TOWNSHIP 1 SOUTH, RANGE 11 WEST, SAN BERNARDINO MERIDIAH, DESIGNATED "NOT A PART OF THIS TRACT" AND ADJOINING THE WESTERLY LINE OF LOT 68 OF TRACT NO. 3623, AS SHOWN ON MAP RECORDED IN BOOK 40 PAGE 52 OF MAPS, IN THE OFFICE OF THE COUNTY RECORDER OF THE COUNTY OF LOS ANGELES, LYING EASTERLY OF A LINE PARALLEL WITH THE WESTERLY 4 FEET HEASURED AT RIGHT ANGLES, FROM THAT LINE HAVING A BBEARING AND LENGTH OF NORTH 0" 5" 10" EAST 58.09 FEET IN THE WESTERLY BOUNDARY OF SAID LOT.

EXCEPT THEREFROM TO LOS ANGELES COUNTY FLOOD CONTROL DISTRICT, ITS SUCCESSORS AND ASSIGNS, ALL OIL, GAS, HYDROCARBONS AND OTHER MINERALS, TOGETHER WITH THE RIGHT TO EXPLORE FOR AND REMOVE SAID OIL, GAS, HYDROCARBONS AND OTHER MINERALS BY WELLS, THE DERRICKS AND EQUIPMENT OF WHICH ARE TO BE SET UPON PROPERTY OTHER THAN THE ABOVE DESCRIBED LAND FOR THE PURPOSES OF EXPLORING FOR AND/OR REMOVING AND EXTRACTING OIL, GAS, HYDROCARBONS AND OTHER MINERALS FROM PROPERTY OTHER THAN THE ABOVE DESCRIBED, BY SLANT DRILLING FROM PROPERTY OTHER THAN THE ABOVE DESCRIBED PROPERTY, PROVIDED, HOWEVER, THAT HO CASING SHALL BE LOCATED UNDER THE ABOVE DESCRIBED PROPERTY AT A DEPTH OF LESS THAN 400 FEET FROM THE SURFACE OF SAID PROPERTY RECORDED JUNE 19, 1952 AS INSTRUMENT NO. 3262 OFFICIAL RECORDS.