## Update on the Development of the Groundwater Protection Strategy

North Coast Regional Water Quality Control Board Meeting
Item No. 3
October 20, 2016

Jeremiah J. Puget
Senior Environmental Scientist / Groundwater Specialist
North Coast Regional Water Quality Control Board





## **Key Points**

- 1) Abundant high-quality groundwater in the North Coast Region.
- 2) Numerous statewide policies that can effect groundwater.
- 3) Groundwater Protection Strategy needed to maintain such quality to protect consumptive and environmental uses.
- 4) Basin Plan Prohibition has lead to discharges to land.
- Pollution prevent is more effective than groundwater remediation.
- 6) Priorities and actions informed by data collection and analysis.
- SGMA promotes groundwater protection and management at a local level.

## Basin Plan Amendment

## Water Quality Standards

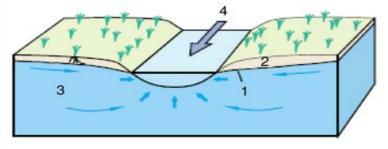
## **Update Water Quality Objectives (Phase I Complete)**

- Groundwater Toxicity
- Chemical Constituents

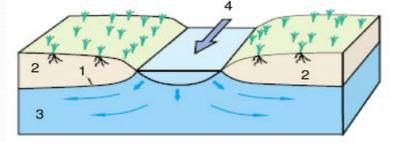
#### **Beneficial Use Designation**

- Freshwater Replenishment
- Groundwater Recharge

#### Gaining Stream



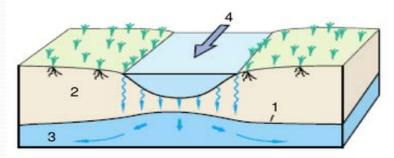
#### B Loosing Stream



#### **Beneficial Use Designation**

- Freshwater Replenishment
- Groundwater Recharge
- Wildlife Habitat
- Rare, threatened and Endangered Species

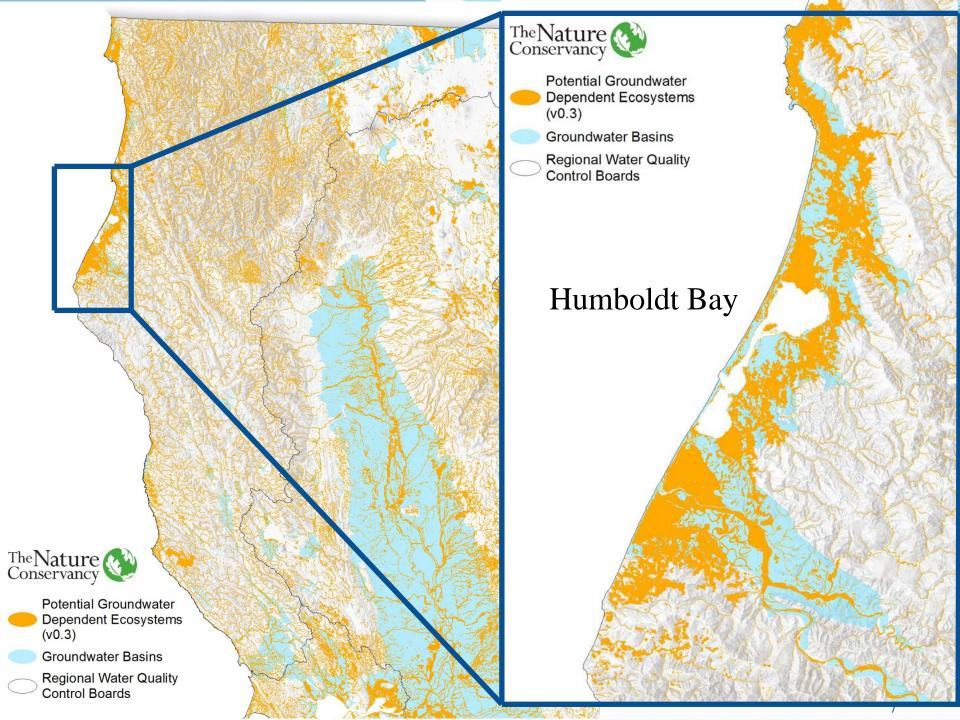
#### <sup>c</sup> Loosing and Disconnected Stream



#### **Basin Plan Beneficial Use Designation** Major rivers North Coast Study area boundary DWR hydrologic regions Groundwater dependence North Lahontan Composite score 0: None 1 - 4: Very low 5 - 6: Low Sacramento River 7 - 8: Medium 9 - 12: High

San Joaquin

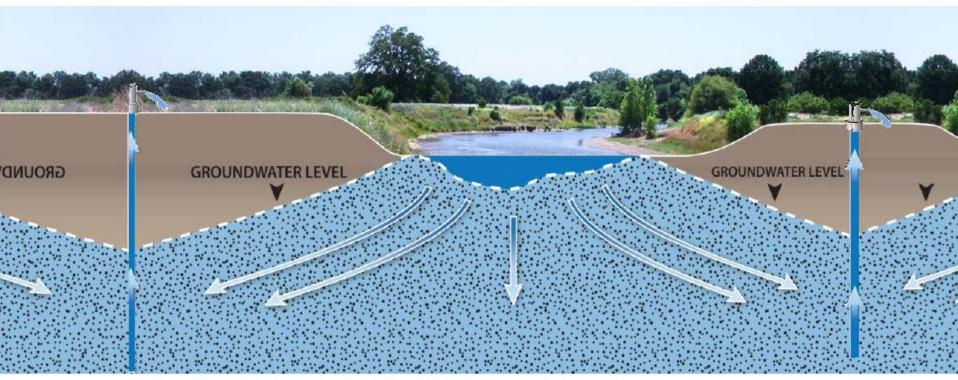
Can Francisco



#### Groundwater - Surface Water Connection


### Groundwater Affects Stream Flow "Losing Stream"

Wetlands Riparian Zone Streams



Pumping Lowers Groundwater Levels
Stream Loses Flow to Groundwater

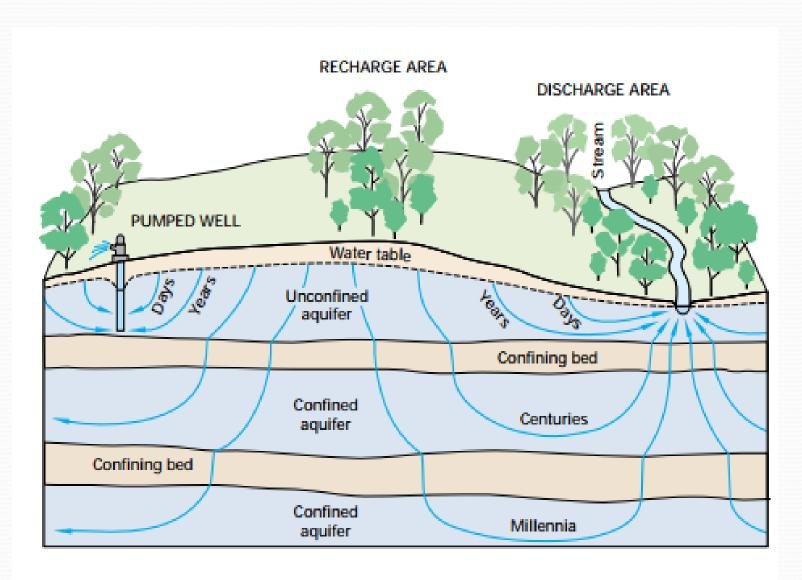
### Groundwater Dependent Ecosystems



Conceptual Model of Watershed Hydrology,
Surface Water and Groundwater Interactions,
and Stream Ecology
for the Russian River Watershed
by the
Russian River

Independent Science Review Panel

### Groundwater Recharge



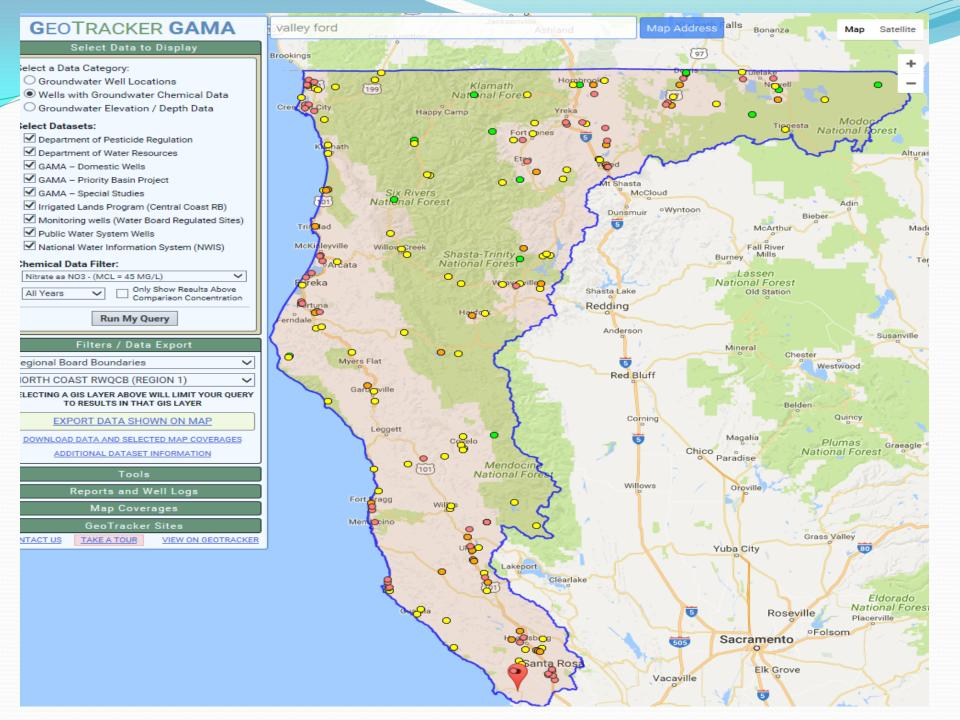
# Data Compilation Groundwater Assessment

#### **Impacts to Beneficial Uses**

- Human Health / Taste & Odor
- Agriculture

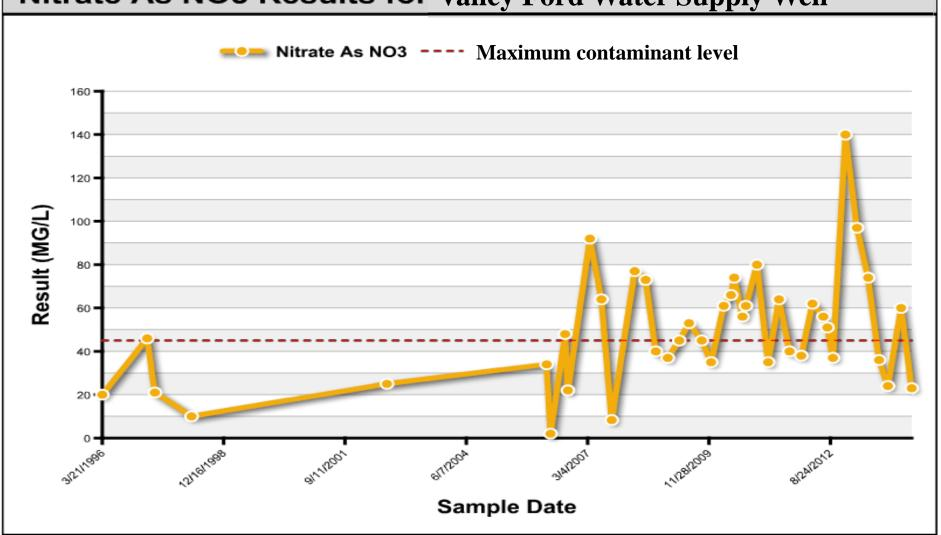
#### **Data Collection**

- Get data into Geotracker/GAMA
- Conduct basin-wide monitoring
- Establish baselines



#### **Impacts to Beneficial Uses**

#### Nitrate As NO3 Results for Valley Ford Water Supply Well

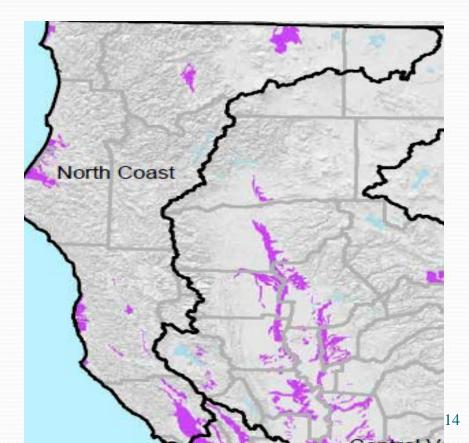


#### Risk Assessment

&

**Basin Prioritization** 

- Identify risks to beneficial uses
- Vulnerability rating
- Establish baselines / trends
- Prioritization of resources

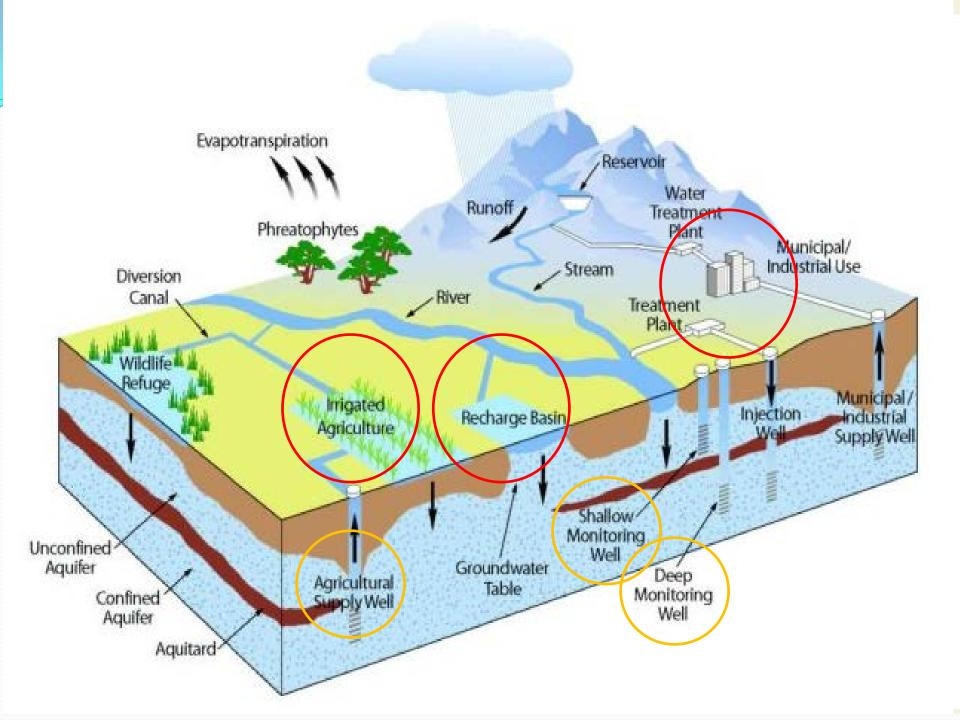


#### Basin Plan Amendment

## Action Plan for Discharges of Waste to Land

#### **Action Plan**

- Municipal, Industrial & Commercial Sources of Waste
- Recycled Water Use
- Irrigated Lands
- Regional Management / Monitoring Plan Requirements
- Identification of High Risk Areas
- Policy Statement on High Quality Water



#### Basin Plan Amendment

## Action Plan for Discharges of Waste to Land

#### **Action Plan**

- Municipal, Industrial & Commercial Sources of Waste
- Recycled Water Use
- Irrigated Lands
- Regional Management / Monitoring Plan Requirements
- Identification of High Risk Areas
- Policy Statement on High Quality Water

## Program Management

#### **Continue Program Implementation**

- Waste to land
- Cleanups
- Onsite Wastewater Treatment Systems Policy (OWTS)
- Recycled Water Permits

#### **Develop/Update Orders**

- General & Individual Orders
- Promote storm water capture & groundwater recharge zone protection
- Irrigated Lands Regulatory Program
- Require monitoring programs

#### **Project Prioritization**

- Prioritize According to Risk
- Enforcement Strategy

## Partnering Funding SGMA

#### **Partnering**

- SWRCB DWQ Policies
- ORP, DDW, DWR, DFA
- Local, State & Federal

#### **Funding**

- SWCRB SRF, Prop 1
- Adaptive management unit

#### **SGMA**

Connection to local efforts

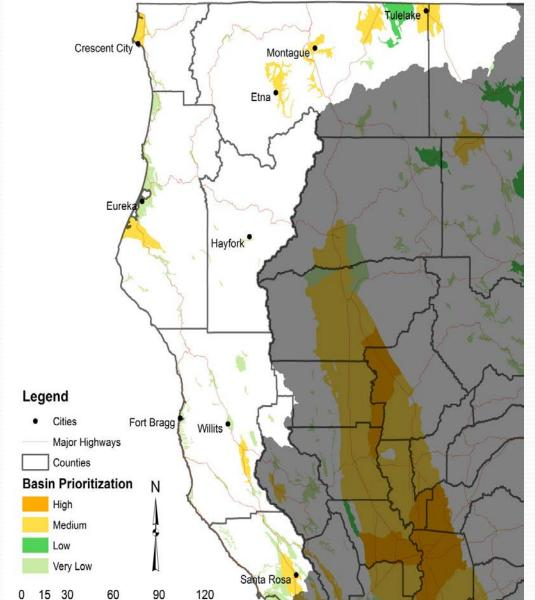








Sustainable Groundwater Management Act



California Department of Water Resources
Groundwater Information Center
Map Interface

CASGEM Groundwater Basin Prioritization

High
Medium
Low
Very Low

Medium Priority Basins of the North Coast Region:

- Shasta Valley
- Santa Rosa Plain
- Smith River Plain
- Tule Lake
- Ukiah Valley
- Eel River Valley
- Scott River Valley
- Butte Valley

#### Sustainable Groundwater Management

Management and use of groundwater in a manner that can be maintained during the planning and implementation horizon without causing undesirable results.

#### **Undesirable results**

Significant and unreasonable:













Surface Water Depletion

Reduction of Storage

Degraded Quality

Seawater

Land Intrusion Subsidence GW Levels

Lowering

## Information Request by DWR for SGMA Priority Basins

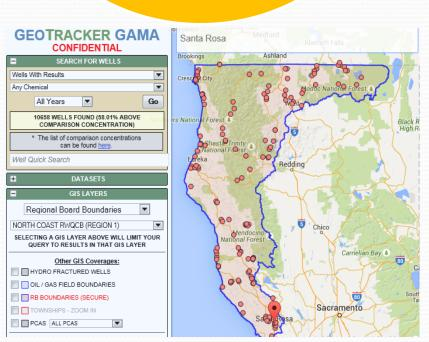
- Water Quality Impacts
- Surface Water Impacts from Groundwater uses







## Data Driven Adaptive Management



#### **GeoTracker/GAMA**

Funnel data from programs to GAMA

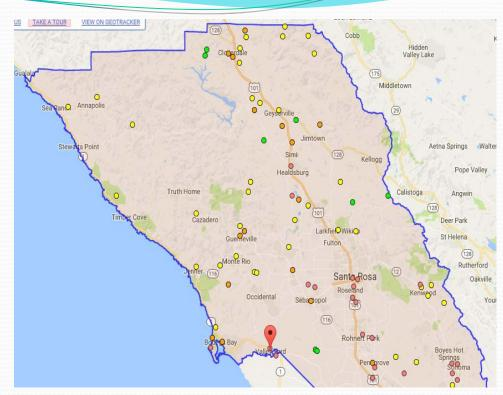
#### **Risk Assessment**

- Vulnerability
- Impairments
- Basins in Overdraft
- Trend analysis

#### **Regional Monitoring Programs**

- Russian River
- Santa Rosa Plain
- Klamath River Watershed
- Groundwater Sustainability Plans
- CA Statewide Groundwater Elevation Monitoring Program

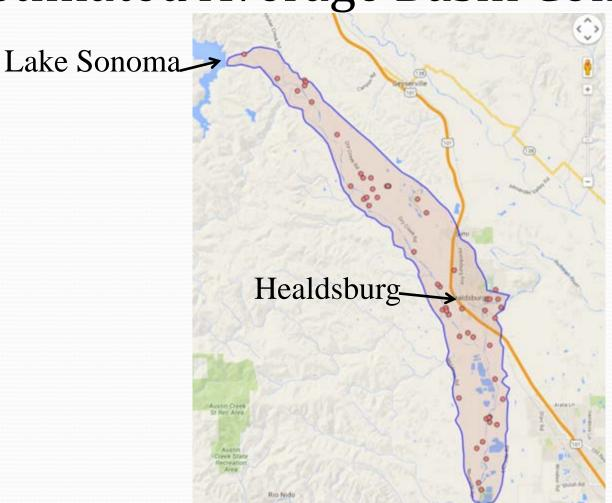
## Data Driven Adaptive Management



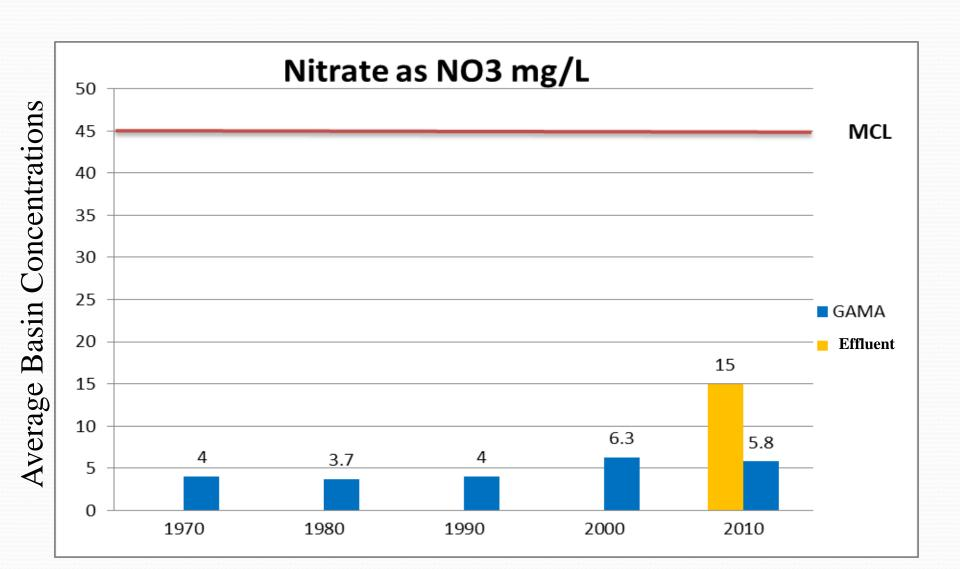
#### **Sonoma County Case Studies**

- Healdsburg Basin
- Ukiah Valley Basin
- Santa Rosa Plain
- Valley Ford Water Supply Wells

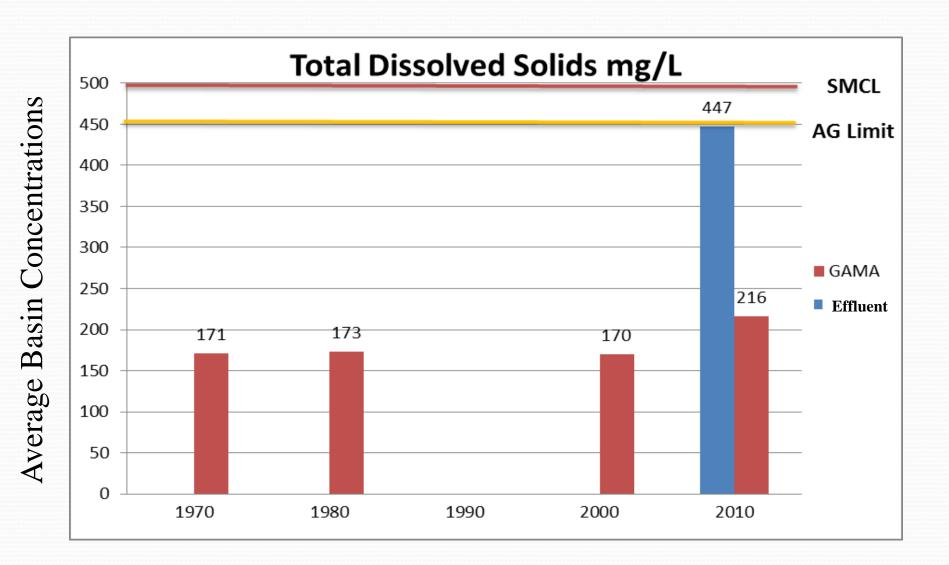
## Healdsburg Basin Water Quality Estimated Average Basin Concentrations



## Healdsburg Basin Water Quality



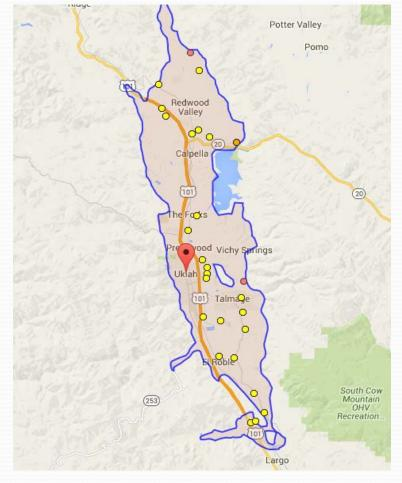
### Healdsburg Basin Water Quality



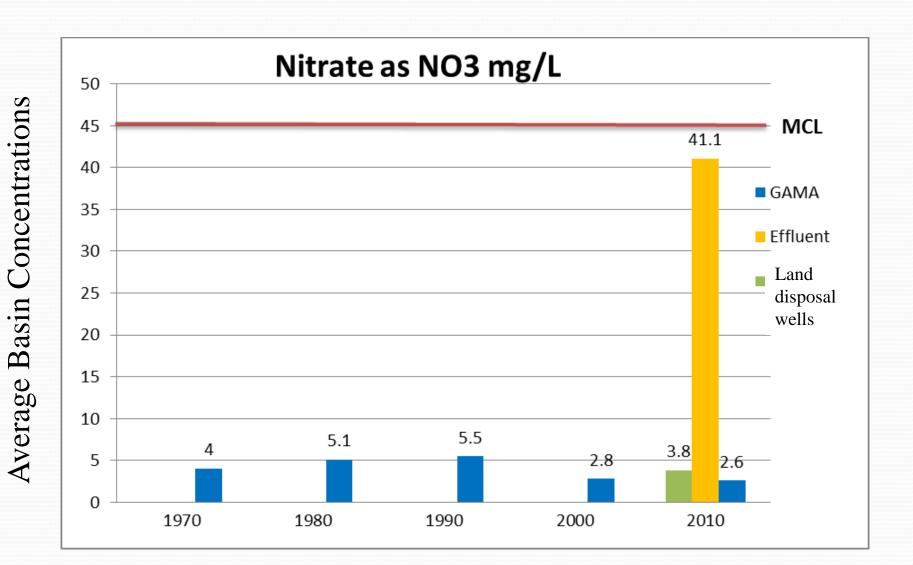
### Ukiah Valley Basin Water Quality



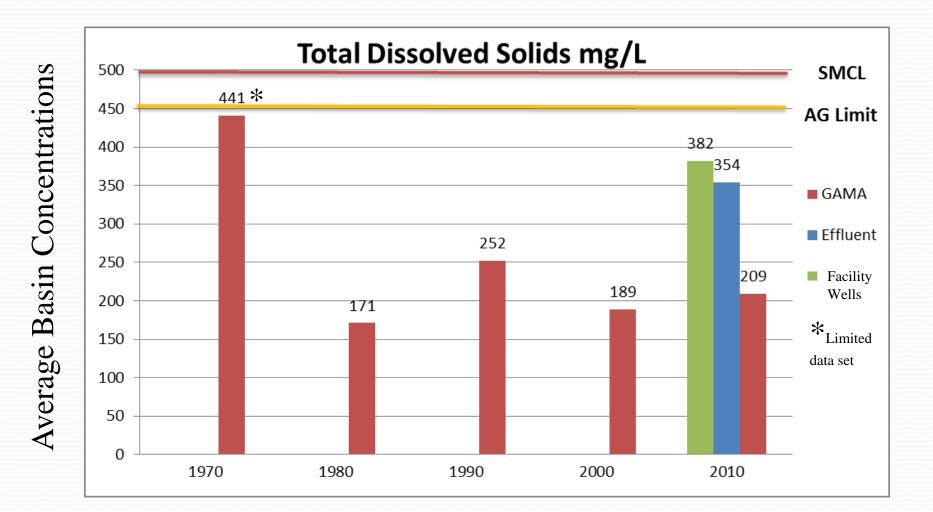
#### **Total Dissolved Solids**



### Ukiah Valley Basin Water Quality



### Ukiah Valley Basin Water Quality



## Santa Rosa Plain Basin Water Quality



Prepared in cooperation with the Sonoma County Water Agency

Hydrologic and Geochemical Characterization of the Santa Rosa Plain Watershed, Sonoma County, California

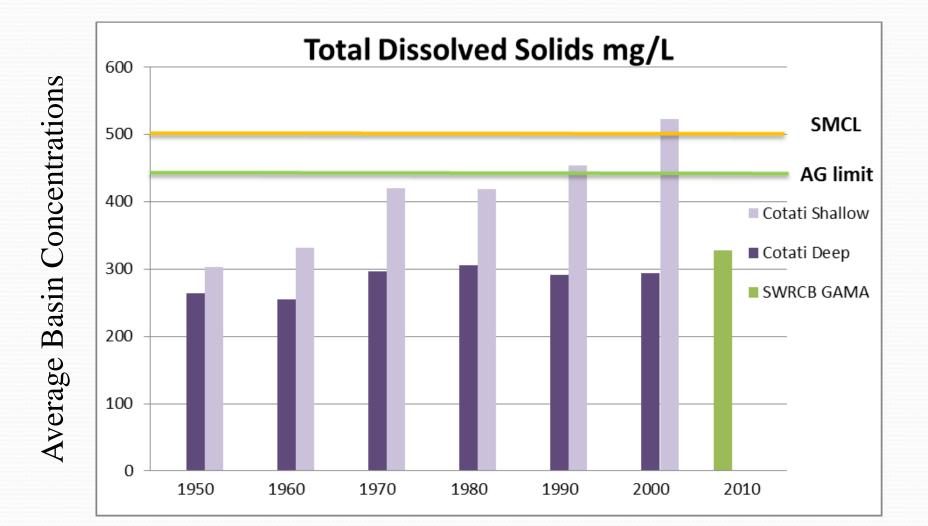


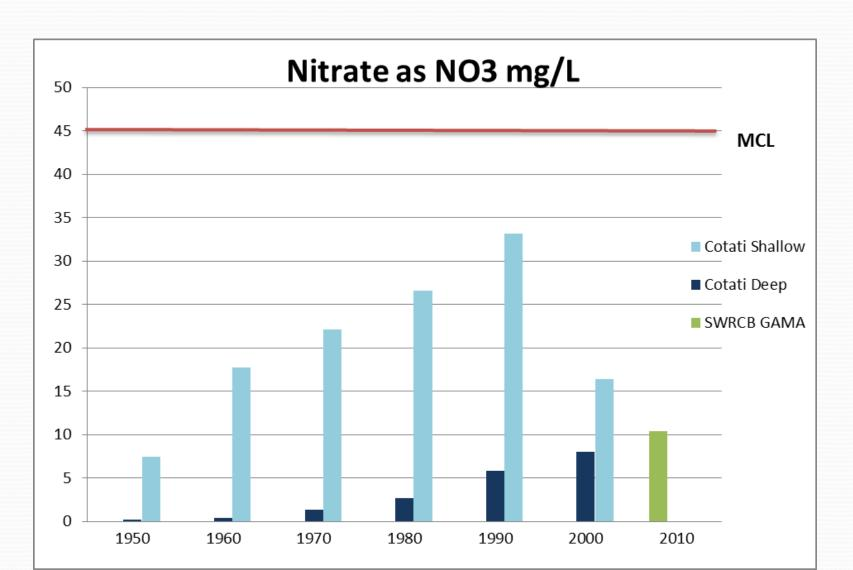
Scientific Investigations Report 2013-5118

Windsor Windsor Basin Uplands Fulton Valley ebastopo Uplands Cotati Basin Wilson Grove Rohnert Park

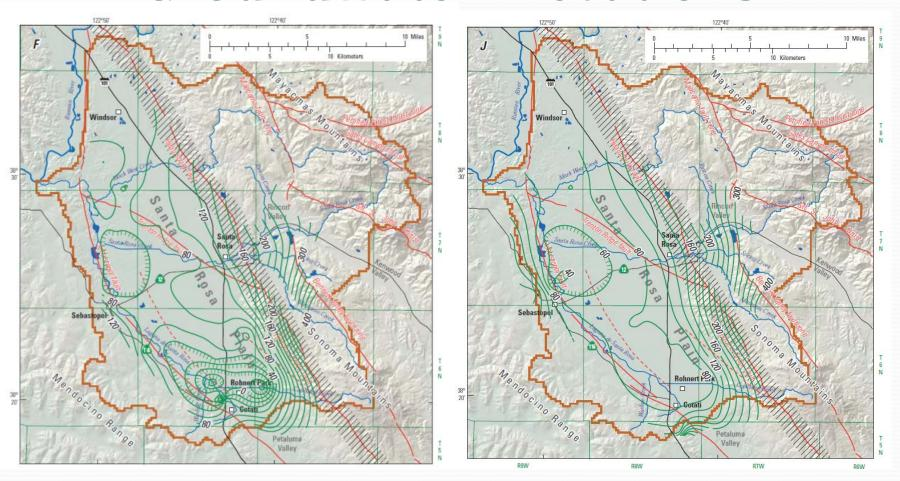
U.S. Department of the Interior U.S. Geological Survey

#### Santa Rosa Plain Cotati Sub-Basin

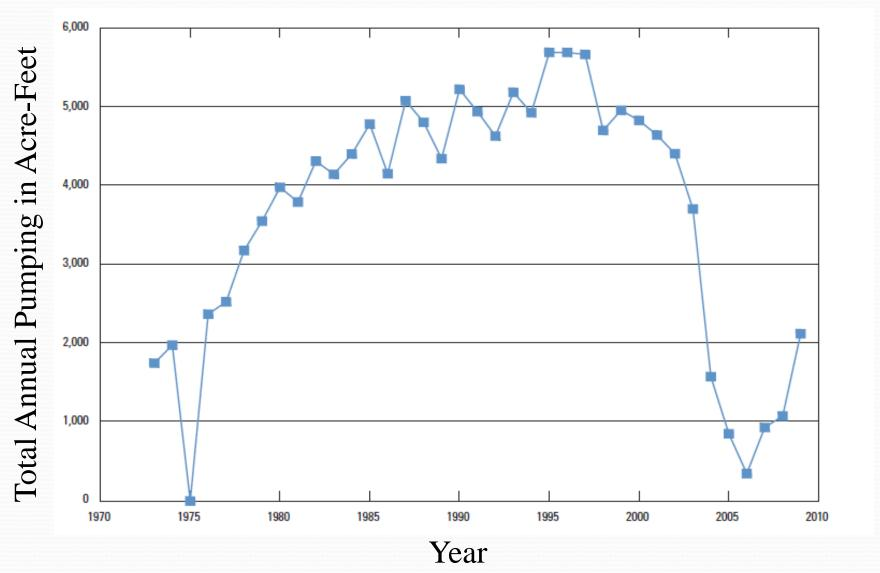




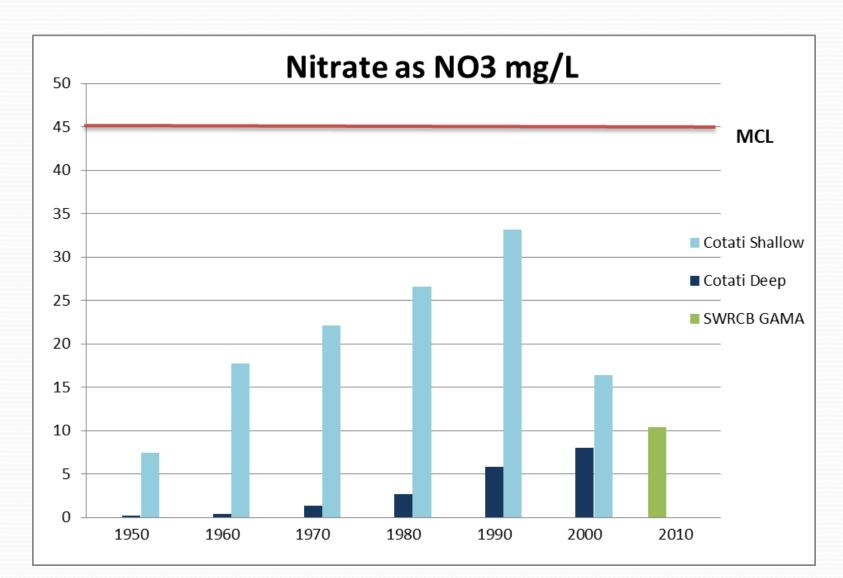
## Santa Rosa Plain Groundwater Elevations



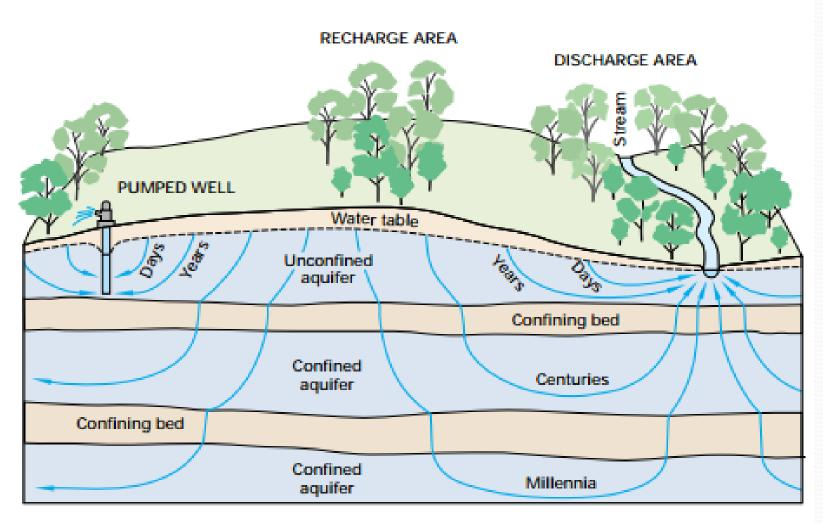
#### Groundwater Use in Rohnert Park

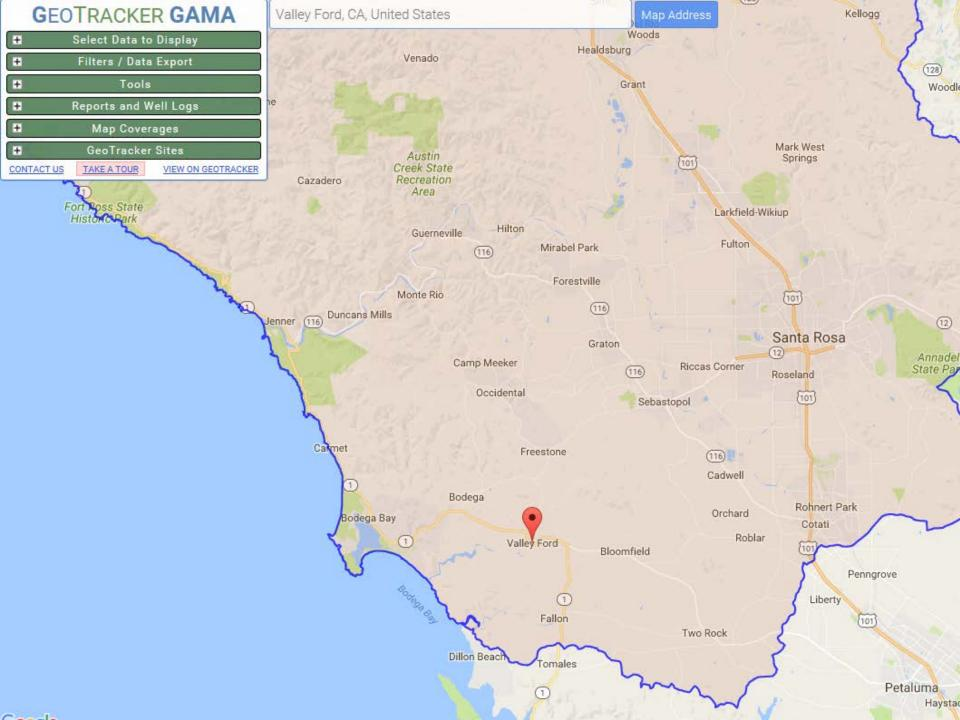


#### Santa Rosa Plain Cotati Sub-Basin

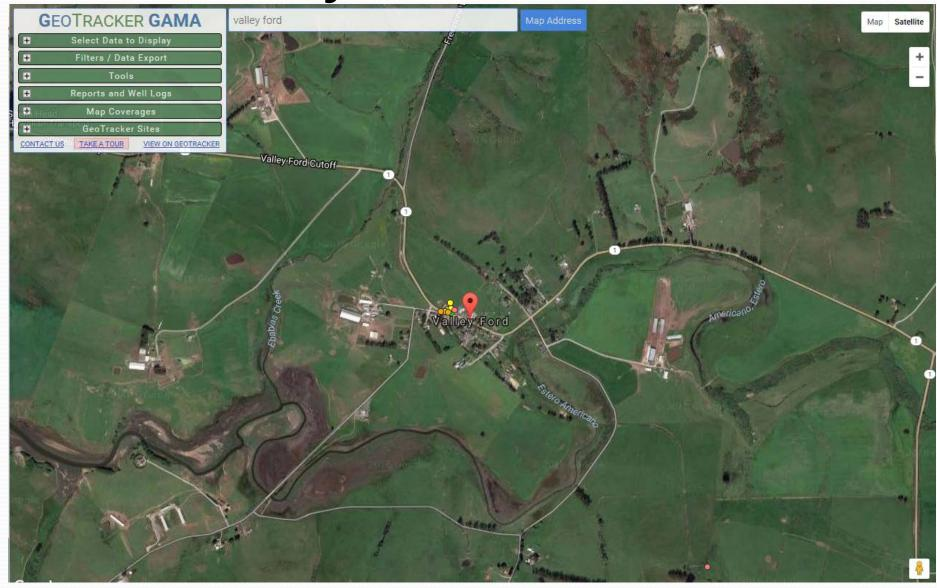


## Recharge, Discharge, Flowpaths

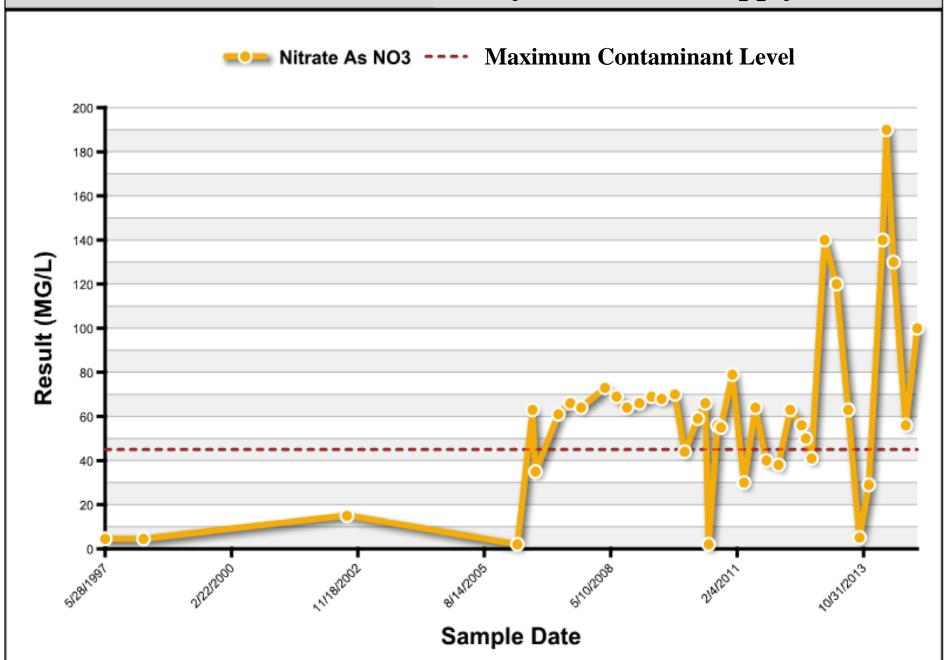




## Valley Ford - Nitrate



#### Nitrate As NO3 Results for Valley Ford Water Supply Well



## Valley Ford Water Quality

- SWRCB Report on Reliance on Contaminate Groundwater (January 2013)
- Sonoma 17 groundwater only systems
  - Mostly arsenic
  - One high nitrate
- Valley Ford Water Association
  - Nitrate MCL violations
  - Funding SDWSRF, Prop. 84 Prop 50
- CDPH (DDW) Drinking Water Source Assessment (May 2003)
  - High level of vulnerability from agricultural activities

## **Key Points**

- 1) Abundant high-quality groundwater in the North Coast Region.
- 2) Numerous statewide policies that can effect groundwater.
- 3) Groundwater Protection Strategy needed to maintain such quality to protect consumptive and environmental uses.
- 4) Basin Plan Prohibition has lead to discharges to land.
- Pollution prevent is more effective than groundwater remediation.
- 6) Priorities and actions informed by data collection and analysis.
- SGMA promotes groundwater protection and management at a local level.

### **Next Steps**

Develop a stakeholder participation plan by 2017.

 Develop a Groundwater Protection Strategy Basin Plan Amendment and Workplan by end of 2018.

 Continue to build partnerships, require groundwater monitoring, analyze available data to characterize our basins & prioritize our actions.



## GROUNDWATER

