City of Irwindale

Storm Water and Watershed Management Program Section One Programmatic Overview





5050 N. Irwindale Avnue Irwindale, CA 9106

Section One: Stormwater and Watershed Management Programs Programmatic Overview

Section	Table of Contents	
1.0	Summary	Pages 1-3
1.1	City-Specific Information	Pages 3-4
1.2	Watershed/Sub-watershed Location	Page 4
1.3	Beneficial Use Protection and TMDLs	Pages 4-5
1.4	Watershed/Sub-watershed Health	Pages 5-7
1.5	TMDL Requirements	Pages 7-8
1.6	Compliance with TMDLs and Water Quality Standards	Pages 8-9
1.7	Concerns with Watershed Management Program	Pages 9-15
1.8	Summary of Basic Changes from Previous MS4 Permit	Pages 15-17
1.9	Stormwater/Watershed Management Program Elements	Page 17
1.10	Implementation Schedule	Page 17-18
1.11	Monitoring and Reporting Program	Page 18
Appendix A	Los Angeles County MS4 Permit and Attachments	Page 19
Appendix B	Reasonable Assurance Analysis and Computer Modeling Report	Page 20

SWMP/IWMP: 06-28-14 TC - I

Stormwater and Watershed Management Programmatic Overview

1.0 **Summary**

The City of Irwindale (City) has prepared a Watershed Management-focused Stormwater Management Program Plan in accordance with Order R4-2012-0175, NPDES Permit No. CAS4001, Waste Discharge Requirements for Municipal Separate Storm Sewer System Discharges within the Coastal Watersheds of Los Angeles County, Except Those Discharges Originating from the City of Long Beach MS4 (Order or MS4 Permit). The MS4 Permit was adopted on November 12, 2012 and became effective 45 days later on December 28, 2014. The City submitted a Notice of Intent to prepare an Individual Watershed Management Program (I-WMP) Plan, prior to June 28, 2014, to address MS4 Permit requirements. The NOI was subsequently approved by the Regional Board's Executive Officer.

The purpose of the Stormwater Management Program Plan (SWMP) is twofold. First, to place the City into compliance with the current MS4 Permit through the implementation of the six (6) core programs in accordance with §40 CFR section 122.26(d)(2)(iv). The implementation of the SWMP places the City into compliance with total maximum daily loads (TMDLs) and other water quality standards while the submittal is pending approval. Second, SWMP also serves as the basis for the development of an Individual Watershed Management Program (I-WMP), which is to be submitted to the Regional Board by June 28, 2014. Until the I-WMP is finally approved by the Regional Board, the SWMP shall continue to be in effect, thereby enabling Permittees to be in compliance with TMDLs and other water quality standards.



The I-WMP is a watershed-specific SWMP that is to be shaped by enhancements (best management practices primarily)¹ determined by analyte monitoring and a Reasonable Assurance Analysis (RAA) based on Water Quality Modeling (WQM). The City has proposed to use the "peer reviewed" Los Angeles County Watershed Management Modeling System (WMMS) to determine the pollutant loads and simulate possible reductions in waste loads discharged from the City. The purpose of the RAA/WQM is to identify BMPs that are likely to meet TMDL WLAs. The RAA/WQM report is referenced in **Appendix B.**

It should be noted that there are no outfall data to demonstrate at this time that a municipal permittee is currently not meeting a TMDL waste load allocation (WLA) or, for that matter, other water quality standard (a non-TMDL needed to protect beneficial uses of receiving waters). In fact, it may take several years of monitoring at the outfall and ambient (dry weather) data collected from receiving waters, before BMPs can be prescribed.

The SWMP/IWMP is in effect a plan to develop a plan. Complicating its preparation is the absence of guidance or criteria to assure it is keeping with the Regional Board's expectations. The only instructions for preparing the SWMP/IWMP is the MS4 permit itself – a permit that in many critical places lacks clarity, and is confusing that gives rise to multiple interpretations. During the permit's development, the City, along with others, asked for clarification for proposed permit requirements in writing and during the permit's adoption hearings. The Regional Board was non-responsive to those requests. The

¹BMPs here include non-structural controls such as source controls and public education outreach and structural controls such as a wide-variety of infiltration (low impact development) controls, including regional multi-benefit controls such as spreading grounds and infiltration basins that provide for groundwater recharge and/or flood control, in addition to meeting water quality standards.



same occurred during "info-sessions" put on by Regional Board staff after the permit was adopted. During the first info-session, several cities asked Regional Board staff questions on provisions of the permit that were unclear. For example, one City asked if the Standard Urban Stormwater Mitigation Plan (SUSMP) was still a permit requirement. The Regional Board could not effectively answer this question.

The City's concern is that the SWMP/IWMP submittal may be "hit or miss" proposition that could result in its rejection simply because it did not guess right. The City hopes that the Regional Board will not summarily reject the City's SWMP/WMP and either accepts it as it is or conditionally accepts it based on revised/clarified requirements.

1.1 City-Specific Information

The **City of Irwindale** has been a permittee to the Los Angeles County MS4 program since 1993. It has been a permittee designated under the 1990, 1996, and 2001 MS4 permits.

The City is located in the northeast portion of Los Angeles County. City Hall is located at 5050 N. Irwindale Avenue, Irwindale, California, 91706 – geographic coordinates: 34.112481-117.964390. The City is 9.46 square miles in area. According to the 2010 federal census its population is slightly above 1,400 with a low population density of 150 people per square mile.

Land use breakdowns are as follows: high density residential, 0.02 per square mile; low density residential, 0.00 per square mile; commercial, 0.06 per square mile; industrial, 1.00 per square mile; public facilities, 0.07 per square mile; educational institutions, 0.00 per square mile); transportation facilities, 0.09 per square miles; mixed



urban, 0.01 per square mile; open space and recreation, 0.08 per square mile; agriculture, 0.00 per square mile; water, 0.02 per square mile.

1.2 Watershed/Sub-watershed Location

The City is situated in two watersheds: Los Angeles River and San Gabriel River. Most of the runoff from the City drains into Reach 3 of the San Gabriel River, upstream of the Whittier Narrows Spreading Grounds. A smaller portion drains into Reach 2 of the Rio Hondo, which is tributary to the Los Angeles River. Reach 2 of the Rio Hondo is located upstream of the Rio Hondo spreading grounds and is approximately 142 square miles in area. The City occupies almost 7% of this sub-watershed. Approximately 85-90% of stormwater runoff from the City will be infiltrated through the spreading grounds. 100% of the non-stormwater runoff will be infiltrated into these facilities.²

1.3 Beneficial Use Protection and TMDLs

The purpose of the MS4 permit is to protect the beneficial uses of receiving waters – in this case the Reach 2 of the Rio Hondo and Reach 3 of the San Gabriel River. Determining impairments or threatened impairments to these reaches is the 303(d) list (see Appendix B of the Monitoring and Reporting Program (MRP).

Where impairments have been determined, based on persistent exceedances of water quality standards, the federal Clean Water Act requires a TMDL, which is in effect a "super water quality standard." A TMDL may be numeric or non-numeric. TMDLs adopted by the

²Outfalls located in Reach 2 of the Rio Hondo are equipped with iron flap gates that cover the outlets. The flap gates, which are designed to open only during significant stormwater events, operate to prevent the release of non-storm water to the Rio Hondo.



_

California Regional Water Quality Control Board, Los Angeles Region (Regional Board) are numeric and are referred to as waste load allocations (WLAs). WLAs are divided into wet and dry weather and are described more fully, along with their compliance dates, in the Monitoring and Reporting Plan (MRP).

1.4 Watershed/Sub-watershed Health

Ambient water quality data generated by the Los Angeles Regional Water Quality Control Board Surface Water Ambient Monitoring Program (SWAMP) indicates that no ambient (dry weather) water quality issues exist. If this were the only criterion used to evaluate the state of the health of this sub-watershed, a strong argument could made that water quality is generally good.

According to the Council for Watershed Health (CWH), a non-profit organization specializing in water quality monitoring, water quality in the upper San Gabriel River, where in the City is situated is generally good. This conclusion is based on a five year monitoring program that began 2005 and culminated in a San Gabriel River Regional Monitoring Program 2010 Annual Report. The report concluded that:

- Nutrients and metals were consistently lower at <u>upper watershed sites</u> compared to the lower tributaries and mainstem throughout the five year period. Nutrients were greatest on the mainstem, while most metals were greatest in the lower tributaries. An exception to this was zinc which was much greater on the mainstem compared to the other sub-regions.
- There were few exceedances of dry weather Basin Plan standards for any water quality parameters measured during the period. Nitrate and ammonia were well below the thresholds and there were no exceedances of the hardness adjusted CTR for any dissolved metal, with the exception of dissolved copper which exceeded the chronic standard on one occasion



and dissolved selenium which exceeded the chronic standard on two occasions.

- When measured, organophosphorus pesticides and pyrethroids were nearly always below method detection limits.
- Toxicity was infrequent and showed no other discernable spatial pattern during the period. Of the 45 water flea (Ceriodaphnia dubia) toxicity tests conducted during the five year period, 9 showed survival or reproductive toxicity.
- Biotic conditions, as measured by the Southern California Index of Biological Integrity (So CA IBI), were best in the upper watershed and worst in the lower watershed, where lined and altered channels predominate, 70% of sites in the watershed had conditions that were below the degraded threshold during the period. Communities in the upper watershed were characterized by organisms that were pollution sensitive and exhibited a wide range of feeding strategies. In contrast, the lower watershed was dominated by more pollution tolerant organisms employing only a few feeding strategies.
- Riparian zone physical habitat conditions ranged from nearly pristine in the upper watershed to moderately and highly degraded in the channelized lower tributaries and mainstem, respectively, as measured by the California Rapid Assessment Method (CRAM).
- There was a strong relationship between the condition of the biological community and physical habitat conditions in the San Gabriel River watershed. While nutrients and metals were elevated in the lower tributaries and mainstem, they rarely exceeded protective aquatic life thresholds and did not strongly correlate with the biotic condition. This indicates that while water quality may play some role in the degradation of the biological communities in the lower watershed, the available data would suggest habitat is the key driver of the degraded physical habitat conditions observed there.



Based on the CWH's report, which is based on ambient monitoring data, the upper reaches of the San Gabriel River do not appear to reveal water quality issues or impacts on beneficial uses.

1.5 Total Maximum Daily Load Requirements (TMDLs)

The City is subject to multiple TMDLs (see Monitoring and Reporting Program). It is subject to the following: (1) bacteria, metals, and trash TMDL established for the Los Angeles River; and (2) metals and selenium for the San Gabriel River. The MRP lists each subject TMDL and waste load allocation (WLA) and compliance schedule.

The City, however, has challenged the Regional Board on the metals and trash TMDL. As mentioned, the City drains into Reach 2 of the Rio Hondo, upstream of the Rio Hondo spreading grounds, which is tributary to the Los Angeles River. Although the Regional Board's staff report on the *Total Maximum Daily Loads for Metals, Los Angeles River and Tributaries,* identifies permittees – including the City -- located in Reach 2 of the Rio Hondo as being subject – the 303(d) list does not specify Reach 2 as being impaired for any metal. If it is not on the 303(d) list, then a pollutant cannot be considered a bona fide TMDL.

One important reason why Reach 2 of Rio Hondo is not 303(d) listed for metals is its location upstream of the Rio Hondo spreading grounds. Ninety percent (90%) of runoff entering it will be treated by infiltration. It is unclear why the bacteria TMDL has been 303(d) listed for Reach 2 of the Rio Hondo given that bacteria would also be treated by infiltration. In any case, the City intends to propose the

spreading grounds as an off-site control that shall be included in its WMMS water quality model.

Trash too is not 303(d) listed for Reach 2 of the Rio Hondo, yet permittees that drain into it are subject to the trash TMDL. Nevertheless the City has installed catch basin debris inserts in catch basins hydrologically connected to Reach 2 of the Rio Hondo.

The City is also subject to the San Gabriel River metals TMDL. However, as is the case with Reach 2 of the Rio Hondo, the City, which drains into Reach 3 of the San Gabriel, is not 303(d) listed for any metal. Yet, the current MS4 permit extends TMDLs up and downstream of it as being subject to lead, copper, and selenium. This requirement is under administrative challenge.

1.6 Compliance with TMDLs and Water Quality Standards

Under the 2001 MS4 permit compliance with water quality standards (includes TMDLs) was achieved by implementing the SWMP (referred to as the Stormwater Quality Management Program), a monitoring plan, and meeting certain administrative requirements (e.g., establishing legal authority and having sufficient fiscal resources to implement the program). Should persistent exceedances of a water quality standard be detected through monitoring, a procedure referred to as the "iterative process" would be triggered. This process calls for notifying the Regional Board of the recurring exceedances, reporting BMPs that are being implemented to reduce or eliminate the pollutant causing or contributing to the exceedance, and proposing improved BMPs to accomplish the same end. If this process is followed, then no receiving water limitation violation can arise.



While the City is subject to several TMDLs and their numeric waste load allocations, it is not required to strictly comply with any of them, with the exception of the trash TMDL, until its IWMP is approved by the Regional Board. As mentioned, compliance is attained by implementing the SWMP in the interim.

1.7 Concerns with Watershed Management Program (WMP)

Permittees choosing the MS4 permit limits the iterative process (which it also refers to as the adaptive management process) in a manner that is inconsistent with State Board Water Quality Order 99-05, which determines compliance for all MS4 permits issued by all State water boards and with receiving water limitation provisions contained in Part V.A 1-4. The WMP limits the iterative process to two iterations and is limited to compliance with "interim" waste load allocations for TMDLs. This limitation is in conflict with Part V.A of the current permit, which reads as follows:

- 1. Discharges from the MS4 that cause or contribute to the violation of receiving water limitations are prohibited.
- 2. Discharges from the MS4 of storm water, or non-storm water, for which a Permittee is responsible, shall not cause or contribute to a condition of nuisance.
- 3. The Permittees shall comply with Parts V.A.1 and V.A.2 through timely implementation of control measures and other actions to reduce pollutants in the discharges in accordance with the storm water management program and its components and other requirements of this Order including any modifications. The storm water management program and its components shall be designed to achieve compliance with receiving water limitations. If exceedances of receiving water limitations persist, notwithstanding implementation of the storm water management program and its



components and other requirements of this Order, the Permittee shall assure compliance with discharge prohibitions and receiving water limitations by complying with the following procedure:

- a. Upon a determination by either the Permittee or the Regional Water Board that discharges from the MS4 are causing or contributing to an exceedance of an applicable Receiving Water Limitation, the Permittee shall promptly notify and thereafter submit an Integrated Monitoring Compliance Report (as described in the Program Reporting Requirements, Part XVIII.A.5 of the Monitoring and Reporting Program) to the Regional Water Board for approval. The Integrated Monitoring Compliance shall describe the BMPs that are currently being implemented by the Permittee and additional BMPs, including modifications to current BMPs that will be implemented to prevent or reduce any pollutants that are causing or contributing to the exceedances of receiving water limitations. Integrated Monitoring Compliance Report shall include an implementation schedule. This Integrated Compliance Report shall be incorporated in the annual Storm Water Report unless the Regional Water Board directs an earlier submittal. The Regional Water Board may require modifications to the Integrated Monitoring Compliance Report.
- b. The Permittee shall submit any modifications to the Integrated Monitoring Compliance Report required by the Regional Water Board within 30 days of notification. Within 30 days following the Regional Water Board Executive Officer's approval of the Integrated Monitoring Compliance Report, the Permittee shall revise the storm water management program and its components and monitoring program to incorporate the approved modified BMPs that have been and will be implemented, an implementation schedule, and any additional monitoring required.
- c. The Permittee shall implement the revised storm water management program and its components and monitoring program according to the approved implementation schedule.
- 4. So long as the Permittee has complied with the procedures set forth in Part V.A.3. above and is implementing the revised storm water management program and its components, the Permittee



does not have to repeat the same procedure for continuing or recurring exceedances of the same receiving water limitations unless directed by the Regional Water Board to modify current BMPs or develop additional BMPs.

During the public hearing on the adoption of the MS4 permit in November of 2012, the Regional Board's Executive Officer asserted that the conditional "safe harbor," afforded through the iterative process, applies to both WMP and EWMP options, which are supposed to be voluntary. The safe harbor, apparently, would forgive permittees in the event of pollutant exceedances detected at the outfall or receiving water through sampling and chemical analysis. However, the 9th Circuit Court of Appeal had ruled earlier that the iterative process was not a safe harbor that could forgive violations. This point was raised by environmental NGOs in their administrative petition against the current MS4 permit. This places the City in a difficult position. If the iterative process, in the form of a safe harbor, does not apply to the WMP and the City has opted for it, will it be out of compliance and subject to third party litigation. The City notes, on the other hand, that the permit and State Board Water Quality Order 99-05 entitles permittees to an iterative process when implementing a Stormwater Management Program (SWMP). Yet, the Regional Board has taken the position that the iterative process does not apply to the SWMP because the 9th Circuit said that a safe harbor does not apply to it. This represents a serious contradiction.

Further complicating matters is the duality of compliance mechanisms to meet TMDLs and water quality standards through the I-WMP which are in conflict. Section VI.C.8 of the permit says that

WMPs, including I-WMPs, are subject to an adaptive management process, which is type of iterative process that:

Permittees in each WMA shall implement an adaptive management process, every two years from the date of program approval, adapting the Watershed Management Program or EWMP to become more effective, based on, but not limited to a consideration of the following:

Progress toward achieving interim and/or final water quality-based effluent limitations and/or receiving water limitations in Part VI.E and Attachments L through R, according to established compliance schedules;

Progress toward achieving improved water quality in MS4 discharges and achieving receiving water limitations through implementation of the watershed control measures based on an evaluation of outfall-based monitoring data and receiving water monitoring data;

Achievement of interim milestones;

Re-evaluation of the water quality priorities identified for the WMA based on more recent water quality data for discharges from the MS4 and the receiving water(s) and a reassessment of sources of pollutants in MS4 discharges;

Availability of new information and data from sources other than the Permittees' monitoring program(s) within the WMA that informs the effectiveness of the actions implemented by the Permittees;

Regional Water Board recommendations; and

Recommendations for modifications to the Watershed Management Program solicited through a public participation process.

The MS4 permit goes on to say: *The adaptive management process* fulfills the requirements in Part V.A.4 to address continuing exceedances of receiving water limitations. This provision, however, conflicts with the iterative process specified under Part V.A.1-4, which as mentioned earlier is associated with the Stormwater Management Program (SWMP), not the WMP. V.A.4 specially states:



So long as the Permittee has complied with the procedures set forth in Part V.A.3. above and is implementing the revised **storm** water management program and its components, the Permittee does not have to repeat the same procedure for continuing or recurring exceedances of the same receiving water limitations unless directed by the Regional Water Board to modify current BMPs or develop additional BMPs

Thus, the adaptive management process cannot meet the V.A.4 requirement as a safe harbor to forgive continuing exceedances because of the incongruency between the WMP adaptive management process, which is not authorized, and the iterative process associated with the SWMP, which is. At the very least this inconsistency between the two provisions would render the permit unenforceable or could possibly expose permittees to third party litigation in the event exceedances are recorded at the outfall or receiving water.

The City also opposes having to comply with non-stormwater discharges based on outfall monitoring. TMDLs are divided into wet weather and dry weather waste load locations (WLAs), which are numeric targets that have been deemed necessary to restore impaired receiving waters. The City, however, objects to having to comply with dry weather WLAs for reasons it has expressed to the Regional and State Boards on numerous occasions. Dry weather discharges are non-stormwater discharges which do not require regulation to the same extent as stormwater discharges.

Federal stormwater regulations, supported by State Board water quality orders, do not require compliance with non-stormwater discharges from the MS4 (viz., the outfall). Congress, when it adopted 402(p) of the Clean Water Act in 1987, established two



standards for runoff for MS4 permits. For stormwater, 402(p)(B)(iii) of the act says that MS4 permits shall require controls to reduce the discharge of pollutants to the maximum extent practicable, including management practices, control techniques and system, design and engineering methods, and such other provisions as the Administrator or the State determines appropriate for the control of such pollutants. For non-stormwater, Congress had a different standard in mind. Under 402(p)(B)(ii), it mandated that MS4 permits shall include a requirement to effectively prohibit non-storm water into the storm sewers. Three years later, USEPA added that if non-stormwater discharges could not be prohibited they would have to be permitted, but under a permit other than an MS4 permit.

The City's most serious concern with the non-stormwater compliance with TMDLs and other water quality standards is that compliance must be absolute. If a non-stormwater WLA is not met it will be in violation. There is no iterative process that is applied to non-stormwater discharges, a point that was established in State Board order 2009-0008.

The City also opposes having to comply with non-stormwater discharges based on outfall monitoring. TMDLs are divided into wet weather and dry weather waste load locations (WLAs), which are numeric targets that have been deemed necessary to restore impaired receiving waters. The City, however, objects to having to comply with dry weather WLAs for reasons it has expressed to the Regional and State Boards on numerous occasions. Dry weather discharges are non-stormwater discharges which do not require regulation to the same extent as stormwater discharges.

Federal stormwater regulations, supported by State Board water quality orders, do not require compliance with non-stormwater discharges from the MS4 (viz., the outfall). Congress, when it adopted 402(p) of the Clean Water Act in 1987, established two standards for runoff for MS4 permits. For stormwater, 402(p)(B)(iii) of the act says that MS4 permits shall require controls to reduce the discharge of pollutants to the maximum extent practicable, including management practices, control techniques and system, design and engineering methods, and such other provisions as the Administrator or the State determines appropriate for the control of such pollutants. For non-stormwater, Congress had a different standard in mind. Under 402(p)(B)(ii), it mandated that MS4 permits shall include a requirement to effectively prohibit non-storm water into the storm Three years later, USEPA added that if non-stormwater discharges could not be prohibited they would have to be permitted, but under a permit other than an MS4 permit.

The City's most serious concern with the non-stormwater compliance with TMDLs and other water quality standards is that compliance must be absolute. If a non-stormwater WLA is not met it will be in violation. There is no iterative process that is applied to non-stormwater discharges, a point that was established in State Board order 2009-0008.

1.8 Summary of Basic Changes from Previous MS4 Permit

The City is subject to the 2012 MS4 permit, which differs from the previous MS4 permit to the following extent:

 Allows compliance through three options: (1) stormwater management program; (2) an enhanced watershed



- management program plan (EWMP); and (3) watershed management program plan (WMP).
- Requires a comprehensive intregrated monitoring program (CIMP)
- Requires a RAA achieved through Water Quality Modeling
- Eliminates the Development Planning Program and replaces it
 with the Planning and Land Development Program which
 changes thresholds for certain development/redevelopment
 categories and adds, prominently, low impact development and
 a Green Street Policy but apparently has removed,
 accidentally, the Standard Urban Stormwater Management Plan
 (SUSMP). The proposed SWMP/WMP restores the SUSMP to
 implement LID, source, and use-specific controls.
- Modifies the Development Construction Program by clarifying minimum BMPs for projects under one acre.
- Requires specific design standards to control hydromodification, which does not apply to the City because it drains into concretized conveyances.
- Amends the Illicit Connection and Discharge and Detection and Elimination (IC/ID) Program to add outfall non-stormwater monitoring to determine compliance with TMDLs and other water quality standards. The City opposes this requirement because it exceeds federal law and would make compliance with TMDL waste load allocations impossible because there is no iterative process that is applied to non-stormwater discharges.
- No significant changes to the Public Agency Program



 No significant changes to the Industrial and Commercial Facilities Program

1.9 Stormwater/Watershed Management Program Elements

Contained in the SWMP/WMP are 6 core programs required by federal stormwater regulations at CFR 40 122.26(d)(2)(iv) and are listed in the table below by section.

Section 2	Planning and Land Development/SUSMP Program
Section 3	Development Construction Program
Section 4	Illicit Connection and Detection Elimination Program
Section 5	Public Agency Program
Section 6	Industrial and Commercial Facilities Program
Section 7	Public Information Program

1.10 Implementation Schedule (Milestones)

The table below provides a schedule for implementing MRP/CIMP tasks.

Table I – Implementation Schedule

Task	Deadline Date
 Submit SWMP/IWMP, MRP/CIMF and SWMM water quality model t Regional Board 	
 Submit 6 core programs (Plannin and Land Development, Developmer Construction, Illicit Connection an Discharge Detection and Elimination Public Agency, Industrial an Commerical Inspection, and Publi Education programs 	t 2014 d



Implement SWMP/IWMP	One month after Regional
	Board approval
 Implement MRP/CIMP 	See MRP/CIMP Imple-
	mentation Schedule
Implement SWMM	At the direction of the
	Regional Board with
	consultation from the TAC
	and County of Los Angeles
	Department of Public
	Works

1.11 Monitoring and Reporting Program

The Monitoring and Report Program (MRP) is a separate MS4 permit requirement that addresses all aspects of requisite monitoring. Because the City has opted for the SWMP/WMP it is entitled to compliance with the Coordinated Integrated Monitoring Program (CIMP) which allows for extended compliance deadlines with TMDLs while the SWMP/WMP is pending approval by the Regional Board. The CIMP is submitted through MRP which is contained in a separate binder.

End Section



Appendix A

Los Angeles County MS4 Permit and Attachments



Appendix B

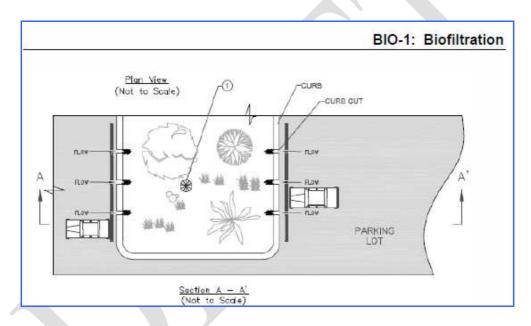
Reasonable Assurance Analysis and Computer Modeling Report



Appendix A

Standard Urban Storm Water Mitigation (SUSMP) Requirements

City of Irwindale





June 28, 2014

1.0 Summary

The Standard Urban Stormwater Mitigation Program (SUSMP) Plan effectively implements the Planning Land Use Development Program. In the 2001 Los Angeles MS4 permit subject SUSMP projects included certain new developments and redevelopments. These categories have changed slightly under the current MS4 permit. The SUSMP is also plan that informs the permittee how a subject development intends to comply with LID, source control, use-specific, and activity-specific controls, inkeeping with what the City prescribes based on its project evaluation.

The previous SUSMP Plan Guidance Manual, which was developed by the County of Los Angeles Watershed Management Division in 2000, has been updated to reflect PLDP requirements to the following extent:

- i. expanded infiltration controls that must given preference over mechanical treatment controls unless infeasible
- ii. specifying infiltration sizing criteria based on the 85th percentile (95th percentile if hydromodification is an issue) design storm
- iii. a provision for treating runoff from public and private projects that are 10,000 square feet or more in area

The SUSMP Guidance Manual is heavily based on the *Low Impact Development Standards Manual* developed by the County of Los Angeles Department of Public Works (February of 2014), which is included herein as a reference document **Appendix A-1**. The manual in effect replaces the SUSMP guidance manual the County developed over a decade ago.

A SUSMP plan must be submitted as a condition of project approval to assure that the developer/applicant conforms to the City's PLDP/SUSMP requirements (see **Appendix A-2**, **Developer SUSMP Guidelines**). The City prescribes the type of controls required for the project, but allows the developer some discretion in determining the exact type. For example, in situations where high performance vegetative controls (bio-swales and bio-filtration) are not feasible, the City will allow sub-surface retention controls. The applicant is also responsible for entering into a maintenance agreement to assure the proper functioning of the controls once installed. The City will not issue a Certificate of Occupancy (C of O) until Building and Safety has verified the installation of the controls through an inspection.

2.0 Subject New Development Projects

New development is defined as land disturbing activities and structural development, including construction or installation of a building or structure, creation of impervious surfaces and land. It includes the following subject project categories:

- i. All development projects equal to 1 acre or greater of disturbed area and adding more than 10,000 square feet of impervious surface area
- ii. Industrial parks 10,000 square feet or more of surface area
- iii. Commercial malls 10,000 square feet or more surface area
- iv. Retail gasoline outlets 5,000 square feet or more of surface area
- v. Restaurants (SIC 5812) 5,000 square feet or more of surface area
- vi. Parking lots 5,000 square feet or more of impervious surface area, or with 25 or more parking spaces

- vii. Street and road construction of 10,000 square feet or more of impervious surface area shall follow USEPA guidance
- viii. Automotive service facilities (SIC 5013, 5014, 5511, 5541, 532-7534 and 7536-7539) 5,000 square feet or more of surface area

Note that the 10 or more housing development category (single, multi-family homes, condominiums and apartments) has been eliminated. Also eliminated are one acre (soil disturbing) industrial and commercial categories. They have been replaced by industrial parks and commercial malls 10,000 square feet in area (non-soil disturbing).

3.0 Redevelopment Projects

Redevelopment continues to mean a land-disturbing activity that results in the creation, addition, or replacement of 5,000 square feet or more of impervious surface area on an already developed site. Redevelopment includes, but is not limited to the expansion of a building footprint; addition or replacement of a structure; replacement of impervious surface area that is not part of a routine maintenance activity; and land disturbing activities related to structural or impervious surfaces. It does not include routine maintenance to maintain original line and grade, hydraulic capacity, or original purpose of facility, nor does it include emergency construction activities required to immediately protect public health and safety.

Redevelopment projects include:

i. Any of the foregoing new development categories where an increase of more than 50% of impervious surface area is planned, in which case applicable SUSMP requirements shall apply to the entire project, not just to the new impervious area.

- ii. Any of the foregoing new development categories where an increase of less than 50% of impervious surface area is planned, in which case applicable SUSMP requirements shall apply only to the newly created impervious area.
- iii. Single family hillside homes, which shall only be subject to source controls, unless the City's building official determines the need for additional measures.
- iv. Projects located in or directly adjacent to, or discharging directly to an Environmentally Sensitive Area (ESA)¹ and is planned to create 2,500 square feet or more of impervious surface area.

4.0 Applicability of LID, Source, Use-Specific and Activity Specific Post Construction Controls (BMPs)

Each of the aforementioned projects may subject to multiple postconstruction controls including LID, source and use-specific controls. Activity-specific controls are limited to source controls and technology controls, depending on the activity.

5.0 Low Impact Development Controls

The City's policy is to prescribe LID controls for any of the subject new development and redevelopment projects to the extent feasible. Typical LID controls include but are not limited:

Bio-retention provides rainfall infiltration, and storage. operate to evapotranspiration and remove pollutants in and other vegetation stormwater runoff through plants appropriate to climate and soil conditions. Such controls are preferred stand alone controls for small developments and parking lots. In addition to being functional they are also aesthetically appealing. Bio-retention, if constructed properly can

¹Note: The MS4 permit uses the term "Sensitive Ecological Area" (SEA) which is the term used by the County of Los Angeles County. The previous permit used the term Environmentally Sensitive Areas (ESAs) which the City used and will continue to use. The term is effectively the same because as SEA in that it evaluates runoff impact on sensitive biological species or habitats.



provide excellent pollutant removal for sediment, nutrients, trash (through trapping), metals, bacteria, oil and grease, and organics.

- Vegetated swales are open, shallow trenches filled with low-lying vegetation covering side slopes and bottoms that collect and slowly release runoff flow to discharge points. Because vegetated swales do not have sufficient detention times their pollutant removal capability for sediment, metals, oil/grease, and organics are rated "medium," while for bacteria, nutrients, and trash are low. However, vegetated swales can be modified to allow for longer detention that would increase their performance in removing typical pollutants associated with new development and redevelopment projects.
- Vegetated buffers treat sheet flow stormwater form impervious areas or "intensive" landscaped surfaces such as golf courses and parks. Buffers slow runoff velocities to filter-out sediment and other pollutants while providing some infiltration to underlying soils wherein some remediation can occur. Typically buffers are used as pre-treatment controls in tandem with other controls with better performance capabilities. Because space is required for vegetated buffers and are only moderate in removing pollutants, they are not likely to be appropriate for most new development or redevelopment projects.
- Dry wells (includes french drains and shallow injection wells) use gravity to infiltrate stormwater runoff into the sub-surface. Pollutant removal performance for these controls relative to the aforementioned constituents is high. This control category is used where space does not allow for bio-retention.
- Infiltration chambers operate like dry wells but are of fabricated out of plastic, concrete and other materials. This control category is used where space does not allow for bio-retention.
- Infiltration trenches are long, elongated controls that are placed in ditches over porous soils, backfilled with rocks or stones, and lined with filter fabric. Stormwater runoff enters this media where it is detained and eventually infiltrates into the soil where the pollutants are remediated. Pollutant removal performance is also excellent.

- Infiltration basins are designed to infiltrate surface water through permeable soils. Their pollutant removal capability is the same for the foregoing infiltration controls. Infiltration basins are not likely to be prescribed by the City because of their space requirements and costs. However, they could be considered as an off-site control for infiltrating runoff from other parts City.
- Planter boxes are an infiltration control variant consisting of two types: (1) contained planters for planting trees, shrubs, and ground cover to be place over imperious surfaces (but are deep enough to remediate all pollutants); and (2) infiltration planters are structural landscaped reservoirs to collect, filter, and infiltration stormwater runoff to allow pollutants to settle and filterout as water percolates through the planter control and enters the sub-surface for remediation. Planter boxes are effective for infiltrating roof-top runoff from a new or replaced building where no other runoff from impervious surfaces exist.
- Porous pavement consists of a variety of materials including special asphalt, concrete (highly pervious), and a mix of various materials such as gravel, paving stones, and brick. Porous pavement/surfaces are effective for patios, driveways, parking lots, and some portions of streets. Prescription of this type of control should limited to patios and sidewalks and under limited certain circumstances to other applications. Because porous materials are not durable as conventional materials they tend to unravel under traffic and should not, be placed in traffic lanes. Further, porous materials require a high level of maintenance because the pores tend to clog easily with road dust, oil and grease, and particulate emissions from vehicles. Nevertheless, pollutant removal performance of the LID control is effective against all of the standard pollutants except sediment, bacterial, and organics.
- Unit pavers fall under the same category as above.
- Cisterns and rain barrels are appropriate for rooftops. They
 capture rainwater from the rain gutter which is then routed to a
 barrel or above/below cistern. The collected runoff can be reused
 for irrigation purposes and reduces the amount of flow to the

MS4. Pollutant removal capability for roof-top sourced pollutants is rated high for these types of controls. However, in order for them to perform properly the rainwater contained in them must be released.

A more comprehensive listing of LID controls is contained in the County's Low Impact Development Standards Manual.

6.0 LID and Street Runoff

The MS4 permit requires any new street 10,000 square feet or more in area to infiltrate runoff. This requirement applies to private streets as part of new development or redevelopment projects and public streets. The City expects this requirement to more often affect subject private developments rather than City projects. The City, which is built-out, is not expected to construct new public streets. Maintenance projects that do not result in a disturbance of original line and grade (e.g., repaving, slurry seal, etc.) are not subject.

A-3) is the basic reference source for the selection and design of controls to infiltrate street runoff. The controls focus on street-related pollutants including: sediment and other particulates: metals (copper, zinc, lead, and arsenic); and organics associated with petroleum products (oil, grease, vehicle fluids, and polyaromatic hydrocarbons). The Green Street Handbook discusses a variety of street controls including: bio-retention areas; street-side swales that run parallel to streets; pervious pavers; sidewalk trees and tree boxes; vegetated curb extensions. Other controls are now being developed by the County of Los Angeles Department of Public Works that will be incorporated in the SUSMP once they become available.

7.0 Numeric Design Standards for Sizing Controls

The MS4 permit changes the basic sizing metric for infiltration and other structural controls has changed from being volumetric and flow-based to being volumetric based only. Under the previous permit the following volumetric design options were available for sizing treatment controls:

- The 85th percentile 24-hour runoff event determined as the maximized capture storm water volume for the area, from the formula recommended in Urban Runoff Quality Management, WEF Manual of Practice No. 23/ ASCE Manual of Practice No. 87, (1998); or
- ii. The volume of annual runoff based on unit basin storage water quality volume, to achieve 80 percent or more volume treatment by the method recommended in California Stormwater Best Management Practices Handbook – Industrial/ Commercial, (1993); or
- iii. The volume of runoff produced from a 0.75 inch storm event, prior to its discharge to a storm water conveyance system; or
- iv. The volume of runoff produced from a historical-record based reference 24-hour rainfall criterion for "treatment" (0.75 inch average for the Los Angeles County area) that achieves approximately the same reduction in pollutant loads achieved by the 85th percentile 24-hour runoff event.

Developers preferred design option "iii" which was the basic standard for over a decade. Under the current MS4 permit, the preference has shifted from ¾" storm event to 85th percentile design storm. The 85th percentile design storm requires infiltration from a storm event that produces 1" to 1 ½" of runoff. Determining whether the 1" or 1 ½" volume is to be infiltrated (or treated if infiltration is not feasible) will be what isohyetal zone the project lies within (see below section 8.0).

8.0 Calculating the Stormwater Quality Design Volume

The current permit simplifies calculating the design storm by using the formula SWQDv. By complying with the SWQDv it is expected that pollutant loads in stormwater, which are typically higher during the beginning of storm events, will be significantly reduced. The County's recent LID manual provides a detailed method for calculating the design storm, from which the SWQDv is calculated, which is defined as the greater of the ³/₄", 24-hour storm event or the 85th percentile, 24-hour rain event as determined from the Los Angeles County 85th percentile precipitation isoheytal map (see 6-1 to 6-4 of the **LID Standards Manual**).

9.0 **Source Controls**

Source controls operate to prevent stormwater contact with pollutant materials and avoid illicit discharges by prohibiting them and their connections to the MS4. The table below summarizes post-construction source BMPs for project categories.

Table I – Source Controls for New Development and Redevelopment Projects

	Project Category		Post-Construction BMP	
•	Conserve Natural Areas (to the extent applicable)	•	Concentrate or cluster Development on portions of a site while leaving the remaining land in a natural undisturbed condition.	
		•	Limit clearing and grading of native vegetation at a site to the minimum amount needed to build lots, allow access, and provide fire protection.	
		•	Maximize trees and other vegetation at each site by planting additional vegetation, clustering tree areas, and promoting the use of native and/or drought tolerant plants.	



		•	Promote natural vegetation by using parking lot islands and other landscaped areas.
		•	Preserve riparian areas and wetlands.
All project categ	ories	•	Deployment of trash receptacles at high generation trash locations
	at include on-site drop inlet catch	•	No dumping messaging on on-site curb- outlet and drop-inlet catch basins
Storage of haz pollutant materia	zardous and other als	•	Store indoors or outdoors raised off the ground and covered to prevent stormwater contact
 Load docks or with industrial developments 	areas associated or commercial		Cover loading areas to prevent stormwater contact with pollutant materials transferred from vehicles or other sources to a warehouse or other enclosed structure; or design warehouse or storage building to allow direct transfer of materials from vehicles without exposure to stormwater contact
Storage of haz pollutant materia	zardous and other als	1	Store indoors or outdoors raised off the ground and covered to prevent stormwater contact
All industrial facilities	and commercial		Prohibit installation or catch basins or other on-site conveyances to the MS4 (e.g., trench drains) in areas where pollutant materials handled, stored, disposed of or transferred from a vehicle to warehouse or other building where such materials are stored
All industrial facilities	and commercial	•	Prohibit the installation of illicit connections (connections between an actual or potential source of contaminated discharges and the MS4)

industrial and commercial Repair/maintenance bays must be indoors facilities (equipped with repair or designed in such a way that do not and/or maintenance bays) allow storm water run-on or contact with storm water runoff. Design a repair/maintenance bay drainage system to capture all wash-water, leaks and spills. Connect drains to a sump for collection and disposal. Direct connection of the repair/maintenance bays to the storm drain system is prohibited. If required by local jurisdiction, obtain an Industrial Waste Discharge Permit. Install clarifier connected to the sewer system and permitted by appropriate local agency Prohibit outdoor washing of equipment or industrial and commercial facilities (equipped with vehicle impervious surfaces that have the potential equipment wash facilities) of being conveyed to the MS4 Install clarifier connected to the sewer system and permitted by appropriate local agency

10.0 **Use-Specific Controls**

This category of controls is carried over from the previous permit to reduce pollutant discharges from specific projects and activities. Projects requiring use-specific BMP controls are shown in the table below and are more particularly described in the County's LID manual.

Table II – Use-Specific BMP Controls for New and Redevelopment Projects

	Project/Activity	Post-Construction BMP	
•	Retail Gasoline Stations (RGOs) and industrial/commercial facilities equipped with fueling facilities	 Canopy over fueling island/pad Trench drain (connected to MS4) intercept runoff before reaching the fueling pad, or Grade around fueling area to prever runoff contact Indoor storage of pollutant materials or not feasible, outdoor storage under covand off the ground Installation of properly sized clarifier (ng ent r if ver



	 and water separator) connected to the municipal sewerage system and permitted by appropriate regulating agency (e.g., Sanitation District of Los Angeles County) No washing of indoor or outdoor area unless runoff is directed to a clarifier drain (cleaning of surfaces must employ damp or dry cleaning techniques) Outdoor surfaces must be free of staining, visible oil or other fluids associated with vehicle maintenance
Automotive Service Facilities (referenced above by SIC code)	 Indoor storage of pollutant materials or if not feasible, outdoor storage under cover and off the ground Installation of properly sized clarifier (oil and water separator) connected to the municipal sewerage system and permitted by appropriate regulating agency (e.g., Sanitation District of Los Angeles County) No washing of indoor or outdoor area unless runoff is directed to a clarifier drain (cleaning of surfaces must employ damp or dry cleaning techniques) Outdoor surfaces must be free of staining, visible oil or other fluids associated with vehicle maintenance
Restaurants (stand alone)	Grease trap or interceptor designed in accordance with the City's Sewer System Management Program)
Nurseries or Garden Centers	 Proper² indoor and outdoor storage of fertilizers, nutrients, herbicides, insecticides, etc.

11.0 Activity-Specific Post-Construction BMPs

Activity-specific projects are projects that require the implementation of a site-specific plan to mitigate post-development storm water for new development not requiring a Standard Urban Stormwater Mitigation Plan (SUSMP) but which may potentially have adverse impacts on post-

²Note: Proper here means storage in a manner that prevents storm water and non-storm water contact with these and pollutants that can enter the MS4 through sheet flow or through on-site catch basin.



development storm water quality, where the following project characteristic exist:

- a. Vehicle or equipment fueling areas
- b. vehicle or equipment maintenance areas, including washing and repair
- c. commercial or industrial waste handling or storage
- d. outdoor handling or storage of hazardous materials
- e. outdoor manufacturing
- f. outdoor food handling or processing
- g. outdoor animal case, confinement, or slaughter, or
- h. outdoor horticulture activities

12.0 Project Review and Condition Assignment

The City's Community Development Department is primarily responsible for reviewing development projects for SUSMP applicability, review, condition assignment, and compliance. Development projects are introduced to the Planning Division and then forwarded the Building and Safety Division for further review and verification for SUSMP applicability. If subject, the project is forwarded to the City's environmental consultant for condition assignment using a SUSMP evaluation form (see Appendix A-4). The consultant then contacts the applicant and specifies in writing the conditions, which are based on project type and location that must be met. No grading permit will be issued until the applicant has fully complied with the assigned conditions. Further, the City Engineer shall be responsible for verifying proper compliance with sizing calculations to meet design stormwater requirements. Once approved, the City Engineer shall notify the environmental consultant that the controls have been properly designed. Once the SUSMP plan submittal is approved, the applicant may begin construction. Prior to completion, the Building and Safety Division shall inspect the project to assure that requisite post-construction controls

have been properly installed. Once the inspection is completed to the satisfaction of the Building inspector the City's environmental consultant shall be notified at which time the applicant will be required to enter into a maintenance agreement with the City (see **Appendix A-5**). At this point, the consultant shall inform the Building and Safety Division that the project is in conformance, which will then issue the certification of occupancy – provided that all other City conditions are met.

13.0 SUSMP Plan

The SUSMP plan is required for all subject new development and redevelopment projects and must include the following:

- i. A site plan with standardized information requested by the city including: (1) a colorized layout of the project area showing the location of all controls (LID, source, and use specific); (3) location of any catch basins with no dumping messaging; (4) direction flow from all impervious and pervious surfaces to the MS4; (5) landscape; (6) north arrow.
- ii. A narrative section providing a project description of relevant information, including: project location (address, tract, and/or GPS coordinates); name, address, telephone number, and email address of application and project engineering; identification of whether the project is a new development or redevelopment project; project footprint, total pre-construction existing pervious and impervious area; previous land use; total post-construction impervious and pervious area; sub-watershed location; narrative explanation of the fate of runoff from the time it makes contact with surface areas (pervious and impervious); description of the LID control(s) and why it was selected; how it was sized (based

on the 85th percentile design storm and rainfall data from ISO map (supported by calculation formulas); and SUSMP plan's preparer and civil engineering certification with the requisite language:

"As the architect/engineer of record, I have selected appropriate BMPs to effectively minimize the negative impacts of this project's construction activities on storm water quality. The project owner and contractor are aware that the selected BMPs must be installed. monitored, and maintained to ensure their effectiveness. BMPs not selected for implementation are redundant or deemed not applicable to the proposed construction activity."

- iii. A grading plan to be submitted after the LID controls have been proposed and approved.
- iv. A description of any source controls and the rationale for their selection
- v. A description of use-specific controls and specification sheets (e.g., canopies for fueling facilities, trench drains to intercept runoff before reaching the fueling pad or grading around the fueling area to demonstrate runoff contact avoidance)
- vi. A maintenance agreement issued by the City specifying appropriate maintenance requirements for the types of controls prescribed

End Section

Appendix A-1

Los Angeles County Low Impact Development



Appendix A-2 Developer SUSMP Guidelines



Appendix A-3

USEPA's Municipal Handbook for Green Streets



Appendix A-4

SUSMP Evaluation and Tracking Form



Appendix A-5 Maintenance Agreement



Appendix B Reasonable Assurance Analysis

Section	Table of Contents	
1.0	Introduction	Page 1
2.0	TMDLs for Metals and Selenium San Gabriel	Pages 2-3
	River and Impaired Tributaries	
3.0	Irwindale Modeling Approach	Pages 3-4
4.0	San Gabriel River Model Simulation Analysis	Pages 5-7
5.0	Peck Road Park Lake TMDLs	Page 7
5.1	Peck Road Park Lake Nutrient TMDL	Pages 7-8
5.2	Peck Road Park Lake PCBs TMDL	Page 8
5.3	Peck Road Park Lake Chlordane TMDL	Pages 8-9
5.4	Peck Road Park Lake DDT TMDL	Page 9
5.5	Peck Road Park Lake Dieldrin TMDL	Pages 9-10
5.6	Peck Road Park Lake Trash TMDL	Page 10
6.0	Los Angeles River TMDLs	Pages 10-11
6.1	Los Angeles River Metals TMDL	Pages 11-13
6.2	Los Angeles River Bacteria TMDL	Pages 13-15
6.3	Los Angeles River Trash TMDL	Page 15
6.4	Los Angeles River Nutrients TMDL	Pages 15-16
7.0	IWMP Implementation Actions for TMDL and	Pages 16-21
	Water Quality Standards Compliance	
8.0	Conclusions	Pages 21-22

Reasonable Assurance Analysis

1.0 Introduction

This report was prepared in accordance with the March 25, 2014 guidance document Guidelines for Conducting Reasonable Assurance Analysis in a Watershed Management Program, Including an Enhanced Watershed Management Program issued by the Los Angeles Regional Water Quality Control Board staff. The report is prepared in compliance with Part VI.C.5.b.iv(5) of Waste Discharge Requirements for Municipal Separate Storm Sewer System (MS4), Discharges within the Coastal Watersheds of Los Angeles County, Order Number R4-2012-0175 (NPDES Permit Number CAS004001).

As outlined in the guidance document, one of the models listed in Table 1, List of Available Models, has been used: Loading Simulation Program in C++ (LSPC)1. The LSPC model is available from the Los Angeles County Watershed Management Modeling System (WMMS)2 website. LSPC is a watershed modeling system that includes streamlined Hydrologic Simulation Program Fortran (HSPF) algorithms for simulating hydrology, sediment, and general water quality on land as well as a simplified stream fate and transport model. LSPC model has been used frequently to simulate pollutant loading and impacts to water bodies. LSPC, in particular, has been applied widely throughout California and in other states to support TMDL development for various parameters, including a number of TMDLs developed by USEPA for water bodies in Los Angeles County. LSPC has been robustly evaluated and calibrated with local land use, weather and soils data. HSPF is a dynamic watershed model driven by time-variable weather input data that produces time series results for hydrologic and pollutant storages and fluxes. HSPF estimates the behavior of a number of watershed features such as the overland flow plane, the vadose and saturated zones, as well as in-stream components of the system, using an area-weighted or "lumped" methodology. It is capable of simulating loadings from mixed land use settings for nutrients, toxics, pathogens, metals, and sediment. In addition to predicting loadings from land uses, HSPF simulates in-stream processes that predict the fate and transport of pollutants once they reach a receiving water body.

² http://dpw.lacounty.gov/wmd/wmms/



_

¹ Tetra Tech, 2009. Loading Simulation Program in C++ (LSPC) Version 3.1

2.0 Total Maximum Daily Loads for Metals and Selenium San Gabriel River and Impaired Tributaries

Irwindale dry and wet weather discharges are subject to Waste Load Allocations (WLAs) contained in the Total Maximum Daily Loads for Metals and Selenium San Gabriel River and Impaired Tributaries, established by USEPA on March 26, 2007.

Wet Weather

Permittees are required to comply with the following grouped wet weather³ WLAs, expressed as total recoverable metals discharged to all upstream reaches and tributaries of the San Gabriel River Reach 2:

Water Body	WLA		
	Copper	Lead	Zinc
San Gabriel Reach 2		81.34 µg/L x daily storm volume (L)	
Coyote Creek	24.71 µg/L x daily storm volume (L)	96.99 µg/L x daily storm volume (L)	144.57 μg/L x daily storm volume (L)

Dry Weather

Permittees shall comply with the following grouped3 dry weather WLAs, expressed as total recoverable metals discharged to the following reaches:

Water Body	WLA	
	Copper	Selenium
San Gabriel Estuary	3.7 μg/L	
San Jose Creek Reach 1 and 2		5 μg/L

³For San Gabriel River Reach 2, wet weather TMDLs apply when the maximum daily flow of the river is equal to or greater than 260 cfs as measured at USGS station 11085000, located at the bottom of Reach 3 just above the Whittier Narrows Dam.



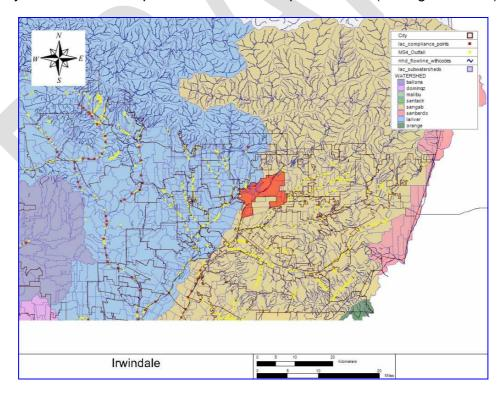
Page 2

According to Attachment A of Resolution No. 13-004, adopted by the Los Angeles Regional Water Quality Control Board (Regional Board) on June 6, 2013, the San Gabriel River TMDLs are subject to the following Implementation Plan:

Action	Date
30% of the total drainage area meeting dry-weather WLAs & 10% meeting the wet-weather WLAs	September 30, 2017
70% of the total drainage area meeting dry-weather WLAs & 35% meeting the wet-weather WLAs	September 30, 2020
100% of the total drainage area meeting dry-weather WLAs & 65% meeting the wet-weather WLAs	September 30, 2023
100% of the total drainage area meeting dry & wetweather WLAs	September 30, 2026

3.0 Irwindale Modeling Approach

The City of Irwindale occupies an area of 9.6 square miles⁴ (see figure below).

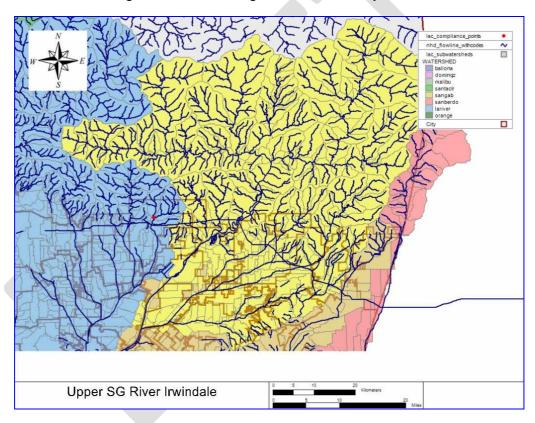


⁴ Data accessed on 04/01/2014 at http://www.ci.irwindale.ca.us/



_

Within the San Gabriel River upper watershed 15 sub-basins are surrounding or within Irwindale's municipal area with a total area of 10.06 square miles. Since there are no major changes in the profile of the urban area in the sub-basins within the city's area, it is considered that the area is homogenous and it is assumed that Irwindale has the same characteristics as the larger urban sub-watershed area that contains the city boundaries (see Model Simulation Analysis). A large area in the upper watershed is draining from the natural area of the San Gabriel Mountains and for the model run that predicts the concentrations and loads in the stream it was chosen a control outlet sub-basin 5231 that was below those major draining areas (268 sub-watersheds) including the city's area. Some sub-watersheds are no drain basins. The model selects by default all the upper sub-watersheds from that lower sub-basin establishing a default draining scheme for analysis.

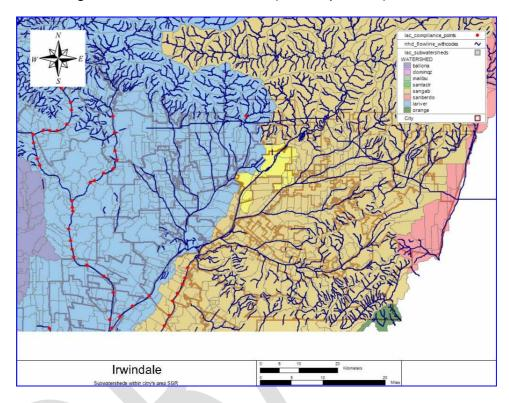


% Irwindale = Irwindale area/Sub-watershed area = 9.6/10.06 = 95.4% (see figure below)

This approach is used to determine the load contribution from the city as a percentage of the total load from the surrounding sub-watershed, which is similar to the percentage of the city area out of the total area of the sub-basins analyzed. The in-stream modeling is described below.

4.0 San Gabriel River Model Simulation Analysis

The LSPC load simulation was performed considering standard options and the data enclosed in the default database containing the standard attributes and coefficients assigned to the sub-watersheds (see map below).



The simulation run included the portion of the watershed draining through the first downstream outlet (sub-watershed 5231) that included all the 268 upper sub-watersheds used in the model simulation by default and including the municipal area draining to the portion of the stream analyzed, as shown in the pictures above. For all load simulations, the following standard values have been used:

- Model input start time: 04/01/1996, end time: 09/30/2006; time step 60 minutes
- Model output start time: 10/01/1996, end time: 09/30/2006; daily interval
- Standard model output was used, simulating long term average annual values.

[Electronic copies of the files produced by the simulations are attached to this document on a CD for review.]

The basic assumption is that in case wet weather discharges from the city comply with freshwater metal concentration allocations, then it will also comply with the

other interim metal allocations in the estuary. In addition, application of BMPs that will lead to reduction in metal loads will lead to similar reductions in the loads of the other pollutants identified in the TMDLs.

The long term simulation estimated that the City of Irwindale is predicted to comply at all times with interim WLAs. The highest dissolved concentrations predicted by the stream component of the model at the downstream outlet of sub-watershed 5231, dry and wet weather, were:

- 114 ug/l for Copper [the highest value for flows equal or less than 260 cfs (cutoff for wet weather flow in San Gabriel River Reach 2) in stream at outlet from sub-basin 5156 was 50.0 ug/l]
- 103 ug/l for Lead
- 1094.7 ug/l for Zinc.

The model also predicted that the estimated current annual average mass contributions of pollutants from the city, wet and dry weather, (based on a 94.5% share of the considered sub-basins in the model run) were:

- 201.1 lbs for Copper
- 130.8 lbs for Lead
- 2066.8 lbs for Zinc

This estimate includes loads from other entities discharging from this area, including highways, schools, industrial and construction sites, etc. that also contribute to the loads. Therefore, these estimated load values are very conservative and may overpredict the actual contribution from the city. A more accurate calculation may be performed subtracting the contribution of the other sources, which in some cases may be significant, such as in the case of freeways, from the values calculated here.

Assuming that the above values represent the baseline and based on the modeled predictions contained in the technical documents for the TMDL (*Estimated Reductions to Meet Wet-Weather Grouped Storm Water Waste Load Allocations for Coyote Creek and Tributaries*) the estimated percent reductions needed from the current baseline are:

- 77.4% for Copper or 234 lbs per year
- 21% for Lead or 27.46 lbs per year (reduction needed to achieve the allocation for SG River Reach 2)
- 74.5% for Zinc or 1539.74 lbs per year.

These reductions must be achieved by year 2026, when the final WLA requirements become mandatory. As outlined in the TMDL, it is assumed that achieving reductions in the Copper loadings will also lead to achieving similar reductions for the other constituents, such as Selenium, addressed in the TMDLs for these water bodies.

5.0 Peck Road Park Lake TMDLs

Due to the fact that runoff from the city of Irwindale flows to Peck Road Park Lake (see map below), the city is subject to WLAs contained in the Los Angeles Area Lakes TMDLs for Nitrogen, Phosphorus, Mercury, Trash, Organochlorine Pesticides and PCBs established by U.S. EPA on March 26, 2012 for Peck Road Park Lake as listed in the Los Angeles MS4 permit. There is no Implementation Plan for this TMDL adopted by the L.A. Regional Water Quality Control Board as of the date of this report.



5.1 Peck Road Park Lake Nutrient TMDL

Permittees are required to comply with the following annual mass-based allocations based on current flow conditions⁵:

⁵Measured at the point of discharge using a three-year average. The mass-based allocations are equivalent to existing concentrations of 0.076 mg/L total phosphorus as a summer average (May-September) and annual average, and 0.76 mg/L total nitrogen as a summer average (May-September) and annual average based on approved flow conditions.



Sub-watershed	Permittee	Total Phosphorus (lb-P/yr)	Total Nitrogen (lb-N/yr)
Eastern	Irwindale	496	3,487
Near Lake	Irwindale	28.2	207

5.2 Peck Road Park Lake PCBs TMDL

Irwindale and other Permittees subject to this TMDL are required to comply with the following WLAs:

Sub-watershed	Permittee	Total PCBs associated with Suspended Sediment (μg/kg dry weight)	Total PCBs in the Water Column
Eastern	Irwindale	1.29*	(ng/L) 0.17*
Near Lake	Irwindale	1.29*	0.17*

^{*}Measured at the point of discharge -- applied as an annual average.

Permittees may comply with the following alternative WLAs upon approval by the Regional Water Board Executive Officer based upon documentation that the fish tissue target of 3.6 ppb wet weight has been met for the preceding three or more years. A demonstration that the fish tissue target has been met in any given year must at a minimum include a composite sample of skin of fillets from at least five largemouth bass each measuring at least 350 mm in length. Documentation shall be submitted to the Regional Water Board and USEPA. Compliance may be demonstrated based on the alternative WLAs upon approval by the Executive Officer, so long as USEPA does not object within 60 days of receiving notice.

Sub-watershed	Permittee	Total PCBs associated with Suspended Sediment (µg/kg dry weight) ⁶	Total PCBs in the Water Column (ng/L) ⁷
Eastern	Irwindale	59.8	0.17
Near Lake	Irwindale	59.8	0.17

5.3 Peck Road Park Lake Chlordane TMDL

Permittees shall comply with the following WLAs:

⁷Measures at the point of discharge and applied as an annual average.



Page 8

⁶Measured at the point of discharge and applied as a three-year average.

Sub-watershed	Permittee	Total Chlordane Associated with Suspended Sediment (µg/kg dry weight) ⁸	Total Chlordane in the Water Column (ng/L)
Eastern	Irwindale	1.73	0.59
Near Lake	Irwindale	1.73	0.59

Permittees may comply with the following alternative WLAs upon approval by the Regional Water Board Executive Officer based upon documentation that the fish tissue target of 5.6 ppb wet weight has been met for the preceding three or more years. A demonstration that the fish tissue target has been met in any given year must at a minimum include a composite sample of skin of fillets from at least five largemouth bass each measuring at least 350 mm in length. Documentation shall be submitted to the Regional Water Board and USEPA. Compliance may be demonstrated based on the alternative WLAs upon approval by the Executive Officer, so long as USEPA does not object within 60 days of receiving notice:

Sub-watershed	Permittee	Total Chlordane Associated with Suspended Sediment (µg/kg dry weight) ⁹	Total Chlordane in the Water Column (ng/L)
Eastern	Irwindale	3.24	0.59
Near Lake	Irwindale	3.24	0.59

5.4 Peck Road Park Lake DDT TMDL

Permittees subject to this TMDL are required to comply with the following WLAs:

Sub-watershed	Permittee	Total DDT associated with Suspended Sediment ¹⁰	4-4 DDT in the Water Column (ng/L)
Eastern	Irwindale	5	0.59
Near Lake	Irwindale	5	0.59

5.5 Peck Road Park Lake Dieldrin TMDL

Permittees are required to comply with the following WLAs:

¹⁰Measured at the point of discharge and applied as an annual average.



Page 9

⁸Measured at the point of discharge and applied as an annual average.

⁹Measured at the point of discharge and applied as an annual average.

Sub-watershed	Permittee	Dieldrin associated with Suspended Sediment (µg/kg dry weight)	Dieldrin in the Water Column (ng/L)
Eastern	Irwindale	0.43	0.14
Near Lake	Irwindale	0.43	0.14

Permittees may comply with the alternative WLAs (below) upon approval by the Regional Water Board Executive Officer based upon documentation that the fish tissue target of 0.46 ppb wet weight has been met for the preceding three or more years. A demonstration that the fish tissue target has been met in any given year must at a minimum include a composite sample of skin of fillets from at least five largemouth bass each measuring at least 350 mm in length. Documentation shall be submitted to the Regional Water Board and USEPA. Compliance may be demonstrated based on the alternative WLAs upon approval by the Executive Officer, so long as USEPA does not object within 60 days of receiving notice:

Sub-watershed	Permittee	Dieldrin associated with Suspended Sediment (µg/kg dry weight) ¹¹	Dieldrin in the Water Column (ng/L) ¹²
Eastern	Irwindale	1.90	0.14
Near Lake	Irwindale	1.90	0.14

5.6 Peck Road Park Lake Trash TMDL

Permittees subject to the Peck Road Park Lake trash TMDL are subject to the following WLA:

Permittee	Trash (gal/year)
Irwindale	0

The trash TMDL for Peck Road Park Lake is USEPA adopted TMDL, which does not have an implementation plan. Further, no water quality-based effluent limitation has been established for this TMDL. Compliance, therefore, is determined by the implementation of appropriate BMPs. In the City's case this is not an issue given that it has installed catch basin debris excluder controls in 31 of its catch basins that are located in Reach 2 of the Rio Hondo – upstream of Peck Road Park Lake.

6.0 Los Angeles River TMDLs

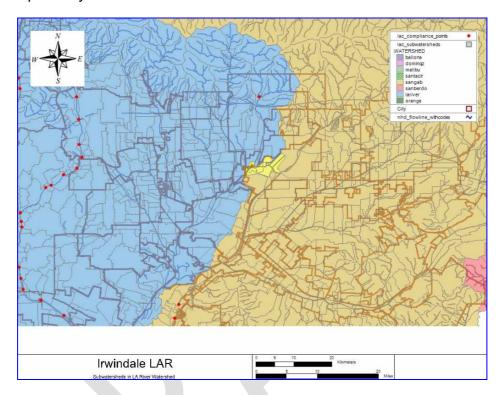
City of Irwindale runoff drains from a small municipal area of 1.6 square miles to the Los Angeles River watershed. It is subject to a number of TMDLs adopted for the Los Angeles River (see map below). The storm water control measures will be

¹²Measured at the point of discharge and applied as an annual average.



¹¹Measured at the point of discharge and applied as a three year average.

implemented throughout the entire municipal area. Therefore, the flows to the L.A. River watershed will receive the same level of controls that are applied to the San Gabriel River watershed, which should be sufficient to assure compliance with the WLAs required by the L.A. River TMDLs.



6.1 Los Angeles River Metals TMDLs

The City of Irwindale is subject to the requirements of the Los Angeles River and Tributaries Metals TMDL which has been in effect since October 29, 2008. The City is required to comply with WLAs for Reach 2, Rio Hondo, Arroyo Seco, and all contributing sub-watersheds reaches.

Dry Weather

Permittees shall comply with the grouped dry weather water quality-based effluent limitations in the table below, no later than January 11, 2024, expressed as total recoverable metals.

Water Body	Critical Flow(cfs)	Effluent Limitations Daily Maximum (kg/day)		
		Copper	Lead	Zinc
LA River Reach 2		WED* v 0 13	WED* v 0.07	
Arroyo Seco	ð. 2 6	WER* x 0.01	WER* x 0.01	

Rio Hondo Reach 2	0.50	WER* x 0.01	WER* x 0.006	WER* x 0.16

^{*}WER(s) have a default value of 1.0 unless site-specific WER(s) are approved via the Basin Plan Amendment process.

In lieu of calculating loads, Permittees may demonstrate compliance with the following concentration-based water quality-based effluent limitations during dry weather no later than January 11, 2024, expressed as total recoverable metals:

Water Body	Effluent Limitations Daily Maximum (µg total recoverable metals/L)		
	Copper	Lead	Zinc
LA River Reach 2 and Arroyo Seco	WER* x 22	WER* x 11	
Rio Hondo Reach 2	WER* x 13	WER* x 5.0	WER* x 131

^{*}WERs have a default value of 1.0 unless site-specific WERs are approved via the Basin Plan Amendment process.

Wet Weather

Permittees shall comply with the following grouped¹³ wet weather¹⁴ water quality- based effluent limitations no later than January 11, 2028, expressed as total recoverable metals discharged to all reaches of the Los Angeles River and its tributaries.

Constituent	Effluent Limitation Daily Maximum (kg/day)
Cadmium	WER* x 2.8 x 10 ⁻⁹ x daily volume (L) – 1.8
Copper	WER* x 1.5 x 10 ⁻⁸ x daily volume (L) - 9.5
Lead	WER*x 5.6 x 10 ⁻⁸ x daily volume (L) - 3.85
Zinc	WER* x 1.4 x 10 ⁻⁷ x daily volume (L) – 83

^{*}WER(s) have a default value of 1.0 unless site-specific WER(s) are approved via the Basin Plan Amendment process.

Permittees shall comply with interim and final water quality-based effluent limitations for metals discharged to the Los Angeles River and its tributaries, per the schedule below:

¹⁴Wet weather is defined as any day when the maximum daily flow in the Los Angeles River is equal to or greater than 500 cfs measured at the Wardlow gage station.



_

¹³The wet weather water quality-based effluent limitations are grouped-based and shared among all MS4 Permittees located within the drainage area.

Deadline	Total Drainage Area Served by the MS4 required to meet the water quality-based effluent limitations (%) Dry weather Wet weather		to meet the water quality-based effluent	
January 11, 2012	50	25		
January 11, 2020	75			
January 11, 2024	100 50			
January 11, 2028	100 100			

6.2 Los Angeles River Bacteria TMDL

Irwindale is subject to the requirements of the *Los Angeles River Bacteria TMDL* that has been in effect since March 23, 2012. The City is required must comply with WLAs in Rio Hondo.

Permittees are required to comply with the following grouped¹⁵ interim dry weather single sample bacteria water quality-based effluent limitations for specific river segments and tributaries as listed in the table below, according to the schedule in Table O-1, and subject to certain exclusions:

River Segment or Tributary	Daily Maximum E. coli Load (10 ⁹ MPN/Day)
Rio Hondo	2

• Receiving Water Limitations

Permittees shall comply with the following grouped¹¹ final single sample bacteria receiving water limitations for discharges to the Los Angeles River and its tributaries during dry weather according to the schedule in Table O-1, and during wet weather no later than March 23, 203

Time Period	Annual Allowable Exceedance Days of the Single Sample Objective (days)			
	Daily Sampling	Weekly Sampling		
Dry Weather	5	1		
Non-HFS ¹⁶ Water Bodies Wet Weather	15	2		

¹⁵ The interim dry weather water quality-based effluent limitations are group-based and shared among all MS4 Permittees located within the drainage area. However, the interim dry weather water quality-based effluent limitations may be distributed based on proportional drainage area, upon approval of the Regional Water Board Executive Officer.

¹⁶ HFS means high flow suspension as defined in Chapter 2 of the Basin Plan.



_

HFS Water Bodies Wet Weather	10 (not including HSF days)	2 (not including HSF days)
---------------------------------	--------------------------------	----------------------------

Permittees shall comply with the following geometric mean receiving water limitation for discharges to the Los Angeles River and its tributaries during dry weather according to the schedule in Table O-1, and during wet weather no later than March 23, 2037:

Constituent	Geometric Mean (MPN or cfu)
E. coli	126/100 mL

Permittees shall comply with the following final water quality-based effluent limitations for discharges to the Los Angeles River and its tributaries during dry weather according to the schedule in Table O-1, and during wet weather no later than March 23, 2037:

Constituent	Effluent Limitation (MPN or cfu) Daily Maximum Geometric Mean	
Constituoni		
E. coli	235/100 mL	126/100 mL

Table O-1: Los Angeles River Bacteria Implementation Schedule for Dry Weather

Implementation Action	Responsible Parties	Deadline	
SEGMENT B TRIBUTARIES (Rio Hondo and Arroyo Seco)			
First phase - Segment B Tributari	es (Rio Hondo and Arroyo Seco)		
Submit a Load Reduction Strategy (LRS) for Segment B tributaries (or submit an alternative compliance plan)	MS4 Permittees discharging to Segment B tributaries	March 23, 2016	
Complete implementation of LRS	MS4 Permittees discharging to Segment B tributaries, if using LRS	September 23, 2020	
Achieve interim (or final) water quality-based effluent limitations and submit report to Regional Water Board	MS4 Permittees discharging to Segment B tributaries, if using LRS	September 23, 2023	
Achieve final water quality-based effluent limitations or demonstrate that non-compliance is only due to upstream contributions and submit report to Regional Water Board Second phase, if necessary – S	MS4 Permittees discharging to Segment B tributaries, if using alternative compliance plan Segment B Tributaries (Rio Hondo and American Segment B Tributaries (Rio Hondo American Segment B Tributaries (Rio Ho	September 23, 2023	
Submit a new LRS	MS4 Permittees discharging to Segment B tributaries	September 23, 2024	

Complete implementation of LRS	MS4 Permittees discharging to Segment B tributaries, if using LRS	March 23, 2028
Achieve final water quality-based effluent limitations Segment B tributaries or demonstrate that non-compliance is due to upstream contributions and submit report to Regional Water Board	MS4 Permittees discharging to Segment B tributaries, if using LRS	March 23, 2030

6.3 Los Angeles River Trash TMDLs

Irwindale is subject to the requirements of the *Trash TMDL* for the Los Angeles River Watershed in effect since September 23, 2008. Permittees shall comply with interim and final water quality-based effluent limitations for trash discharged to the Los Angeles River, per the schedule below:

Los Angeles River Watershed Trash Effluent Limitations per Storm Year¹⁷ (Gallons of Uncompressed Trash)

Permittees	Baseline	2012 (30%)	2013 (20%)	2014 (10%)	2015 (3.3%)	2016 ¹⁸ (0%)
Irwindale	12352	3706	2470	1235	408	0

Los Angeles River Watershed Trash Effluent Limitations per Storm Year (Pounds of Drip-dry Trash)

Permittees	Baseline	2012 (30%)	2013 (20%)	2014 (10%)	2015 (3.3%)	2016 ¹¹ (0%)
Irwindale	17911	5373	3582	1791	591	0

6.4 Los Angeles River Nutrients TMDLs

Irwindale is subject to the requirements of the *Nitrogen Compounds and Related Effects TMDL for Los Angeles River Watershed* in effect since March 23, 2004 (see table below).

Water Body	NH ₃ -N (m	ıg/L)	NO ₃ -N (mg/L)	NO ₂ -N (mg/L)	NO ₃ -N+NO ₂ -N (mg/L)
Water Body	One-hour Average	Thirty-day Average	Thirty-day Average	Thirty-day Average	Thirty-day Average
Los Angeles Tributaries	10.1	2.3	8.0	1.0	8.0

¹⁸ Permittees shall achieve their final effluent limitation of zero trash discharge for the 2015-2016 storm year and every year thereafter



1

 $^{^{\}rm 17}$ Storm year is defined as October 1 to September 30

Based on the model prediction from the Dominguez Channel watershed run at outlet from the sub-basin 5231 (Irwindale discharges most of its runoff through the Rio Hondo) and assuming that similar loads are characteristic throughout the city area, it is reasonable to assume that similar loads are discharged to the Los Angeles River watershed. Only a small portion of the city drains to L.A. River watershed. The long term model run predicted that the highest concentration daily average value discharged at the outlet of sub-basin 5231 was 2.4 mg/L for total Nitrogen, lower than the 30-day average WLA of 8 mg/L. This highest value was predicted for all conditions modeled, wet and dry seasons of the ten year period considered. The city will continue to comply with the WLA for nitrogen compounds and due to the further implementation of BMPs in the future, it is envisioned that the city will reduce even more its load contribution.

7.0 Individual Watershed Management Program Implementation Actions for TMDL and Water Quality Standards Compliance

The **City of Irwindale** submits the programs enumerated in Table 1 as its proposed individual watershed implementation plan in order to reduce pollutants in storm water discharges so that they do not persistently exceed TMDLs and WQS as identified in the MS4. The expected reduction in pollutant loads in order to meet the TMDL targets or WQS criteria were determined through a reasonable assurance analysis using the LSPC model. Storm water control measures to be implemented for optimum effectiveness in reducing pollutants in storm water are, in addition to the Storm Water Management Program provisions of the Order, based on recommendations of a National Academy of Sciences report to the USEPA on reducing urban storm water pollution.¹⁹

The City notes that the California Water Board's Regional Bio-assessment Monitoring conducted under its Surface Ambient Water Quality Monitoring Program (SWAMP) for the period 2009 – 2013 is a more accurate assessment of the condition of the receiving waters in Southern California than TMDLs. The Regional Bio-assessment determines stream condition using multiple lines of evidence including the California Rapid Assessment Method (CRAM), benthic algae, and benthic macro invertebrate community. TMDLs on the other hand are single numerical values that are computed using hydrologic and water quality models, with very little consideration given to their inherent assumptions and uncertainties. It is also significant that the Water Board has not provided error bounds for its TMDLs and water quality criteria that are being used for compliance purposes. The single value TMDLs and water quality criteria in

¹⁹ See Stormwater Management Approaches at p. 339 in Urban Stormwater Management in the United States, National Research Council, National Academy of Sciences, 561 pp. (2009)



_

the Order thus do not take into account variations in methodologies and assumptions, which can lead to wide variability in value prediction.²⁰

The preliminary results of the Regional Bio-assessment Monitoring for the Southern California region indicate that nutrients and habitat impact from hydromodification present greater risks to stream biological health than do contaminants such as metals and pesticides.²¹ Thus the proposed IWMP constitutes an affirmative and good faith effort by the City to reduce pollutants in storm water discharges to the MS4, while at the same time meeting the intent of the Order and its provisions.

Table I: Individual Watershed Implementation Plan Summary and Metrics

IWMP Element	Description of Quantifiable Measure	Control Measures to be Implemented to Achieve Reduction	Control Measure Metric	TMDL Pollutant(s) to Be Addressed	Expected Reduction in Pollutant Load from Baseline
PIPP : Disseminate pollution prevention practices material to residents	Information Sheets and Brochures with	Will distribute PIPP materials to industry and	Number of industrial and business	Heavy Metals (Cd, Pb, Cu, Zn)	2%
	pollutant information	businesses	operators reached over a three year period	pH, CN Nutrients	5% 10%
			period	Pesticides	9%
				Pathogens,	2%
				Anthropogenic trash	N/A
PIPP: Disseminate pollution	(PSAs) on print	Participate in	Estimate of	Heavy metals	2%
prevention practices material to residents	and electronic	PSAs in watershed and	residents reached and	(Cd, Pb, Cu, Zn),	=70
to residents		other resident outreach efforts	number of electronic	Nutrients	5%
		via the web site	visitors on webpage	Pesticides,	10%
			webpage	Pathogens,	3%
				Anthropogenic trash	N/A
PAAP: Implement control measures at public agency	Number of Public Agency	Control measures to reduce flow	Number of facilities	Heavy metals (Cd, Pb, Cu,	4%
facilities to reduce pollutants in storm water runoff	facilities and cumulative land	from facilities	retrofitted and cumulative land	pH, CN	5%
iii Stoiiii watei Iuliuli	area mitigated	and permeable surfaces	area mitigated.	Nutrients	5%
		Sundces		Pesticides,	10%
				Pathogens,	5%
				Anthropogenic	N/A

²⁰ Accuracy and precision of the volume-concentration method for urban stormwater modeling, M. Park, Swamikannu, X., Stenstrom, M.K., 2009. Water Research 43, 2773- 2786.

²¹ See, Health of Streams in the South Coast Region: Preliminary Analysis of the SMC's 5 Year Survey, Presentation at the Southern California Coastal Water Research Project, Costa Mesa, CA, May 27, 2014.



21

IWMP Element	Description of Quantifiable Measure	Control Measures to be Implemented to Achieve Reduction	Control Measure Metric	TMDL Pollutant(s) to Be Addressed	Expected Reduction in Pollutant Load from Baseline
				trash	
Public DCP Activities: Implement erosion and sediment controls at sites <	Number of public construction projects where	Sediment and erosion control measures	Total number land area of small public	Heavy metals (Cd, Pb, Cu, Zn),	1%
1 acre	sediment and erosion controls are implemented		construction projects mitigated	Nutrients Anthropogenic	5% N/A
	are implemented		miligated	trash	IN/A
Public DCP Activities: 1 Acre or More (obtain	Number of public construction	Stormwater Control measures	Total number and cumulative	Heavy metals (Cd, Pb, Cu, Zn),	1%
GCSWAP coverage)	projects covered under the	to reduce pollutants during	land area of public GCASP	Pesticides	5%
	General Construction	construction and post construction	projects that are mitigated	Anthropogenic	N/A
	Activity Storm Water Permit			trash	
	(GCASWP)				
Sanitary Sewer System Preventative Maintenance (PAAP program element)	Number of miles of Sanitary Sewer System	Inspection of Sanitary Sewer for Preventive	Cumulative Number of miles of	Heavy metals (Cd, Pb, Cu, Zn),	2%
	inspected in partnership with	Maintenance	Sanitary Sewer System	pH, CN	5%
	Sewer Agency		inspected	Nutrients	5%
				Pathogens	20%
ICID (task 1): Eliminate illicit connections and eliminate illicit discharges or require	Number of miles of storm drain system	Inspection of storm drain system for illicit	Number of miles of storm drain system	Heavy metals (Cd, Pb, Cu, Zn),	2%
NPDES permit to cover the discharge (if feasible)	inspected and the number of	connections and NPDES permit	inspected, Number of illicit	pH, CN	30%
alsonarge (in issue)	referrals to the Regional Board	referrals	connections removed, and	Nutrients	5%
	for NPDES discharge		No of NPDES referrals	Pesticides	5%
	permits			Pathogens	20%
ICID (task 2): Inspect MS4 and Terminate illicit discharges to the MS4	Number of miles of storm drain system	Inspection of storm drain system to remove	Number of miles of storm drain inspected,	Heavy metals (Cd, Pb, Cu, Zn)	2%
discharges to the MO4	inspected and number of illicit	illicit discharges or to refer them for	Number of illicit discharges	pH, CN	30%
	discharges terminated	an NPDES permit	removed, and Number of	Nutrients	5%
			dischargers referred for NPDES permitting	Pesticides, Pathogens,	5% 20%
ICFP (task 1): Inspect industrial facilities subject to	Number of industrial and	Inspection of industrial facilities	No of industrial facilities	Heavy metals (Cd, Pb, Cu, Zn),	2%
GIASWP with No Exposure Certification (NEC)	commerical facilities inspected for	for no exposure	inspected for NEC and total land area	pH, CN	5%
	NEC		credited for no exposure	Nutrients	5%
				Pesticides,	5%
				Anthropogenic trash	N/A
ICFP (task 1): Inspect	Number of	Inspection of	Number of	Heavy metals	15%

IWMP Element	Description of Quantifiable Measure	Control Measures to be Implemented to Achieve Reduction	Control Measure Metric	TMDL Pollutant(s) to Be Addressed	Expected Reduction in Pollutant Load from Baseline
critical industrial facilities and specified commercial businesses)	critical industrial and commercial facilities inspected	industrial and commercial facilities for implementation of pollutant controls	industrial and commercial facilities inspected and total industrial	(Cd, Pb, Cu, Zn), pH, CN Nutrients	15% 5%
		politicalit controls	activity land area mitigated	Pesticides	15%
			area miligaleu	Pathogens	5%
				Anthropogenic trash	N/A
DCP (Private, Task 1): Implement erosion and sediment controls at sites <	Number of private construction	Sediment and erosion control measures	Total number and land area of small private	Heavy metals (Cd, Pb, Cu, Zn),	1%
1 acre	projects where	measures	construction	Nutrients	5%
	sediment/ erosion controls are implemented		projects mitigated	Anthropogenic trash	N/A
DCP (Private, Task 2): Require 1 Acre-plus projects to obtain GCASWP	Number of private construction	Stormwater Control measures to reduce	Total number and cumulative land area of	Heavy metals (Cd, Pb, Cu, Zn),	2%
coverage)	projects covered	pollutants during construction and	private GCASP projects that	pH, CN	2%
	General Construction	post construction	are mitigated	Nutrients	5%
	Activity Storm Water Permit (GCASP)			Anthropogenic trash	N/A
DCP (Private, Task 3): Conduct inspections of GCASWP-subject	Number of private construction	Inspection of private construction	Number of private construction	Heavy metals (Cd, Pb, Cu, Zn),	5%
construction sites	projects inspected for	projects for construction and	projects inspected	pH, CN	2%
	construction and post-construction	post construction controls	construction and post	Nutrients	5%
	storm water control measures, and total land area mitigated		construction SCMs and total land area mitigated	Anthropogenic trash	N/A
PLDP (task 1): Implementation of Water Quality/Flow Reduction	Number and category of water quality	Implementation of WQ/flow reduction control measures	Number and category of WQ/flow	Heavy metals (Cd, Pb, Cu, Zn)	10%
Control Measures	and/or flow reduction control	on New Develop- ment and Re-	reduction control	Nutrients,	5%
	measures implemented on	development projects	measures implemented	Pesticides,	10%
	New and Re- Development Projects, and total land area mitigated	p. 4,550	and total land area mitigated	Pathogens	10%
PLDP (task 2): Implementation of LID and Green Streets Ordinances	Number of projects subject to the LID and Green Streets	Adoption and Implementation of LID and Green Street Ordinances	Number of projects reviewed under the LID and	Heavy metals (Cd, Pb, Cu, Zn), Pathogens	5% 5%
	Ordinances		Green Streets Ordinance and		

Quantifiable Measure Measure Measure Metric Metric Metric Be Addressed Metric	IWMP Element	Description of	Control	Control	TMDL	Expected
Participation in Lake / River Enhancement and Rehabilitation Projects Lake or River Drainage Area Mitigated or Lake Shore or Riverine Length Restored		Quantifiable	Measures to be Implemented to Achieve	Measure	Pollutant(s) to	Reduction in Pollutant Load from
Drainage Area Mitigated or Lake Shore or Rever in Length Restored Cate Shore or Reverine Length Restored Shoreline Sho						
Restored	River Enhancement and	Drainage Area Mitigated or Lake Shore or Riverine Length	Mitigation of Drainage Area or	River Drainage Area Mitigated or Lake Shore or Riverine	(Cd, Pb, Cu, Zn), Nutrients	5%
Projects		Restored				IN/A
Product Substitution to eliminate pollutant generating product Product Substitution to eliminate pollutant generating product	Stormwater Mitigation	regional mitigation	Water Control	reduction in pollutant loads	(Cd, Pb, Cu, Zn),	
Product Substitution to eliminate pollutant generating product Product Substitution to eliminate pollutant generating product				stormwater		
Product Substitution to eliminate pollutant pollutant product Substitution of pollutant generating product Surface area of impervious cover removed removed Pesticides Surface area of impervious cover removed removed Pesticides PCBs 80% Impervious Cover Reduction Pesticides PCBs 80% Total area of impervious cover removed during redevelopment and street greening Pathogens Pathogens Pathogens Swartace and replace with pervious cover removed during redevelopment and street greening Total area of land purchased or preserved for conservation purposes Retrofit of Catch Basins to Catch basin inserts fitted with 5 mm mesh Installation of Full Capture Devices Installation for trash Implementation of partial capture devices Implementation of Supply of plastic						
eliminate pollutant generating product by Working with Manufacturer and Legislature by Working with Manufacturer and Cd, PB, Cu, Zn), Nutrients 5% (Cd, Pb, Cu, Zn), Nutrients 10% (Cd, Pb, Cu, Zn), Anthropogenic Ni/A anthropogenic by Working with						N/A
Impervious Cover Reduction Surface area of impervious cover removed Remove impervious cover removed Preservation of natural areas and land purchases Preservation of natural areas and land purchases Preservation of natural areas and land purchases Number of Catch basin inserts fitted with 5 mm mesh Purchase Implementation of partial capture devices Implementation of trash removal Number of Supply of plastic Adoption of Nature Anthropogenic Number of Catch basin fitted with 5 mm fitted in industrial, acapture devices Number of catch basin fitted with 5 mm fitted with 5 mm fitted with 5 mm fitted in industrial, acapture devices Number of catch basin fitted with 5 mm		pollutant	replace Product	pollutant load		25%
Impervious Cover Reduction Surface area of impervious cover removed Surfaces and replace with pervious cover removed Surfaces and reducing redevelopment and street greening Switch and			Manufacturer and			
Impervious cover removed Impervious cover removed Impervious cover removed Impervious cover removed Implementation of partial capture trash removed Implementation of trash Implementation Implementation Implementation Implementation Implementation Implementation Implementation Implementation Implemen						
replace with pervious cover redevelopment and street greening Pathogens 5% Conservation of Natural Areas Preservation of natural areas and purchases Pathogens Purchase and preservation of natural areas and purchases Number of Catch basin inserts fitted with 5 mm mesh Installation of Full Capture Devices Installation for trash Implementation of partial capture devices Implementation of Partial Capture devices Pathogens Total area of land purchased or preserved for conservation purposes Number of Catch basin inserts with 5 mm mesh Number of catch basins fitted in industrial, commercial and residential areas Installation of Full Capture Vortex units to capture trash Number of Partial capture devices Number of Partial capture devices Anthropogenic Trash Number of Vortex units of vortex units servicing high trash generating zones Number of Partial capture devices Anthropogenic Trash Nimber of Catch basins fitted with partial capture devices Number of Partial capture devices Anthropogenic Trash Number of Catch basins fitted with partial capture devices Anthropogenic Trash Nimber of Catch basins fitted with partial capture devices Anthropogenic Trash Nimber of Catch basins fitted with partial capture devices Anthropogenic Trash Nimber of Catch basins fitted with partial capture devices Anthropogenic Trash Nimber of Catch basins fitted with partial capture devices Anthropogenic Trash		impervious cover	impervious	impervious		5%
Preservation of Natural Areas Preservation of natural areas and land purchases Purchase and preservation of natural areas and land purchases Purchase and preservation of natural areas Purchase and preservation of land purchased or preserved for conservation purposes N/A			replace with	during redevelopment		
Areas Inatural areas and land purchases Inatural areas and land purchases Inatural areas Installation of Full Capture Devices Installation of trash Implementation of partial capture devices Implementation of Supply of plastic Installation of Supply of plastic Installation of Partial Capture devices Installation of Supply of plastic Installation of Number of Catch basin inserts with 5 mm mesh Installation of capture trash Installation of vortex units of partial capture devices Installation of Supply of plastic Installation of partial capture devices					Pathogens	5%
Retrofit of Catch Basins to Capture Trash Number of Catch basin inserts fitted with 5 mm mesh Installation of Full Capture Devices Installation of trash Implementation of partial capture devices Implementation of Supply of plastic Supply of plastic Number of Catch basins fitted in inserts with 5 mm mesh Number of catch basins fitted in industrial, commercial and residential areas Porticular of vortex units to capture trash Number of vortex units servicing high trash generating zones Number of catch basins fitted with partial capture devices Number of Catch basins fitted with partial capture devices Number of Number o		natural areas	preservation of	land purchased		1%
Description of Full Capture Devices Installation of trash Devices Installation of partial capture measures for trash removal Devices Dev		purchases				N/A
Installation of Full Capture Devices Installation for trash Vortex units to capture trash Vortex units Installation of vortex units Of vortex unit		basin inserts fitted with 5 mm	inserts with 5 mm	catch basins fitted in industrial, commercial and residential		N/A
Implementation of partial capture measures for trash removal Number of Partial capture devices Installation of partial capture devices Number of catch basins fitted with partial capture devices Anthropogenic Trash N/A Implementation of Supply of plastic Adoption of Number of catch basins fitted with partial capture devices Anthropogenic Trash Implementation of Supply of plastic Adoption of Number of Anthropogenic N/A	Devices Installation for			Drainage Area of vortex units servicing high trash generating		N/A
Implementation of Supply of plastic Adoption of Number of Anthropogenic N/A	capture measures for	Partial capture	partial capture devices	Number of catch basins fitted with partial capture		N/A
		Supply of plastic bags at grocery	Adoption of ordinance that		Anthropogenic Trash	N/A

IWMP Element	Description of Quantifiable Measure	Control Measures to be Implemented to Achieve Reduction	Control Measure Metric	TMDL Pollutant(s) to Be Addressed	Expected Reduction in Pollutant Load from Baseline
trash reduction	stores	prohibits distribution of plastic bags at grocery stores	affected by the ordinance		
Implementation of minimum frequency of Street trash collection	Street trash collections schedule in industrial, commercial, and residential, areas	Frequency of street trash collection	Number of annual days of street trash collection, and wet weight of trash collected in industrial, commercial, and residential areas	Anthropogenic Trash	N/A
				Tot	al
				Heavy metals (Cd, Pb, Cu, Zn)	78%
				pH ,CN	84%
				Nutrients	90%
				Pesticides	99%
				PCBs	99%
				Pathogens	99%
				Anthropogenic Trash	99%

8.0 Conclusions

The City has completed a Reasonable Assurance Analysis (RAA) for TMDL pollutants and those pollutants that may reasonably be expected to exceed ambient water quality standards in receiving waters during wet weather conditions. Facilitating the RAA is the model recommended by Los Angeles County: *Loading Simulation Program in C++ (LSPC)*. The City has also included a Draft Individual Watershed Management Plan (Draft IWMP) with tentative estimates of expected pollutant reductions from the baseline, at the end of the permit term, after the implementation of proposed storm water control measures, as its "good faith" effort to achieve pollutant reductions. Based on data generated by the "model runs," the City is expected to meet all of the TMDLs to which it is subject, with the exception of metals. Nevertheless the model reveals that 77% of the metals TMDL baselines will be achieved.

The City recognizes that in order to achieve the Regional Water Board's TMDLs for certain pollutants, drastic actions such as change in manufacturing practices, or an outright government product ban, or product substitutions -- actions that are best initiated at the State administrative level or Legislature. The costs for achieving

stringent numeric values required of the TMDLs -- albeit with little assurance of commensurate environmental benefits -- can be expected to be prohibitive. The City strongly urges the Regional Board to consider using better and more comprehensive metrics and objectives, based on the most current Regional Surface Water Ambient Program (SWAMP) Bio-assessment study, and its conclusions, when determining water quality protection priorities. Also, Water Quality and Hydrologic Models such as the LSPC have large uncertainties inherent in their mathematical construction, and while good for planning purposes, are not reliable for use as compliance tools unless the potential uncertainties are acknowledged ahead of the intended use and accommodated for when evaluating compliance.

It is expected that the City's monitoring of MS4 discharges from outfalls it owns or operates will help improve the understanding of the effectiveness of its implementation of storm water control measures. The City intends to provide updates on its progress with implementation of the IWMP in its Annual Report submittal to the Regional Water Board beginning in 2015.

End Section

Planning and Land Development Program











5050 N. Irwindale Avnue Irwindale, CA 9106

Section Two: Planning and Land Development Program

Section	Table of Contents		
2.0	Summary	Pages	1-2
2.1	New Development Redevelopment Projects Subject to PLDP	Pages	2-4
2.2	Redevelopment Projects	Pages	4-5
2.3	Activity-Specific Post-Construction BMPs	Pages	5-6
2.4	Implementation of PLDP through SUSMP	Page	6
2.5	Low Impact Development (LID)	Pages	7-8
2.6	Source Controls	Pages	8-10
2.7	Use-Specific Controls	Pages	11-12
2.8	Hydromodification	Pages	12-13
2.9	Off-site Mitigation	Page	13
2.10	Control Design Requirements	Page	13
2.11	Condition Assignment and Compliance Process	Pages	14-17
2.12	New Development/Redevelopment Effectiveness Tracking	Pages	17-18
2.13	Low Impact Development Ordinance	Page	18
2.14	Training	Page	18
2.15	Developer Information Materials	Page	19
2.16	Implementation Schedule (Milestones)	Pages	19-20
Appendix A	Standard Urban Stormwater Management Program Plan	Page	21
Appendix B	Low Impact Ordinance	Page	22

Section Two Planning and Land Development

2.0 **Summary**

Planning and Land Development Program (PLDP) is intended to replace the Development Planning Program carried over from the previous Los Angeles County MS4 permit. According to the current MS4 Permit permittees are required to implement a PLDP pursuant to Part VI.D.7.b for all new development and redevelopment projects. The purpose of the PLDP is similar to the DPP, which it is intended to replace, and is as follows:

- Lessen the water quality impacts of development by using smart growth practices such as compact development, directing development towards existing communities via infill or redevelopment, and safeguarding of environmentally sensitive areas
- Minimize the adverse impacts from storm water runoff on the biological integrity of Natural Drainage Systems and the beneficial uses of water bodies in accordance with requirements under CEQA (Cal. Pub. Resources Code § 21000 et seq.).
- Minimize the percentage of impervious surfaces on land developments by minimizing soil compaction during construction, designing projects to minimize the impervious area footprint, and employing Low Impact Development (LID) design principles to mimic predevelopment hydrology through infiltration, evapotranspiration and rainfall harvest and use.
- Maintain existing riparian buffers and enhance riparian buffers when possible.
- Minimize pollutant loadings from impervious surfaces such as roof tops, parking lots, and roadways through the use of properly designed, technically appropriate BMPs (including Source Control BMPs such as good housekeeping practices), LID Strategies, and Treatment Control BMPs.



- Properly select, design and maintain LID and Hydromodification Control BMPs to address pollutants that are likely to be generated, reduce changes to pre-development hydrology, assure long-term function, and avoid the breeding of vectors.
- Prioritize the selection of BMPs to remove storm water pollutants, reduce storm water runoff volume, and beneficially use storm water to support an integrated approach to protecting water quality and managing water resources in the following order of preference:
 - On-site infiltration, bioretention and/or rainfall harvest and use.
 - On-site biofiltration, off-site ground water replenishment, and/or off-site retrofit.

2.1 New Development/Redevelopment Projects Subject to PLDP

The PLDP revises project categories subject to LID, source controls, and other requirements carried over from Development Planning Program (DPP) requirements associated with the previous MS4 permit. It also includes LID controls for new public and private streets 10,000 or more square feet in area.

The current MS4 permit defines new development as land disturbing activities and structural development, including construction or installation of a building or structure, creation of impervious surfaces and land. It includes the following project categories:

- All development projects equal to 1 acre or greater of disturbed area and adding more than 10,000 square feet of impervious surface area
- ii. Industrial parks 10,000 square feet or more of surface area
- iii. Commercial malls 10,000 square feet or more surface area
- iv. Retail gasoline outlets 5,000 square feet or more of surface area
- v. Restaurants (SIC 5812) 5,000 square feet or more of surface area



- vi. Parking lots 5,000 square feet or more of impervious surface area, or with 25 or more parking spaces
- vii. Street and road construction of 10,000 square feet or more of impervious surface area shall follow USEPA guidance
- viii. Automotive service facilities (SIC 5013, 5014, 5511, 5541, 7532-7534 and 7536-7539) 5,000 square feet or more of surface area
 - ix. Projects located in or directly adjacent to, or discharging directly to a Significant Ecological Area (SEA), where the development will:
 - a. discharge storm water runoff that is likely to impact a sensitive
 - b. biological species or habitat; and create 2,500 square feet or more of impervious surface area
- x. Redevelopment projects in subject categories that meet redevelopment thresholds identified in Part VI.D.6.b.ii (Redevelopment Projects) 2.2 below.
- xi. Single-family hillside homes requiring only¹:
 - a. Conservation of natural areas
 - b. Protection of slopes and channels
 - c. Application of storm drain system stenciling and signage
 - d. Diversion of roof runoff to vegetated areas before discharge unless the diversion would result in slope instability
 - e. Direction surface flow to vegetated areas before discharge unless the diversion would result in slope instability

Note that the 10 or more housing development category (single, multi-family homes, condominiums and apartments) has been eliminated. Also eliminated are one acre (soil disturbing) industrial and commercial categories. They have been replaced by industrial parks and commercial malls 10,000 square feet in area (non-soil disturbing). However, if a development project that is expected to disturb one acre of soil and add

¹No LID controls may be required because of the potential of slope failure.



_

10,000 square feet of impervious surface happens to be a housing development it would be a subject project.

2.2 Redevelopment Projects

Redevelopment continues to mean a land-disturbing activity that results in the creation, addition, or replacement of 5,000 square feet or more of impervious surface area on an already developed site. Redevelopment includes, but is not limited to the expansion of a building footprint; addition or replacement of a structure; replacement of impervious surface area that is not part of a routine maintenance activity; and land disturbing activities related to structural or impervious surfaces. It does not include routine maintenance to maintain original line and grade, hydraulic capacity, or original purpose of facility, nor does it include emergency construction activities required to immediately protect public health and safety.

Redevelopment projects include:

- i. Any of the foregoing new development categories where an increase of more than 50% of impervious surface area is planned, in which case applicable SUSMP requirements shall apply to the entire project, not just to the new impervious area
- ii. Any of the foregoing new development categories where an increase of less than 50% of impervious surface area is planned, in which case applicable SUSMP requirements shall apply only to the newly created impervious area
- iii. Single family hillside homes, which shall only be subject to source controls, unless the City's building official determines the need for additional measures

iv. Projects located in or directly adjacent to, or discharging directly to an Environmentally Sensitive Area (ESA)² and is planned to create 2,500 square feet or more of impervious surface area

2.3 Activity-Specific Post-Construction BMPs

Activity-specific projects are projects that require the implementation of a site-specific plan to mitigate post-development storm water from a new development or redevelopment associated with a specific characteristic that has the potential to pollute stormwater or non-stormwater runoff. Single or multiple activities are not covered under a **Standard Urban Stormwater Mitigation Plan** (SUSMP) because it is only applicable to certain project categories. For example, a municipal corporate yard adding a fueling station ordinarily would not trigger a SUSMP because such facilities are not SUSMP subject unless one acre of soil is disturbed and adds 10,000 square feet of surface area. Thus, it is important to identify the pollution generating activity and prescribe appropriate post-construction controls. Site-specific activities that trigger post-construction BMPs include the following:

- a. Vehicle or equipment fueling areas
- b. vehicle or equipment maintenance areas, including washing and repair
- c. commercial or industrial waste handling or storage
- d. outdoor handling or storage of hazardous materials
- e. outdoor manufacturing
- f. outdoor food handling or processing
- g. outdoor animal case, confinement, or slaughter, or
- h. outdoor horticulture activities

²Note: The MS4 permit uses the term "Sensitive Ecological Area" (SEA) which is the term used by the County of Los Angeles County. The previous permit used the term Environmentally Sensitive Areas (ESAs) which the City used and will continue to use. The term is effectively the same because as SEA in that it evaluates runoff impact on sensitive biological species or habitats.



2.

Site characteristic "a" will require fueling-related BMPs while "b" will require covered and enclosed equipment maintenances from which runoff cannot be discharged to the MS4 (which may require a sewer-connected clarifier if infeasible).

2.4 Implementation of PLDP through SUSMP

The City will implement the PLDP to achieve its foregoing purposes SUSMP. Although the current permit does not specifically through the state that the PLDP is to be implemented through the SUSMP (see Appendix A at the end of this section), Regional Board staff has interpreted the permit to mean that SUSMP provisions are in effect. The SUSMP offers several advantages. To begin with, many developers in Los Angeles County are accustomed to the SUSMP. The SUSMP has been the instrument for implementing Development Planning requirements required under the previous permit (from 2002 to present). The SUSMP not only implements post-construction runoff mitigation control requirements, source controls, and use-specific structural and nonstructural BMPs, but also provides a predictable and standardized plan developers can use to report compliance to permittees. Further, it can easily be revised to implement PLDP requirements under the current MS4 permit.

Standard Urban
Stormwater Mitigation
Program

Low Impact
Development

Source Controls

Use Specific
Controls

IRWINDALE

SWMP/IWMP/PLDP: 06/28/14

Section Two - Page 6

2.5 Low Impact Development (LID)

LID is the center piece for the PLDP. As mentioned, LID is not new to the City. Starting in 2006, and at the behest of the Regional Board, the City began "preferring" infiltration controls over mechanical treatment controls to meet post-construction runoff pollution mitigation controls for subject new development and redevelopment projects through the Development Planning/SUSMP program.

Prior to Regional Board's policy shift to infiltration controls, the City allowed developers to select from a menu of mechanical treatment and infiltration BMPs. Because treatment controls -- particularly the relatively inexpensive catch basin inserts -- were an option developers opted routinely opted them over infiltration controls. However, as it was discovered, catch basin inserts proved to be poor performers in removing certain pollutants. Because inserts require a high level of maintenance (viz., changing filters sometimes as often as after one storm event), they often became sources of pollution rather than effective pollution mitigation measures.

Typically, the City has accepted a variety of infiltration controls specific to project types. Some included vegetation, which is the preferred to type, coupled with pre and post-treatment controls (typically catch basin inserts). The inserts that were used for pre-treatment were placed in vegetated areas that were prone to generating sediment that could compromise the performance of the vegetation. On occasion, the City allowed the use of inserts for post-treatment of runoff from vegetated areas which allowed for the release of overflow and operated to trap sediment. Also accepted were french drain variants and sub-surface retention

systems that are used when vegetative controls are impractical because of space limitations.

Since 2006 LID controls have increased. Many of them are described in the Low Impact Development (LID) manual developed by Los Angeles County (see **SUSMP Appendix A-1**). The City intends to use this LID manual as one of several resources to facilitate developer compliance with LID controls prescribed by the City. The City also reserves the right under its land use discretion to prescribe LID controls that it feels are necessary and appropriate to new and redevelopment projects as opposed to allowing developers to select their own. The City is also committed to use USEPA's Green Street Guidance: *Managing Wet Weather with Green Infrastructure Municipal Handbook, Green Streets, (EPA-833-F-08-009)* (see **SUSMP Appendix A-2** at the end of this section).

The PLDP appears to prefer bio-retention and bio-swales infiltration controls. The City, as matter of practice, has preferred vegetative controls over other types of infiltration controls (e.g., sub-surface infiltration chambers). Vegetative controls addressing a variety of pollutants (oil, grease, nutrients, and metals) and are very effective in their pollutant removal capabilities. Beyond this, vegetative controls enhance the appearance of projects and contribute to meeting landscaping requirements. The **SUSMP** appendix provides more detail on vegetative and non-vegetative infiltration controls and mechanical treatment controls.

2.6 **Source Controls**

Source controls are pollution prevention measures that prevent stormwater and non-storm water contact with pollutant materials which would otherwise be transported to the MS4. Source controls fall under two



categories: (1) mandatory minimum controls (catch basin stenciling with no dumping message and properly designed trash enclosures; (2) activity specific controls (preventing ground-traveling runoff and rainfall contact with pollutant materials stored outdoors, covering or enclosing warehouses or other structures where pollutant materials are transferred from vehicles to loading areas; and (3) illicit discharge/connection prohibition. The **SUSMP** appendix provides detailed information on source controls and their applicability to certain projects. The table below summarizes post-construction source control requirements for each specific project category.

Table II – Source Controls for New Development and Redevelopment Projects

Project Category	Post-Construction BMP
All project categories	 Deployment of trash receptacles at high generation trash locations
All project categories (to the extent applicable)	 Concentrate or cluster Development on portions of a site while leaving the remaining land in a natural undisturbed condition.
	 Limit clearing and grading of native vegetation at a site to the minimum amount needed to build lots, allow access, and provide fire protection.
	 Maximize trees and other vegetation at each site by planting additional vegetation, clustering tree areas, and promoting the use of native and/or drought tolerant plants.
	 Promote natural vegetation by using parking lot islands and other landscaped areas.



	Preserve riparian areas and wetlands.
 All projects that include on-site curb outlet or drop inlet catch basins 	
 Storage of hazardous and othe pollutant materials 	Store indoors or outdoors raised off the ground and covered to prevent stormwater contact
Loading docks or areas associated with industrial o commercial developments	The second secon
Storage of hazardous and othe pollutant materials	Store indoors or outdoors raised off the ground and covered to prevent stormwater contact
All industrial and commercial facilities	Prohibit installation or catch basins or other on-site conveyances to the MS4 (e.g., trench drains) in areas where pollutant materials are handled, stored, disposed of or transferred from a vehicle to a warehouse or other building where such materials are stored
All industrial and commercial facilities	Prohibit installation or catch basins or other on-site conveyances to the MS4 (e.g., trench drains) in areas where pollutant materials handled, stored, disposed of or transferred from a vehicle to warehouse or other building where such materials are stored to provide accidental discharges to the MS4
All industrial and commercial facilities	



2.7 **Use-Specific Controls**

This category of controls is carried over from the previous permit to reduce pollutant discharges from specific projects and activities. Projects requiring use-specific BMP controls are shown in the table below and are more particularly described in the **SUSMP** appendix.

Table III – Use-Specific BMP Controls for New and Redevelopment Projects

	Project/Activity	Post-Construction BMP
•	Retail Gasoline Stations (RGOs) and industrial/commercial facilities equipped with fueling facilities	 Canopy over fueling island/pad Trench drain (connected to MS4) to intercept runoff before reaching the fueling pad, or Grade around fueling area to prevent runoff contact Indoor storage of pollutant materials or if not feasible, outdoor storage under cover and off the ground Installation of properly sized clarifier (oil and water separator) connected to the municipal sewerage system and permitted by appropriate regulating agency (e.g., Sanitation District of Los Angeles County) No washing of indoor or outdoor area unless runoff is directed to a clarifier drain (cleaning of surfaces must employ damp or dry cleaning techniques) Outdoor surfaces must be free of staining, visible oil or other fluids associated with vehicle maintenance
•	Automotive Service Facilities (referenced above by SIC code)	 Indoor storage of pollutant materials or if not feasible, outdoor storage under cover and off the ground Installation of properly sized



	clarifier (oil and water separator) connected to the municipal sewerage system and permitted by appropriate regulating agency (e.g., Sanitation District of Los Angeles County) No washing of indoor or outdoor area unless runoff is directed to a clarifier drain (cleaning of surfaces must employ damp or dry cleaning techniques) Outdoor surfaces must be free of staining, visible oil or other fluids associated with vehicle mainten- ance
Restaurants (stand alone)	 Grease trap or interceptor designed in accordance with the City's Sewer System Management Program)
Nurseries or Garden Centers	 Proper³ indoor and outdoor storage of fertilizers, nutrients, herbicides, insecticides, etc.

2.8 Hydromodification

Hydromodification evolved from the peak flow requirements under the previous MS4 permit that were intended to prevent stream-bank erosion. The requirement was to present pre-construction peak-flow from exceeding post-construction peak flow, based on flow ("Q") or runoff coefficient ("C"). However, neither peak flow nor hydromodification (which is achieved by requiring post-construction controls designed to meet a 95th percentile design standard) is an issue for the City because both of its subwatersheds drain into concretized flood control channels and subsequently flow into spreading grounds. Nevertheless, the City intends to require

³Note: Proper here means storage in a manner that prevents storm water and non-storm water contact with these and pollutants that can enter the MS4 through sheet flow or through on-site catch basin.



SWMP/IWMP/PLDP: 06/28/14

peak flow be maintained at pre-construction levels as a means of maximizing impervious areas.

2.9 Off-site Mitigation

The City does not plan to opt for off-site mitigation for purposes of off or on-site ground infiltration. As mentioned above, the City's two subwatersheds (Reach 2 of the Rio Hondo and the Whittier Narrows Spreading Grounds) operate to infiltrate both non-stormwater (100%) and stormwater runoff (approximately 95%).

2.10 Control Design Requirements

Typically, LID controls shall be designed to meet the 85th percentile infiltration requirement (see SUSMP Appendix). However, in the event infiltration at any rate is feasible, the City will prescribe mechanical treatment controls that meet the benchmarks for new and redevelopment projects indicated in the table below.

Table IV – Benchmarks for New and Redevelopment Treatment Controls
Conventional Pollutants

Pollutant	Suspended Solids-mg/l	Total P mg/l	Total N mg/l	TKN mg/l	
Effluent	14	0.13	1.28	1.09	
Concentration					

Metals

Pollutant	Total Cd ug/l	Total Cu ug/l	Total Cr ug/l	Total Pb ug/l	Total Zn u/l	
Effluent Concentration	0.3	6	2.8	2.5	23	



2.11 Condition Assignment and Compliance Process

SUSMP requirements are determined shortly after a subject project is introduced to the City through the Planning Department or the Building and Safety Department. The first step is to determine if the project is subject. This is done by using a check list for new development and redevelopment projects. If the project is "tagged" as subject, the City notifies the development applicant that it must comply with SUSMP requirements, the extent to which will depend on the category of the new development or redevelopment and what the project is proposing specifically.

Subject SUSMP Project Categories – New Development

All development projects equal to 1 acre or greater of disturbed area and adding more than 10,000 square feet of impervious surface area (includes housing developments as well)
Industrial parks 10,000 square feet or more of surface area
Commercial malls 10,000 square feet or more surface area
Retail gasoline outlets 5,000 square feet or more of surface area
Restaurants (SIC 5812) 5,000 square feet or more of surface area
Parking lots 5,000 square feet or more of impervious surface area, or with 25 or more parking spaces
Street and road construction of 10,000 square feet or more of impervious surface area shall follow USEPA guidance
Automotive service facilities (SIC 5013, 5014, 5511, 5541, 7532-7534 and 7536-7539) 5,000 square feet or more of surface area
Single-family hillside homes



Subject SUSMP Project Categories – Redevelopment⁴ ☐ Existing 1 acre development projects with an expected soil disturbance of 5,000 square feet ☐ Existing industrial parks 10.000 square feet or more of surface area with an expected soil disturbance of 5,000 square feet ☐ Existing commercial malls 10,000 square feet or more surface area with an expected soil disturbance of 5,000 square feet ☐ Retail gasoline outlets 5,000 square feet or more of surface area ☐ Restaurants (SIC 5812) 5,000 square feet or more of surface area ☐ Parking lots 5,000 square feet or more of impervious surface area, or with 25 or more parking spaces ☐ Street and road construction of 10,000 square feet or more of impervious surface area shall follow USEPA guidance (does not apply to maintenance projects that do not disturb original line and grade ☐ Automotive service facilities (SIC 5013, 5014, 5511, 5541, 7532-7534 and 7536-7539) 5,000 square feet or more of surface area □ Single-family (non-hillside) homes that add 10,000 square feet of new impervious surface

If the project is a new development or redevelopment project, the next step is to inform the developer/applicant of SUSMP requirements and require additional project-related information including but not limited to:

- project name, location, and tract (if applicable)
- intended use (which is SUSMP-subject)

⁴Any addition, creation, or replacement of 50% or more of an impervious area, based on total project area requires a SUSMP to be applied to the entire site, while less than 50% only applies to new addition, creation, or replacement of the impervious area.



_

- project area
- amount of new impervious area/new surface area
- applicant and project engineer's, address, phone number, and email
- project type
- location coordinates
- previous land use
- amount of original land and line to be disturbed
- sub-watershed location
- project location with isohyetal (rainfall) zone
- original purpose of property
- estimation of site soil conditions
- project location in ESA or SEA
- subject to General Construction Activity Stormwater Permit
- expected time to begin grading

Based on the foregoing information, the City will conduct a further evaluation to determine what site specific activities will be conducted at the site that would require source controls and use-specific BMPs. Once completed, the conditions would be sent to the applicant and engineer. Conditions include:

- a menu of LID controls that will prefer "green" or vegetative infiltration devices (bioretention and biofiltration)
- design criteria for the controls (viz., 85th percentile based on project location within isohyetal zone using the County's LID manual (Appendix C)
- source controls (standard and site specific)



- use-specific controls (if applicable) and design specifications (e.g., dimensions for canopies and sizing for sewer-connected clarifiers)
- maintenance agreement for LID and other controls (in accordance with MS4 permit requirements)
- if project is subject to GCASP the applicant must demonstrate compliance by showing a waste discharge identification number issued by the State Water Resources Control Board

Completion of the evaluation will be formally transmitted to the applicant and engineer for compliance. An inspection of the project site will be conducted by the City to verify the proper installation of LID and inclusion of other controls. No certification of occupancy will be issued until all control conditions are met and a maintenance agreement has been finalized.

Once completed all of the required recorded information (see below) will be completed for annual reporting and archival purposes.

2.12 New Development/Redevelopment Effectiveness Tracking

The PLDP also requires each new development and redevelopment for which LID and other controls are required to be tracked, ostensibly for reporting purposes to the Regional Board and for various municipal internal uses. Tracking should include the following:

- Project identification number assigned by the City
- State Board waste discharge identification (WDID) number
- Project area
- BMP Type and Description
- BMP Location (coordinates)
- Date of Acceptance



- Date of Maintenance Agreement
- Maintenance Records
- Inspection Date and Summary
- Corrective Action
- Date Certificate of Occupancy Issued
- Replacement or Repair Date

Much of the information required by the tracking form can be taken from the project evaluation form discussed above. The tracking form will be finalized one month following approval of the watershed management program plan. All projects will be tracked using GIS coordinates.

2.13 Low Impact Development Ordinance

The City adopted a LID ordinance on May 28, 2014, that will include infiltration controls for street projects that meet the 10,000 square foot threshold prior to the June 28, 2014 submittal deadline date for the WMP. The LID ordinance is attached herewith as **Appendix B** at the end of this section.

2.14 **Training**

All impacted City personnel shall be provided "classroom" training using power point and counter training on PLDP requirements at least annually, prior to the end of the fiscal year. Training will be verified using a "sign in sheet" and a copy of the power point that shall be made available upon request. Impacted personnel will include employees (non-contract and contract), from planning, building and safety, and engineering divisions.



2.15 **Developer Information Materials**

PLDP changes from Development Planning Program necessitate revisions to developer hand-outs and other informational materials required to facilitate a clear understanding of the new requirements as they relate to: (1) the emphasis on LID; (2) green streets; (3) revised sizing requirements for infiltration controls; (4) source controls; (5) use specific controls; and (6) activity-specific controls. This will require a revision to the existing SUSMP and general guidelines for completing SUSMP requirements. These materials will be made available as hard copies at the counter. Also in the works is uploading these and other materials (including the Los Angeles County's LID Manual and USEPA's green street guidance and Stormwater Best Management Practice Handbook for New Development and Redevelopment prepared by the California Stormwater Quality Association (CASQA).

2.16 Implementation Schedule (Milestones)

The table below provides a schedule for implementing the PLDP/SUSMP.

Table V – Implementation Schedule

Task	Due Date
PLDP/SUSMP Submittal	June 28, 2014
PLDP/SUSMP Implementation	One month after Regional Board's approval of SWMP or WMP
Low Impact Development Ordinance	May 28, 2014
Green Street Policy	May 28, 2014
Training	Prior to June 20, 2015 ⁵

⁵Previews of new PLDP requirements will be provided when the City conducts on-going training for Development Planning requirements which is typically presented in May or June of each year.



SWMP/IWMP/PLDP: 06/28/14

Section Two - Page 19

•	New Development/Development Tracking	One month after the Regional Board's approval of the SWMP or WMP
•	Developer Information Materials	One month after the Regional Board's approval of the SWMP or WMP

End Section





Appendix A

Standard Urban Stormwater Management Program Plan



Appendix B

Low Impact Ordinance



Stormwater and Watershed Management Program Section Three Development Construction



Section Four
Illicit Connection and Discharge





5050 N. Irwindale Avnue Irwindale, CA 9106

Section Three: Development Construction

Section	Table of Contents	
3.0	Summary	Pages 1-2
3.1	Reviewing Construction Projects for Conditions Assignment	Pages 2-3
3.2	Projects Subject to the General Storm Water Construction Permit and Requirements	Pages 3-5
3.3	Inspection requirements for GCASWP Sites	Pages 5-6
3.4	Requirements for Construction Projects Less than One Acre	Pages 6-9
3.5	Legal Authority for Development Construction Requirements	Page 9
3.6	Training	Pages 9-10
3.7	Implementation Schedule (Milestones)	Page 10
Appendix A	General Construction Activity Stormwater Fact Sheet	Page 11
Appendix B	Notice of Intent (NOI) Fact Sheet	Page 12
Appendix C	Construction Site Inspection Checklist	Page 13
Appendix D	Mandatory and Discretionary Minimum BMP Checklist	Page 14
Appendix E	Excerpts from CASQA Construction BMP Handbook	Page 15

Section Three Development Construction

3.0 **Summary**

The Development Construction Program (DCP) under the current MS4 permit has changed from the previous permit to the following extent:

- The Local Stormwater Management Program Plan (Local-SWPPP) has been eliminated
- ii. The DCP reflects revisions made to the General Construction Activity Stormwater Permit (GCASWP) which includes multiple compliance tiers for soil-disturbing projects over 1 acre
- iii. Minimum best management practices (BMPs) for construction projects less than one acre are more defined

The purpose of the Development Construction Program (DCP) continues to assure that subject private and municipal construction projects are managed in a manner that: (1) does not expose construction-related pollutants to stormwater or non-stormwater that would result in their transport into the municipal separate storm sewer system (MS4) and the receiving water; and (2) eliminates illicit discharges and connections to the MS4. DCP more specifically requires appropriate BMPs to:

- i. Prevent illicit discharges and illicit connections through which illicit discharges pass to the MS4 from the construction site.
- ii. Reduce pollutants from the construction site to the MS4 to aid in preventing water quality standard exceedances to the maximum extent practicable (MEP).
- iii. Prevent construction site discharges to the MS4 from causing or contributing to a violation of water quality standards.



As was the case under the previous MS4 permit, the City is obligated to control pollutants from two construction activity categories:

- i. Projects expected to disturb one acre or more of soil by grading, and excavating, which must obtain a General clearing, Construction Activity Stormwater Permit (GCASP) from the State Water Resources Control Board (SWRCB).
- ii. Projects that disturb less than one acre of soil by grading, clearing, and excavating, which require "minimum BMPs."

A Development Construction Project is one that involves soil disturbing activities including, but not limited to, clearing, grading, excavation, and road construction. It does not include maintaining original line and grade, hydraulic capacity, or original purpose of facility; emergency construction activities required to immediately protect public health and safety; interior remodeling with no outside exposure of construction material or construction waste to storm water: mechanical permit work; or sign permit work.

3.1 Reviewing Construction Projects for Conditions Assignment

Construction projects are reviewed for development construction conditions at the same time they are reviewed for Planning and Land Development/SUSMP conformance. Projects are introduced to the Planning Department and then are referred to Building and Safety for further evaluation. If the project is expected to cause a soil disturbance of one acre or more, the applicant must be notified that it is subject to General Construction Activity Stormwater Permit (GCASWP) requirements mandated by the State Water Resources Control Board ("State Board"). Grading permit issuance is dependent on obtaining GCASWP coverage. If the project is expected to disturb less than 1 acre



of soil, Building and Safety is responsible for assigning minimum BMPs based on site characteristics and location.

3.2 Projects Subject to the General Storm Water Construction **Permit and Requirements**

A project is subject to the GCASWP if it disturbs more than one acre or more of soil by grading, clear, excavating, and/or other activities. The MS4 permit prohibits municipal permittees from issuing a grading permit to a project applicant who has not applied for a GCASWP (see Appendix A, Fact Sheet). The applicant, at a minimum, must show a copy of a Waste Discharge Identification (WDID) number to the permittee issued by the State Water Resources Control Board (State Board). A WDID number is issued when the applicant has submitted a Notice of Intent (NOI) to apply for a GCASWP (see **Appendix B**, NOI Checklist).

Although the City may issue a grading permit to an applicant based on a proof of having a WDID, no grading may be begin until a SWPPP has been prepared and uploaded to the State Board's Storm Water Multiple Application and Report Tracking System (SMART system). Requirements for SWPPP preparation are provided in the GCASWP application and on the State Board's website. The Storm Water Pollution Prevention Plan (SWPPP) and a Monitoring Program Plan (MRP) must be prepared by a qualified SWPPP developer (QSD) or a qualified SWPPP preparer (QSP).

The City is not required to review either of the documents for approval. The State Board, in effect, has ultimate regulatory control over GCASWP requirements. Nevertheless, a valid SWPPP should include, at a minimum, the following BMPs: (1) properly anchored silt fencing or

¹http://www.waterboards.ca.gov/water_issues/programs/stormwater/industrial.shtml).



SWMP/DCP: 06/28/14

Section Three - Page 3

rows of sand bags placed perpendicular to flow to minimize the discharge of sediment to the MS4; (2) trash receptacles in areas where debris is expected to be generated; (3) portable toilets; (4) concrete wash-out areas or potable wash-out controls; (5) stabilized construction area to provide vehicle tracking dirt to the street (a component of the MS4²); (6) covering stockpiled material (dirt, concrete, gravel, etc.); and storage of pollutant materials under cover and raised off the ground away from drainage pathways, if possible.

It should be noted that current GCASWP requirements that were in effect during the previous MS4 permit have changed substantially and are more complicated to the extent that it requires:

- Risk-Based Permitting Approach: Establishes three levels of risk possible for a construction site. Risk is calculated in two parts: (1) Project Sediment Risk, and (2) Receiving Water Risk.
- Minimum Requirements Specified: Imposes more minimum BMPs and requirements that were previously only required as elements of the SWPPP or were suggested by guidance.
- Project Site Soil Characteristics Monitoring and Reporting: Provides the option for dischargers to monitor and report the soil characteristics at their project location. The primary purpose of this requirement is to provide better risk determination and eventually better program evaluation.
- Effluent Monitoring and Reporting: Requires effluent monitoring and reporting for pH and turbidity in storm water discharges. The purpose of this monitoring is to determine compliance with the NELs and evaluate whether NALs included in this General Permit are exceeded.
- Receiving Water Monitoring and Reporting: Some Risk Level 3 dischargers to monitor receiving waters and conduct bio-assessments.

²MS4 typically includes streets, catch basins, storm drains, and other conveyances natural or man-made that operate to convey runoff to receiving waters.



- Post-Construction Storm Water Performance Standards: Specifies runoff reduction requirements for all sites not covered by a Phase I or Phase II MS4 NPDES permit, to avoid, minimize and/or mitigate postconstruction storm water runoff impacts.
- Rain Event Action Plan: Requires certain sites to develop and implement a Rain Event Action Plan (REAP) that must be designed to protect all exposed portions of the site within 48 hours prior to any likely precipitation event.
- Annual Reporting: Requires all projects that are enrolled for more than one continuous three-month period to submit information and annually certify that their site is in compliance with these requirements. The primary purpose of this requirement is to provide information needed for overall program evaluation and public information.

3.3 Inspection requirements for GCASWP Sites

The MS4 permit specifies inspections for one acre construction projects subject to GCASWP in accordance with requirements contained in the table below.

Table I - Inspection Frequencies for Sites One Acre or Greater

Site	Inspection Frequency
 All sites 1 acre or larger that discharge to a tributary listed by the state as an impaired water for sediment or turbidity under the CWA § 303(d) Other sites 1 acre or more determined to be a significant threat to water quality 	 when two or more consecutive days with greater than 50% chance of rainfall are predicted by NOAA within 48 hours of a 1/2-inch rain event and at (3) least once every two weeks
 All other construction sites with 1 acre or more of soil disturbance not meeting the criteria above 	At least monthly

Inspections require a site evaluation using the Construction Site Inspection Checklist (see Appendix C). If the inspection results in the detection of a compliance issue such as improper or no BMPs at the site, the City's inspector has the authority to compel the construction manager to correct the deficiency(ies). The inspector can also require the manager to provide a copy of the SWPPP (which includes erosion control provisions) for review to determine if the SWPPP is deficient. inspector will note the deficiency, and depending on the severity of the problem, will require correction within a reasonable period of time with the threat of issuing a stop work order if compliance is not achieved. If the issue is an illicit discharge, the inspector shall demand immediate correction. If not corrected, the inspector can issue a stop work order and instruct the City's code enforcement officer to issue a citation as a misdemeanor violation. If the problem is egregious and/or reoccurring, the City will notify the Regional Board of the problem and ask for its intervention. All inspection visits are logged and tracked using the site inspection checklist

3.4 Requirements for Construction Projects Less than One Acre

Under the previous MS4 permit, construction projects that disturb less than one acre of soil by grading, clearing, excavating, and other activities required "minimum BMPs." Determining which minimum BMPs to prescribe was left up to the discretion of permittees. The current MS4 permit provides more prescriptive guidance. It requires the following:

 Through the use of the Permittee's erosion and sediment control ordinance, or and/or building permit, require the implementation of an effective combination of erosion and sediment control BMPs chosen from Table I to prevent erosion and sediment loss, and the discharge of construction wastes.



Table II - Applicable Set of BMPs for All Construction Sites

Funcion Controls	Scheduling	
Erosion Controls	Preservation of Existing Vegetation	
	Silt Fence	
Sediment Controls	Sand Bag Barrier	
	Stabilized Construction Site Entrance/Exit	
Non-Storm Water	Water Conservation Practices	
Management	Dewatering Operations	
	Material Delivery and Storage	
	Stockpile Management	
	Spill Prevention and Control	
Waste Management	Solid Waste Management	
	Concrete Waste Management	
	Sanitary/Septic Waste Management	

The assignment of the BMPs contained in the above table will be based on site-specific considerations using the Mandatory and Discretionary Minimum Best Management Practices Checklist (Appendix D). If an activity requires a BMP contained in the table, it is cross-referenced to the CASQA Construction BMP Handbook. Appendix E contains applicable BMPs that are alpha-numerically coded – for example, EC for Erosion Control, SE for Sediment Control, NS for Non-Stormwater Management Control; and WM for Waste Management and Materials Pollution Control.

Each subject developer/contractor applicant shall submit an Erosion Control and Sediment Plan (ECSP) based on BMPs prescribed by the City. The ECSP shall be submitted and approved by the City as a condition for grading permit issuance.

2. Possess the ability to identify all construction sites with soil disturbing activities that require a permit



This City has in place a system for recording and tracking all construction projects using a computerized data base. Projects are inputted into an Excel spreadsheet that provides the following information: (1) name of the project applicant (contractor/developer); (2) applicant contact information (address, geo-coordinates, telephone number, fax, email address); (2) project start and completion date; (3) project size; (4) project use; (5) inspection dates; (6) location within watershed/sub-watershed; (7) grading permit number and date of issuance; and (8) watershed/sub-watershed location.

3. Inspect construction sites as needed based on the evaluation of the factors that are a threat to water quality.

The City exceeds the inspection requirement for projects less than one acre. It inspects all projects that require grading permits. Inspectors are trained to look for sediment charges to the MS4 from the right of way, which is the most common construction site issue. Sediment in the street indicates a failure of sediment controls, typically improper installation or maintenance of silt fences, sand bags, or catch basin inlet protection (mandatory BMPs for all construction projects). Other issues may be detected such as illicit discharges (e.g., from concrete wash-out). Once on site, the inspector will use the construction site checklist to conduct a comprehensive evaluation. If deficiencies are recorded, the inspector will inform the site manager to correct the problem within a period of time that depends on the severity of the deficiency. If an illicit discharge (e.g., from concrete wash out) is an issue, the discharge must be halted immediately and any downstream catch basin inlet must be protected to prevent the release from entering the storm drain. Sediment in the street during a

storm event would also call for immediate corrective action. The failed BMP that gave rise to the problem should be repaired immediately and any sediment discharges to the street should be removed immediately as well. If applicable, downstream catch basin inlet protection should be in place and, if not, the construction site operator must install one immediately. If the sediment discharge is detected during dry days, the inspector may allow the construction operator to correct the problem (fixing the BMP and removing the sediment) by the end of the work day.

4. Enforcement of BMP Conditions and Other Requirements

The City's enforcement policy relative to stormwater compliance and other requirements for construction sites, as mentioned, is to issue a stop work order in the event corrective action is ignored. Citation action may also be invoked, but usually the stop work order threat is sufficient to compel compliance because of the financial impact on the contractor or owner.

3.5 Legal Authority for Development Construction Requirements

The City's current runoff control ordinance empowers the City to require compliance development construction requirements and has had such authority since 1998.

3.6 Training

Training for conformance with development construction requirements has been on-going since the 2001 Los Angeles County MS4 permit. Classroom and at-the-counter training has been provided annually to impacted personnel. Planning, public works, building and

safety, and code enforcement personnel are required to attend annual development construction training.

3.7 Implementation Schedule (Milestones)

The table below provides a schedule for implementing the Development Construction Program.

Table III- Implementation Schedule

Task	Due Date	
Development Construction Submittal	June 28, 2014	
Development Construction Implementation	One month after Regional Board's approval of SWMP or WMP	
Training	Prior to June 20, 2015	
Legal Authority Update ³	Three months after the Regional Board's approval of the SWMP or WMP	

End Section

³The City already has legal authority to require compliance with development construction requirements.



SWMP/DCP: 06/28/14 Section Three – Page 10

Appendix A

General Construction Activity Stormwater Permit Fact Sheet



Appendix B

Notice of Intent (NOI) Fact Sheet



Appendix C

Construction Site Inspection Checklist



Appendix D

Mandatory and Discretionary Minimum BMP Checklist



Appendix E

Excerpts from CASQA Construction BMP Handbook



Section Four: IC/ID

Section	Table of Contents	
4.0	Summary	Pages 1-3
4.1	Exempted Non-stormwater Discharges	Pages 3-5
4.2	Non-stormwater Discharges from Community Water Systems	Pages 5-6
4.3	Procedure for Conducting Source Investigations for IC/IDs Based on Reports from the Public or City Personnel	Pages 6-8
4.4	Procedures for Eliminating the Source of ICIDs	Pages 8-9
4.5	Time Lines for Compliance for Investigating and resolving ICID Issues	Pages 9-10
4.6	Public Reporting of Releases to the MS4	Page 10
4.7	Spill Control Plan	Page 11
4.8	Training	Page 11
4.9	Legal Authority	Page 11
4.10	Issues with ICID Requirements	Pages 11-12
4.11	Implementation Schedule (Milestones)	Page 13
Appendix A	ICID Reporting Form	Page 14
Appendix B	USEPA Guidance Manual on Illicit Connections and Discharges	Page 15
Appendix C	Spill Control Plan	Page 16

Section Four

Illicit Connection and Discharge Detection and Elimination Program

4.0 **Summary**

The Los Angeles County MS4 Permit Permittees to implement an Illicit Connection and Illicit Discharge Elimination (IC/ID) program. The IC/ID program under the current permit is essentially the same as the previous permit. The purpose of the IC/ID program is to detect and eliminate illicit discharges and connections to the MS4 which are deemed to be harmful to receiving water quality. An illicit discharge is any discharge that is not entirely composed of storm water and is not exempted as a permissible discharge to the MS4. An illicit connection is any connection that operates to convey an illicit discharge to the MS4. This section provides guidance on what specific tasks the City is required to perform to comply with IC/ID program requirements.

The Permit contains requirements specifically for the identification and elimination of illicit connections and illicit discharges to the municipal separate storm sewer system (MS4). They include: (1) written procedures conducting source investigations for IC/IDs; (2) written procedures for eliminating the source of IC/IDs; (3) written procedures for public reporting of illicit discharges; (4) preparation of a spill response plan; and (5) IC/ID education and training for impacted Permittee staff.

IC/ID requirements are grounded in federal Clean Water Act section 402(p)(3)(B)(ii), which effectively prohibits non-stormwater discharges into the storm sewers. The term non-stormwater discharge, however, has been qualified by USEPA to include exempted discharges and non-exempted -- impermissible non-stormwater discharges referred to as illicit discharges. The current MS4 Permit imposes more stringent



conditions on non-stormwater discharges than the previous Permit. It conditions them on meeting water quality standards, including TMDLs. This requirement, however, exceeds federal stormwater regulations. When Congress amended the Clean Water Act in 1987 to add stormwater regulations, it deliberately made a distinction between non-stormwater discharges and stormwater discharges. Congress required stormwater discharges to be controlled at the outfall through BMPs. For non-stormwater discharges, Congress required MS4 Permittees only to prohibit illicit discharges. If a Permittee cannot persuade a discharger to prohibit its impermissible discharges to the MS4, because of lack of will or technical infeasibility, the discharger must obtain a separate discharge Permit.

Further, requiring municipal Permittees to comply with water quality standards for non-stormwater discharges poses a serious problem to compliance. Unlike stormwater discharges, which are subject to the iterative process, which preempts violations if properly followed, non-stormwater discharges are not entitled to the iterative process. This of course is attributed to the fact that impermissible non-stormwater discharges only require prohibition or coverage under a separate Permit. It should be noted that the County of Los Angeles attempted to argue in an administrative petition challenging a revision to the 2001 MS4 Permit that if non-stormwater discharges are to be subject to water quality standards they too should be entitled the iterative process. The State Board, which ruled on this matter, said that the iterative process does not apply to non-stormwater discharges. Thus, in the event of an exceedance of a non-stormwater discharge detected at the outfall, a Permittee will automatically be in violation – even if the discharge was managed with



the proper BMPs. The City has challenged this requirement in an administrative petition to the State Board on this basis.

4.1 Exempted Non-stormwater Discharges

Eliminating illicit discharges and connections requires City personnel to distinguish exempted non-stormwater discharges from impermissible non-stormwater discharges (viz. illicit discharges). The MS4 Permit specifies categories of exempted non-stormwater discharges, including:

- Natural springs and rising ground water
- Flows from riparian habitats or wetlands
- Stream diversions, Permitted by the State Board
- Uncontaminated ground water infiltration [as defined by 40 CFR] 35.2005(20)]
- Flows from emergency fire fighting activity (conditioned on BMPs specified in Table I below)
- Reclaimed and potable landscape irrigation runoff
- Potable drinking water supply and distribution system releases (conditioned on BMPs specified in Table I below)
- Drains for foundations, footings, and crawl spaces
- Air conditioning condensate
- Dechlorinated/debrominated swimming pool discharges
- Dewatering of lakes and decorative fountains
- Non-commercial car washing by residents or by non-profit organizations and
- Sidewalk rinsing.



Table I – Conditionally Exempt Non-Stormwater Discharges

Conditional Non-Stormwater Discharge Type	Best Management Practices(s)
Discharges from essential non-emergency fire-fighting activities	Appropriate BMPs are implemented based on the CAL FIRE, Office of the State Fire Marshal's Water-Based Fire Protection Systems Discharge Best Management Practices Manual (September 2011) for water-based fire protection system discharges, and based on Riverside County's Best Management Practices Plan for Urban Runoff Management (May 1, 2004) or equivalent BMP manual for fire training activities and postemergency fire fighting activities.
Discharges from drinking water supplier distribution systems, where not regulated by an individual or general NPDES Permit ¹	Appropriate BMPs are implemented based on the American Water Works Association (California-Nevada Section) Guidelines for the Development of Your Best Management Practices (BMP) Manual for Drinking Water System Releases (2005) or equivalent industry standard BMP manual. Additionally, each Permittee shall work with drinking water suppliers that may discharge to the Permittee's MS4 to ensure for all discharges greater than 100,000 gallons: (1) notification at least 72 hours prior to a planned discharge and as soon as possible after an unplanned discharge; (2) monitoring of any pollutants of concern in the drinking water supplier distribution system release; and (3) record keeping by the drinking water supplier. Permittees shall require that the following information is maintained by the drinking water supplier(s) for all discharges to the MS4 (planned and unplanned) greater than 100,000 gallons: name of discharger, date and time of notification (for planned discharges), method of notification (for planned discharge, discharge pathway, receiving water, date of discharge, time of the beginning and end of the discharge, duration of the discharge, flow rate or velocity, total number of gallons discharged, type of dechlorination equipment used, type of dechlorination chemicals

¹The City shall require all water producers to obtain a separate NPDES Permit if their non-stormwater discharges are not in fact potable, which shall be determined based on water quality sampling and analysis performed by the producers. If the discharge is potable, the water producer shall only be required to notify the City and LACFCD of any planned or unplanned release to the City's MS4 of 100,000 gallons or more.



SWMP/IWMP/ICID: 06/28/14

used, concentration of residual chlorine, type(s) of sediment controls used, pH of discharge, type(s) of volumetric and velocity controls used, and field and laboratory monitoring data. Records shall be retained for five years and made available upon request by the Permittee or Regional Water Board.

4.2 Non-stormwater Discharges from Community Water Systems

The City is served by multiple "community water systems" (CWSs), including: Azusa Light and Water Department, Cal-American Water Company, Golden State Water Company, Monrovia Water Division (Municipal), San Gabriel Valley Water Company, Valley County Water District, which discharges non-stormwater periodically to the City's MS4. The MS4 Permit calls for municipal Permittees to enter into memos of understanding (MOUs) with each CWS. The MOU, in effect, allows discharges from CWSs to enter a Permittee's MS4 without the need for a separate discharge Permit. The City, however, shall not enter into an MOU with any of the CWSs for three reasons.

First, under federal regulations at §40 CFR 122.26, which addresses illicit discharges, MS4 Permittees and not the Permitting agency (the Regional Board in this case), are only authorized to determine whether potable water discharges and other non-stormwater discharges are illicit or permissible discharges. The City, nor any other municipal Permittee that it is aware of, has not conducted nonstormwater monitoring to determine if potable water discharges contain pollutants in concentrations that need to be prohibited or Permitted. The City, however, intends to require CWSs to provide non-stormwater quality data on an annual basis to demonstrate that its discharges are in fact



potable. Until this time, the City will assume that discharges from CWSs are potable and, therefore, allowable to its MS4.

Second, the City is located upstream of spreading grounds and other infiltration basins, wherein 100% of all non-stormwater would enter and be returned to the sub-surface to replenish ground water supplies.

Third, non-stormwater discharges from a CWS have the potential to exceed TMDLs or other water quality standards. The MS4 Permit impermissibly imposes discharge limitations on non-stormwater and as well as stormwater discharges. If the discharge is not potable, or if the discharge makes contact with a pollutant that results in an exceedance detected by outfall monitoring, Permittees would be in violation of receiving water limitations. But as the City has argued in its administrative petition, federal regulations and State Board orders do not require MS4 Permittees to meet water quality standards at the outfall. Again, Permittees are only responsible for meeting water quality standards for stormwater discharges monitored at the outfall.

If a CWS is unable to demonstrate that its discharges are not potable on a consistent basis, the City will require it to obtain a separate discharge Permit as is required by federal regulations (MS4 (Fed. Reg. Vol. 55, No. 222 [November 16, 1990] page 47995) which state:

... operators of non-stormwater discharges need to obtain NPDES Permits under the present framework (rather than the municipal operator (Permittee) of the MS4.)

4.3 Procedures for Conducting Source Investigations for IC/IDs **Based on Reports from the Public or City Personnel**

The City's IC/ID source investigation program has, since the adoption of the 2001 MS4 Permit, consisted of the following:



- Conducting outfall and field screening visual monitoring for nonstorm water discharges and conduct water quality sampling and analysis (see MRP).
- 2. Encouraging the public to report illicit discharges to the City's reporting hotline or directly to the City's Environmental Services Program Unit under the Community Development Department. Public reporting is encouraged through public education outreach materials. Reports are recorded using the IC/ID reporting form (see Appendix A). The City plans to encourage reporting through its web site with an on-line reporting form (in English and Spanish).
- 3. Training City personnel to identify potential illicit discharges and report them to the City for investigation.
- 4. Training field personnel to respond to reports of illicit discharges, including identifying the source of the discharge if possible, halting the discharge if still in progress, recording the location of the discharge (to be used later to plot discharges on GIS using geo-coordinates). If the discharge is innocuous (e.g., wash water), and the source is from an individual, City personnel shall inform him/her that the discharge is in violation of the City's stormwater ordinance and is a misdemeanor violation. Serious discharges such as dumping hazardous materials should result in code enforcement. The County's flood control district must also be notified because of the potential for the hazardous material discharge to enter the flood control channel or other receiving water. If the discharge is sewage, the City is required under State Board Order No. 2006-0003, Statewide General Waste Discharge Requirements for Sanitary Sewer Systems.
- 5. Training will include discussion of a Standard Operating Procedure (SOP) for responding to illicit discharges and detecting illicit connections. The SOP will based on MS4 Permit IC/ID requirements and USEPA's Illicit Discharge Detection and Elimination: A Guidance Manual for Program Development and Technical Assistance (see Appendix B).
- 6. Training shall provide guidance on how to identify exempted discharges and illicit discharges.



- 7. Training City personnel responsible for conducting industrial and commercial inspections to identify illicit discharges connections including the use of fluorometric dye tests.
- 8. Training plan check personnel to condition building Permits on prohibitions on illicit connections² (e.g., floor drains to the MS4).
- 9. Training construction inspection personnel to identify discharges and connections during construction activities.

4.4 Procedures for Eliminating the Source of IC/IDs

Once the illicit discharge has been verified and the illicit connection has been identified, the next step is to eliminate the discharge and, if applicable, the connection. Not all illicit discharges are conveyed through illicit connections. For example, an auto repair shop employee hosing down an outdoor area to flush away oil and grease directly to the street (a component of the MS4) creates an illicit discharge, but there is no illicit connection. However, if the discharge enters an indoor drain that is connected to a street curb outlet, then an illicit connection issue arises.

Eliminating the illicit discharge can be as simple as the City notifying the discharger that the practice of flushing pollutants directly to the MS4 or through an on-site drain is in violation of the City's stormwater ordinance subject to misdemeanor violations and other sanctions such as denying reissuance of the operator's business license. But to assure that the operator does not engage in the same illicit discharge activity again the City will:

1. Provide BMPs specific to automotive-related businesses resulting from commercial inspections, a complaint from the public called into the City directly to the 1-800-CleanLA reporting hotline. The BMPs will include "dry cleaning" techniques for removing pollutants

²The Uniform Plumbing Code, which the City has adopted, prohibits the illicit connections to the MS4.



- and source controls to prevent pollutant discharges to outdoor surfaces.
- 2. If the discharge does not include the disposal of pollutant materials such as motor oil or paint directly or directly to the MS4, the City shall provide a warning to the operator. If a second instance occurs the facility will be cited. If the issue is an illicit connection, the operator may be required to physically remove the connection or cap the drain. If hosing down an outdoor or indoor surface is necessary to the business, the City will require the installation of an oil/water separator (also referred to as a clarifier) connected to the municipal sewer system or to a sub-surface sump. However, no use of water for cleaning purposes will be allowed until the clarifier is installed. Failure to comply with this requirement will result in enforcement action.
- 3. If the discharge involves a pollutant material such as gasoline, oil, paint, or other chemicals, the City will immediately issue a citation and notify LACFCD for further enforcement action.
- 4. The incident will be recorded using the IC/ID reporting form, information from which will be inputted into a data base. If the discharge is more serious, the operator will be cited immediately. The County of Los Angeles Flood Control District shall also be notified for further enforcement action.
- 5. A follow-up inspection visit should be scheduled to verify that the facility operator is not engaging in the same activity. If it is, the City shall take enforcement action by issuing a misdemeanor citation and, if the issue is repeated, the City shall meet with the operator and use the threat of license revocation to compel compliance.

4.5 Time Lines for Compliance for Investigating and Resolving IC/ID Issues

The MS4 Permit specifies time lines for completing IC/ID related tasks. They include:

1. At a minimum, each Permittee shall initiate an investigation(s) to identify and locate the source within 72 hours of becoming aware of an **illicit discharge**. In real world terms, this is not always possible because in many instances the illicit discharge



may be temporary or a single event such as an accident for example. If the discharge is in progress and is of a serious nature, the City shall to the extent feasible, dispatch City personnel to investigate. However any report of a sewage release is responded to immediately during working hours and as soon as possible during after-hours or over the weekends and holidays. The City has personnel on "stand-by" to respond to sewage releases and water main breaks.

2. A report of a suspected illicit connection, the Permittee is required to initiate an investigation within 21 days to determine the: (1) source of the connection, (2) nature and volume of discharge through the connection, and (3) responsible party for the connection. It should be noted that reports of illicit connections are rarely reported and in any case, if an illicit discharge is conveyed through the connection the discharge shall be terminated at the source of the connection and/or removed or capped.

4.6 Public Reporting of Releases to the MS4

The City has effectively operated a reporting hotline since the 1996 MS4 Permit was issued for Los Angeles County. The City encourages the public to use the 1-888-CLEANLA hotline on its public information materials such as BMP pamphlets for residents in English and Spanish. It also has its own reporting number directly to the City. The hotline is also referenced in BMP materials that are handed out to subject industrial and commercial facilities during inspection visits. The City plans to place these materials on its web site, along with instructions for reporting various types of releases to the MS4: oil, batteries, paint, paint wash, and other hazardous waste; trash; and sewage releases. As mentioned, reports to the hotline and City are recorded using the aforementioned IC/ID reporting form.



4.7 **Spill Control Plan**

The City relies on two types of spill control plans. First, a Hazardous Waste and Materials Response Plan that is implemented by the Los Angeles County Fire Department in the event of deliberate dumping or accidental spills. Second the City is also required to address sewage releases to the MS4 through its Overflow Emergency Response Plan – a requirement of the *Sewer System Management* Plan mandated by Waste Discharge Order 2006-0003. The Spill Control Plan is based on SSMP requirements (see **Appendix C**). Additional spill control measures are discussed in Section 5, **Public Agency Program** (see **Appendix A-1**).

4.8 **Training**

The City continues to provide annual training to impacted City personnel – a requirement of the previous MS4 – which includes IC/ID. As mentioned in Section 4.3, new IC/ID requirements will be addressed during training sessions. This includes procedures for identifying and detecting illicit discharges and connections and eliminating them. IC/ID training will also include how to differentiate between permissible non-stormwater discharges illicit discharges.

4.9 **Legal Authority**

The City has ample legal authority under its current municipal code to require compliance with IC/ID requirements.

4.10 Issues with IC/ID Requirements

The IC/ID section of the MS4 contains two requirements that are inappropriate. First, under ii.1:



Each Permittee, upon confirmation of an illicit MS4 connection, shall insure that the connection is: (1) Permitted or documented, provided that storm water and non-water is allowed under the Permit or other individual or general NPDES Permit or Waste Discharge Order.

Here the Permit is in error because an illicit connection cannot be Permitted or documented to make it an allowable discharge. Once again, an illicit connection is a connection that conveys an illicit discharge. An illicit discharge is an impermissible non-stormwater discharge specified in the Permit. It is also one determined by Permittees. Further, not all illicit discharges can be made a permissible by covering it under a separate Permit. For example, non-stormwater mixed with a pollutant such as paint, fuel, motor oil, etc., cannot be allowed under a separate discharge Permit. The discharge must be routed to the sanitary sewer and covered under an industrial waste discharge Permit.

Second, the Permit requires Permittees to comply with the following:

In the event the Permittee is unable to eliminate an ongoing illicit discharge following full execution of its legal authority and in accordance with its Progressive Enforcement Policy, or other circumstances prevent the full elimination of an ongoing illicit discharge, including the inability to find the responsible party/parties, the Permittee shall provide for diversion of the entire flow to the sanitary sewer or provide treatment.

This requirement has no legal authority under federal stormwater regulations or state law. Further, if the City cannot terminate the discharge using its existing legal authority such as prohibiting the discharge or requiring it to be covered under a separate discharge Permit, it would be the Regional Board's responsibility to use its authority under the Clean Water Act to compel compliance.



4.11 Implementation Schedule (Milestones)

The table below provides a schedule for implementing the Illicit Connection and Discharge and Detection and Elimination Program.

Table II Implementation Schedule (Milestones)

Task	Due Date
IC/ID Submittal	June 28, 2014
IC/ID Implementation	One month after Regional Board's approval of SWMP or WMP
Training	Prior to June 20, 2015
Preparation of an IC/ID Standard Operating Procedures	Prior to June 20, 2015
Legal Authority Update ³	Three months after the Regional Board's approval of the SWMP or WMP

End Section

³The City already has legal authority to require compliance with development construction requirements.



SWMP/IWMP/ICID: 06/28/14

Section Four - Page 13

Appendix A
IC/ID Reporting Form



Appendix B

USEPA Guidance Manual on Illicit Connections and Discharges



Appendix C

Spill Control Plan (Spill System Overflow Prevention Plan)



Stormwater and Watershed Management Program Section Five


Public Agency Activity

Section Six

Industrial and Commercial Facility

Section Seven

Public Information and Participation





5050 N. Irwindale Avnue Irwindale, CA 9106

Section Five: Public Agency Activity Program

Section	Table of Contents	
5.0	Summary	Pages 1
5.1	Public Construction Activities Management	Pages 1-2
5.2	Public Facility Inventory	Pages 2-4
5.3	Inventory of Existing Development for Retrofitting Opportunities	Pages 4-6
5.4	Challenges to Compliance with Retrofitting Opportunities	Pages 6-7
5.5	General Industrial Activity Stormwater Permit Applicability	Pages 7-8
5.6	Flood Control Management Projects	Page 8
5.7	Implementation and Maintenance of BMPs	Pages 8-14
5.8	Streets, Roads, and Parking Facilities Maintenance	Pages 14-18
5.9	Illicit Discharge Source Investigation and Elimination	Page 18
5.10	Implementation Schedule (Milestones)	Pages 18-19
Appendix A	Public Agency BMPs from 2002 Los Angeles County Public Agency Program	Page 20
Appendix A-1	Section One: Sewer System Operations	Page 21
Appendix A-2	Section Three: Vehicle Maintenance, Material Storage and Facilities Management	Page 22
Appendix A-3	Section Four: Landscape and Recreational Facilities Management	Page 23
Appendix A-4	Section Five: Storm Drain Operation & Management	Page 24
Appendix A-5	Section Six: Streets and Roads Maintenance	Page 25

Appendix A-6	Section Seven: Parking Facilities Management	Page 26
Appendix A-7	Section Nine: Emergency Procedures	Page 27
Appendix B	Catch Basin Maps	Page 28
Appendix B-1 Catch Basin Location Map		Page 29
Appendix B-2	Catch Basin Location Map for Debris Controls	Page 30



Public Agency Activity Program

5.0 **Summary**

Municipal construction and maintenance operations are governed by the MS4 Permit through the Public Agency Activities Program (PAAP) and its BMP requirements, the purpose of which is to eliminate or reduce pollutant discharges to the MS4 to the maximum extent practicable, and to detect and eliminate illicit connections and discharges. More specifically PAAP requirements include:

- i. Public Construction Activities Management
- ii. Public Facility Inventory
- iii. Inventory of Existing Development for Retrofitting Opportunities
- iv. Public Facility and Activity Management
- v. Vehicle and Equipment Wash Areas
- vi. Landscape, Park, and Recreational Facilities Management
- vii. Storm Drain Operation and Maintenance
- viii. Streets, Roads, and Parking Facilities Maintenance
- ix. Emergency Procedures
- x. Municipal Employee and Contractor Training

With the exception of the *Public Facility Inventory and Inventory of Existing Development for Retrofitting Opportunities*, all of the above PAAP tasks are carry-overs from the previous MS4 permit that have been implemented by the City.

5.1 Public Construction Activities Management

The PAAP requires the following:

 Each Permittee shall implement and comply with the Planning and Land Development Program requirements in Part VI.D.7 of



the Permit at Permittee-owned or operated (i.e., public or Permittee sponsored) construction projects that are categorized under the project types identified in Part VI.D.7.b of this Permit.

- ii. Each Permittee shall implement and comply with the appropriate Development Construction Program requirements in Part VI.D.8 of this Order at Permittee-owned or operated construction projects as applicable.
- iii. For Permittee-owned or operated projects (including those under a capital improvement project plan) that disturb less than one acre of soil, each Permittee shall require an effective combination of erosion and sediment control BMPs from Table 13 (see Construction Development Program, minimum BMPs).
- iv. Each Permittee shall obtain separate coverage under the Construction General Permit for all Permittee-owned or operated construction sites that require coverage.

The City intends to comply with **Planning and Land Development** program requirements contained in **Section Two** of this submittal, which addresses LID and other requirements applicable to municipal projects.

The City also intends to comply with **Development Construction Program** requirements contained in **Section Three** of this submittal.

This includes compliance with *General Construction Activity Stormwater Permit* (GCASWP) requirements and minimum BMPs for municipal projects that are the less than one acre (by grading, clearing, excavating, and other soil disturbance activities).

5.2 **Public Facility Inventory**

This PAAP requirement calls for the City to develop an inventory of all of its facilities. This includes, but is not limited to, the following, if applicable:



- Animal control facilities
- Chemical storage facilities
- Composting facilities
- Equipment storage and maintenance facilities (including landscape maintenance-related operations)
- Fueling or fuel storage facilities (including municipal airports)
- Hazardous waste disposal facilities
- Hazardous waste handling and transfer facilities
- Incinerators
- Landfills
- Materials storage yards
- Pesticide storage facilities
- Fire stations
- Public restrooms
- Public parking lots
- Public golf courses
- Public swimming pools
- Public parks
- Public works yards
- Public marinas
- Recycling facilities
- Solid waste handling and transfer facilities
- Vehicle storage and maintenance yards
- Storm water management facilities (e.g., detention basins)
- All other Permittee-owned or operated facilities or activities that each Permittee determines may contribute a substantial pollutant load to the MS4.

The purpose of this requirement is to: (1) identify potential sources of pollution; (2) ensure that each facility is implementing BMPs to reduce or eliminate pollutants in stormwater discharges; and (3) to detect and



eliminate illicit connections and discharges. The City intends to begin implementing this task no later than one two months following the Regional Board's approval of the City's SWMP/IWMP and shall be completed no later than September 28, 2015. Subject City facilities shall be plotted on GIS.

Each subject facility shall be tracked using an Excel data base that will capture the following information:

- Name of facility
- Name of facility manager and contact information
- Address of facility (physical and mailing)
- A narrative description of activities performed and potential pollution sources.
- Coverage under the Industrial General Permit if applicable -- or other individual or general NPDES permits or any applicable waiver issued by the Regional or State Water Board pertaining to storm water discharges.

The data base shall be updated once every five years or as often as new information becomes available.

5.3 Inventory of Existing Development for Retrofitting Opportunities

The Permit imposes a PAAP requirement that was not contained in the previous MS4 Permit that poses a serious challenge to compliance. The PAAP provision of the permit requires:

i. Each Permittee shall develop an inventory of retrofitting opportunities that meet the requirements of this Part VI.9.d. Retrofit opportunities shall be identified within the public right-of-way or in coordination with a TMDL implementation plan(s). The goals of the existing development retrofitting inventory are to address the impacts of existing development through regional or sub-regional retrofit projects that reduce the discharges of storm water pollutants into the MS4 and prevent discharges from the MS4 from causing or contributing to a



violation of water quality standards as defined in Part V.A, Receiving Water Limitations.

- ii. Each Permittee shall screen existing areas of development to identify candidate areas for retrofitting using watershed models or other screening level tools.
- iii. Each Permittee shall evaluate and rank the areas of existing development identified in the screening to prioritize retrofitting candidates. Criteria for evaluation may include, but are not limited to:
 - 1. Feasibility, including general private and public land availability;
 - 2. Cost effectiveness:
 - 3. Pollutant removal effectiveness:
 - 4. Tributary area potentially treated;
 - 5. Maintenance requirements;
 - 6. Landowner cooperation;
 - 7. Neighborhood acceptance;
 - 8. Aesthetic qualities;
 - 9. Efficacy at addressing concern; and
 - 10. Potential improvements to public health and safety.
- iv. Each Permittee shall consider the results of the evaluation in the following programs:
 - 1. The Permittee's storm water management program: Highly feasible projects expected to benefit water quality should be given a high priority to implement source control and treatment control BMPs in a Permittee's SWMP.
 - 2. Off-site mitigation for New Development and Redevelopment: Each Permittee shall consider high priority retrofit projects as candidates for off-site mitigation projects per Part VI.D.7.c.iii.(4).(d).
 - 3. Where feasible, and at the discretion of the Permittee, the existing development retrofitting program may be coordinated with flood



control projects and other infrastructure improvement programs per Part VI.D.9.e.ii.(2) below.

- v. Each Permittee shall cooperate with private landowners to encourage site specific retrofitting projects. Each Permittee shall consider the following practices in cooperating with private landowners to retrofit existing development:
 - 1. Demonstration retrofit projects;
 - 2. Retrofits on public land and easements that treat runoff from private developments;
 - 3. Education and outreach;
 - 4. Subsidies for retrofit projects;
 - 5. Requiring retrofit projects as enforcement, mitigation or ordinance compliance;
 - 6. Public and private partnerships;
 - 7. Fees for existing discharges to the MS4 and reduction of fees for retrofit implementation.

5.4. Challenges to Compliance with Retrofitting Opportunities

Complying with retrofitting opportunities poses serious compliance challenges that include, but are not limited to: (1) how to develop an inventory of candidates for retrofitting that are to be identified within the right-of-way or in coordination with TMDL plans; (2) understanding what a "highly feasible retrofit new development and redevelop project" is; (3) understanding the definition of "retrofit;" (4) what criteria is supposed to be used to determine candidates for retrofit projects; and (5) what if the City cannot afford to participate in regional multi-benefit projects? Further, language contained in this provision suggests that participation is discretionary. For example, Permittees are only required to cooperate with landowners to encourage them to retrofit projects. Another



challenge is legal authority. Do permittees have the legal authority to compel an existing development to do stormwater control retrofit?

Nevertheless, the City shall explore the possibility of retrofitting new and redevelopment projects based on: (1) whether the property is located in a drainage area subject to a TMDL (other than trash) that is not being met; (2) whether these properties already have infiltration controls prescribed through the SUSMP program; (3) whether the properties are located upstream of spreading grounds or other off-site infiltration controls (e.g., debris basins, infiltration/detention basins) which operate as existing sub-regional structural treatment controls; (4) if computer modeling can accurately predict that retrofitting is capable of meeting TMDL waste load allocations, (5) how many properties, based area considerations, require inclusion and over what period of time; (6) whether the City can legally require retrofitting outside of the LID/SUSMP program; and (7) whether the retrofit can be economically acceptable to the property owner (e.g., installing bio-swales).

The City will begin evaluating candidate retrofit developments once computer modeling has been completed and outfall monitoring for TMDLs and other water quality standards have been performed over the term of the permit. If outfall monitoring results in persistent exceedances for a TMDL, the City shall propose an amendment to its SWMP/WMP through the Report of Waste Discharge (ROWD).

5.5. General Industrial Activity Stormwater Permit Applicability

The PAAP calls for Permittees to obtain General Industrial Activity Stormwater Permit (GIASWP) for subject facilities. Typically, municipal Permittees are subject to GIASWP requirements if they, for example,



operate a transit facility, transfer station, or landfill. The City, however, does not operate any of these or other subject industrial facilities.

5.6. Flood Control Management Projects

The PAAP requires each Permittee to assess impacts of flood management projects on receiving water quality and evaluate existing structural flood control facilities to determine if retrofitting is feasible. The City does not operate flood control management projects. This requirement appears to apply only to the Los Angeles County Flood Control District (LACFCD).

5.7. Implementation and Maintenance of BMPs

The PAAP requires a continuation of BMPs affecting various municipal maintenance operations including: vehicle and equipment washing; landscape, park, and recreational facilities maintenance; streets, roads, and parking facilities maintenance; emergency procedures; municipal employee and contractor training; and ICID (already covered under the ICID program submittal).

Vehicle and Equipment Washing

The City has been implementing vehicle and equipment washing BMPs since the adoption of the 2001 MS4 Permit through the Stormwater Management Pollution Prevention Program (SWPPP) plan. The BMPs contained in the SWPPP are in keeping with the BMPs contained in Table 18 referenced in the PAAP section of the Permit and are more extensively described in the Los Angeles County Model Program for Public Agency Program (see **Appendix A-2**).



The BMPs were more specifically developed based on the model program developed by the County of Los Angeles pursuant to the 2001 MS4 permit. The current Permit, however, does not require a SWPPP for municipal operations. Nevertheless, the City intends to update the SWPPP to reflect applicable BMPs.

With regard to vehicle and equipment washing, the City will continue to comply with the general requirements specified in the previous MS4 permit, which calls for equipping that area where vehicle washing and maintenance is performed with either a clarifier (also known as an oil/water separator) connected to the sanitary sewer. Any City facility improvement that is subject to the development planning program where vehicle or equipment washing is performed shall be required to install a clarifier. The clarifier shall also comply with an Industrial Waste Permit. The SWPPP also prohibits the use of water for any purpose that results in the discharge of pollutants to the MS4. Leaks and spills are to be cleaned using damp or dry cleaning techniques. The SWPPP shall be updated no later than June 28, 2015. Training impacted City personnel will be based on the SWPPP.

Landscape, Park, and Recreational Facilities Management

This program component is applicable to all Permittees that own and operate recreational facilities. Maintenance practices at parks and recreation facilities generally include fertilizer and pesticide applications, vegetation maintenance and disposal, swimming pool chemical maintenance and draining, and trash and debris management. All of these maintenance practices have the potential to contribute pollutants to the storm drain system. If improperly managed, potential pollutants can be transported in runoff to the storm drain system and subsequently discharged to receiving waters. The purpose of the program for landscape and recreational facilities



management is to make storm water quality a concern when conducting operation and maintenance activities. These potential pollutant generating activities have been governed by BMPs specified in the City's municipal operations SWPPP, which shall be updated no later than June 28, 2015. The BMPs are based on the Los Angeles County's Model Program for Landscape and Recreational Facilities Management (see Appendix A-3).

Catch Basin Cleaning

The current Permit carries over catch basin cleaning requirements contained in the 2001 MS4 Permit. All City and County catch basins are GIS mapped (see **Appendix B-1**). All City and County catch basins have been designated as Priority B catch basins, which consistently generate moderate volumes of trash and/or debris. The Permit requires such catch basins to be cleaned-out once prior to the onset of the wet season (commencing October 1) and once again during the wet season. The City contracts with the County of Los Angeles Department of Public Works to provide this service. The need to clean-out catch basins more frequently is diminished by the catch basin debris screens that have been installed in many of the City's catch basins (see **Appendix B-2**).

Catch Basin Stenciling

City and County owned catch basins are stenciled with "no dumping" messaging. Before the end of the dry season (September 30), the County of Los Angeles Department of Public Works is responsible for evaluating the legibility of existing stenciling. Faded stenciling is scheduled for re-stenciling, but only during the dry season.

The City has no open channels, creeks, or urban lakes that would require no dumping signage. However, Legg Lake, which is operated by the County of Los Angeles, has such signage posted in areas of public access.

Trash Management

The City occasionally puts on public events, none of which takes place in areas where trash can be disposed into the MS4. Further, many of the City's catch basins are with equipped with debris exclusion screens. Typically, community events are held the City's parks, where there are a sufficient number of trash receptacles deployed. After an event, City's recreational staff routinely picks-up any debris lying on the surface.

Retrofitting Catch Basins with Debris Excluders

The Permit requires the installation of debris controls in areas that are not subject to a trash TMDL no later than four years after the effective date of the Permit (December 28, 2017). The City is not subject to this requirement because it is subject to a trash TMDL and is required to install screens in all of its catch basins by 2016.

Storm Drain Maintenance

The scope of the storm drain maintenance program includes the following tasks: (1) annual visual monitoring of Permittee-owned open channels and other drainage facilities for trash and debris; (2) removal of trash and debris from open channels at a minimum of once a year prior to the wet season; (3) elimination of the discharge of contaminants during MS4 maintenance and clean-outs; and (4) proper disposal of debris and trash removal during catch basin and storm drain clean-outs. Tasks 1 and 2 are not

applicable to the City. The City has no open channels, and as a mentioned, catch basins are routinely cleaned-out twice a year -- once prior to the on-set of the wet season and once during the wet season. Task 3 is unclear but appears to be related to task 4. The County is responsible for the proper removal of trash, which means in a manner that does not cause trash to reenter the MS4. Storm drain maintenance BMPs are referenced in **Appendix A-4**).

• Sewer System Management

The Permit requires the implementation of a program to control and prevent sewer releases to the MS4 to the following extent:

- 1. Each Permittee shall implement controls and measures to prevent and eliminate infiltration of seepage from sanitary sewers to MS4s through thorough, routine preventive maintenance of the MS4.
- 2. Each Permittee that operates both a municipal sanitary sewer system and a MS4 must implement controls and measures to prevent and eliminate infiltration of seepage from the sanitary sewers to the MS4s that must include overall sanitary sewer and MS4 surveys and thorough, routine preventive maintenance of both. Implementation of a Sewer System Management Plan in accordance with the Statewide General Waste Discharge Requirements for Sanitary Sewer Systems may be used to fulfill this requirement.
- 3. Each Permittee shall implement controls to limit infiltration of seepage from sanitary sewers to the MS4 where necessary. Such controls must include:
 - Adequate plan checking for construction and new development;
 - Incident response training for its municipal employees that identify sanitary sewer spills;
 - Code enforcement inspections;
 - MS4 maintenance and inspections;



- Interagency coordination with sewer agencies; and
- Proper education of its municipal staff and contractors conducting field operations on the MS4 or its municipal sanitary sewer (if applicable).

Tasks 1 and 2 are complied with through the City's Sewer System Management Program, pursuant to State Water Resources Control Board Order 2006-0003, Statewide General Waste Discharge Requirements for Sanitary Sewer Systems. Task 3 is fairly easy to comply with. New developments and redevelopment projects are plan checked for conformance with Uniform Plumbing Code requirements pertaining to the sewer. As mentioned in the ICID program section, a Spill Control Plan for sewage releases has been developed, based on the Sewer Systems Operation component of the Los Angeles County Model Program developed in 2002 (see Appendix A-1). Illicit connections such as cross-connections from the sewer system to the storm drain are performed when there is reason to believe that sewage is being discharged to the MS4. The City also notifies the County of Los Angeles Flood Control District in the event of sewage releases to the MS4 that can enter a flood control channel or other receiving water.

Permittee Owned Treatment Control BMPs

The Permit requires the City to implement an inspection and maintenance program for its treatment control BMPs. The only treatment controls the City is responsible for at this time are catch basin debris excluders. The City inspects the excluders once a year prior to the onset of the wet season and once during the wet season. The inspection routine consists of looking for debris trapped on screens and checking the retracting mechanisms for obstructions that could prevent them from opening and closing. The debris

is removed and properly disposed of in the same manner as debris removed from catch basins during clean-outs.

5.8. Streets, Roads, and Parking Facilities Maintenance

Street Sweeping Frequency

As was the case with the previous MS4 Permit, the current Permit requires street sweeping frequency based on a priority scheme ranging from A through C according to the table below.

Table I – Prioritized Street Sweeping

Priority	Trash Generation	Required Street Sweeping Frequency
Α	High Volume	Twice a month
В	Moderate	Once a month
С	Low	Once a year

The City exceeds the requirement for Priority A street segments because it sweeps all of its streets at least once a week.

Road Work

Street and road construction work are pollutant generating activities that have the potential to be flushed by runoff or deposited into the MS4. This includes such projects as roadbed, street paving, repaving, patching, dig-outs, or resurfacing roadbed surfaces. These activities generate pollutants that have the potential to enter the MS4 -- activities such as grinding, which generates asphaltic particulates; paving, which involves the use of asphaltic or concrete material; and stripping, which involves the use of paint and other chemicals – all of which can enter the MS4 during a storm event or can be discharged to it by wind or vehicular



activity. The primary BMP is catch basin inlet protection (see development construction BMPs).

To control pollutants associated with these activities, the MS4 Permit requires each Permittee to implement the following BMPs to the extent applicable:

- Restrict paving and repaving activity to exclude periods of rainfall or predicted rainfall unless required by emergency conditions.
- Install sand bags or gravel bags and filter fabric at all susceptible storm drain inlets and at manholes to prevent spills of paving products and tack coat;
- Prevent the discharge of release agents including soybean oil, other oils, or diesel into the MS4 or receiving waters.
- Prevent non-storm water runoff from water use for the roller and for evaporative cooling of the asphalt.
- Clean equipment over absorbent pads, drip pans, plastic sheeting or other material to capture all spillage and dispose of properly.
- Collect liquid waste in a container, with a secure lid, for transport to a maintenance facility to be reused, recycled or disposed of properly.
- Collect solid waste by vacuuming or sweeping and securing in an appropriate container for transport to a maintenance facility to be reused, recycled or disposed of properly.
- Cover the "cold-mix" asphalt (i.e., pre-mixed aggregate and asphalt binder) with protective sheeting during a rainstorm.
- Cover loads with tarp before haul-off to a storage site, and do not overload trucks.
- Minimize airborne dust by using water spray during grinding.
- Avoid stockpiling soil, sand, sediment, asphalt material and asphalt grindings materials or rubble in or near MS4 or receiving waters.



Protect stockpiles with a cover or sediment barriers during a rain.

Appendix A-5, *Streets and Road Maintenance* provides additional BMP-related information. **Section Three, Development Construction Program** also contains similar BMPs for roadway work applicable to private and public construction projects.

Parking Facilities Maintenance

The MS4 Permit carries-over from the previous Permit the requirement for municipally owned and operated parking facilities, which has remained the same:

Permittee-owned parking lots exposed to storm water shall be kept clear of debris and excessive oil buildup and cleaned no less than 2 times per month and/or inspected no less than 2 times per month to determine if cleaning is necessary. In no case shall a Permittee-owned parking lot be cleaned less than once a month.

Typically, this requirement has been met by deploying street sweepers to subject parking lots and structures at least once a month (see **Appendix A-6**, *Parking Facilities Management*).

Emergency Procedures

The MS4 Permit provides for a waiver in the event of an emergency. The Permit does not, however, explain what constitutes an emergency, nor does it explain what the waiver exactly does – specifically what MS4 Permit requirement is waived during the undefined emergency? More information is needed in order to understand how and why the City needs to comply with this provision. **Appendix A-7** contains Emergency Procedures related compliance information.



Municipal Employee and Contractor Training, Pesticide Management

The MS4 permit calls for Permittees, no later than 1 year after the Permit's adoption and annually thereafter before June 30th, to train all employees and contractors who use or have the potential to use pesticides or fertilizers (whether or not they normally apply these as part of their work). Training is to include: (1) potential for pesticide-related surface water toxicity; (2) proper use, handling, and disposal of pesticides; (3) least toxic methods of pest prevention and control, including integrated pest management; and (4) reduction of pesticide use.

The City has been complying with this training requirement for impacted employees since 2002. Annual Public Agency training is provided to City parks and recreation personnel, as well as to personnel engaged in storm drain, sewer, and vehicle/equipment operations and maintenance. Individuals responsible for applying pesticides, herbicides, fungicides, and other products necessary to landscape maintenance are required to receive training in their proper use and disposal. They are also prohibited from using such products before impending storm events. Beyond this, impacted personnel are made aware that certain chemical products (e.g., DDT and Diazinon) are federally banned and any remaining inventory must be disposed of immediately.

Most important, impacted personnel are informed that although chemical products are necessary to landscape maintenance, they are toxic pollutants that are harmful to receiving water quality. Even fertilizer poses a threat to water quality. Nutrients contained in chemical and organic fertilizer can have an adverse impact on aquatic life by promoting eutrophication -- a process that causes the growth of vegetative blooms in

an aquatic system such as lake, river, or ocean. The result is hypoxia, which depletes oxygen in water and, as a consequence can kill fish and other aquatic life by oxygen starvation.

The Permit also requires individuals who are contracted to apply chemical products to abide by use, storage, storage cautions that are specified on the product and Material Safety Data Sheets (MSDS). Some products, such as Roundup™, require certification for municipal and contractor applicators. The City does not employ outside contractors for landscape services.

5.9 Illicit Discharge Source Investigation and Elimination

The ICID is already addressed and in ICID Program Section IV and in Development Construction Program Section III, which addresses roadway construction and other activities that have the potential to cause illicit discharges or create illicit connections.

5.10 Implementation Schedule (Milestones)

Table V below provides compliance milestones for tasks associated with the PAAP.

Table V – Implementation Schedule (Milestones)

Task	Due Date
PAAP Submittal	June 28, 2014
PAPP Implementation	Currently being implemented as a carry-over requirement from the previous MS4 Permit
Training	Prior to June 20, 2015
Public Agency Inventory	September 28, 2015



•	Preparation of an ICID Standard Operating Procedures	Prior to June 20, 2015
•	Municipal Stormwater Pollution Prevention Plan (SWPPP) Update	Prior to June 20, 2015

Public Agency BMPs from 2002 Los Angeles County Public Agency Program

Section One: Sewer System Operations



Section Three: Vehicle Maintenance, Material Storage, and Facilities Management

Section Four: Landscape and Recreational Facilities Management

Section Five: Storm Drain Operation & Management



Section Six: Streets and Roads Maintenance



Section Seven: Parking Facilities Management



Section Nine: Emergency Procedures



Appendix B

Catch Basin Maps



Catch Basin Location Map



Catch Basin Debris Screens Location Map

Section Six: Industrial and Commercial Facilities Program

Section	Table of Contents		
6.0	Summary	Pages	1-2
6.1	Identifying and Tracking Facilities	Pages	2-4
6.2	Identifying Phase 1 Industrial facilities Requiring GIASWP Coverage	Page	5
6.3	Identifying Commercial Facilities	Page	6
6.4	Educating, Inspecting, and Ensuring Compliance	Pages	6-14
6.5	Implementation Schedule (Milestones)	Page	14
Appendix A	ICIP Data Base	Page	15
Appendix B	No Exposure Certification	Page	16
Appendix C-1	BMP Hand-out to GIASWP Facilities	Page	17
Appendix C-2	BMP Hand-out to Restaurants	Page	18
Appendix C-3	BMP Hand-out to RGOs and Auto-Repair Shops	Page	19



Section Six

Industrial and Commercial Facilities Program

6.0 **Summary**

The MS4 Permit continues the Industrial and Commercial Facilities Program (ICFP) that was initiated under the 2001 MS4 Permit. Essentially, the ICFP requires inspections for certain categories of industrial and commercial facilities. The industrial facilities have been identified by stormwater regulations and are referred to as Phase I facilities. These facilities require coverage under a General Industrial Activity Stormwater Permit (GIASWP) issued by the State Water Resources Control Board. The purpose of this type of inspection visits for these facilities is twofold: (1) to determine if they are implementing appropriate BMPs in accordance with the City's stormwater ordinance and; (2) to inform industrial facility operators that are not covered under a GIASWP that they are required by the Clean Water Act and by the City's stormwater ordinance to obtain one. The commercial facilities that require inspections twice during the 5-year term of the Permit include: retail gasoline state outlets (RGOs); automotive repair shops; restaurants (stand alone); and nurseries. The purpose of the commercial inspection visits is also twofold: (1) to evaluate compliance with BMPs specified in the City's stormwater ordinance; and (2) to verify compliance with SUSMP post-construction runoff control requirements.

The objective of the ICFP is to require subject facilities to comply with tasks that are expected to result in: (1) the detection and elimination illicit discharges and connections to the MS4; (2) the reduction of pollutants in stormwater discharges from the subject facilities to the MS4 to the maximum extent practicable (MEP); and (3) the prevention discharges from the facilities that cause or contribute to a violation of

receiving water limitations. The requisite tasks include: (1) identifying and tracking subject facilities using GIS and a data base; (2) inspecting them periodically (twice during the term of the Permit); and (3) educating facility personnel to be aware that pollutants generated from their businesses can degrade water quality, and how they can be managed to protect receiving water quality through the implementation of BMPs.

6.1 Identifying and Tracking Facilities

The City will use the same methods for identifying and tracking subject commerical and industrial facilities as had it under the previous permit. Identifying subject facilities was accomplished by extracting them from the City's business license data base using standard industrial classification (SIC) codes or the North American Industrial Classification System (NAICS) that type each subject facility. Tables I and II below identify these facilities by SIC.

Table I – Subject Industrial Facilities

Facility Categories	Standard Industrial Classification Code
Sub-chapter "N" Facilities	0211 (feedlots); 4911 (steam electric generation); 2873, 2874, and 2875 (fertilizer manufacturing); 3241 (cement manufacturing); 2911 (petroleum refineries); 2810-2819 (phosphate manufacturing);
	1220-1221 (coal mining); 1474, 1479, and 4181 (mineral mining and processing); 1011, 1031, 1044, 1061, 1094, 1099, 1459, and 1479 (ore mining and dressing)
Manufacturing Facilities	2400 - 2499 (except 2434); 2600 (except 2650- 2699 and 2670-2679); 2800 (except 2830-2839 and 2850-2859); 2900-2999; 3110 - 3119; 3200- 3299 (except 3230-3239; 3300-3399; 3441; and

¹The City cannot meet this requirement because it has no ability to control discharges from either industrial or commercial facilities to prevent receiving water limitation violations. To do so would require monitoring of each and every subject commercial and industrial facility at the point of discharge to the MS4. The MS4 permit does not confer such authority on Permittees for this purpose. In the case of industrial facilities, the GIASWP controls and allows such facilities to exceed receiving water limitations, provided that they comply by GIASWP requirements, which includes the implementation of a Stormwater Pollution Prevention Plan (SWPPP) and a Monitoring Program Plan (MRP). The City is preempted from requiring GIASWP covered facilities to comply with TMDLs or other water quality standards.



	3730-3739
Oil and Gas/Mining Facilities	1000-1400
Landfills	4953
Hazardous Waste Treatment, Storage or Disposal Facilities	4953
Recycling Facilities	5015 and 5093
Transportation Facilities	4000 - 4099; 4100 - 4199; 4200 - 4299; 4300 - 4399, 4400 - 4499; 4500 - 4599; and 5171
Sewage or Wastewater Treatment Works	4952
Other Manufacturing Facilities (where industrial materials, equipment or activities are exposed to storm water)	2000 - 2099; 2100 - 2199, 2200 - 2299; 2300 - 2399; 2434; 2500-2599; 2650- 2659; 2670-2679; 2700-2799; 2830- 2839; 2850-2859; 3000-3099; 3100-3199 (except 3110 - 3119); 3230-3239; 3400-3499 (except 3441); 3500-3599; 3600 - 3699; 3700 - 3799 (except 3730 - 3739); 3800-3899; 3900 - 3999; and 4221-4225

Table II – Commercial Facilities

Commercial Categories	Standard Industrial Classification Code
Automotive Service Facilities	5013, 5014, 5541, 5511, 7532-7534, or 7536-7539 and, conditionally, 5013, 5014, 5541, 5511 if there are outdoor activities materials that may be exposed to storm water (this requires an initial visit to make such a determination) 7542 (carwashes)
2. Restaurants	5812
3. Retail Gas Stations	5541 (included above, under automotive facilities as well)
4. Nurseries	519306

The data base from business licensing is "loaded" into an Excel spreadsheet that was developed by the State Water Resources Control



Board several years ago. It contains data fields that can accommodate the following information that the MS4 permit requires:

- 1. Name of facility
- 2. Name of owner/ operator and contact information
- 3. Address of facility (physical and mailing)
- North American Industry Classification System (NAICS) code
- 5. Standard Industrial Classification (SIC) code
- 6. A narrative description of the activities performed and/or principal products produced
- 7. Status of exposure of materials to storm water
- 8. Name of receiving water
- Identification of whether the facility is tributary to a CWA § 303(d) listed water body segment or water body segment subject to a TMDL, where the facility generates pollutants for which the water body segment is impaired.
- 10. Ability to denote if the facility is known to maintain coverage under the State Water Board's General NPDES Permit for the Discharge of Stormwater Associated with Industrial Activities or other individual or general NPDES permits or any applicable waiver issued by the Regional or State Water Board pertaining to storm water discharges.
- 11. Ability to denote if the facility has filed a No Exposure Certification with the State Water Board.

The spreadsheet is located in **Appendix A**.

Once the data base of the inventoried facilities has been completed, the City will update it annually using business licensing data base. New facilities subject to the ICFP will be identified during the PLDP/SUSMP review and added to the ICFP data base.

6.2 Identifying Phase I Industrial Facilities Requiring GIASWP Coverage

Identifying Phase I industrial facilities in the City requires comparing the business license data that contains subject facilities by SIC/NAICS codes against the State Board's GIASWP data base. An industrial facility that is not listed in the State Board's data base will be flagged on the ICID data base to be used by inspection personnel. The owner/operator will be informed by City inspection personnel that the facility must be covered under a GIASWP. The owner/operator will be given 6 months to obtain coverage. The City shall also notify the Regional Board that the facility lacks coverage and has provided it with this time frame to come into compliance.

Facilities that are subject to the GIASWP but do not have outdoor exposure to stormwater, will be informed of the No Exposure Certification (NOC) option (see **Appendix B**). A facility qualifies for the NOC if: (1) it can demonstrate that it does not use, store, or handle pollutant materials outdoors; and (2) it has obtained coverage under the GIASWP. The benefit of the NOC to industrial facility is that it waves the sampling and analysis requirement, which is a Monitoring and Reporting Program (MRP) requirement of the GIASWP.

The GIASWP facilities are also subject to Regional Board inspections. To avoid duplicative efforts, the MS4 Permit allows Permittees to exclude facilities from inspections if they already have been or will be inspected by the Regional Board. This will be determined by examining the State Board's GIASWP data base. The City's ICFP data base will reflect this information.

6.3 Identifying Commercial Facilities

The City's business license data based will also be used to cull-out subject commercial facilities to create the inspection data base.

6.4 Educating, Inspecting, and Ensuring Compliance

City or contract personnel will perform the following tasks as part of their inspection routine to comply with ICFP requirements:

 Educate the owner/operator of the purpose of the site inspection visits.

The owner/operator will be informed that the visits are necessary to determine if the business is complying with the City's stormwater ordinance and, if applicable, the State Board's GIASWP. Inspection personnel shall also explain that the ordinance and GIASWP are intended require businesses to reduce pollutant discharges in stormwater from their facilities, which are potentially harmful to water quality. Written public education materials specific to industrial and commercial facilities shall also be distributed. The materials contain information about BMPs specific to their type of facility, along with an explanation of how the BMPs protect water quality (see **Appendix C**).

Table III - Check List for Phase I Industrial Facilities

1. All prohibited non-storm water discharges have been eliminated or otherwise permitted?	Yes 🗌	No 🗌
Are materials or equipment cleaned outdoors?	Yes 🗌	No 🗌
Are wash or rinse waters generated on-site?	Yes	No 🗌
 Are there any discharges (other than storm water) entering the storm drain system? 	Yes	No 🗌
 Do any drains under roofed areas discharge to the storm drain system? 	Yes 🗌	No 🗌
 Have there been any accidental spills into the storm drain system in the last year? 	Yes	No 🗌
Are any process waste waters disposed of outdoors?	Yes 🗌	No 🗌



 All significant materials related to industrial activity (including waste materials) are not exposed to storm water or authorized non-storm water discharges. 	Yes	No 🗌
Are there any materials stored outdoors?	Yes 🗌	No 🗌
Are there any materials handled outdoors?	Yes 🗌	No 🗌
Are there any outdoor loading docks?	Yes 🗌	No 🗌
 Are there any above ground liquid or non-liquid storage tanks outdoors? 	Yes	No 🗌
 Are there any outdoor loading/unloading operations? 	Yes 🗌	No 🗌
Are there any products or by-products manufactured or used outdoors?	Yes 🗌	No 🗌
 Are there any waste products manufactured or used outdoors? 	Yes 🗌	No 🗌
 Are there any outdoor waste disposal areas? 	Yes 🗌	No 🗌
 Is any process wastewater disposed of outdoors? 	Yes 🗌	No 🗌
 Are there any drums, pallets, or containers outdoors? 	Yes 🗌	No 🗌
 Are materials handled or stored on immediate access roads or railways? 	Yes	No 🗌
 Are vehicles maintained or fueled outdoors? 	Yes 🗌	No 🗌
 Are any materials stored or disposed of in outdoor ponds or impoundments? 	Yes 🗌	No 🗌
Are materials stored outdoors temporarily?	Yes 🗌	No 🗌
 Have there been any spills or leaks outdoors in the last year? 	Yes 🗌	No 🗌
 Are there areas where materials remain exposed to storm water from past industrial activity? 	Yes	No 🗌
Does any manufacturing take place outdoors?	Yes 🗌	No 🗌
3. All industrial activities and industrial equipment are not exposed to stormwater or unauthorized non-stormwater discharges	Yes 🗌	No 🗌

 Are any material handling vehicles (such as forklifts) parked outdoors? 	Yes 🗌	No 🗌
Is permanent industrial equipment located outdoors?	Yes 🗌	No 🗌
Is portable industrial equipment used outdoors?	Yes 🗌	No 🗌
 Do any material handling vehicles (such as forklifts and trucks) or outdoor industrial equipment come into contact with materials? 	Yes 🗌	No 🗌
 Is there any un-housed rooftop equipment (such as air conditioners, scrubbers, etc.)? 	Yes	No 🗌
4. There is no exposure of storm water to significant materials associated with industrial activities through direct or indirect pathways such as from industrial activities that generate dust and particulates	Yes 🗌	No 🗌
 Are there any emissions of dust or particles from stacks or air exhaust systems? 	Yes 🗌	No 🗌
 Are there any emissions of dust or particles from other outlets such as windows, loading docks, etc.? 	Yes 🗌	No 🗌
 Have there been any spills or leaks associated with maintenance of stacks or air exhaust systems? 	Yes 🗌	No 🗌

Table IV - Check List for Retail Gasoline Outlets and Automotive Repair Facilities

 All prohibited non-storm water discharges have been eliminated or otherwise permitted (addresses illici discharges/connections)? 		No 🗌
 Are materials or equipment cleaned outdoors? 	Yes 🗌	No 🗌
 Are any materials stored outdoors? 	Yes	No 🗌
 Are wash or rinse waters generated on-site? 	Yes 🗌	No 🗌
 Are there any discharges (other than storm water entering the storm drain system? 	Yes 🗌	No 🗌



	•	Do any drains under roofed areas discharge to the storm drain system?	Yes 🗌	No 🗌
	•	Have there been any accidental spills into the storm drain system in the last year?	Yes 🗌	No 🗌
	•	Are any process waste waters disposed of outdoors?	Yes 🗌	No 🗌
1.	Sto	ormwater Pollution Prevention	Yes 🗌	No 🗌
	•	Does facility dispense fuel?	Yes 🗌	No 🗌
	•	If fueling is provided, is the fueling area covered with a canopy		
	•	Is there evidence of staining on fuel pumps and/or fueling pad?	Yes	No 🗌
	•	Are vehicle maintenance/repair activities conducted exclusively indoors?	Yes 🗌	No 🗌
	•	Is there a potential for stormwater contact with pollutant materials stored outdoors?	Yes 🗌	No 🗌
	•	Is there a clarifier connected to the sewer system?	Yes 🗌	No 🗌
	•	Is there a need for a clarifier (based on observations of oil, grease, and other pollutant materials lying on outdoor surfaces that can be exposed to stormwater and conveyed to the MS4)?	Yes	No 🗌
	•	Are trash bins stationed within an enclosed area and equipped with lids; and are trash receptacles covered with lids?	Yes 🗌	No 🗌
	•	Is there trash lying on the facility?	Yes 🗌	No 🗌

Table V - Check List for Restaurants

•	Is cooking grease stored outdoors and if so is it properly stored?	Yes 🗌	No 🗌
•	Are trash receptacles located on the property?	Yes 🗌	No 🗌

•	Is there evidence of floor mats, utensils, etc., washed outdoors that have the potential to enter the MS4 through an on-site catch basin or sheet flow?	Yes	No 🗌
•	Is trash lying on outdoor surface areas?	Yes 🗌	No 🗌
•	Are trash bins located in an enclosed area and equipped with lids?	Yes 🗌	No 🗌
•	Are the lids on the trash bins closed?	Yes 🗌	No 🗌
•	Are trash receptacles equipped with lids and are they in closed positions.	Yes 🗌	No 🗌
•	Is the restaurant equipped with a grease trap or interceptor?	Yes 🗌	No 🗌
•	Is the parking area free of trash, oil, grease, and other leakage?	Yes	No 🗌
•	Is there evidence of an illicit connection or discharge?	Yes 🗌	No 🗌
	Table VI - Nurseries		
•	Table VI - Nurseries Is the nursery located adjacent to a flood control channel or a water body (receiving water)?	Yes 🗌	No 🗌
•	Is the nursery located adjacent to a flood control channel or	Yes Yes	No No
,	Is the nursery located adjacent to a flood control channel or a water body (receiving water)? Are materials containing pollutants (fertilizers, herbicides, pesticides, etc.) stored outdoors and exposure to		_
,	Is the nursery located adjacent to a flood control channel or a water body (receiving water)? Are materials containing pollutants (fertilizers, herbicides, pesticides, etc.) stored outdoors and exposure to stormwater contact (aerial and ground-traveling)? Is there any trash or debris lying nursery grounds that can	Yes 🗌	No 🗆
,	Is the nursery located adjacent to a flood control channel or a water body (receiving water)? Are materials containing pollutants (fertilizers, herbicides, pesticides, etc.) stored outdoors and exposure to stormwater contact (aerial and ground-traveling)? Is there any trash or debris lying nursery grounds that can be transported to the MS4 and/or receiving water? Is there the potential for irrigation water to be discharged to	Yes Yes	No No No
,	Is the nursery located adjacent to a flood control channel or a water body (receiving water)? Are materials containing pollutants (fertilizers, herbicides, pesticides, etc.) stored outdoors and exposure to stormwater contact (aerial and ground-traveling)? Is there any trash or debris lying nursery grounds that can be transported to the MS4 and/or receiving water? Is there the potential for irrigation water to be discharged to the MS4 and/or receiving water? Is the receiving water 303(d) listed for impairments due to	Yes Yes Yes Yes	No No No No

•	Is the parking	area	free of	trash,	oil,	grease,	and	other	Yes 🗌	No 🗌
	leakage?									

Inspections

The City's inspection routine will be the same as it was under the previous MS4 Permit – twice for subject industrial and commercial facilities during the term 5 year term of the Permit. The first round shall be initiated no later than December 28, 2015, two years after the effective date of the MS4 permit. Inspection personnel will use the checklists in the tables below to evaluate each categorical facility. A minimum period of six months is required before the second round of inspections may begin. The results of the inspections will be provided to the owner/operator once the inspection is completed. Issues found at the industrial facility will be communicated verbally and in writing through a copy of the inspection form. The inspector will also provide an information hand-out explaining the GIASWP program and its requirements. The hand-out also contains BMPs that are required of all businesses in the City that are mandated under the City's municipal code (see Appendix C-1). Owners and operators of RGOs and automotive-related repair facilities will also be informed of the results of the inspection. If deficiencies are noted, a copy of the inspection will be provided along with appropriate BMP hand-outs (see Appendix C-2 for RGOs and auto-related businesses and C-3 for Restaurants. A hand-out has not been developed for nurseries, but one will be prepared for them prior to December 28, 2015. The inspector shall also notify the owner/operator if the facility drains to an Environmentally Sensitive Area (ESA) or to an area that is subject to valid TMDL. The purpose of this information is to further sensitize the owner/operator of the importance of stormwater management.

It should be noted that the BMPs contained in the hand-outs are in keeping with the source control BMPs contained in the MS4 Permit listed below in the table.

Table VII - Source Control BMPs at Commercial and Industrial Facilities

Pollutant-Generating Activity	BMP Narrative Description
 Unauthorized Non-Storm- water Discharges 	Effective elimination of non-storm water discharges
Accidental Spills/ Leaks	Implementation of effective spills and leaks prevention and response procedures
Vehicle/ Equipment Fueling	Implementation of effective fueling source control devices and practices
Vehicle/ Equipment Cleaning	Implementation of effective equipment/ vehicle cleaning practices and appropriate wash water management practices
Vehicle/ Equipment Repair	Implementation of effective vehicle/ equipment repair practices and source
Outdoor Liquid Storage	Implementation of effective outdoor liquid storage source controls and practices
Outdoor Equipment Operations	Implementation of effective outdoor equipment source control devices and
 Outdoor Storage of Raw Materials 	Implementation of effective source control practices and structural devices
Storage and Handling of Solid Waste	Implementation of effective solid waste storage/ handling practices and appropriate control measures
Building and Grounds Maintenance	Implementation of effective facility maintenance practices
Parking/ Storage Area Maintenance	Implementation of effective parking/ storage area designs and housekeeping/ maintenance practices
Storm water Conveyance System Maintenance Practices	Implementation of proper conveyance system operation and maintenance protocols
Pollutant-Generating Activity	BMP Narrative Description from Regional Water Board Resolution No. 98-

Sidewalk Washing	Remove trash, debris, and free standing oil/grease spills/leaks (use absorbent material, if necessary) from the area before washing; and use high pressure, low volume spray washing using only potable water with no cleaning agents at an average usage of 0.006 gallons per square
Street Washing	Collect and divert wash water to the sanitary sewer – publically owned treatment works (POTW).

At the conclusion of the first round of inspections, the City will decide whether it will be necessary to conduct a business outreach program to industrial and/or commercial facilities that would benefit from class-room style training on MS4 Permit requirements and BMPs. If necessary, the City could require mandatory training for those businesses that have been cited for non-compliance with the City's stormwater ordinance for failing to comply with BMP requirements.

Enforcement

The City shall implement a progressive enforcement program vis-à-vis non-complying facilities as it had under the previous MS4 Permit. Enforcement shall begin with a written notice of the deficiency – unless it is a serious issue such as an illicit discharge of hazardous of toxic pollutants to the MS4, in which case the discharge must be halted immediately. And, depending on the severity of the discharge, the City could opt for citation with out progressive enforcement. Generally, the City will provide the non-compliant facility time to comply if, for example, the issue is improper outdoor storage of materials. If the facility fails to comply after being given reasonable notice, the City shall issue a misdemeanor citation through its code enforcement unit or Sheriff's Department. The City could also threatened revocation of the facility's business license. If illegal dumping is the issue which would necessitate cost-recovery to the City for clean-up costs, the City may need to resort to judicial action if a citation action fails.

The City established legal authority for requiring compliance ICFP requirements in 2002.

6.6 Implementation Schedule (Milestones)

The table below provides a schedule for implementing the Illicit Connection and Discharge and Detection and Elimination Program.

Table VIII – Implementation Schedule (Milestones)

Task	Due Date			
ICFP Submittal	June 28, 2014			
ICFP Implementation	Data base to be developed by November of 2015			
	Inspections to begin by December of 2015			

End Section

Appendix A
ICFP Data Base



Appendix B No Exposure Certification



BMP Hand-out to GIASWP Facilities



Appendix C-2 BMP Hand-out to Restaurants



BMP Hand-out to RGOs and Auto-Repair Shops



Section Seven: Public Information and Participation Program

Section	Section Table of Contents				
7.0	Summary	Pages 1-2			
7.1	Public Participation	Page 2			
7.2	Residential Outreach Program	rogram Pages 2-4			
7.3	Runoff Pollution Prevention Web-site	Pages 4-5			
7.4	Outreach to Educational Facilities	Page 5			
7.5	7.5 Outreach to the City's Culturally Diverse Community				
7.6	Implementation Schedule (Milestones)	Page 6			
Appendix A	County of Los Angeles Department of Public Works Storm Water/Urban Runoff Public Education Model Program	Page 7			
Appendix B	Residential Outreach Materials	Page 8			

Section Seven

Public Information and Participation Program

7.0 **Summary**

The Public Information and Participation Program (PIPP) is a carry over from the previous MS4 Permit. The requirements under the current MS4 Permit have not changed much. As was essentially the case under the previous MS4 Permit, the purpose of the PIPP is to:

- 1. To measurably increase the knowledge of target audiences about the MS4 permit, the adverse impacts of stormwater pollution on receiving waters, and potential solutions to mitigate impacts.
- 2. To measurably change the waste disposal and stormwater pollution generation behavior of target audiences by developing and encouraging the implementation of appropriate alternatives
- 3. To invoice and engage a diversity of socio-economic groups and ethnic communities in Los Angeles County to participate in mitigating the impacts of storm water pollution.

These objectives are to be accomplished through the implementation of one or more of the following approaches: (1) participating in a County-wide PIPP; (2) participating in one or more Watershed Group sponsored PIPPs; and/or (3) individually within its jurisdiction. The Permit requires Permittees to designate a PIPP coordinator, along with contact information. In the event, that the City staff person or consultant assigned to this role changes, the Permit requires contact information for the new PIPP coordinator to be made available 30 days after the change occurs.

The City intends to participate in a County-wide PIPP and in its own PIPP. The County's PIPP is under development and is likely to produce new outreach materials including pamphlets, brochures, and media releases that will address watershed/sub-watershed TMDLs. While the County is developing its



revised PIPP, the City will continue to implement its program which is based on the County's model PIPP that was developed in 2002 (see **Appendix A**).

7.1 Public Participation

This program task must be implemented regardless of which of the aforementioned approaches a Permittee chooses. Public Participation focuses on public reporting of the following: (1) clogged catch basins or catch basins that are overflowing with trash; (2) faded or missing no dumping messaging on catch basins; (3) illicit discharges or dumping and illicit connections; and (4) general stormwater and non-stormwater pollution prevention information. To this end, the Permit allows individual Permittees use the 1-888-CLEANLA hotline as a general public reporting contact number.

The City has and will continue to use both the 1-888-CLEANLA number and its own reporting number. These numbers are listed on all outreach materials and on the City's web site -- http://www.ci.irwindale.ca.us. The Permit also requires this information to be included under the government section of the telephone directory. This requirement was created under the previous permit in 2002. Since then, information technology has expanded making telephone directories obsolete. The City would prefer to rely on reporting information contained on its public education materials.

The Department of Public Works is responsible for handling and responding to stormwater pollution and illicit discharge/connection concerns called in from the public. The names of staff that will be responsible for responding to public reports will be posted on the City's website.

7.2 Residential Outreach Program

As part of the County's model PIPP, the City has already implemented tasks called for under the MS4 Permit, including:

1. Conduct storm water pollution prevention public service announcements and advertising campaigns.



- 2. Public education materials shall include, but will not be limited to information on the proper handling (i.e., disposal, storage and/or use) of:
 - i. Vehicle waste fluids
 - ii. Household waste materials (i.e., trash and household hazardous waste, including personal care products and pharmaceuticals)
 - iii. Construction waste materials
 - iv. Pesticides and fertilizers (including integrated pest management practices [IPM] to promote reduced use of pesticides)
 - v. Green waste (including lawn clippings and leaves)
 - vi. Animal wastes
- 3. Distribute activity specific storm water pollution prevention public education materials at, but not limited to, the following points of purchase:
 - i. Automotive parts stores
 - ii. Home improvement centers, lumber yards, hardware stores/paint stores
 - iii. Landscaping and gardening centers
 - iv. Pet shops and feed stores
- 4. Maintain storm water websites or provide links to storm water websites via the Permittee's website, which shall include educational material and opportunities for the public to participate in storm water pollution prevention and clean-up activities listed in Part VI.D.4 of the Permit.
- 5. Provide independent, parochial, and public schools within in each Permittee's jurisdiction with materials to educate school children (K-12) on storm water pollution. Material may include videos, live presentations, and other information. Permittees are encouraged to work with, or leverage, materials produced by other statewide agencies and associations such as the State Water Board's "Erase the Waste" educational program and the California Environmental Education Interagency Network (CEEIN) to implement this requirement.



SWMP/IWMP/PIPP: 06/28/14 Section Seven - Page 3

6. When implementing activities in subsections (1)-(5), Permittees shall use effective strategies to educate and involve ethnic communities in storm water pollution prevention through culturally effective methods.

The City has already been implementing tasks 1, 2, 4, 5, and 6. With respect to task 1, it has relied on radio and television stormwater pollution prevention public service announcements (PSAs). The City will participate in new PSAs to be developed by the County based on a costsharing arrangement. The City has also developed public education outreach materials in keeping with task 2 (see Appendix B). However, with respect to task 3, the City has only developed outreach materials for automotive parts stores. It has not done so for home improvement centers, lumber yards, hardware and paint stores, landscaping and gardening centers, and pet shops and feed stores. These types of businesses are not included as critical sources that require inspection through the Industrial and Commercial Facilities Program (ICFP), as a result, there was no need to develop materials for these uses. Nevertheless, the City will rely on the County to develop the new materials with the City, assuming a share of the cost and responsibility for distributing them periodically. The City participated in school outreach programs required under the previous Permit. It intends to do so more vigorously by working with the school districts to promote stormwater pollution prevent awareness. The City expects the County to develop additional outreach programs for public and private schools.

7.3 Runoff Pollution Prevention Web-site

The City's web-site is already used to promote runoff pollution prevention awareness. A variety of outreach materials addressing various



runoff pollution issues and BMPs are listed on the City's aforementioned stormwater website. Examples of these materials are attached in Appendix A. As more materials are developed they will be added to the City's website.

7.4 Outreach to Educational Facilities

The MS4 Permit continues to require outreach to public and private schools. Under the previous MS4 Permit, Permittees met this requirement by joining with the County, which had developed the *Environmental Defenders Program* for schools. The City plans to joint venture with the County and other cities to develop a similar program for schools within its jurisdiction. It is expected that the County will have a plan to implement this program some time before June of 2015. The City expects that the County's program will include "Erase the Waste" educational program and the California Environmental Education Interagency Network (CEEIN) to implement this requirement.

7.5 Outreach to the City's Culturally Diverse Community

The MS4 Permit require the use of "effective strategies to and involve ethnic communities in storm water pollution prevention through culturally effective methods." It should be noted that the Lawndale Community is very culturally diverse as illustrated below.

Table I – Ethnic Breakdown

Ethnic Group	Percentage of Population		
African-American	0.4%		
American Indian	0.1%		
Asian	2.0%		
Multi-racial	0.6%		



SWMP/IWMP/PIPP: 06/28/14

Section Seven - Page 5

Hispanic	90.6%
Hawaiian/Pacific Islander	0.1%
• White	6.10%
Other	0.1%

The City sees no need to resort to "culturally effective methods" to these groups, which are English-speaking and are either American or are legal immigrants. However, some residents, who are Hispanic, have limited English speaking skills and, therefore, require outreach materials to be in Spanish. The City has addressed the needs of the Hispanic Community by providing outreach materials in Spanish and will continue to do so as more outreach materials are developed.

7.6 Implementation Schedule (Milestones)

The table below provides a schedule for implementing the PIPP.

Table V – Implementation Schedule (Milestones)

Task	Due Date
PIPP Submittal	June 28, 2014
PIPP Implementation	June 28, 2014
 Participation in Revised County-wide PIPP Program 	Prior to June 28, 2015

End Section



Appendix A

County of Los Angeles Department of Public Works Storm Water/Urban Runoff Public Education Model Program



Appendix B Residential Outreach Materials



ORDINANCE NO. 678

AN ORDINANCE OF THE CITY COUNCIL OF THE CITY OF IRWINDALE, COUNTY OF LOS ANGELES, CALIFORNIA, AMENDING SECTION 8.28.130 OF THE IRWINDALE MUNICIPAL CODE TO ADD REGULATIONS FOR LOW IMPACT DEVELOPMENT AND GREEN STREETS

A. RECITALS

- (i) The City is authorized by Article XI, Section 5 and Section 7 of the State Constitution to exercise the police power of the State by adopting regulations to promote public health, public safety, and general prosperity.
- (ii) The federal Clean Water Act establishes Regional Water Quality Control Boards in order to prohibit the discharge of pollutants in stormwater runoff to waters of the United States.
- (iii) The City is a permittee under the California Regional Water Quality Control Board, Los Angeles Region Order No. R4-2012-0175, issued on November 8, 2012, which establishes Waste Discharge Requirements for Municipal Separate Storm Sewer Systems ("MS4") Discharges within the Coastal Watersheds of Los Angeles County, Except those Discharges Originating from the City of Long Beach MS4.
- (iii) Order No. R4-2012-0175 contains requirements for municipalities to establish a Low Impact Development ("LID") Ordinance and a Green Streets Policy in order to participate in a Watershed Management Program.
- (v) The Regional Board has adopted Total Maximum Daily Loads ("TMDLs") for pollutants, which are numerical limits that must be achieved effectively through LID implementation.
- (vii) The City has the authority under the California Water Code to adopt and enforce ordinances imposing conditions, restrictions, and limitations with respect to any activity that might degrade waters of the State.
- (viii) The City is committed to a stormwater management program that protects water quality and water supply by employing watershed-based approaches that balance environmental and economic considerations.
- (ix) The City intends to expand the applicability of the existing LID requirements by providing stormwater LID strategies for Development and Redevelopment projects, as defined herein.

B. ORDINANCE

NOW, THEREFORE, the City Council of the City of Irwindale hereby does ordain as follows:

SECTION 1. Section 8.28.130 of Chapter 8.28 of the Irwindale Municipal Code is amended to read, in its entirety, as follows:

"8.28.130 - Control of pollutants from new developments/redevelopment projects.

- A. Standard Urban Stormwater Mitigation. The Planning and Land Development Program is a compliance component under Municipal NPDES Permit. Subject new development and redevelopment projects are required to comply with Standard Urban Stormwater Mitigation Program (SUSMP) conditions assigned by the city that shall consist of: (1) low impact development (LID) structural and non-structural best management practices (BMPs); (2) source control BMPs; and (3) structural and non-structural BMPs for specific types of uses. LID controls effectively reduce the amount of impervious area of a completed project site and promote the use of infiltration and other controls that reduce runoff. Source control BMPs prevent runoff contact with pollutant materials that would otherwise be discharged to the MS4. Specific controls are also required to address pollutant discharges from certain uses including but not limited to housing developments, retail gasoline outlets, automotive-related facilities, restaurants, and industrial and commercial facilities where pollutant materials are disposed, stored, or handled.
- B. Stormwater Management/Watershed Management Program. The city's stormwater management program (SWMP) or watershed management program (WMP), whichever is in effect at the time of review, is hereby incorporated by reference and shall contain specific conditions and procedures for meeting Planning and Land Development Program and SUSMP requirements. The program plans shall reference guidance documents to facilitate compliance, including, but not limited to, an updated Los Angeles County BMP guidebook, Los Angeles County SUSMP guidance manual, Los Angeles County LID impact design manual, and USEPA's Green Street guidance manual. These guidebooks and manuals shall be made available for review by the public in the Public Works Department Office.
- C. Applicability. The following new development and redevelopment projects, termed "Planning Priority Projects," shall comply with the requirements of this chapter and the Municipal NPDES Permit:
 - 1. All development projects equal to one (1) acre or greater of disturbed area and adding more than ten thousand (10,000) square feet of impervious surface area;
 - 2. Industrial parks ten thousand (10,000) square feet or more of surface area;
 - 3. Commercial malls ten thousand (10,000) square feet or more surface area;
 - 4. Retail gasoline outlets five thousand (5,000) square feet or more of surface area:

- 5. Restaurants (Standard Industrial Classification (SIC) 5812) five thousand (5,000) square feet or more of surface area;
- 6. Parking lots five thousand (5,000) square feet or more of impervious surface area, or with twenty-five (25) or more parking spaces;
- 7. Street and road construction of ten thousand (10,000) square feet or more of impervious surface area;
- 8. Automotive service facilities (SIC 5013, 5014, 5511, 5541, 7532-7534 and 7536-7539) five thousand (5,000) square feet or more of surface area;
- 9. Redevelopment projects in subject categories that meet redevelopment thresholds identified in sub-section C.12 below;
- 10. Projects located in or directly adjacent to, or discharging directly to a Significant Ecological Area (SEA), where the development will:
 - a. Discharge stormwater runoff that is likely to impact a sensitive biological species or habitat; and
 - b. Create two thousand five hundred (2,500) square feet or more of impervious surface area;
- 11. Single-family hillside homes;
- 12. Redevelopment Projects;
 - a. Land-disturbing activity that results in the creation or addition or replacement of five thousand (5,000) square feet or more of impervious surface area on an already developed site on Planning Priority Project categories.
 - b. Where redevelopment results in an alteration to more than fifty (50) percent of impervious surfaces of a previously existing development, and the existing development was not subject to post-construction stormwater quality control requirements, the entire project must be mitigated.
 - c. Where redevelopment results in an alteration of less than fifty (50) percent of impervious surfaces of a previously existing development, and the existing development was not subject to post-construction stormwater quality control requirements, only the alteration must be mitigated, and not the entire development.

- d. Redevelopment does not include routine maintenance activities that are conducted to maintain original line and grade, hydraulic capacity, original purpose of facility or emergency redevelopment activity required to protect public health and safety. Impervious surface replacement, such as the reconstruction of parking lots and roadways which does not disturb additional area and maintains the original grade and alignment, is considered a routine maintenance activity. Redevelopment does not include the repaving of existing roads to maintain original line and grade.
- e. Existing single-family dwelling and accessory structures are exempt from the redevelopment requirements unless such projects create, add, or replace ten thousand (10,000) square feet of impervious surface area.
- 13. Any other project as deemed appropriate by the director of public works.
- D. The best management practices listed in the Los Angeles County BMP guidebook, the Los Angeles County Standard Urban Stormwater Mitigation Plan (SUSMP) guidance manual, the Los Angeles County Low Impact Development (LID) design manual, and USEPA's Green Street guidance manual shall be deemed to be incorporated by reference and adopted by this city. These guidebooks and manuals shall be made available for review by the public in the Public Works Department Office.
- E. Stormwater Pollution Control Requirements. The site for every Planning Priority Project shall be designed to control pollutants, pollutant loads, and runoff volume to the maximum extent feasible by minimizing impervious surface area and controlling runoff from impervious surfaces through infiltration, evapotranspiration, bioretention and/or rainfall harvest and use.
 - 1. A new single-family hillside home development shall include mitigation measures to:
 - a. Conserve natural areas;
 - b. Protect slopes and channels;
 - c. Provide storm drain system stenciling and signage;
 - d. Divert roof runoff to vegetated areas before discharge unless the diversion would result in slope instability; and
 - e. Direct surface flow to vegetated areas before discharge, unless the diversion would result in slope instability.
 - 2. Street and road construction of ten thousand (10,000) square feet or more of impervious surface shall follow USEPA guidance regarding Managing Wet

Weather with Green Infrastructure: Green Streets (December 2008 EPA-833-F-08-009) to the maximum extent practicable.

- 3. The remainder of Planning Priority Projects shall prepare a SUSMP plan subject to city review and approval to comply with the following:
 - a. Retain stormwater runoff onsite for the Stormwater Quality Design Volume (SWQDv) defined as the runoff from:
 - i. The eighty-fifth (85th) percentile twenty-four (24) hour runoff event as determined from the Los Angeles County eighty-fifth (85th) percentile precipitation isohyetal map; or
 - ii. The volume of runoff produced from a three-quarter (0.75) inch, twenty-four (24) hour rain event, whichever is greater.
 - b. Minimize hydromodification impacts to natural drainage systems as defined in the Municipal NPDES Permit. Hydromodification requirements are further specified in the SUSMP guidance manual and the LID impact design manual.
 - c. When, as determined by the city, one hundred (100) percent onsite retention of the SWQDv is technically infeasible, partially or fully, the infeasibility shall be demonstrated in the submitted SUSMP plan. The technical infeasibility may result from conditions that may include, but are not limited to:
 - i. The infiltration rate of saturated in-situ soils is less than threetenths (0.3) inch per hour and it is not technically feasible to amend the in-situ soils to attain an infiltration rate necessary to achieve reliable performance of infiltration or bioretention BMPs in retaining the SWQDv onsite;
 - ii. Locations where seasonal high groundwater is within five (5) to ten (10) feet of surface grade;
 - iii. Locations within one hundred (100) feet of a groundwater well used for drinking water;
 - iv. Brownfield development sites or other locations where pollutant mobilization is a documented concern;
 - v. Locations with potential geotechnical hazards;
 - vi. Smart growth and infill or redevelopment locations where the density and/ or nature of the project would create significant

difficulty for compliance with the onsite volume retention requirement.

- d. If partial or complete onsite retention is technically infeasible, the project Site may biofiltrate one and one-half (1.5) times the portion of the remaining SWQDv that is not reliably retained onsite. Biofiltration BMPs must adhere to the design specifications provided in the Municipal NPDES Permit. Additional alternative compliance options such as offsite infiltration may be available to the project Site. The project Site should contact the city to determine eligibility. Alternative compliance options are further specified in the SUSMP guidance manual and the LID impact design manual.
- e. The remaining SWQDv that cannot be retained or biofiltered onsite must be treated onsite to reduce pollutant loading. BMPs must be selected and designed to meet pollutant-specific benchmarks as required per the Municipal NPDES Permit. Flow-through BMPs may be used to treat the remaining SWQDv and must be sized based on a rainfall intensity of:
 - i. Two-tenths (0.2) inches per hour; or
 - ii. The one (1) year, one (1) hour rainfall intensity as determined from the most recent Los Angeles County isohyetal map, whichever is greater."

SECTION 2. Except as expressly modified pursuant to this Ordinance, all other provisions of Chapter 8.28 of the Irwindale Municipal Code shall remain unmodified and in full force and effect.

SECTION 3. The City Clerk shall certify to the passage of this Ordinance and shall cause the same to be published and/or posted at the designated locations in the City of Irwindale.

PASSED, APPROVED, and ADOPTED this 28th day of May, 2014.

Mark A. Breceda, Mayor

ATTEST:

Armando Hegdahl

Acting Deputy City Clerk

Ordinance No. 678

Page 6 of 7

STATE OF CALIFORNIA **COUNTY OF LOS ANGELES** CITY OF IRWINDALE

I, Armando Hegdahl, Acting Deputy City Clerk of the City of Irwindale, do hereby certify that the foregoing Ordinance No. 678 was duly introduced at a regular meeting of the Irwindale City Council held on the 14th day of May 2014, and was duly approved and adopted on second reading at its regular meeting held on the 28th day of May 2014 by the following vote of the Council:

AYES:

Councilmembers: Ambriz, Garcia, Miranda, Ortiz, Mayor Breceda

NOES:

Councilmembers: None

ABSENT: Councilmembers: None

ABSTAIN: Councilmembers: None

Acting Deputy City Clerk