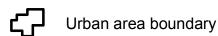



Blacklake, CA

Watershed management zones



1

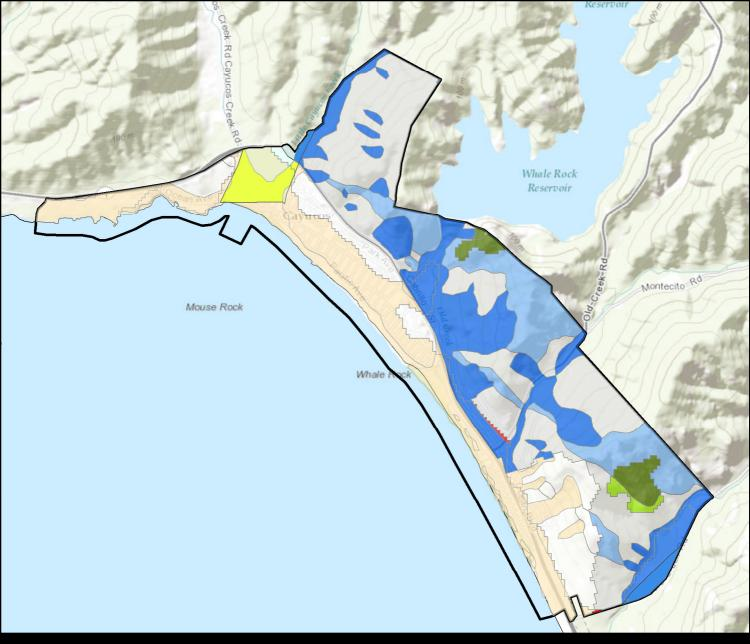







Data Sources

Watershed management zones: Central Coast Water Board, 2014



Cayucos, CA

Watershed management zones

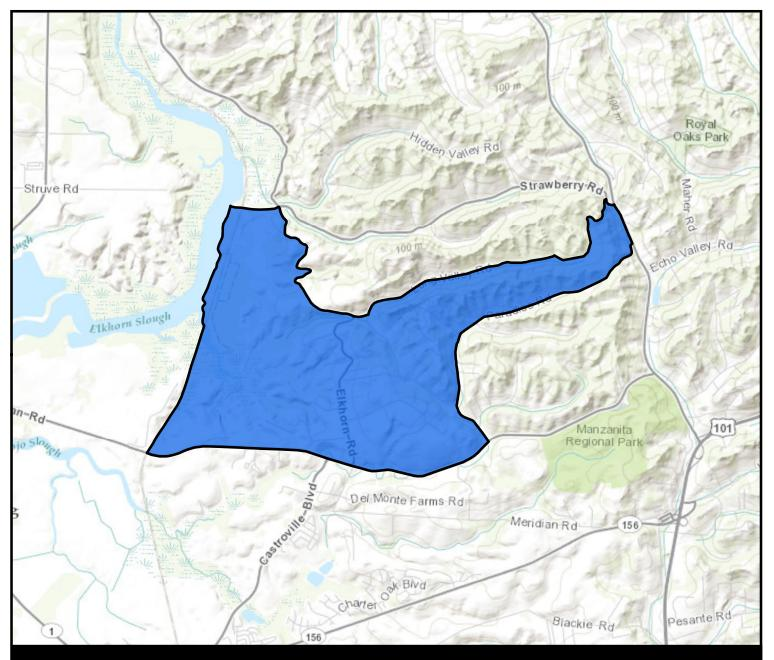


*underlain by ground water basin.

Data Sources

Watershed management zones: Central Coast Water Board, 2014



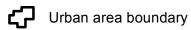


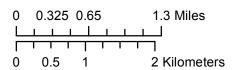
Elkhorn, CA

Watershed management zones



1

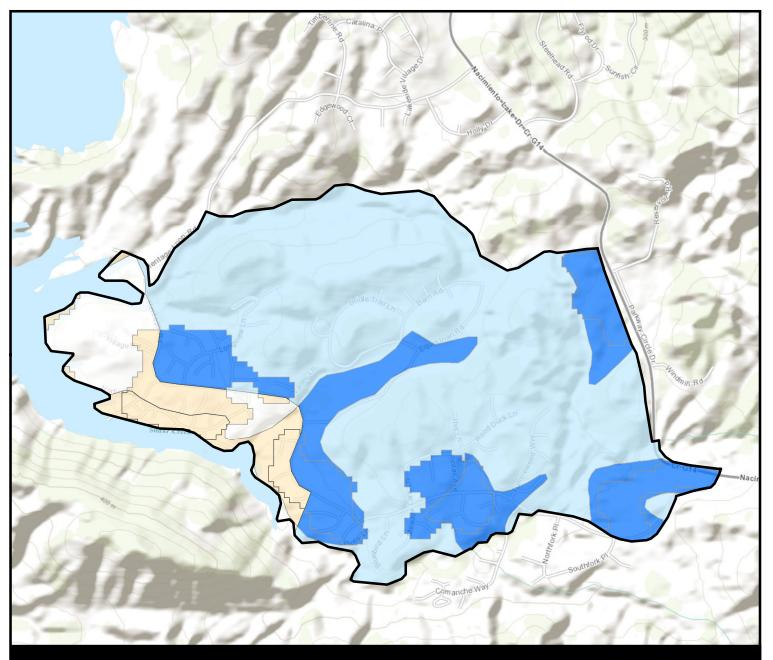






Data Sources

Watershed management zones: Central Coast Water Board, 2014



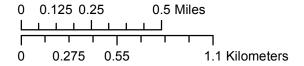
Lake Nacimiento, CA

Watershed management zones





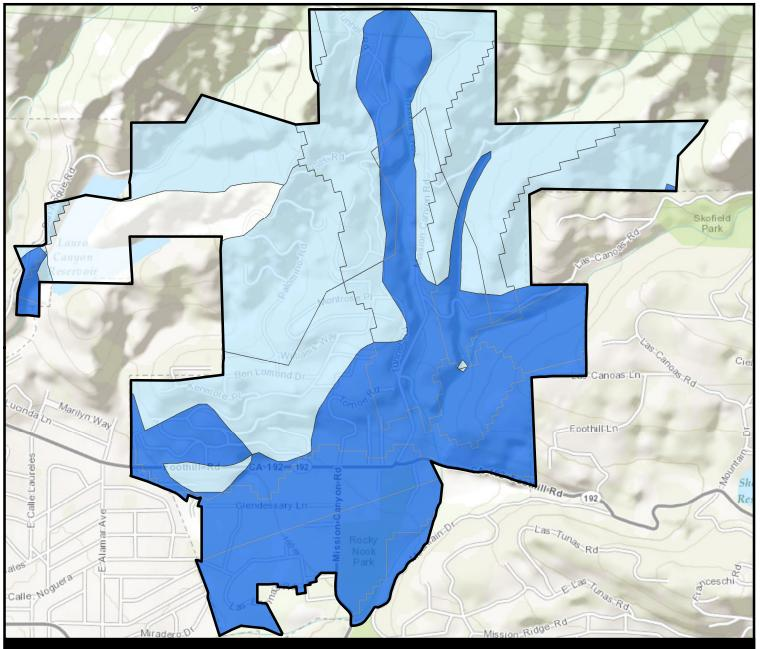
<mark>----- 4</mark>





Data Sources

Watershed management zones: Central Coast Water Board, 2014



Mission Canyon, CA

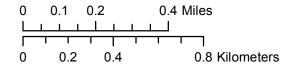
Watershed management zones



4

Urban area boundary

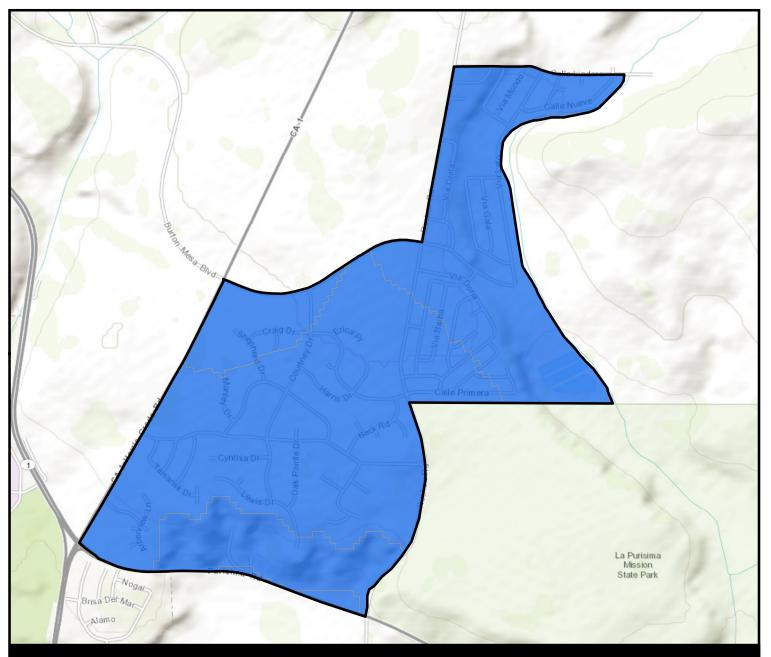






Data Sources

Watershed management zones: Central Coast Water Board, 2014

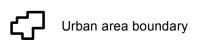


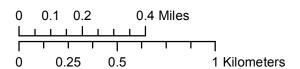
Mission Hills, CA

Watershed management zones



1

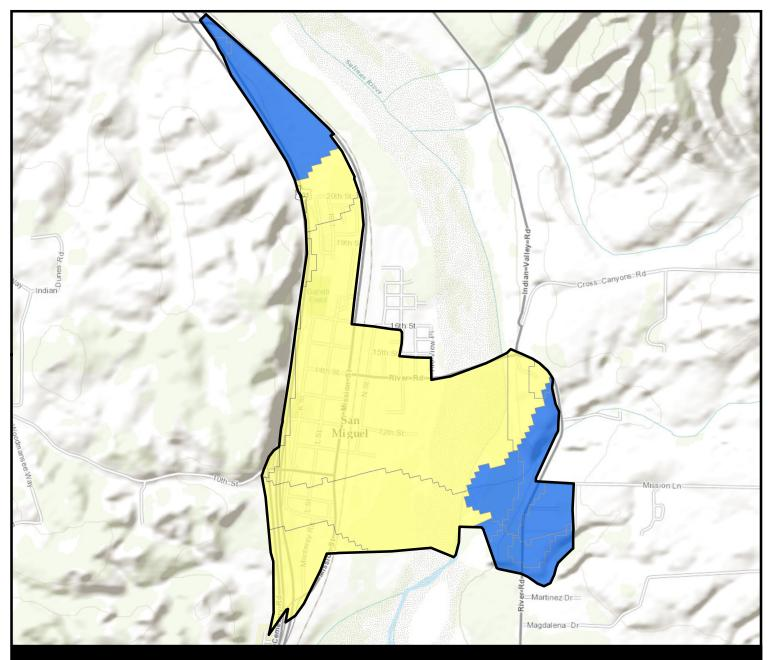






Data Sources

Watershed management zones: Central Coast Water Board, 2014



San Miguel, CA

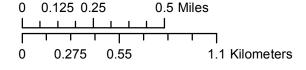
Watershed management zones



Urban area boundary



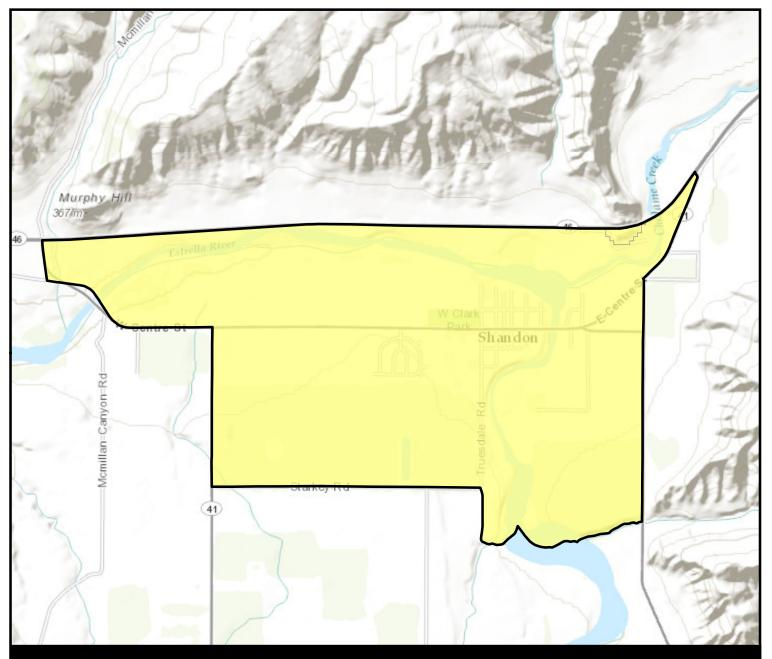
*underlain by ground water basin.





Data Sources

Watershed management zones: Central Coast Water Board, 2014



Shandon, CA

Watershed management zones

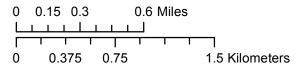


4*

*underlain by ground water basin.



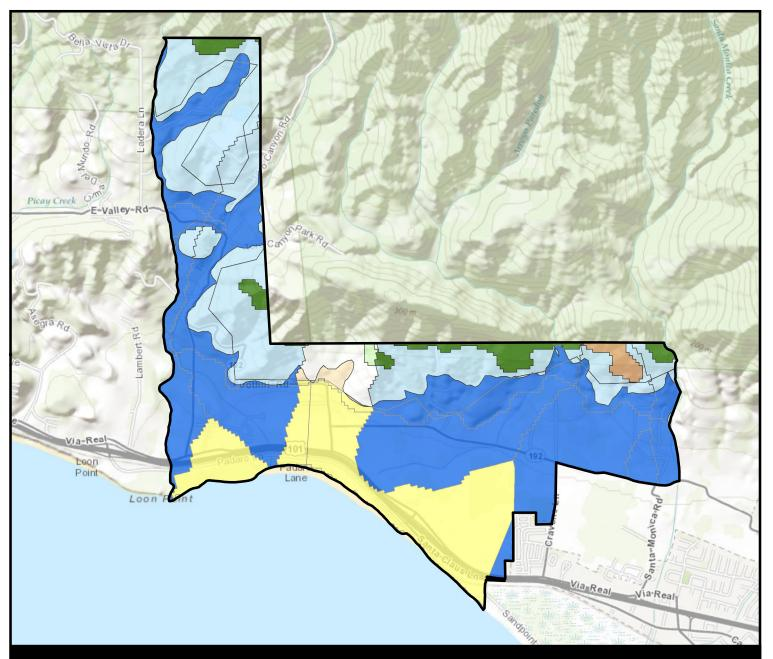
Urban area boundary





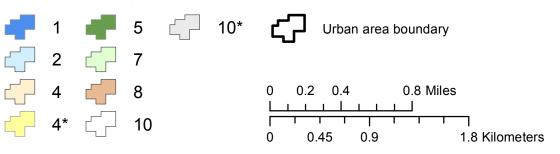
Data Sources

Watershed management zones: Central Coast Water Board, 2014



Toro Canyon, CA

Watershed management zones





Data Sources

Watershed management zones: Central Coast Water Board, 2014

^{*}underlain by ground water basin.